OPEN ACCESS



The Journal of Threatened Taxa is dedicated to building evidence for conservation globally by publishing peer-reviewed articles online every month at a reasonably rapid rate at www.threatenedtaxa.org. All articles published in JoTT are registered under Creative Commons Attribution 4.0 International License unless otherwise mentioned. JoTT allows unrestricted use of articles in any medium, reproduction, and distribution by providing adequate credit to the authors and the source of publication.



Journal of Threatened Taxa

Building evidence for conservation globally

www.threatenedtaxa.org ISSN 0974-7907 (Online) | ISSN 0974-7893 (Print)

ARTICLE

CO-OCCURRENCE PATTERNS OF FISH COMMUNITIES IN LITTORALS OF THREE FLOODPLAIN LAKES OF THE ORINOCO RIVER, VENEZUELA

Gabriela E. Echevarría & Nirson González

26 June 2017 | Vol. 9 | No. 6 | Pp. 10249–10260 10.11609/jott.2710.9.6.10249-10260



For Focus, Scope, Aims, Policies and Guidelines visit http://threatenedtaxa.org/About_JoTT For Article Submission Guidelines visit http://threatenedtaxa.org/Submission_Guidelines For Policies against Scientific Misconduct visit http://threatenedtaxa.org/JoTT_Policy_against_Scientific_Misconduct For reprints contact <info@threatenedtaxa.org>

Partner



Threatened Taxa

Publisher/Host

Journal of Threatened Taxa | www.threatenedtaxa.org | 26 June 2017 | 9(6): 10249–10260

CO-OCCURRENCE PATTERNS OF FISH COMMUNITIES IN LITTORALS OF THREE FLOODPLAIN LAKES OF THE ORINOCO RIVER, VENEZUELA

Gabriela E. Echevarría¹ & Nirson González²

¹Laboratorio de Biología de Organismos, Centro de Ecología, Instituto Venezolano de Investigaciones científicas, Avenida Panamericana, kilómetro 11, Altos de Pipe, Caracas 1020-A Dirección postal apartado 21827, Miranda, Venezuela ²Laboratorio de Ecología de Peces, Estación de Investigaciones Hidrobiológicas de Guayana, Fundación La Salle de Ciencias Naturales. Campus Guayana, Avenida Alonso de Herrera, San Félix, 8051, Bolívar, Venezuela ¹hydropsichidae@gmail.com (corresponding author), ²nirson.gonzalez@fundacionlasalle.org.ve

Abstract: The co-occurrence patterns of fish communities in the littorals of three lagoons of the Orinoco River floodplain in Venezuela were studied during four hydrological phases: low, rising, high and falling waters, from 2008–2009, using null models. The analyses were made separately for each floodplain lake and for each habitat type within them. During low waters only one lake showed a segregated pattern in beaches covered with leaf litter, whereas in the other floodplain lakes the communities were randomly assembled in all habitats during the four hydrological phases. Despite the absence of a significant overall structure, several significantly aggregated and segregated species pairs were observed in the three lakes. The temporal variation might be the main factor responsible for the co-occurrence patterns observed in these floodplain lakes due to the periodic reshuffling of littoral habitats.

Keywords: Hydrological phases, local scale, null models, spatial segregation, temporal variation.

Resumen: Se estudiaron los patrones de coexistencia de las comunidades de peces en los litorales de tres lagunas de la planicie de inundación del río Orinoco durante cuatro fases hidrológicas: aguas bajas, ascenso, aguas altas y retirada de aguas desde 2008 a 2009, a través de la comparación con mediante modelos nulos. Los análisis se hicieron por separado para cada laguna y para cada tipo de hábitat dentro de cada laguna. Sólo en una de las lagunas se detectó un patrón segregado, en playas con fondos cubiertos de hojarasca, mientras que en las otras lagunas las comunidades estuvieron estructuradas al azar. A pesar de la ausencia de una estructura significativa, varios pares de especies significativamente agregados y segregados fueron observados en las tres lagunas. La variación temporal sería la principal responsable de los patrones de coexistencia de los ensambles de estas lagunas, debido a la constante reorganización de los hábitats en los litorales.

DOI: http://doi.org/10.11609/jott.2710.9.6.10249-10260 | ZooBank: urn:lsid:zoobank.org:pub:FC081609-5A7F-452B-8B3A-1E10B0B2FC65

Editor: Neelesh Dahanukar, Indian Institute of Science Education and Research (IISER), Pune, India. Date of publication: 26 June 2017 (online & print)

Manuscript details: Ms # 2710 | Received 09 April 2016 | Final received 18 February 2017 | Finally accepted 30 May 2017

Citation: Echevarría, G.E. & N. González (2017). Co-occurrence patterns of fish communities in littorals of three floodplain lakes of the Orinoco River, Venezuela. Journal of Threatened Taxa 9(6): 10249–10260; http://doi.org/10.11609/jott.2710.9.6.10249-10260

Copyright: © Echevarría & González 2017. Creative Commons Attribution 4.0 International License. JoTT allows unrestricted use of this article in any medium, reproduction and distribution by providing adequate credit to the authors and the source of publication.

Funding: This research was co-funded by Wildlife Conservation Society - Programa de Conservación de la Cuenca del Río Caura and Fundación La Salle de Ciencias Naturales through Conoco Philips.

Competing interests: The authors declare no competing interests.

Author Details: GABRIELA ECHEVARRÍA recently completed her PhD studies in ecology in the Venezuelan Institute of Scientific Research. NIRSON GONZÁLEZ is a researcher in the Station of Hydrobiological Research of La Salle Foundation of Natural Sciences, where he is in charge of the Laboratory of Fish Ecology and the Collection of Fishes of Guayana.

Author Contribution: The first author designed the study and wrote the manuscript. The second author carried out the field surveys of this study and compiled the data.

Acknowledgements: The authors wish to thank Carmen Montaña and Galo Buitrón Jurado for their suggestions to improve earlier versions of the manuscript. The data from Aricagua and Paramuto were obtained as part of the activities of the Program of Conservation of the Caura River Basin leaded by Wildlife Conservation Society. The sampling activities in Mamo were financed by Conoco Philips through the Organic Law for Scientific Investigation, Ministry of Science and Technology of Venezuela, through the project CON-EDIHG 23940 carried out by the staff of the Estación de Investigaciones Hidrobiológicas de Guayana of Fundación La Salle de Ciencias Naturales. Thanks also to Félix Daza and Marly Medina for their assistance in the field and Francis Mass for her assistance in the identification of the fishes.



ISSN 0974-7907 (Online) ISSN 0974-7893 (Print)





INTRODUCTION

The recognition of patterns of species co-occurrence within communities, as well as their causative mechanisms, has been a main goal in ecology. Recent models have assumed that communities are randomly assembled (Hubbell 2001); however, evidence from freshwater fish communities in tropical floodplains highlights the importance in their organization of factors such as biotic interactions (Winemiller 1996; de Mérona & de Mérona 2004; Barili et al. 2011), species–habitat associations (Peres-Neto 2004; Rodrigues et al. 2013) and environmental filtering (Rondón Suárez et al. 2004; de Melo et al. 2009).

Null models of species co-occurrence have been applied to infer the influence of biotic interactions in the structure of communities. Since Diamond (1975) proposed his assembly rules, several null models of species co-occurrence have been proposed (Connor & Simberloff 1979; Gotelli 2000). These have been employed to assess whether communities are randomly assembled or if they show aggregated or segregated patterns of species co-occurrences, and to identify the mechanisms behind those patterns. A segregated pattern refers to the tendency of the species within a community to avoid each other generating a checkerboard arrangement, whereas an aggregated pattern indicates that species pairs coexist together (Stone & Roberts 1992). Diamond (1975) originally proposed that species with highly similar niches will segregate spatially, while aggregated species pairs will indicate a differentiation in niche dimensions; however, factors such as predation have also been proposed to produce segregated patterns within fish communities (Jackson et al. 1992).

The application of null models in the analysis of freshwater fish communities has produced mixed results regarding the mechanisms behind co-occurrence patterns. For example some authors have concluded that fish communities are structured by environmental conditions (Peres-Neto 2004; Hoeinghaus et al. 2006), while others have indicated that there is a combined influence of biotic interactions and environmental conditions (Jackson et al. 1992; Arrington et al. 2005). All have found that fish communities exhibit nonrandom patterns of species co-occurrence, supporting the idea that freshwater fish communities are governed by ecological filters (Götzenberger et al. 2011) either environmental or biotic.

Tropical floodplain fish communities inhabit highly seasonal environments. During dry periods fish experience low availability of food and suitable habitats. Echevarría & González

Reductions in the overlap of diets and habitat use occurs during this phase (Winemiller & Pianka 1990), which has been suggested to reduce interspecific competition (Winemiller 1996). During flooded periods rivers overflow their banks and water covers most of the plain, offering increased availability of food and connectivity among habitats (Junk & Wantzen 2004). Consequently, species are more randomly distributed (González et al. 2009; Fernandes et al. 2013). As a result, seasonal variations in water depth are accompanied by differences in the structure of fish communities (Lowe-McConnell 1975; Winemiller 1996).

Winemiller et al. (2008) pointed out that these communities are regulated by stochastic factors during rising waters, and that as water levels start to drop communities become regulated by density-dependent processes driven by food limitation and predation, giving place to patterns of spatial segregation. During rising and falling waters environmental conditions can change very quickly and communities may not have enough time to become saturated, consequently they exhibit random patterns of species co-occurrence (Arrington et al. 2005). In the littoral zones of tropical floodplains, seasonal variations in water depth make habitats expand and contract periodically, so changes in the structure of the fish communities are expected due to constant episodes of colonization and extinctions (Arrington & Winemiller 2006). Thus, these habitats are well suited for the study of species co-occurrence patterns throughout hydrological seasons at a local scale. At this spatial scale, interspecific interactions can generate biotic assembly rules in communities shaped by environmental conditions (Thorp et al. 2008; Götzenberger et al. 2011). As Arrington et al. (2005) stated, freshwater fish species co-occurrence patterns at a local scale still remain an open question. Another question that has not been sufficiently explored is how patterns change across hydrological phases.

The main goal of this study was to explore the spatial and temporal species co-occurrence patterns in the littorals of three floodplain lakes of the Orinoco River throughout one hydrological cycle. These floodplain lakes are characterized by high fish species diversity, and also by notable changes in environmental conditions across hydrological phases, which make them ideal to study temporal variation in species co-occurrence patterns. On February 2016, the Venezuelan National Executive approved a decree that commands the exploitation of gold, diamonds and other minerals for the area named the mining arch (Presidency of the Republic of Venezuela 2016), which encompasses almost the entire area of the Orinoco River floodplain. Such mining activities threaten fish populations in this area, highlighting the importance of the present research.

First, we describe the fish communities found in the three lakes and assess their changes throughout hydrological phases. It was hypothesized that the fish communities in these littorals should exhibit a segregated pattern during low waters as a strategy to avoid interspecific competition and predation, and a random pattern during the rest of the hydrological cycle. Secondly, it was hypothesized that during low waters there should be a higher number of spatially segregated species pairs with respect to the other phases.

MATERIALS AND METHODS

Study area

The study was conducted in the floodplain of the middle Orinoco River. The lakes Aricagua (7.58N–65.16W - 7.54N–65.09W) and Paramuto (7.56N–65.01W - 7.53N–54.99W) are located close to the mouth of Caura River with the Orinoco in the southern bank of the Orinoco, at the northern end of the Guayana Shield. These two lakes are separated by a distance of 10.33km. Mamo (8.45N–63.15W - 8.4N–63.06W), is located at 234 from the other lakes, in the northern bank of the Orinoco. The physical and chemical characteristics of the

water were obtained through measurements with an YSI 556-01 multiparametric probe: dissolved oxygen (mg/l), pH and conductivity (w/mk) and a measuring tape: water depth (m). (Fig. 1)

Samplings

Fishes were collected through diurnal seining (4m x 1.5m, 0.5cm mesh) from 2008-2009 covering the four phases of a hydrological cycle: August (HW), November (FW), February (LW) and May (RW). During each phase, 13 sites were sampled in Aricagua and Paramuto, and 20 in Mamo due to its greatest extension. Sampling sites were chosen if they had at least 10m through which the seine could be hauled. At each site, the seine was hauled three times through an approximate distance of 10m. In Aricagua the average distance between sites was of 2.24km (range 0.12-5.76 km), in Paramuto of 1.09km (0.60-2.15 km) and in Mamo of 1.56km (0.093-4.70 km). The habitats were characterized by a visual inspection, according to the area covered by each type of substrate (>50%). See Table 1 for the types of habitats per season and the number of sites per habitats sampled.

All collected individuals were fixed in 10% formalin, and transported to the laboratory of Fish Ecology of Fundación La Salle de Ciencias Naturales, Campus Guayana, where they were identified to the species level when possible (Machado-Allison 1973; Géry 1977; Vari 1989a,b; Walsh 1990; Taphorn 1992; Mago-Leccia 1994;

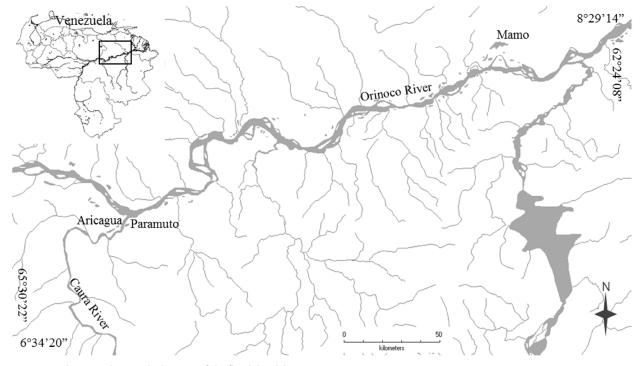


Figure 1. Study area indicating the location of the floodplain lakes.

Table 1. Habitats and number of sites per habitat sampled in the lakes during each hydrological phase (LF: beaches with bottoms covered with leaf litter, AV: beaches with patches of aquatic vegetation, FS: flooded shrubs, WD: beaches with patches of woody debris, G: grasslands, SB: sand beaches).

Hydrological	Habitat	Number of sites					
phase	Habitat	Aricagua	Paramuto	Mamo			
	LF	13	8	-			
	AV	-	-	10			
	FS	-	2	-			
High waters	WD	-	3	-			
	G	-	-	5			
	SB	-	-	5			
	LF	5	13	-			
Falling waters	AV	8	-	9			
	SB	-	-	11			
Low waters	LF	9	7	-			
	AV	4	-	11			
	WD	-	6	-			
	SB	-	-	9			
	LF	13	12	-			
	AV	-	-	11			
Rising waters	WD	-	1	-			
	SB	-	-	9			

Machado-Allison 1995; Vari et al. 1995; Lasso & Machado-Allison 2000; Lasso 2004; Malabarba 2004; Sabaj 2005; Covain & Fisch-Muller 2007; Mariguela et al. 2016), and finally deposited in the Ichthyological Collection of the Estación de Investigaciones Hidrobiológicas de Guayana (CRI-EDHIG) belonging to the Fundación La Salle de Ciencias Naturales, Campus Guayana (catalog numbers: 3794 - 7716).

Data analysis

To explore the organization patterns of the fish communities in the littorals of the three floodplain lakes according to the habitat types and hydrological phases, non-metric multidimensional scaling (NMDS) ordinations were carried out using Bray-Curtis similarity measures on log (x+1) transformed abundances per species at each site. Permutation based multivariate analyses of variance (PERMANOVA) (Clarke & Warwick 2001) based on 1000 randomizations were used to determine whether the fish assemblages formed significantly different clusters. The null hypothesis tested was of no difference in community compositions, with the significance tested checked at α = 0.05. The NMDS and PERMANOVA analyses were carried out with the software PRIMER (Clarke & Gorley 2006).

Pair-wise comparisons among hydrological phases and among habitats were also carried out with PRIMER.

Species presence-absence matrices per site were constructed with data from each floodplain lake to run null models of co-occurrence. These were conducted separately for each habitat type and hydrological phase in order to avoid biases raised from variation due to habitat heterogeneity. Those habitats with less than five sites per hydrological phase were excluded from the analyses, as well as the sites with only one species, which resulted in five observed matrices from Aricagua, five from Paramuto and eight from Mamo. The following habitats were excluded from the analyses because a lack of sufficient sites (less than five): Aricagua: beaches with patches of aquatic vegetation - low waters; Paramuto: flooded shurbs - high waters, beaches with patches of woody debris - high and rising waters; Mamo: flooded grassland - high waters.

Simulated matrices were constructed using an algorithm, which maintains the rows (species) fixed and the columns (sites) equiprobable. This algorithm assumes that each site has the same probabilities of being colonized, but the dispersal abilities of the species are based on the data in the observed matrices. It has good type I error properties and is appropriate to analyze sampling lists obtained through the same sampling effort (Gotelli 2000). The C-score (average number of significant pairs in a matrix) was chosen as the metric of spatial segregation. This score performs well with the fixed - equiprobable algorithm (Gotelli 2000; Ulrich & Gotelli 2013). For each of the 18 observed matrices, the C-score was calculated and compared with C-scores from 9,999 simulated matrices.

The Z index was used to identify the significance of the C-score. Values of Z below -2 or above 2 indicate a statistical significance approximate to 5% error (Ulrich 2008). The decision criteria also considered that the observed value of the C-score was greater than the simulated. Non-significant C-scores denote random species co-occurrence while significant ones indicate a more segregated pattern of co-occurrence than expected by chance (Ulrich 2008). The null model analyses were performed in the software PAIRS (Ulrich 2008). This program also renders those pairs of species within a matrix that show significant aggregation or segregation (p <0.05), with their respective C-scores and Z values. Positive scores of the Z index indicate segregation between species pairs, whereas negative ones indicate aggregation.

RESULTS

Fish communities

The three lakes differed in their environmental conditions. Aricagua and Paramuto tended to be more acidic, whereas Mamo showed higher water pH and conductivity (Table 2). Mamo was the deepest of the three. The water level fluctuated around 1.5m in Aricagua, 2.1m in Paramuto and 2.6m in Mamo across hydrological phases. In Mamo 193 fish species were registered, 103 in Aricagua and 98 in Paramuto. The complete list of collected fish species is shown in Appendix 1. The number of species used in the co-occurrence analyses (those collected more than once) and their abundances per season and per habitat are shown in Table 2. Overall, the fish communities were significantly different among lakes (P<0.05) but not among hydrological phases (Fig. 2). Nevertheless, within each lake, there were significant differences (P<0.05) among habitat types as well as among hydrological phases (Fig. 3).

Pair-wise tests detected significant differences between all hydrological phases in Aricagua (HW,LW: t=2.28, P=0.001; HW,FW: t=1.78, P=0.001; HW,RW: t=1.74, P=0.001; LW,FW: t:1.88, P=0.001; LW,RW: t=2.46, P=0.001; FW,RW: t=1.93, P=0.001). In Mamo there were significant differences between all habitats (G,AV: t=1.52, P=0.01; G,SB: t=1.36, P=0.02; AV,SB= t=0.03, P=0.03), and also between all hydrological phases (HW,LW: t=2.28, P=0.001; HW,FW: t=1.65, P=0.002; HW,RW: t=2.05, P=0.001; LW,FW: t:2.50, P=0.001; LW,RW: t=2.41, P=0.001; FW,RW: t=2.32, P=0.001). In Paramuto, there were significant differences between FS and WD (t=1.22, P=0.19). The other habitats were marginally different (FS,LF: t=1.11, P=0.07; LF,WD: t=1.13, P=0.08). Finally, in this lake there were significant differences in composition between all hydrological phases as well (HW,LW: t=1.80, P=0.001; HW,FW: t=1.72, P=0.001; HW,RW: t=1.68, P=0.001; LW,FW: t:1.53, P=0.001; LW,RW: t=1.80, P=0.001; FW,RW: t=1.48, P=0.002).

Co-occurrence patterns of the fish communities

The null model analyses in the three floodplain lakes indicated that the co-occurrence patterns of the fish communities were not different from random during the four hydrological phases. The only exception was in Mamo during low waters in sandy beaches (Table 3). The latter scored an observed C index significantly higher than the simulated, showing a segregated pattern.

Species pairs with significant patterns of co-occurrence The highest number of pairs with significant patterns

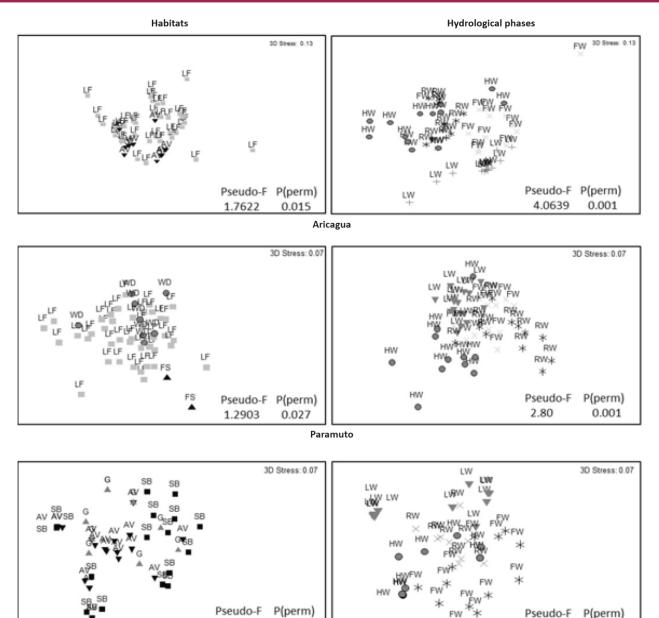
3D Stress: 0.02 MamoHW MamoRW MamoLW_{Mamo}FW AricaguaFW AricaguaRW ParamutoRW AricaguaHW ParamutoFW ParamutoHW ParamutoLW Pseudo-F P(perm) La 3.1703 0.003 Ph 1.0551 0.387

Figure 2. NMDS ordination of spatial – temporal variation of the fish assemblages and PERMANOVA results by lakes (La) and hydrological phases (Ph).

Table 2. Conditions (MD: maximum water depth, Con: conductivity, DO: dissolved oxygen), number of species used in the analyses (NS) and their abundances (A) per habitat and phase in the three lakes.

Conditions		ARICAGUA		PARA	мито	МАМО	
Area (km²)		5.7		2		18	
MD (r	n)	7		9		12	
рН		5.02		5.18		6.48	
Con. (w,	/mk)	11	.58	11.65		31.26	
DO (mg/l)		6.	.02	5.	.36	5.16	
Hydrological Phase	Habitat	NS A		NS	A	NS	А
	LF	14	6430	9	338	-	-
High waters	AV	-	-	-	-	8	176
	SB	-	-	-	-	4	98
Falling waters	LF	13	1570	15	668	-	-
	AV	13	1827	-	-	20	3843
	SB	-	-	-	-	14	8139
	LF	25	5688	13	1007	-	-
Low Waters	AV	-	-	-	-	9	127
LOW Waters	WD	-	-	17	4604	-	-
	SB	-	-	-	-	4	535
	LF	21	6361	21	6361	-	-
Rising waters	AV	-	-	-	-	11	1189
	SB	-	-	-	-	10	6663

of co-occurrence was registered in Aricagua. Most pairs were observed during low waters in Aricagua, whereas in Mamo they were observed during falling and low waters (Table 4). In Paramuto there were only two significantly



Mamo



0.005

2.0682

co-occurring pairs during raising waters, and one during falling waters. Contrary to what had been hypothesized, most pairs showed an aggregated pattern in Aricagua, Paramuto and Mamo (Table 4).

Overall, the highest number of significantly cooccurring species pairs was found in the beaches with bottoms of leaf litter in Aricagua, with 15 species showing an aggregate pattern and eight a segregated pattern (Table 4, Fig. 4). The analyses did not detect any significantly co-occurring species pair in the flooded grasses or in the beaches with patches of woody debris (Table 4).

In Aricagua during low waters the small *Microcharacidium eleotrioides* (Characiformes, Crenuchidae) was most frequently segregated with other species, including the Characiformes *Semaprochilodus kneri* and *Triportheus auritus*, the catfish *Pimelodus blochii* and the cichlid *Geophagus* sp. (Fig. 4). Other segregated pairs were formed by the small engraulids *Anchoviella manamensis* and *A. perezi* with *P. blochii* and the hemiodontid *Hemiodus unimaculatus* respectively. On the other hand, *S. kneri*, *P. blochii*, *T.*

*

4.8924

0.001

Table 3. Observed (obs), simulated (sim) and Z-index of the parameters C-score and Br in each habitat type in the three lakes during each hydrological phase. Bold fonts indicate values of Z with significant probabilities (P≤0.05) at the 5% error level, and an observed score higher than the simulated.

	Habitat			Aricagua		Paramuto			Mamo		
Phase			Obs	Sim	Z-In	Obs	Sim	Z-In	Obs	Sim	Z-In
High Waters	LF	C- score	0.071	0.083	-1.94	0.12	0.13	-0.78			
	AV SB								0.134 0.15	0.158 0.12	-0.82 0.65
Falling Waters	LF	C-score	0.126	0.144	-1.15	0.089	0.087	0.46			
	AV SB		0.101	0.126	-2.53				0.09 0.102	0.096 0.119	-1.09 -1.75
Low Waters	LF	C-score	0.112	0.105	1.62	0.12	0.14	-1.80			
	AV								0.102	0.124	-1.88
	WD SB					0.144	0.150	-0.59	0.231	0.153	2.25
Rising Waters	LF	C-score	0.075	0.088	-3.38	0.078	0.085	-0.81			
	AV SB								0.136 0.072	0.133 0.084	0.22 -1.29

Table 4. Number of significant positive (P) and negative (N) species pairs per lake and per habitat type during each hydrological phase.

Hydrological phase	Habitat	Aricagua		Para	muto	Mamo	
		Р	N	Р	N	Р	N
	LF	3	1	0	0	-	-
High waters	AV	-	-	-	-	0	0
	SB	-	-	-	-	0	0
	LF	0	0	1	0	-	-
Falling waters	AV	0	0	-	-	0	1
	SB	-	-	-	-	3	0
	LF	8	6	0	0	-	-
	AV	-	-	-	-	0	0
Low waters	WD	-	-	0	0	-	-
	SB	-	-	-	-	0	2
	LF	4	1	2	0	-	-
Rising waters	AV	-	-	-	-	0	0
	SB	-	-	-	-	0	0

auritus and Geophagus sp co-occurred together. The other aggregations were between two small engraulids, *A. perezi* and *Anchoviella lepidentostole*, and between the small characids *Moenkhausia colletti* and *M. jamesi*. During rising waters, *M. colletti* and *Hemigrammus micropterus* were segregated, and the latter was aggregated with its congener *H. gracilis*. Other species of *Hemmigrammus* were also involved in aggregations, including *H. vonderwinkleri* with *H. tridens* and *H.* rhodostomus. The medium-sized Brycon falcatus and the small cichlid Dicrossus filamentosus were aggregated as well. In high waters, only one segregated pair was detected: *M. colletti* and *H. gracilis*. The other pairs were aggregated, and included the small lebiasinid *Nannostomus unifasciatus* and *N. eques*, the former with the cichlid Mesonauta egregius and the latter with *Hypophthalmus marginatus* (Fig. 4).

In Paramuto, all the significant patterns between

4). These consisted of two pairs of segregated species, represented by *A. perezi* with the small characid *Aphyocharax alburnus*, and the small catfish *Pimelodella* sp. with the characid *Moenkhausia* aff. *newtoni* (Fig. 4). During falling waters, the only significant segregation was detected in beaches with patches of aquatic vegetation, which involved *A. perezi* and the synbranchid *Synbranchus marmoratus* (Fig. 4). During this phase all pairs of significantly co-occurring species in sand beaches were aggregated and involved the small characids *Hemigrammus* sp. *arriba* with *H. micropterus*, *H. marginatus* with *Pristella maxillaris* and the annual cyprinodontiform *Poecilia reticulata* with *M. ternetzi*.

DISCUSSION

Co-occurrence patterns of the fish communities in the floodplains of the Orinoco River

The significant spatial variation in the composition of fish communities both among and within lakes indicates that the studied communities were structured at least partially by environmental conditions, supporting an environmental filtering process (Southwood 1977; Poff 1997; Lima & Melo 2009). The spatial separation of Mamo from the other lakes might have contributed to its differing fish population composition, although other factors such as its greater surface area could also have contributed to its greater species richness, while the acidity in Aricagua and Paramuto might explain their lower richness (Jackson et al. 2001).

The overall randomness in co-occurrence patterns of fish communities across hydrological phases in the littorals of the three lakes differed from what has been observed in other systems (Jackson et al. 1992; Arrington et al. 2005; Horner-Devine et al. 2007) where nonrandom patterns in fish communities have been observed. The randomness found in our lakes suggests that even during low waters deterministic processes such as interspecific competition and predation are not the strongest influences on the structure of fish communities in the Orinoco floodplains lakes, at least at the local scale. The last factor differs from the increasing role of biotic interactions found in low waters in tropical floodplains in other watercourses in Venezuelan llanos (Winemiller 1996). A random pattern has been described also in the floodplain of the Cinaruco River, an affluent of the Orinoco (Montaña et al. 2015).

Hoeinghaus et al. (2006) found that the fish communities in temperate systems tend to show a nonrandom pattern when examined at a regional scale,

but that these shift to randomness when examined at a local scale. This has been attributed to the temporal variation in aquatic systems at smaller scales. Temporal variation has been signaled as the main source of disturbance in aquatic systems (Townsend 1989; Jackson et al. 2001), and this could be the key factor behind the general randomness in the co-occurrence patterns of the fish communities in our floodplain lakes at the local scale. The changes in the water levels across hydrological phases might create a disturbance through the constant reshuffling of the habitats, where deterministic processes would not have sufficient time to influence the assembly of these fish communities, as proposed by Townsend (1989) in the mobility control model. This model has been proposed as the better explanation of the community assembly patterns in other floodplain systems of the Orinoco (Arrington et al. 2005; Arrington & Winemiller 2006).

Fish assembly patterns in patchy habitats of tropical floodplains are influenced by the age of patches and their structural complexity (Arrington et al. 2005). The masses of aquatic vegetation in this study, although considered highly complex structurally, are also influenced by the seasonal changes (Valbo-Jørgensen 2000); indeed during low waters most aquatic vegetation dies (Machado-Allison 2005). Consequently, there may not be sufficient time for fish communities to become saturated. Similar processes might be acting on the communities in patches of woody debris. On the contrary, the sand beaches and those with bottoms of leaf litter tended to last more across seasons (Authors pers. obs.), which would explain why these habitats had a nonrandom pattern evidenced by more pairs of aggregated and segregated species with respect to the others.

Species pairs with significant patterns of co-occurrence

Despite the tendency to randomness in the communities' co-occurrence patterns, several aggregated and segregated species pairs were observed in the three floodplain lakes, even though these did not endure through the whole hydrological cycle. Considering that the analyses were conducted separately for each habitat type, those segregated species cannot be explained by habitat segregation sensu Gotelli et al. (1997), suggesting that ecological segregation (Gotelli et al. 1997) might be one explanation for the existence of these pairs. For instance, the small-bodied insectivorous M. eleotrioides was the most frequently involved in segregations with several other small and medium sized insectivorous species such as P. blochii, T. auritus or Geophagus sp. (Taphorn 1992; González & Vispo 2004;

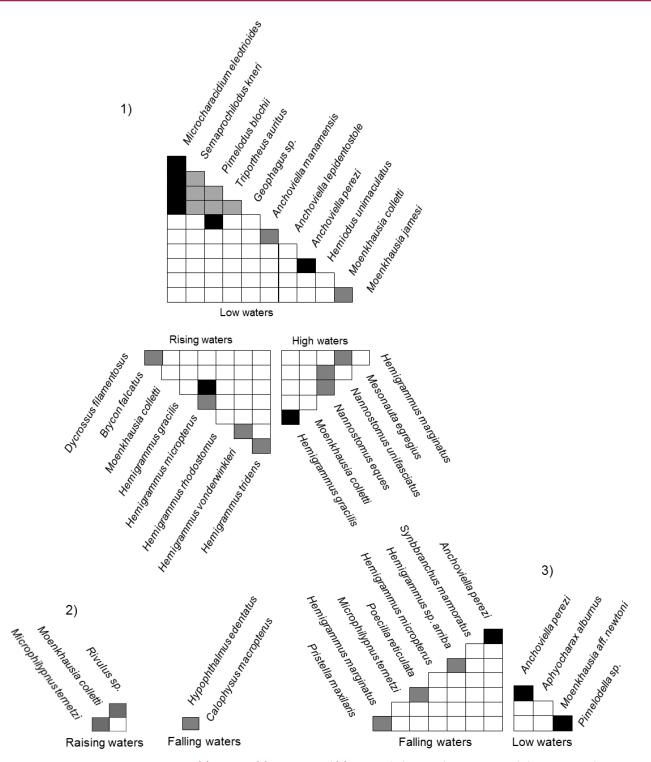


Figure 4. Species co-occurrence patterns in (1) Aricagua, (2) Paramuto and (3) Mamo. Black rectangles: segregation, light gray rectangles: aggregation, white rectangles: random.

species pairs took place in beaches with bottoms of leaf litter, and were all aggregated (Table 4). During raising waters these involved the annual cyprinodontiform *Rivulus* sp with *M. colletti* and the later with the very small gobiiform *Microphilypnus ternetzi* (Fig. 4). During

falling waters the only aggregation registered was between the medium sized catfishes *Hypophthalmus edentatus* and *Calophysus macropterus*.

In Mamo, during low waters the pairs with significant co-occurrences were observed in sand beaches (Table

Mérona & Rankin-de-Mérona 2004). This could be a strategy of *M. eleotrioides* to avoid competition. For other characins a partition of foraging patches has been described as a mechanism that might relieve interspecific competition (Ceneviva-Bastos et al. 2010). The same mechanism could be intervening in the segregations among the small insectivorous characins M. colletti, H. gracilis and H. micropterus, that between M. aff. newtoni with Pimelodella sp., and among A. perezi with the insectivores H. unimaculatus and A. alburnus. In contrast, the segregation between A. perezi and S. marmoratus, and that between P. blochii and A. manamensis might be a result of an intense predation, since P. blochii and S. marmoratus can feed on small fishes (Malabarba et al. 2013). Further research is needed, however, to corroborate our assumptions.

On the other hand, there were several aggregated species pairs in the three lakes, but predominantly in Aricagua during low waters, which were not expected, particularly among small-sized insectivorous species (Taphorn 1992; González & Vispo 2004). An interesting pattern was showed by the *Hemigrammus* species in Aricagua and Mamo, all of which tended to be aggregated. These were mostly small-sized species that have an opportunistic life strategy and feed upon small invertebrates and seeds and also shared a habitat affinity (Montaña et al. 2008). This pattern could be a result of the natural disturbance, allowing ecologically similar species to coexist by keeping potential better competitors at lower densities and by propitiating frequent dispersal processes among patches (Townsend 1989).

In summary, the fish communities in littorals of the Orinoco floodplain lakes seem to be influenced by two forces. The environmental conditions operate as filters acting at the regional and the local scales to determine community composition in each lake and habitat type, respectively. Temporal variation, through the disturbance of habitats, does not allow sufficient time for deterministic processes to influence community assembly, producing random patterns of species cooccurrence. Biotic interactions such as competition and predation seem to have an influence in the distribution patterns of only certain species and only during certain periods of the hydrological cycle. Thus species coexistence in these communities could be better explained under the mobility control model at the local scale. These results expose the need to further explore the co-occurrence patterns in tropical floodplain lakes.

REFERENCES

- Arrington, D.A. & K.O. Winemiller (2006). Habitat affinity, the seasonal flood pulse, and community assembly in the littoral zone of a Neotropical floodplain river. *Journal of the North American Benthological Society* 25: 126–141; http://doi.org/10.1899/0887-3593(2006)25[126:HATSFP]2.0.CO;2
- Arrington, D. A., K.O. Winemiller & C. Layman (2005). Community assembly at the patch scale in a species rich tropical river. *Oecologia* 144: 157–67; http://doi.org/10.1007/s00442-005-0014-7
- Barili, E., A.A. Agostinho, L.C. Gomes & J.D. Latini (2011). The coexistence of fish species in streams: relationships between assemblage attributes and trophic and environmental variables. *Environmental Biology of Fishes* 92: 41–52; http://doi.org/10.1007/ s10641-011-9814-2
- Ceneviva-Bastos, M., L. Casatti & D.C. Rossa-Feres (2010). Meso and microhabitat analysis and feeding habits of small nektonic characins (Teleostei: Characiformes) in Neotropical streams. *Zoologia* 27: 191– 200; http://doi.org/10.1590/S1984-46702010000200006
- Clarke, K.R. & R.M. Warwick (2001). Change in Marine Communities: An Approach to Statistical Analysis and Interpretation. Second Edition. Plymouth Marine Laboratory. Plymouth: PRIMER - E, 172pp.
- Clarke, K.R. & R.N. Gorley (2006). *PRIMER v6: User Manual/Tutorial*. Plymouth Marine Laboratory. Plymouth: PRIMER - E, 192pp.
- Connor, E.F. & D. Simberloff (1979). The assembly of species communities: chance or competition? *Ecology* 60: 1132–1140; http://doi.org/10.2307/1936961
- **Covain, R. & S. Fisch-Muller** (2007). The genera of the Neotropical armored catfish subfamily Loricariinae (Siluriformes : Loricariidae): a practical key and synopsis. *Zootaxa* 40: 1–40.
- Diamond, J. (1975). Assembly Rules, pp. 342–444. In: Cody, M. & J. Diamond (eds.). *Ecology and Evolution of Communities*. Cambridge, Harvard University Press, 560pp.
- Fernandes, I. M., R. Henriques-Silva, J. Penha, J. Zuanon & P.R. Peres-Neto (2013). Spatiotemporal dynamics in a seasonal metacommunity structure is predictable: the case of floodplainfish communities. *Ecography* 37: 464–475; http://doi.org/10.1111/ j.1600-0587.2013.00527.x
- González, N. & C. Vispo (2004). Ecología trófica de algunos peces importantes en lagunas de inundación del bajo río Caura, Estado Bolívar, Venezuela. *Memoria de la Fundación La Salle de Ciencias Naturales*, "2003": 147–183.
- González, N., C. Lasso & J. Rosales (2009). Stability and spatiotemporal structure in fish assemblages of two floodplain lagoons of the lower Orinoco River. *Neotropical Ichthyology* 7: 719–736; http:// doi.org/10.1590/S1679-62252009000400022
- Gotelli, N.J., N. Buckley & J. Wiens (1997). Co-occurrence of Australian birds: Diamond's assembly rules revisited. *Oikos* 80: 311–324; http://doi.org/10.2307/3546599
- Gotelli, N.J. (2000). Null model analysis of species co-occurrence patterns. *Ecology* 81: 2606– 2621; http://doi.org/10.1890/0012-9658(2000)081[2606:NMAOSC]2.0.CO;2
- Gotelli, N.J. & D.J. McCabe (2002). Species Co-Occurrence: A Meta-Analysis of J. M. Diamond's Assembly Rules Model. *Ecology* 83: 2091-2096; http://dx.doi.org/10.2307/3072040.
- Götzenberger, L., F. de Bello, K.A. Bråthen, J. Davison, A. Dubuis, A. Guisan, J. Lepš, R. Lindborg, M. Moora, M. Pärtel, L. Pellissier, J. Pottier, P. Vittoz, K. Zobel & M. Zobel (2011). Ecological assembly rules in plant communities-approaches, patterns and prospects. *Biological Reviews* 87: 111–127; http://doi.org/10.1111/j.1469-185X.2011.00187.x
- Géry, J. (1977). Characoids of The World. T.F.H. Publications, Inc. Ltd., Neptune City, 672pp.
- Hoeinghaus, D.J., K.O. Winemiller & J.S. Birnbaum (2006). Local and regional determinants of stream fish assemblage structure : inferences based on taxonomic vs. functional groups. *Journal of Biogeography* 34: 1–15; http://doi.org/10.1111/j.1365-2699.2006.01587.x

Horner-Devine, M.C., J.M. Silver, M. Leibold, B.J. Bohannan, R.K.

Colwell, J.A. Fuhrman, J.L. Green, C.R. Kuske, J.B.H. Martiny, G. Muyzer, L. Ovreås, A.L. Reysenbach & V.H. Smith (2007). A comparison of taxon co-occurrence patterns for macro- and microorganisms. *Ecology* 88: 1345–53; http://doi.org/10.1890/06-0286

- Hubbell, S. (2001). The Unified Neutral Theory of Biodiversity and Biogeography. New Jersey, Princeton University Press, 390pp.
- Jackson D., P.R. Peres-Neto & J.D. Olden (2001). What controls who is where in freshwater fish communities - the roles of biotic, abiotic, and spatial factors. *Canadian Journal of Fisheries and Aquatic Science* 58: 157–170; http://doi.org/10.1139/f00-239
- Jackson, D., K.M. Somers & H.H. Harvey (1992). Null models and fish communities: evidence of nonrandom patterns. *The American Naturalist* 139: 930–951.
- Junk, W. & K. Wantzen (2004). The flood pulse concept: new aspects, approaches and applications - an update, pp. 117–141. In: Welcomme R. & T. Petr (eds.). Proceedings of the Second International Symposium on the Management of Large Rivers for Fisheries. Bangkok, FAO Regional Office for Asia and the Pacific, 370pp.
- Lasso, C. (2004). Los peces de la Estación Biológica El Frío y Caño Guaritico (estado Apure), Llanos del Orinoco, Venezuela. Madrid, UNESCO, Comité Español del Programa Hombre y Biósfera - Red IberoMaB, 245pp.
- Lasso, C. & A. Machado-Allison (2000). Sinopsis de las especies de peces de la familia Cichlidae presentes en la cuenca del río Orinoco: claves, diagnosis, aspectos bio - ecológicos e ilustraciones. Universidad Central de Venezuela, Facultad de Ciencias, Instituto de Zoología Tropical, Museo de Biología, Caracas, 171pp.
- Lima T., F.L. Tejerina-Garro & C.E. de Melo (2009). Influence of environmental parameters on fish assemblage of a Neotropical river with a flood pulse regime, central Brazil. *Neotropical Ichthyology* 7: 421–428; http://doi.org/10.1590/S1679-62252009000300009
- Lowe-McConnell, R.H. (1975). Fish Communities in Tropical Freshwaters. Their Distribution, Ecology and Evolution. Longman Inc., New York, 337pp.
- Machado-Allison, A. (1973). Contribución al conocimiento de la taxonomía del género Cichla (Perciformes: Cichlidae) en Venezuela. Parte II. Acta Biologica Venezuelica 8: 155–205.
- Machado-Allison, A. (1995). Sinopsis de las especies de la subfamilia Serrasalminae presentes en la cuenca del Orinoco: claves, diagnosis e ilustraciones. Serie Espe. Universidad Central de Venezuela, Facultad de Ciencias, Instituto de Zoología Tropical, Museo de Biología, Caracas, 91pp.
- Machado-Allison, A. (2005). Los Peces de Los Llanos de Venezuela: Un Ensayo sobre su Historia Natural, 2nd edition. Caracas, Consejo de Desarrollo Científico y Humanístico, Universidad Central de Venezuela, 144pp.
- Mago-Leccia, F. (1994). Electric Fishes of The Continental Waters of America. Fundación para el Desarrollo de las Ciencias Físicas, Matemáticas y Naturales, Caracas, Venezuela, 226pp.
- Malabarba, M. (2004). Revision of the Neotropical genus *Triportheus* Cope, 1872 (Characiformes: Characidae). *Neotropical Ichthyology* 2:167–204; http://doi.org/10.1590/S1679-62252004000400001
- Malabarba, L.R., P.C. Neto, V.A. Bertaco, T.P. Carvalho, J.F. Santos & L.G.S. Artioli (2013). Guia de identificação dos peixes da bacia do rio Tramandaí. Porto Alegre, Ed.Via Sapiens, 140pp.
- Mérona, B. de & J. Rankin-de-Mérona (2004). Food resource partitioning in a fish community of the central Amazon floodplain. *Neotropical Ichthyology* 2: 75–84; http://doi.org/10.1590/S1679-62252004000200004
- Montaña, C.G., C.A. Layman & D.C. Taphorn (2008). Comparison of fish assemblages in two littoral habitats in a Neotropical morichal stream in Venezuela. *Neotropical Ichthyology* 6: 577–582; http:// doi.org/10.1590/S1679-62252008000400005
- Montaña, C.G., C.A. Layman & K.O. Winemiller (2015). Species-area relationship within benthic habitat patches of a tropical floodplain river: An experimental test. *Austral Ecology* 40(3): 331–336; http:// doi.org/10.1111/aec.12218

- Peres-Neto, P.R. (2004). Patterns in the co-occurrence of fish species in streams: the role of site suitability, morphology and phylogeny versus species associations. *Oecologia* 140: 352–60; http://doi. org/10.1007/s00442-004-1578-3
- Poff, N. (1997). Landscape filters and species traits: towards mechanistic understanding and prediction in stream ecology. *Journal of the North American Benthological Society* 16: 391–409; http://doi.org/10.2307/1468026
- Presidencia de la Republica de Venezuela (2016). Decreto N° 2.248 mediante el cual se crea la zona de Desarrollo Estratégico Nacional "Arco Minero". Gaceta Oficial de la República Bolivariana de Venezuela N° 40.855, año CXLIII – mes V: 426512–426521.
- Rodrigues, M., T.M. Mattos, J.L. Borges & F.G. Araújo (2013). Habitat preferences of common native fishes in a tropical river in southeastern Brazil. *Neotropical Ichthyology* 11: 871–880; http:// doi.org/10.1590/S1679-62252013000400015
- Rondón-Suárez, M.P. & A.C. Catella (2004). Factors regulating diversity and abundance of fish communities in Pantanal lagoons, Brazil. Fisheries Management and Ecology 11(1): 45–50; http://doi. org/10.1111/j.1365-2400.2004.00347.x
- Sabaj, M.H. (2005). Taxonomic assessment of Leptodoras (Siluriformes: Doradidae) wih descriptions of three new species. *Neotropical Ichthyology* 3:637–678; http://doi.org/10.1590/S1679-62252005000400020
- Southwood, T. (1977). Habitat, the templet for ecological strategies? Journal of Animal Ecology 46: 336–365.
- Stone, L. & A. Roberts (1992). Competitive exclusion, or species aggregation? An aid in deciding. *Oecologia* 91: 419–424; http:// dx.doi.org/10.1007/BF00317632
- Taphorn, D. (1992). The Characiform Fishes of the Apure River Drainage. Biollania, 4 (Edición especial), 537pp.
- Thorp, J., M. Thoms & M. Delong (2008). The Riverine Ecosystem Synthesis. Elsevier, London, 233pp.
- Ulrich, W. (2008). Pairs a FORTRAN program for studying pair-wise species associations in ecological matrices. Version 1.0. http://www. keib.umk.pl/pairs/?lang=en. Nicolaus Copernicus University in Toruń Department of Animal Ecology, Gagarina, Poland, 8 pp. Downloaded on 20 May 2013.
- Ulrich, W. & N. J. Gotelli (2013). Pattern detection in null model analysis. *Oikos* 122: 2–18; http://doi.org/10.2307/41937637
- Valbo-Jørgensen, J. (2000). Fish biomass and density in macrophyte habitats in floodplain lakes of the Orinoco Basin, Venezuela. Memoria de la Fundación La Salle de Ciencias Naturales. LX: 35–50.
- Vari, R.P. (1989a). Systematics of the neotropical characiform genus Psectrogaster Eigenmann and Eigenmann (Pisces: Characiformes). Smithsonian Contributions to Zoology 481:1–43.
- Vari, R.P. (1989b). Systematics of the Neotropical Characiform genus Curimata Bosc (Pisces: Characiformes). *Smithsonian Contributions to Zoology* 474:35.
- Vari, R.P., R.M.C. Castro & S.J. Raredon (1995). The Neotropical Fish Family Chilodontidae (Teleostei: Characiformes): a phylogenetic study and revision of Caenotropus Günter. *Smithsonian Contributions* to Zoology 577: 20.
- Walsh, S.J. (1990). A systematic revision of the neotropical catfish family Ageneiosidae (Teleostei: Ostariosphysi: Siluriformes). Doctoral Thesis, University of Florida, 375pp.
- Winemiller, K.O., A.A. Agostinho & É. Caramaschi (2008). Fish Ecology in Tropical Streams. In: Dudgeon, D. (ed.). *Tropical Stream Ecology*. London, Elsevier Inc, 343pp; http://doi.org/10.1016/B978-012088449-0.50007-8
- Winemiller, K.O. (1996). Dynamic Diversity in Fish Assemblages of Tropical Rivers, pp. 99–134. In: Cody, M.L. & J.A. Smallwood (eds.). Long-Term Studies of Vertebrate Communities. San Diego, Academic Press Inc, 597pp.
- Winemiller, K.O. & E. Pianka (1990). Organization in Natural Assemblages of Desert Lizards and Tropical Fishes. *Ecological Monographs* 60: 27–55; http://doi.org/10.2307/1943025

Appendix 1. Supplementary information: List of species in the floodplain lakes of the Orinoco River

Characiformes

Characiformes
Acestrorhynchidae
Acestrorhynchus grandoculis
Acestrorhynchus microlepis
Ctenoluciidae
Boulengerella cuvieri
Boulengerella maculata
Characidae
Astyanax bimaculatus
Brycon falcatus
Bryconops giacopinii
Bryconops giacopinni
Hemigrammus analis
Hemigrammus bellottii
Hemigrammus elegans
Hemigrammus gracilis
Hemigrammus lepidura
Hemigrammus marginatus
Hemigrammus micropterus
Hemigrammus mimus
Hemigrammus newboldi
Hemigrammus ocellifer
Hemigrammus rhodostomus
Hemigrammus schmardae
Hemigrammus sp. 4
Hemigrammus sp. arriba
Hemigrammus tridens
Hemigrammus vonderwinkleri
Knodus sp.
Microschemobrycon casiquiare
Moenkhausia collettii
Moenkhausia gr. chrysargirea
Moenkhausia gr. grandisquamis
Moenkhausia gr. lepidura
Moenkhausia jamesi
Moenkhausia lepidura
Moenkhausia megalops
Pristella maxillaris
Roeboides affinis
Curimatidae
Cyphocharax spilurus
Curimata incompta
Curimatella inmaculata
Potamorhina altamazonica
Psectrogaster ciliata
Steindachnerina argentea


on: List of species in the floo
Steindachnerina pupula
Prochilodontidae
Semaprochilodus kneri
Semaprochilodus laticeps
Cynodontidae
Cynodon gibbus
Hydrolicus armatus
Hydrolicus tatauaia
Rhaphiodon vulpinus
Lebiasinidae
Copella metae
Nannostomus eques
Nannostomus unifasciatus
Pyrrhulina lugubris
Hemiodontidae
Anodus orinocensis
Hemiodus argenteus
Hemiodus gracilis
Hemiodus immaculatus
Hemiodus inmaculatus
Hemiodus unimaculatus
Crenucidae
Melanocharacidium sp.
Microcharacidium eleotrioides
Erithrynidae
Hoplias malabaricus
Anostomidae
Laemolyta orinocensis
Leporinus gr. friderici
Leporinus ortomaculatus
Serrasalmidae
Metynnis hypsauchen
Metynnis orinocensis
Myleus rubripinnis
Mylossoma duriventre
Piaractus brachipomus
Pristobrycon calmoni
Pristobrycon striolatus
Pygocentrus cariba
Pygopristis denticulata
Serrasalmus altuvei
Serrasalmus elongatus
Serrasalmus irritans
Serrasalmus rhombeus
Triportheidae
Triportheus auritus

es of the Orinoco River
Triportheus orinocensis
Triportheus venezuelensis
Gymnotiformes
Sternopygidae
Eigenmannia humboldtii
Sternopygus macrurus
Rhamphichthydae
Rhamphichthys apurensis
Gobiiformes
Micropilypnidae
Microphilypnus amazonicus
Microphilypnus ternetzi
Beloniformes
Potamorraphidae
Potamorraphis guianensis
Myliobatiformes
Potamotrygonidae
Potamotrygon orbygni
Siluriformes
Auchenipteridae
Ageneiosus inermis
Ageneiosus magoi
Ageneiosus ucayalensis
Auchenipterichthys Iongimanus
Auchenipterus ambyacus
Centromochlus heckelii
Trachelyopterus galeatus
Pimelodidae
Calophysus macropterus
Hemisorubim platyrhynchus
Pimelodina flavipinnis
Pimelodus blochii
Sorubim lima
Doradidae
Agamyxis albomaculatus
Hassar orestis
Leptodoras sp.
Oxydoras niger
Platydoras costatus
Ptedoras rivasi
Hypophthalmidae
Hypophthalmus edentatus
Hypophthalmus marginatus
Loricariidae
Aphanotorulus ammophilus
Glyptoperychthys gibbiceps

Hypoptopoma steindachneri
Hypostomus plecostomoides
Hypostomus plecostomus
Loricaria cf. cataphracta
Loricaria sp.
Loricariichthys brunneus
Loricariichthys brunneus
Pekoltia sp.
Rineloricaria sp.
Cichliformes
Cichlidae
Acaronia vultuosa
Aequidens chinmantanus
Aequidens sp.
Apistogramma hoignei
Apistogramma hongsloi
Apistogramma iniridae
Bujurquina mariae
Cichla orinocensis
Cichla temensis
Crenicichla saxatilis
Dicrossus filamentosus
Geophagus abalios
Geophagus sp.
Hoplarchus psittacus
Mesonauta egregius
Mesonauta isignis
Microgeophagus ramirezii
Satanoperca daemon
Satanoperca mapiritensis
Satanoperca sp.
Scianidae
Plagioscion squamosissimus
Clupeiformes
Engraulidae
Anchoviella guianensis
Anchoviella lepidentostole
Anchoviella manamensis
Anchoviella perezi
Lycengraulis batessi
Pterengraulis atherinoides
Pristigasteridae
Pellona flavipinnis
WH







OPEN ACCESS The Journal of Threatened Taxa is dedicated to building evidence for conservation globally by publishing peer-reviewed articles online every month at a reasonably rapid rate at www.threatenedtaxa.org. All articles published in JoTT are registered under Creative Commons Attribution 4.0 International License unless otherwise mentioned. JoTT allows unrestricted use of articles in any medium, reproduction, and distribution by providing adequate credit to the authors and the source of publication.

ISSN 0974-7907 (Online); ISSN 0974-7893 (Print)

June 2017 | Vol. 9 | No. 6 | Pages: 10249–10368 Date of Publication: 26 June 2017 (Online & Print) DOI: 10.11609/jott.2017.9.6.10249-10368

www.threatenedtaxa.org

Articles

Co-occurrence patterns of fish communities in littorals of three floodplain lakes of the Orinoco River, Venezuela -- Gabriela E. Echevarría & Nirson González, Pp. 10249-10260

Genetic diversity of the Green Turtle (Testudines: Cheloniidae: Chelonia mydas (Linnaeus, 1758)) population nesting at Kosgoda Rookery, Sri Lanka

-- E.M.L. Ekanayake, T. Kapurusinghe, M.M. Saman, D.S. Rathnakumara, P. Samaraweera & R.S. Rajakaruna, Pp. 10261-10268

Identity of Sphaerotheca pluvialis (Jerdon, 1853) and other available names among the burrowing frogs (Anura: Dicroglossidae) of South Asia

-- Neelesh Dahanukar, Shauri Sulakhe & Anand Padhye, Pp. 10269-10285

Sphaerotheca pashchima, a new species of burrowing frog (Anura: Dicroglossidae) from western India

-- Anand Padhye, Neelesh Dahanukar, Shauri Sulakhe, Nikhil Dandekar, Sunil Limaye & Kirti Jamdade, Pp. 10286–10296

Population status and species diversity of wetland birds in the Rapti and Narayani rivers and associated wetlands of Chitwan National Park, Nepal

-- Bed Bahadur Khadka, Paras Mani Acharya & Sunil Lal Rajbhandari, Pp. 10297-10306

Communications

Wildlife hunting by indigenous people in a Philippine protected area: a perspective from Mt. Apo National Park, Mindanao Island -- Krizler Cejuela Tanalgo, Pp. 10307–10313

Pupal shape and size dimorphism in Aedes albopictus (Skuse, 1894) (Diptera: Culicidae)

-- Elvira Sánchez, Daniel Castillo & Jonathan Liria, Pp. 10314–10319

Short Communications

Occurrence and conservation of the Indian Leopard (Mammalia: Carnivora: Felidae: Panthera pardus) in Cox's Bazar District of Bangladesh

-- M. Tarik Kabir, M. Farid Ahsan & Ayesha Khatoon, Pp. 10320–10324

A checklist of the avian fauna of Chittagong University campus, Bangladesh

-- M. Tarik Kabir, M. Farid Ahsan, M. Mizanur Rahman & M. Manirul Islam, Pp. 10325-10333

Diversity and new records of intertidal hermit crabs of the genus Clibanarius (Crustacea: Decapoda: Diogenidae) from Gujarat coast off the northern Arabian Sea, with two new records for the mainland Indian coastline

-- Pradip Kachhiya, Jatin Raval, Paresh Poriya & Rahul Kundu, Pp. 10334-10339

Notes

Four species of Commelinaceae, as additions to Andhra Pradesh, India

-- S. Salamma, M. Chennakesavulu Naik, M. Anil Kumar, A. Sreenath & B. Ravi Prasad Rao, Pp. 10340-10344

Trematode infestation in coral colonies at Poshitra Reef, Gulf of Kachchh Marine National Park, Gujarat, India

-- D. Adhavan, R. Chandran, S. Tikadar & K. Sivakumar, Pp. 10345-10346

First report of Mantibaria mantis (Dodd) (Hymenoptera: Scelionidae: Scelioninae) from India and additional descriptors for the species

-- Kamalanathan Veenakumari & Prashanth Mohanraj, Pp. 10347-10350

A new record of Tenodera fasciata (Olivier, 1792) (Insecta: Mantodea: Mantidae: Mantinae) for western India -- Gopal Ambrushi Raut & Sunil Madhukar Gaikwad, Pp. 10351–10354

First records of butterflies Anthene emolus emolus (Godart, [1924]) (Lepidoptera: Lycaenidae: Polyommatinae) and Gandaca harina assamica Moore, [1906] (Lepidoptera: Pieridae: Coliadinae) from Kumaon, Uttarakhand, India

-- Sanjay Sondhi, Pp. 10355-10357

A new locality record of the rare Anomalous Nawab Polyura agrarius (Swinhoe, 1887) (Lepidoptera: Nymphalidae: Charaxinae) from central India

-- Deepika Mehra, Jagatjot Singh Flora & Vivek Sharma, Pp. 10358-10360

Taxonomic note about Willow Ermine Moth Yponomeuta rorrellus Hübner (Lepidoptera: Yponomeutidae) from Ladakh division of Jammu & Kashmir, India

-- Mudasir Ahmad Dar, Shahid Ali Akbar & Govindasamy Mahendiran, Pp. 10361-10364

First record of hagfish (Cyclostomata: Myxinidae) in Indian waters -- B. Fernholm, A. Biju Kumar & Michael Norén, Pp. 10365–10368



