

Open Access

10.11609/jott.2021.13.7.18679-18958 www.threatenedtaxa.org

P

26 June 2021 (Online & Print) Vol. 13 | No. 7 | Pages: 18679–18958

> 185N 0974-7907 (Online) 188N 0974-7893 (Print)



Building evidence for conservation globally



Publisher

Wildlife Information Liaison Development Society www.wild.zooreach.org

Host Zoo Outreach Organization www.zooreach.org

No. 12, Thiruvannamalai Nagar, Saravanampatti - Kalapatti Road, Saravanampatti,

Coimbatore, Tamil Nadu 641035, India

Ph: +91 9385339863 | www.threatenedtaxa.org

Email: sanjay@threatenedtaxa.org

# EDITORS

## Founder & Chief Editor

Dr. Sanjay Molur

Wildlife Information Liaison Development (WILD) Society & Zoo Outreach Organization (ZOO), 12 Thiruvannamalai Nagar, Saravanampatti, Coimbatore, Tamil Nadu 641035, India

# Deputy Chief Editor

Dr. Neelesh Dahanukar Indian Institute of Science Education and Research (IISER), Pune, Maharashtra, India

#### **Managing Editor**

Mr. B. Ravichandran, WILD/ZOO, Coimbatore, India

#### Associate Editors

Dr. Mandar Paingankar, Government Science College Gadchiroli, Gadchiroli, Maharashtra 442605, India

Dr. Ulrike Streicher, Wildlife Veterinarian, Eugene, Oregon, USA Ms. Priyanka Iyer, ZOO/WILD, Coimbatore, Tamil Nadu 641035, India Dr. B.A. Daniel, ZOO/WILD, Coimbatore, Tamil Nadu 641035, India

#### Editorial Board

Dr. Russel Mittermeier

Executive Vice Chair, Conservation International, Arlington, Virginia 22202, USA

#### Prof. Mewa Singh Ph.D., FASc, FNA, FNASc, FNAPsy

Ramanna Fellow and Life-Long Distinguished Professor, Biopsychology Laboratory, and Institute of Excellence, University of Mysore, Mysuru, Karnataka 570006, India; Honorary Professor, Jawaharlal Nehru Centre for Advanced Scientific Research, Bangalore: and Adjunct Professor. National Institute of Advanced Studies. Bangalore

#### Stephen D. Nash

Scientific Illustrator, Conservation International, Dept. of Anatomical Sciences, Health Sciences Center, T-8, Room 045, Stony Brook University, Stony Brook, NY 11794-8081, USA

#### Dr. Fred Pluthero

Toronto, Canada

#### Dr. Priya Davidar

Dr. Martin Fisher

Sigur Nature Trust, Chadapatti, Mavinhalla PO, Nilgiris, Tamil Nadu 643223, India

Senior Associate Professor, Battcock Centre for Experimental Astrophysics, Cavendish

# Laboratory, JJ Thomson Avenue, Cambridge CB3 0HE, UK

**Dr. John Fellowes** 

Honorary Assistant Professor, The Kadoorie Institute, 8/F, T.T. Tsui Building, The University of Hong Kong, Pokfulam Road, Hong Kong

#### Prof. Dr. Mirco Solé

Universidade Estadual de Santa Cruz, Departamento de Ciências Biológicas, Vicecoordenador do Programa de Pós-Graduação em Zoologia, Rodovia Ilhéus/Itabuna, Km 16 (45662-000) Salobrinho, Ilhéus - Bahia - Brasil

#### Dr. Rajeev Raghavan

Professor of Taxonomy, Kerala University of Fisheries & Ocean Studies, Kochi, Kerala, India

Caption: Cnemaspis paripari, photographed at Wind Cave, Sarawak  $\ensuremath{\mathbb{C}}$  Indraneil Das.

\_\_\_\_\_

#### **English Editors**

Mrs. Mira Bhojwani, Pune, India Dr. Fred Pluthero, Toronto, Canada Mr. P. Ilangovan, Chennai, India

#### Web Development

Mrs. Latha G. Ravikumar, ZOO/WILD, Coimbatore, India

#### Typesetting

Mr. Arul Jagadish, ZOO, Coimbatore, India Mrs. Radhika, ZOO, Coimbatore, India Mrs. Geetha, ZOO, Coimbatore India

#### Editors/Reviewers Subject Editors 2018–2020

Fundraising/Communications Mrs. Payal B. Molur, Coimbatore, India

#### Fungi

- Dr. B. Shivaraju, Bengaluru, Karnataka, India
- Dr. R.K. Verma, Tropical Forest Research Institute, Jabalpur, India
- Dr. Vatsavaya S. Raju, Kakatiay University, Warangal, Andhra Pradesh, India Dr. M. Krishnappa, Jnana Sahyadri, Kuvempu University, Shimoga, Karnataka, India
- Dr. K.R. Sridhar, Mangalore University, Mangalagangotri, Mangalore, Karnataka, India Dr. Gunjan Biswas, Vidyasagar University, Midnapore, West Bengal, India

#### Plants

- Dr. G.P. Sinha, Botanical Survey of India, Allahabad, India
- Dr. N.P. Balakrishnan, Ret. Joint Director, BSI, Coimbatore, India
- Dr. Shonil Bhagwat, Open University and University of Oxford, UK
- Prof. D.J. Bhat, Retd. Professor, Goa University, Goa, India
- Dr. Ferdinando Boero, Università del Salento, Lecce, Italy
- Dr. Dale R. Calder, Royal Ontaro Museum, Toronto, Ontario, Canada
- Dr. Cleofas Cervancia, Univ. of Philippines Los Baños College Laguna, Philippines Dr. F.B. Vincent Florens, University of Mauritius, Mauritius
- Dr. Merlin Franco, Curtin University, Malaysia
- Dr. V. Irudayaraj, St. Xavier's College, Palayamkottai, Tamil Nadu, India
- Dr. B.S. Kholia, Botanical Survey of India, Gangtok, Sikkim, India
- Dr. Pankaj Kumar, Kadoorie Farm and Botanic Garden Corporation, Hong Kong S.A.R., China
- Dr. V. Sampath Kumar, Botanical Survey of India, Howrah, West Bengal, India
- Dr. A.J. Solomon Raju, Andhra University, Visakhapatnam, India
- Dr. Vijayasankar Raman, University of Mississippi, USA
- Dr. B. Ravi Prasad Rao, Sri Krishnadevaraya University, Anantpur, India
- Dr. K. Ravikumar, FRLHT, Bengaluru, Karnataka, India
- Dr. Aparna Watve, Pune, Maharashtra, India
- Dr. Qiang Liu, Xishuangbanna Tropical Botanical Garden, Yunnan, China
- Dr. Noor Azhar Mohamed Shazili, Universiti Malaysia Terengganu, Kuala Terengganu, Malaysia
- Dr. M.K. Vasudeva Rao, Shiv Ranjani Housing Society, Pune, Maharashtra, India
- Prof. A.J. Solomon Raju, Andhra University, Visakhapatnam, India
- Dr. Mandar Datar, Agharkar Research Institute, Pune, Maharashtra, India
- Dr. M.K. Janarthanam, Goa University, Goa, India
- Dr. K. Karthigeyan, Botanical Survey of India, India
- Dr. Errol Vela, University of Montpellier, Montpellier, France
- Dr. P. Lakshminarasimhan, Botanical Survey of India, Howrah, India
- Dr. Larry R. Noblick, Montgomery Botanical Center, Miami, USA
- Dr. K. Haridasan, Pallavur, Palakkad District, Kerala, India
- Dr. Analinda Manila-Fajard, University of the Philippines Los Banos, Laguna, Philippines
- Dr. P.A. Sinu, Central University of Kerala, Kasaragod, Kerala, India
- Dr. Afroz Alam, Banasthali Vidyapith (accredited A grade by NAAC), Rajasthan, India
- Dr. K.P. Rajesh, Zamorin's Guruvayurappan College, GA College PO, Kozhikode, Kerala, India
- Dr. David E. Boufford, Harvard University Herbaria, Cambridge, MA 02138-2020, USA
- Dr. Ritesh Kumar Choudhary, Agharkar Research Institute, Pune, Maharashtra, India
- Dr. Navendu Page, Wildlife Institute of India, Chandrabani, Dehradun, Uttarakhand, India

# Invertebrates

- Dr. R.K. Avasthi, Rohtak University, Haryana, India
- Dr. D.B. Bastawade, Maharashtra, India
- Dr. Partha Pratim Bhattacharjee, Tripura University, Suryamaninagar, India
- Dr. Kailash Chandra, Zoological Survey of India, Jabalpur, Madhya Pradesh, India
- Dr. Ansie Dippenaar-Schoeman, University of Pretoria, Queenswood, South Africa
- Dr. Rory Dow, National Museum of natural History Naturalis, The Netherlands Dr. Brian Fisher, California Academy of Sciences, USA
- Dr. Richard Gallon, llandudno, North Wales, LL30 1UP
- Dr. Hemant V. Ghate, Modern College, Pune, India
- Dr. M. Monwar Hossain, Jahangirnagar University, Dhaka, Bangladesh
- Mr. Jatishwor Singh Irungbam, Biology Centre CAS, Branišovská, Czech Republic.

continued on the back inside cover

- Dr. Ian J. Kitching, Natural History Museum, Cromwell Road, UK
- Dr. George Mathew, Kerala Forest Research Institute, Peechi, India
- Dr. John Noyes, Natural History Museum, London, UK Dr. Albert G. Orr, Griffith University, Nathan, Australia

Dr. Sameer Padhye, Katholieke Universiteit Leuven, Belgium

Journal of Threatened Taxa | www.threatenedtaxa.org | 26 June 2021 | 13(7): 18679–18686

ISSN 0974-7907 (Online) | ISSN 0974-7893 (Print)

https://doi.org/10.11609/jott.7273.13.7.18679-18686

#7273 | Received 07 April 2021 | Final received 05 June 2021 | Finally accepted 09 June 2021



# Joydeep Shil 🗐, Jihosuo Biswas 🗐, Sudipta Nag 🗐 & Honnavalli N. Kumara 🗐

<sup>1,4</sup> Sálim Ali Centre for Ornithology and Natural History (SACON), Anaikatty P.O., Coimbatore, Tamil Nadu 641108, India. <sup>1</sup> Manipal Academy of Higher Education, Madhav Nagar, Manipal, Karnataka 576104, India.

<sup>1–3</sup> Primate Research Centre Northeast India, House No. 4, By lane 3, Ananda Nagar, Pandu Port Road, Guwahati, Assam 781012, India. <sup>3</sup> Department of Zoology, School of Biological Sciences, University of Science & Technology Meghalaya, Techno City, Killing Road, Baridua 9th Mile, Meghalaya 793101, India.

<sup>1</sup> joydshil@gmail.com, <sup>2</sup> jihosuo@yahoo.com, <sup>3</sup> sudiptanag74@gmail.com, <sup>4</sup> honnavallik@gmail.com (corresponding author)

Abstract: Non-human primates are highly threatened as a result of habitat destruction, agricultural expansion, industrial development, large-scale build-ups and wildlife trafficking. Nearly 60% of all primates are threatened and many are found in habitats with some form of human modifications (e.g., croplands and plantations). The adaptability of primates to survive in human-modified habitats is thus a key to determine their persistence in anthropogenic landscapes. In this study, we examined the population number and age-sex composition of the 'Endangered' Golden Langur Trachypithecus geei in a rubber plantation in the Kokrajhar District in Assam, India in 2016, and compared with past data of the langur population and demographics from the same location to better understand the population dynamics, demographic characters and persistence of the Golden Langurs in the rubber plantation. In 2016, we recorded six groups of Golden Langurs totaling 78 individuals with a mean group size of 13.00±4.00<sub>sp</sub>. Of the total population, 10.29% were adult males, 41.18% were adult females, 32.35% were juveniles and 16.18% were infants. The overall population growth from 1997 to 2016 was estimated to be 5.54% per year. Habitat matrices of rubber plantations with natural forest patches are important in the fragmented landscape for the persistence of Golden Langur populations. They may also act as a corridor for the langurs to move between the fragments and as food resources, highlighting the importance of such matrices for the langurs outside protected areas. Population monitoring and ecological studies in such matrices would therefore be needed for the successful implementation of targeted management strategies for the conservation of these threatened langurs.

Keywords: Anthropogenic landscape, landscape supplementation, matrix, persistence, primate.

Editor: Andie Ang, Mandai Nature, Singapore.

Date of publication: 26 June 2021 (online & print)

Citation: Shil, J., J. Biswas, S. Nag & H.N. Kumara (2021). Persistence of Trachypithecus geei in a rubber plantation in Assam, India. Journal of Threatened Taxa 13(7): 18679–18686. https://doi.org/10.11609/jott.7273.13.7.18679-18686

Copyright: © Shil et al. 2021. Creative Commons Attribution 4.0 International License. JoTT allows unrestricted use, reproduction, and distribution of this article in any medium by providing adequate credit to the author(s) and the source of publication.

Funding: This study was partially funded by Department of Science and Technology, Govt. of India (SERB Grant No. SR/SO/ AS - 17/2012); Wildlife Trust of India; Primate Conservation Inc.

Competing interests: The authors declare no competing interests.

Author details: JOYDEEP SHIL—research scholar in SACON, and researcher at Primate Research Centre Northeast India. His interest lies in study of mammals especially primates in northeastern India. JIHOSUO BISWAS-heads the 'Primate Research Centre Northeast India'. His studies focus on ecology, behaviour and conservation of primates of northeastern India. SUDIPTA NAG-was a researcher at Primate Research Centre northeast India and currently working as an assistant professor in the Zoology department of University of Science and Technology, Meghalaya. HONNAVALLI N. KUMARA-wildlife biologist in SACON. His interest lies in study of mammals with special emphasis on primates in India.

Author contributions: JS-conceptualisation of the study, data collection-compilation-analysis, and writing of the manuscript; JB-data collection, conceptualisation, executing the study and fundraising; SN-data collection; HNK-guiding the data compilation-analysis, writing manuscript.

Acknowledgements: We are thankful to the Department of Environment and Forest, Government of Assam particularly PCCF (Wildlife) Mr. S. Chand and Mr. R.P. Agarwala, Council Head of the Department, Forest, BTC Mr. A. Sargiary and others for providing necessary permission and logistic support. We thank Mr. Richard Taro, Mr. Dharmeswar Rabha, Mr. Pankai Kumar Mili, Mr. Pritam Sarkar and Mr. Shah Nawaz Jelil for their support in the field. This study was partially funded by Department of Science and Technology, Govt. of India (SERB Grant No. SR/SO/AS-17/2012), Primate Conservation Inc. and Wildlife Trust of India. All research protocols reported in this manuscript were reviewed and approved by Salim Ali Centre for Ornithology and Natural History and Primate Research Centre. The research complied with protocols approved by the appropriate Institutional Animal Care Committee (Chief Wildlife Warden, Assam, O.O. No: 336 dtd. 06.03.2013). The research adhered to the legal requirements of the country in which the research was conducted.





O.

# INTRODUCTION

1

Forest loss and habitat degradation that is primarily driven by agricultural expansion and intensification (Gibbs et al. 2010; Foley et al. 2011), are the major threats to biodiversity (Maxwell et al. 2016). This anthropogenic modification of ecosystems is globally widespread, resulting in many primate species living in human-modified landscapes (Cowlishaw 1999; Cowlishaw & Dunbar 2000; Chapman & Peres 2001) with remnant patches of natural vegetation (Prevedello & Vieira 2010; Watling et al. 2011). Non-human primates are most affected by anthropogenic habitat disturbance, partly due to their high dependence on tropical forest ecosystems (Isaac & Cowlishaw 2004). Nearly 60% of the world's primate species distributed in the Neotropics, mainland Africa, Madagascar, and Asia are threatened with extinction as a result of habitat destruction, agricultural expansion, industrial development, largescale build-ups and wildlife trafficking (Estrada et al. 2017). In many parts of Asia, lowland dry evergreen and semi-evergreen forest and dry deciduous forests have been converted to plantations such as rubber and oil palm plantations (McKenney et al. 2004; Tordoff et al. 2005). The adaptability of primates to survive in humanmodified habitats is a key to determine their persistence in anthropogenic landscapes (Ferreira et al. 2018). While some primates are known to use part of human-altered land covers (Pielke Sr. et al. 2004; Davey 2006; Wickham et al. 2012), others use degraded habitats and persist (e.g., Capped Langur Trachypithecus pileatus: Borah et al. 2021). But the lack of information on their ecological traits to utilize human-modified habitats greatly limits our ability to implement targeted landscape management strategies for their conservation.

Golden Langur Trachypithecus geei (Khajuria, 1956) is 'Endangered' (IUCN Red List; Das et al. 2020) and endemic to parts of Bhutan and the Indian state of Assam (Wangchuk 1997; Choudhury 2002). In India, the natural habitat of Golden Langur is primarily semi-evergreen and moist deciduous forests (Champion & Seth 1968; Bahuguna et al. 2016). A large part of the habitat of the Indian population of Golden Langurs has been lost in the last three decades and the population has been threatened (Srivastava 2006a). Several populations are confined to isolated forest fragments (Srivastava et al. 2001a; Choudhury 2002; Srivastava 2006b). Large-scale built-up areas and anthropogenic land-use patterns have changed the landscape and divided the Golden Langur population in India into two parts, viz., the northern and southern populations without contiguous habitats between them (Srivastava et al. 2001b). The northern population has a vast pristine area in Ripu Reserved Forest, Chirang Reserved Forest, and Manas National Park (>500 km<sup>2</sup>) and is connected to the langur population in Bhutan. On the other hand, the southern population is confined to small habitat fragments (<50 km<sup>2</sup>) with one subpopulation inhabiting a Rubber Hevea brasiliensis plantation in Nayekgaon in the Kokrajhar District in Assam, India. This rubber plantation and its fringe forests were once connected with the Chakrashila Wildlife Sanctuary, which is still a natural and protected habitat of the southern population of Golden Langurs. Over the course of time, the area lost its continuity with the Chakrashila Wildlife Sanctuary due to human settlement in adjacent forest areas (Medhi et al. 2004). In this study, we examined the population number and age-sex composition of Golden Langurs in the rubber plantation and surrounding areas in Navekgaon in 2016, and compared with past data of the population and demographics from the same location so as to assess population trend and persistence of the Golden Langur in a small and isolated human-modified landscape. Previous studies were conducted in 1997 (Srivastava et al. 2001a), 2002 (Medhi et al. 2004), and 2008 (Ghosh et al. 2009) but detailed information was not available for the years 1997 and 2008 and hence we could only compare in detail with the 2002 data. Understanding the survival possibilities of such a population outside their natural habitat would help in primate conservation and habitat management.

# METHODS

#### Study Area

The rubber plantation and its surrounding plantation areas consist of approximately 277 ha and is situated between 26.350-26.374 °N and 90.372-90.393 °E in Navekgaon Village of the Kokrajhar District, Assam, India. The rubber plantations started in 1985 and Golden Langurs were also reported at the same time which indicated that the area was once the natural habitat of Golden Langurs (Medhi et al. 2004). The area is a private rubber plantation and comprises of 80% rubber plantation and 20% natural forests with human settlements and roads (Medhi et al. 2004). Shorea robusta, Tectona grandis, Bauhinia purpurea, Bauhinia variegata, Mangifera indica, Dillenia pentagyna, Duabanga grandiflora, Litsea glutinosa, Terminalia bengalensis, bellirica, Premna Albizia procera, Stereospermum personatum, and Ficus spp. are the

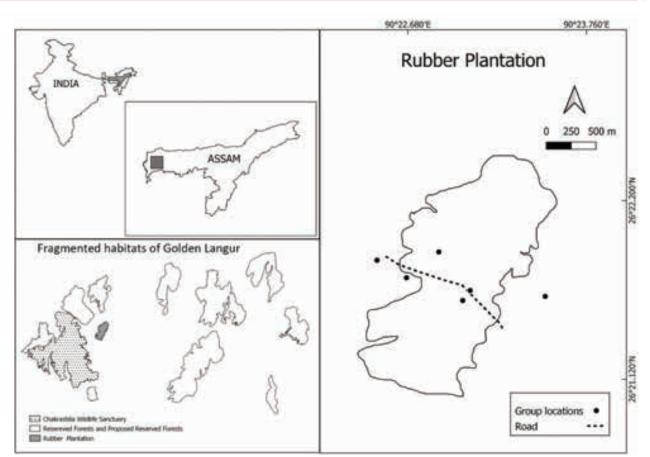


Figure 1. Abhaya rubber plantation in Nayekgaon Village of the Kokrajhar District, Assam, India



Image 1. Golden Langur in the rubber plantation. © Joydeep Shil.



Image 2. Golden Langur in the rubber plantation. © Joydeep Shil.

main species within the natural vegetation (Medhi et al. 2004). During our study, we also recorded roughly 20% of the area consisting of natural forests. Our interaction with the plantation manager confirms that there was no further expansion of rubber plantation after 1985. Climatic conditions of the area are humid with moderate temperature with high rainfall during monsoon and

dry with low temperature during winter (Barthakur 1986). The annual rainfall of the area is between 2,000 and 3,000 mm. Rhesus Macaques *Macaca mulatta* are sympatric with the langurs (Medhi et al. 2004). A study area map (Figure 1) was created using QGIS 3.16.

# Survey

(T)

Since the area of Nayekgaon rubber plantation is small, total count was possible. We followed the same field protocol as the previous population assessment in the same location in 1997 (Srivastava et al. 2001a, 2002; Medhi et al. 2004, 2008; Ghosh et al. 2009), i.e., block count methods (Struhsaker 1975; Burnham et al. 1980; NRC 1981) for a total count of the population. The area was demarcated into two blocks by taking the road as a landmark (Figure 1). The road passes from east to west through the rubber plantation and divides the area almost equally. Each block was further divided into sub-blocks of 12 to 15 ha. Prior to the survey, a one-day training workshop was conducted for the recording of geo-coordinates and population assessment including age-sex of the individuals of Golden Langurs. The teams were led by a trained biologist who was able to differentiate the age and sex of individuals of Golden Langurs. The assessment was conducted by 12 teams consisting of two people in each team. Each sub-block was surveyed by a team of two people either in the morning or in the evening. All the teams walked in parallel maintaining at least 200 m distance between each team from 0600 to 1100 h and from 1400 to 1700 h on three consecutive days from 26 to 28 February 2016. Each team was provided with a handheld GPS (Garmin 78S), 8×4 binocular, digital camera and Motorola wireless handset for communication to avoid duplication in counting. When langurs were encountered, we recorded the geo-coordinates of the location of the group, and observed the group for sufficient time or until we could record the total number, and age-sex of all the individuals in the group. The data on age and sex were considered as adult male (AM), adult female (AF), juvenile (JU), and infant (IN). Visibility was high in the rubber plantation so there were no difficulties in locating the animals. The langurs were habituated to human presence since they regularly came into contact with plantation workers and researchers.

#### Data analysis

The groups were differentiated and identified using the time, location, and group composition of adjacent groups. Since the area was small, we adapted the total count method, and the sum of the number of individuals in each identified group was considered as the number of individuals in the study area. We calculated the density as a total number of individuals in the total area.

The data of adult males and adult females were combined to represent adults (AD) and the same was done for infant and juvenile, represented as immature (IM), to compute the age-sex ratios. We calculated the mean group size, mean individual of different age-sex classification, and age-sex ratios using the data of all the groups. We could not identify the age and sex of four of the individuals in one of the groups, thus that group was not considered in the calculation for the mean age-sex compositions but was considered for the total count and mean group size. We compared the data of 2002 and 2016 to check for any significant differences. We did not consider other year's data since it was not completely available. We compared the mean group sizes using the Mann-Whitney U test, the proportions of different age-sex compositions using the Chi-square test, and the ratios of different age-sex using Paired Wilcoxon Signed Rank test. The density of langur was calculated as a total number of individuals divided by the total area of the survey (~277 ha). We used statistical analysis using R version 3.6.3. The rate of population growth, r, between two-time points, t1 and t2, is calculated as a rate of growth, expressed in percentage units per year:

$$r = \frac{\left(\frac{P2 - P1}{P1}\right) x100}{t2 - t1}$$

Where P1 and P2 are the number of individuals at times t1 and t2 respectively and the time interval (t2-t1) is expressed in years (https://pages.uoregon.edu/rgp/PPPM613/class8a.htm Accessed on 12 March 2021).

# RESULTS

We recorded six groups of Golden Langurs totaling 78 individuals (Table 1, Image 1&2) with the mean group size of  $13.00\pm4.00_{SD}$  (Table 2). By excluding the data from Group 1 where we were unsure of the demographics of some of the individuals, the age-sex composition of the population was 10.29% (N= 7) adult males, 41.18% (N= 28) adult females, 32.35% (N= 22) juveniles and 16.18% (N= 11) infants. Of the six groups, three groups had two adult males. The ratio of adult male to adult female was 1:4.00; adult to immature was 1:0.94; and adult female to infant was 1:0.39 (Table 2). The calculated density showed 28.16 langurs/km<sup>2</sup>.

The number of groups recorded in 1997 was five, declined to three by 2002 (Medhi et al. 2004), increased to 12 by 2008 and then declined to six by 2016 (Table 2). The mean group size between 2002 and 2016 did not vary significantly (M-W U test, U= 12.0, p= 0.517). Proportion of adult males, adult females and immature per group in 2002 and 2016 (adult males:  $\chi^2$ = 2.88, df= 7, p= 0.896; adult females:  $\chi^2$ = 10.34, df= 7, p= 0.17; immature:  $\chi^2$ =

#### Trachypithecus geei in rubber plantation

Group #	Adult male	Adult female	Juvenile male	Juvenile female	Infant	Unidentified/ Doubtful	Total
1	2	2	1	1	0	4	10
2	1	6	1	2	2	-	12
3	1	4	2	2	0	-	9
4	2	8	2	1	5	-	18
5	2	6	4	4	2	-	18
6	1	4	1	3	2	-	11
All total							78

#### Table 2. Group size, age-sex composition of Trachypithecus geei in rubber plantation in different studies.

Group parameters	1997 (Srivastava et al. 2001a)	2002 (Medhi et al. 2004)	2008 (Ghosh 2009)	2016 (current study)
Total groups (mean group size±SD; range)	5 (7.6)	3 (17.33±9.61; 7–29)	12 (9.3)	6 (13.00±4.00; 9–18)
Total AM (mean±SD; range)	-	5 (1.67±0.58; 1–2)	-	7 (1.40±0.55; 1–2)
Total AF (mean±SD; range)	-	17 (5.67±3.21; 2–8)	-	28 (5.60±1.67; 4–8)
Total IM (mean±SD; range)	-	30 (10.00±6.00; 4–16)	-	33 (6.60±2.41; 4–10)
AM:AF	-	1:3.40	1:2.25	1:4.00
AD:IM	-	1:1.36	-	1:0.94
AF:IN	-	1:0.76	-	1:0.39
Total individuals	38	52	112	78

Table 3. Population growth rate of *Trachypithecus geei* in rubber plantation.

Period	Annual Growth rate %
1997–2002	7.37
2002–2008	19.23
2008–2016	-3.79
1997–2016	5.54

6.91, df= 7, p= 0.438) did not vary significantly (Table 2). Although, the number of females per male in 2002 (3.40) was less than in 2016 (4.00) the difference was not significant (t= -1.313, df= 6, p= 0.237). Similarly, the number of immatures per adult (in 2002: 1.36 and in 2016: 0.94; t= -0.844; df= 6, p= 0.431), and number of infants per adult female (2002: 0.76 and 2016: 0.39; t= 2.144; df= 6, p= 0.076) did not differ significantly. The population growth between 1997 and 2016 was found to be 5.54 % (Table 3).

# DISCUSSION

We examined the population numbers and demographics of the Golden Langur in a rubber planta-

tion in Assam, India between 1997 and 2016. Although the reasons for the differences in the number of groups and the mean group size between the study period were not well understood due to the lack of continuous monitoring, the fluctuations in the population size could be tracked during certain periods. The large group size in 2002 and the small group size in 2008 with many groups indicated that the population might be exhibiting fusion and fission of the groups. Fusion and fission of groups are social traits in primates, and also reported in Golden Langur (Biswas 2004). Group size influences feeding time (Doran 1997; Sakura 1994), suggests that fission-fusion may serve as a mechanism to reduce within-group feeding competition and help to overcome the negative consequences of group living. Absence of the significant difference in age-sex ratios between 2002 and 2016 suggests that though the population size fluctuated, the demographical structures remained stable despite changes in vegetation structure and species composition in the habitat. Within the natural habitat of Chakrashila Wildlife Sanctuary, the group size of Golden Langur ranged 3-15 individuals, with a mean size of 7.4 and the age structure of the population comprised 49.8% adults, 33.5% juveniles and 16.7% infants (Chetry et al. 2010). Our study, however, shows

()

that the density of Golden Langur in a rubber plantation (28.16 langurs/km<sup>2</sup>) is much higher than in the natural habitat of Chakrashila Wildlife Sanctuary (12.40 langurs/ km<sup>2</sup>) (Chetry et al. 2020). The annual population growth from 1997 and 2016 (Table 3) was much higher (5.54%) than in the natural habitat of Chakrashila Wildlife Sanctuary i.e., 1.5% annual growth from 2006 (Chetry et al. 2010) to 2016 (Chetry et al. 2020). In the rubber plantation, deaths of three adult female Golden Langurs due to electrocution in 2001-2002 were reported by Medhi et al. (2004). Medhi et al. (2004) also mentioned domestic dogs as a possible threat for the Golden Langur population. This could affect the population dynamics and age-sex composition since the population of Golden Langur is small. But during this survey and our behavioral study period (2013-2016) we did not record any incident of electrocution or dog attack. The birth rate and immature survival rate were not different between the rubber plantation and adjacent natural forests of Chakrashila Wildlife Sanctuary (Shil et al. 2020). Since the birth and immature survival rate cannot be a factor of population fluctuation in the rubber plantation, therefore migration of animals could be the possible reason. Furthermore, the high nucleotide diversity of the langur population at Nayekgaon's rubber plantation (Ram et al. 2016) indicated that gene flow between the populations of other nearby fragments was probably still present. Rubber monocultures can provide corridors for the movement of Golden Langurs between fragmented habitats as canopy connectivity reduces the exposure of primates to predators (Oliveira & Dietz 2011; Cassano et al. 2014; Coleman & Hill 2014).

In areas where natural habitats have declined, primates may be forced to use altered landscapes of a matrix composition more frequently for feeding and traveling (Galán-Acedo et al. 2019). Rubber agroforests that retain some degree of natural forests support a subset of forest biodiversity in landscapes (Warren-Thomas et al. 2015). The encounter rate of Spider Monkeys Ateles geoffroyi increased with matrix functionality in the more disturbed region (Galán-Acedo et al. 2019). Feeding on young leaves and fruits of rubber (Roy & Nagarajan 2018) and dry rubber seeds by Golden Langurs (Medhi et al. 2004; Roy & Nagarajan 2018) and use of rubber trees for sleeping (Roy & Nagarajan 2018) highlight an adaptive behavior of the langurs. In Sumatra, Rizaldi et al. (2019) reported six out of nine groups of East Sumatran Banded Langur Presbytis percura adapting to feed on non-native rubber trees which were introduced into their habitat nearly 100 years ago. At least 86 primate species (17% of all primates) are actively obtaining food resources

from the anthropogenic landscape, highlighting their importance for primate conservation (Asensio et al. 2009; Arroyo-Rodríguez et al. 2017). Among forestspecialised primates, which represent 70% of the studied species, the results suggest that the reason for the persistence of their population in the altered habitat may be because they are able to supplement their diet by foraging in the modified landscape (Dunning et al. 1992). In Batang Serangan in northern Sumatra, a small population of the Sumatran Orangutan Pongo abelii, Thomas's Langur Presbytis thomasi, Long-tailed Macaque M. fascicularis fascicularis, Southern Pig-tailed Macaque M. nemestrina, Lar Gibbon Hylobates lar, and Silvered Langur T. cristatus have been reported living for several decades in a mixed agroforest system composed of Oil Palm Elaeis guineensis, rubber trees, and remnant forest (Campbell-Smith et al. 2010). The continued presence of Proboscis Monkey Nasalis larvatus for more than two decades in the cocoa and oil palm plantation in Lower Kinabatangan Floodplain suggests that the species is resilient to habitat changes (Boonratana 2013). But the loss of critical habitats and the inability to access other nearby fragments have allowed the species to persist only at lowered population size and densities, and with likely changes to their behavior and ecology (Boonratana 2013). The rate of emigration from habitat also had a very strong predicted effect on the extinction threshold; the higher the rate of emigration, the more habitat was needed for persistence (Fahrig 2001). Angolan Colobus Colobus angolensis palliatus frequently travelled and foraged in indigenous matrix vegetation (such as mangrove, wooded shrubland, and shrubland) up to four kilometers from the nearest forest fragments. Agricultural habitats, such as perennial plantation (coconut, mango and cashew nut) was also used by colobus as corridor (Anderson et al. 2007). Although initial decline in the population was observed, Golden Langurs have shown increase in the population size over the period. A similar pattern was also seen with other primates e.g., Nicobar Long-tailed Macaque M. f. umbrosus in Nicobar Islands (Velankar et al. 2016), Lion-tailed Macaque M. silenus in Western Ghats (Umapathy et al. 2011), Guerezas Colobus guereza and Blue Monkey Cercopithecus mitis in Kakamega forests in Kenya (Mammides et al. 2008). Thus, the persistence of Golden Langur in a relatively high density in the rubber plantation could be due to continued gene flow between nearby populations and the value of the rubber plantation as food resource and habitat corridor amid a disturbed, anthropogenic landscape outside of protected areas. Continuous population monitoring and ecological

#### Trachypithecus geei in rubber plantation

# REFERENCES

- Anderson, J., J.M. Rowcliffe & G. Cowlishaw (2007). Does the matrix matter? A forest primate in a complex agricultural landscape. *Biological Conservation* 135(2): 212–222. https://doi.org/10.1016/j. biocon.2006.10.022
- Arroyo-Rodríguez, V., G.K. Pérez-Elissetche, J.D. Ordóñez-Gómez, A. González-Zamora, Ó.M. Chaves, S. Sánchez-López, C.A. Chapman, K. Morales-Hernández, M. Pablo-Rodríguez & G. Ramos-Fernández (2017). Spider monkeys in human-modified landscapes: the importance of the matrix. *Tropical Conservation Science* 10: 1940082917719788. https://doi.org/10.1177/1940082917719788
- Asensio, N., V. Arroyo-Rodríguez, J.C. Dunn & J. Cristóbal-Azkarate (2009). Conservation value of landscape supplementation for howler monkeys living in forest patches. *Biotropica* 41(6): 768–773. https://doi.org/10.1111/j.1744-7429.2009.00533.x
- Bahuguna, V.K., M.H. Swaminath, S. Tripathi, T.P. Singh, V.R.S. Rawat & R.S. Rawat (2016). Revisiting forest types of India. International Forestry Review 18(2): 135–145. https://doi. org/10.1505/146554816818966345
- Barthakur, M. (1986). Weather and Climate of North East India. The Northeast Geographer 18(1): 20–27.
- Biswas, J. (2004). Ecology and social behaviour of golden langur (*Trachypithecus geei*) Khajuria, 1956). PhD thesis. Department of Zoology, Gauhati University, xi+232pp.
- Boonratana, R. (2013). Fragmentation and its significance on the conservation of Proboscis Monkey (*Nasalis larvatus*) in the Lower Kinabatangan, Sabah (North Borneo), pp. 459–475. In: Marsh, L. & C. Chapman (eds.). *Primates in Fragments. Developments in Primatology: Progress and Prospects*. Springer, New York, NY, 537pp. https://doi.org/10.1007/978-1-4614-8839-2\_31
- Borah, D.K., G.S. Solanki & P.C. Bhattacharjee (2021). Feeding ecology of capped langur (*Trachypithecus pileatus*) in a disturbed habitat in Assam, India. *Tropical Ecology* 62(3): 492–498. https://doi. org/10.1007/s42965-021-00161-6
- Burnham, K.P., D.R. Anderson & J.L. Laake (1980). Estimation of density from line transect sampling of biological populations. *Wildlife Monographs* (72): 3–202.
- Campbell-Smith, G., H.V. Simanjorang, N. Leader-Williams & M. Linkie (2010). Local attitudes and perceptions toward crop-raiding by orangutans (*Pongo abelii*) and other nonhuman primates in northern Sumatra, Indonesia. *American Journal of Primatology* 72(10): 866–876. https://doi.org/10.1002/ajp.20822
- Cassano, C.R., J. Barlow & R. Pardini (2014). Forest loss or management intensification? Identifying causes of mammal decline in cacao agroforests. *Biological Conservation* 169: 14–22. https:// doi.org/10.1016/j.biocon.2013.10.006
- Champion, H.G. & S.K. Seth (1968). A Revised Survey of the Forest Types of India. Manager of publications, New Delhi, 404pp.
- Chapman, C.A. & C.A. Peres (2001). Primate conservation in the new millennium: the role of scientists. *Evolutionary Anthropology: Issues, News, and Reviews* 10(1): 16–33. https://doi.org/10.1002/1520-6505(2001)10:1<16::aid-evan1010>3.0.co;2-0
- Chetry, D., R. Chetry, K. Ghosh & P.C. Bhattacharjee (2010). Status and conservation of golden langur in Chakrashila Wildlife Sanctuary, Assam, India. *Primate Conservation* 2010(25): 81–86. https://doi. org/10.1896/052.025.0112
- Chetry, D., M. Phukan, R. Chetry, R.N. Boro, A.K. Das & P.C. Bhattacharjee (2020). Conservation Status of the Golden Langur Trachypithecus geei in Chakrashila Wildlife Sanctuary, Assam, India. Primate Conservation 2020(34): 167–173.

- Choudhury, A.U. (2002). Golden langur Trachypithecus geei threatened by habitat fragmentation. Zoo's Print Journal 17(2): 699–703. https://doi.org/10.11609/jott.zpj.17.2.699-703
- Coleman, B.T. & R.A. Hill (2014). Living in a landscape of fear: the impact of predation, resource availability and habitat structure on primate range use. *Animal Behaviour* 88: 165–173. https://doi. org/10.1016/j.anbehav.2013.11.027
- **Cowlishaw, G. (1999).** Predicting the pattern of decline of African primate diversity: an extinction debt from historical deforestation. *Conservation Biology* 13(5): 1183–1193. https://doi.org/10.1046/j.1523-1739.1999.98433.x
- Cowlishaw, G. & R. Dunbar (2000). Primate Conservation Biology, University of Chicago Press, Chicago, 498pp.
- Das, J., D. Chetry, R. Medhi & A. Choudhury (2020). Trachypithecus geei. The IUCN Red List of Threatened Species 2020: e.T22037A17960997. Downloaded on 06 March 2021. https://doi.org/10.2305/IUCN.UK.2020- 3.RLTS.T22037A17960997.en
- Davey, C.A., R.A. Pielke Sr. & K.P. Gallo (2006). Differences between near-surface equivalent temperature and temperature trends for the eastern United States: Equivalent temperature as an alternative measure of heat content. *Global and Planetary Change* 54(1–2): 19–32. https://doi.org/10.1016/j.gloplacha.2005.11.002
- Doran, D. (1997). Influence of seasonality on activity patterns, feeding behavior, ranging, and grouping patterns in Tai chimpanzees. International Journal of Primatology 18(2): 183–206. https://doi. org/10.1023/a:1026368518431
- Dunning, J.B., B.J. Danielson & H.R. Pulliam (1992). Ecological processes that affect populations in complex landscapes. *Oikos* 65(1): 169–175. https://doi.org/10.2307/3544901
- Estrada, A., P.A. Garber, A.B. Rylands, C. Roos, E. Fernandez-Duque, A. Di Fiore, K.A.I Nekaris, V. Nijman, E.W. Heymann, J.E. Lambert & F. Rovero (2017). Impending extinction crisis of the world's primates: Why primates matter. *Science Advances* 3(1): e1600946. https://doi.org/10.1126/sciadv.1600946
- Fahrig, L. (2001). How much habitat is enough? Biological Conservation 100(1): 65–74. https://doi.org/10.1016/s0006-3207(00)00208-1
- Ferreira, A.S., Y. Le Pendu & R.A. Martinez (2018). The use of a mixed rubber landscape by tufted-ear marmosets. *Primates 59*(3): 293– 300. https://doi.org/10.1007/s10329-017-0645-4
- Foley, J.A., N. Ramankutty, K.A. Brauman, E.S. Cassidy, J.S. Gerber, M. Johnston, N.D. Mueller, C. O'Connell, D.K. Ray, P.C. West & C. Balzer (2011). Solutions for a cultivated planet. *Nature* 478(7369): 337–342. https://doi.org/10.1038/nature10452
- Galán-Acedo, C., V. Arroyo-Rodríguez, A. Estrada & G. Ramos-Fernández (2019). Forest cover and matrix functionality drive the abundance and reproductive success of an endangered primate in two fragmented rainforests. *Landscape Ecology* 34(1): 147–158. https://doi.org/10.1007/s10980-018-0753-6
- Ghosh, S. (2009). Report on the distribution and population status of golden langur (*Trachypithecus geei*) in Bodoland Territorial Council, Assam, India, 44pp.
- Gibbs, H.K., A.S. Ruesch, F. Achard, M.K. Clayton, P. Holmgren, N. Ramankutty & J.A. Foley (2010). Tropical forests were the primary sources of new agricultural land in the 1980s and 1990s. *Proceedings* of the National Academy of Sciences 107(38): 16732–16737. https:// doi.org/10.1073/pnas.0910275107/-/DCSupplemental
- Isaac, N.J.B. & G. Cowlishaw (2004). How species respond to multiple extinction threats. *Proceedings of the Royal Society of London, Series B: Biological Sciences*, 271(1544): 1135–1141. https://doi. org/10.1098/rspb.2004.2724
- Khajuria, H. (1956). A new langur (Primates: Colobinae) from Goalpara district, Assam. Annals and Magazine of Natural History 12(9): 86– 88. https://doi.org/10.1080/00222935608655728
- Mammides, C., M. Cords & M.K. Peters (2009). Effects of habitat disturbance and food supply on population densities of three primate species in the Kakamega Forest, Kenya. *African Journal of Ecology* 47(1): 87–96. https://doi.org/10.1111/j.1365-2028.2007.00921.x
- Maxwell, S.L., R.A., Fuller, T.M. Brooks & J.E. Watson (2016). The ravages of guns, nets and bulldozers. *Nature* 536(7615): 143–145.

etb

#### Trachypithecus geei in rubber plantation

(in)

#### https://doi.org/10.1038/536143a

- McKenney, B., Y. Chea, P. Tola & T. Evans (2004). Focusing on Cambodia's high value forests: livelihoods and management. Cambodia Development Resource Institute; Wildlife Conservation Society, Phnom Penh, Cambodia, 129pp.
- Medhi, R., D. Chetry, P.C. Bhattacharjee & B.N. Patiri (2004). Status of *Trachypithecus geei* in a rubber plantation in Western Assam, India. *International Journal of Primatology* 25(6): 1331–1337. https://doi.org/10.1023/b:ijop.0000043965.38722.63
- National Research Council (1981). Techniques for the study of primate population ecology. The National Academic Press, Washington DC, 255pp.
- Oliveira, L.C. & J.M. Dietz (2011). Predation risk and the interspecific association of two Brazilian Atlantic forest primates in Cabruca agroforest. *American Journal of Primatology* 73: 852–860. https://doi.org/10.1002/ajp.20952
- Pielke Sr., R.A., C. Davey & J. Morgan (2004). Assessing "global warming" with surface heat content. *Eos, Transactions American Geophysical Union* 85(21): 210–211. https://doi.org/10.1029/2004eo210004
- Prevedello, J.A. & M.V. Vieira (2010). Does the type of matrix matter? A quantitative review of the evidence. *Biodiversity and Conservation* 19(5): 1205–1223. https://doi.org/10.1007/s10531-009-9750-z
- Ram, M.S., S.M. Kittur, J. Biswas, S. Nag, J. Shil & G. Umapathy (2016). Genetic diversity and structure among isolated populations of the endangered gees golden langur in Assam, India. *PLoS One* 11(8): e0161866. https://doi.org/10.1371/journal.pone.0161866
- Rizaldi, K.I., I. Prasetio, Z.H. Lee, S. Jabbar & A. Ang (2019). Preliminary study on the distribution and conservation status of the east Sumatran banded langur *Presbytis femoralis percura* in Riau Province, Sumatra, Indonesia. *Asian Primates Journal* 8: 25–36.
- Roy, D. & R. Nagarajan (2018). Biology, ecology, and conservation of golden langur, *Trachypithecus geei*. pp. 251–283. In: Sivaperuman, C., & K. Venkataraman (eds.). *Indian hotspots: Vertebrate Faunal Diversity, Conservation and Management Volume 1*. Springer, Singapore, 397pp. https://doi.org/10.1007/978-981-10-6605-4\_13
- Sakura, O. (1994). Factors affecting party size and composition of chimpanzees (Pan troglodytes verus) Bossou, Guinea. International Journal of Primatology 15(2): 167–183. https://doi.org/10.1007/ BF02735272
- Shil, J., J. Biswas & H.N. Kumara (2020). Influence of habitat conditions on group size, social organization, and birth pattern of golden langur (*Trachypithecus geei*). *Primates* 61(6): 797–806. https://doi. org/10.1007/s10329-020-00829-y

Srivastava, A. (2006a). Conservation of threatened primates of

Northeast India. Primate Conservation 2006(20): 107-113. https://doi.org/10.1896/0898-6207.20.1.107

- Srivastava, A. (2006b). Ecology and conservation of the golden langur, Trachypithecus geei, in Assam, India. Primate Conservation 2006(21): 163–170. https://doi.org/10.1896/0898-6207.21.1.163
- Srivastava, A., M. Baruah & S.M. Mohnot (2001a). The population dynamics and conservation of golden langur. *Journal of the Bombay Natural History Society* 98(1): 12–17.
- Srivastava, A., J. Biswas, J. Das & P. Bujarbarua (2001b). Status and distribution of Golden Langurs (*Trachypithecus geei*) in Assam, India. *American Journal of Primatology* 55(1): 15–23. https://doi. org/10.1002/ajp.1035
- Struhsaker, T.T. & J.F. Oates (1975). Comparison of the behavior and ecology of red colobus and black-and-white colobus monkeys in Uganda: a summary, pp. 103–123. In: Russel, H.T. (ed.). Socioecology and Psychology of Primates. Mouton Publishers, The Hague, Paris, 474pp. https://doi.org/10.1515/9783110803839.103
- Tordoff, A.W., R.J. Timmins, A. Maxwell, K. Huy, V. Lic & E.H. Khou (2005). Biological assessment of the Lower Mekong dry forests ecoregion final report. WWF, Phnom Penh, 192pp.
- Umapathy, G., S. Hussain & S. Shivaji (2011). Impact of Habitat Fragmentation on the Demography of Lion-tailed Macaque (*Macaca silenus*) Populations in the Rainforests of Anamalai Hills, Western Ghats, India. *International Journal of Primatology* 32(4): 889–900. https://doi.org/10.1007/s10764-011-9508-9
- Velankar, A.D., H.N. Kumara, A. Pal, P.S. Mishra & M. Singh (2016). Population Recovery of Nicobar Long-Tailed Macaque Macaca fascicularis umbrosus following a Tsunami in the Nicobar Islands, India. PLOS ONE 11(2): e0148205. https://doi.org/10.1371/journal. pone.0148205
- Wickham, J.D., T.G. Wade & K.H. Riitters (2012). Comparison of cropland and forest surface temperatures across the conterminous United States. Agricultural and Forest Meteorology 166-167: 137– 143. https://doi.org/10.1016/j.agrformet.2012.07.002
- Wangchuk, T. (1997). A census and the biogeography of Golden Langurs (*Presbytis geei*) in Bhutan. *Tigerpaper* 22(3): 1–6.
- Warren-Thomas, E., P.M. Dolman & D.P. Edwards (2015). Increasing demand for natural rubber necessitates a robust sustainability initiative to mitigate impacts on tropical biodiversity. *Conservation Letters* 8(4): 230–241. https://doi.org/10.1111/conl.12170
- Watling, J.I., A.J. Nowakowski, M.A. Donnelly & J.L. Orrock (2011). Meta-analysis reveals the importance of matrix composition for animals in fragmented habitat. *Global Ecology and Biogeography* 20(2): 209–217. https://doi.org/10.1111/j.1466-8238.2010.00586.x
- https://pages.uoregon.edu/rgp/PPPM613/class8a.htm Electronic version Accessed 12 March 2021.



18686

Journal of Threatened Taxa | www.threatenedtaxa.org | 26 June 2021 | 13(7): 18687–18694 ISSN 0974-7907 (Online) | ISSN 0974-7893 (Print) https://doi.org/10.11609/jott.7207.13.7.18687-18694 #7207 | Received 22 February 2021 | Final received 27 May 2021 | Finally accepted 30 May 2021



Population assessment of the endangered Western Hoolock Gibbon Hoolock hoolock Harlan, 1834 at Sheikh Jamal Inani National Park, Bangladesh, and conservation significance of this site for threatened wildlife species

M. Tarik Kabir <sup>1</sup><sup>(i)</sup>, M. Farid Ahsan <sup>2</sup><sup>(i)</sup>, Susan M. Cheyne <sup>3</sup><sup>(i)</sup>, Shahrul Anuar Mohd Sah <sup>4</sup><sup>(i)</sup>, Susan Lappan <sup>5</sup><sup>(i)</sup>, Thad Q. Bartlett <sup>6</sup><sup>(i)</sup> & Nadine Ruppert <sup>7</sup><sup>(i)</sup>

<sup>1,4,5,7</sup> School of Biological Sciences, Universiti Sains Malaysia, 11800 Pulau Pinang, Malaysia.
 <sup>2</sup> Department of Zoology, University of Chittagong, Chattogram, Bangladesh.
 <sup>3</sup> Department of Social Science, Oxford Brookes University, Oxford, Oxfordshire, GB, United Kingdom.
 <sup>5</sup> Department of Anthropology, Appalachian State University, Boone, NC, United States of America.
 <sup>6</sup> Department of Anthropology, The University of Texas at San Antonio, 6900 North Loop 1604 West, San Antonio, TX 78249, United States of America.
 <sup>1,2,3,5,6,7</sup> IUCN SSC PSG Section on Small Apes.

<sup>1</sup>tarikkabir84@gmail.com, <sup>2</sup>faridahsan55@yahoo.com, <sup>3</sup>section.small.apes@gmail.com, <sup>4</sup>sanuar@usm.my, <sup>5</sup>lappansm@appstate.edu, <sup>6</sup>thad.bartlett@utsa.edu, <sup>7</sup>n.ruppert@usm.my (corresponding author)

Abstract: Sheikh Jamal Inani National Park (Inani) is a wildlife habitat in Bangladesh located under the Cox's Bazar South Forest Division, Cox's Bazar. It constitutes significant habitat for the charismatic and globally 'Endangered' Western Hoolock Gibbon *Hoolock hoolock* in Bangladesh. Here, we show that Inani is a poorly-known gibbon habitat with a population of seven groups, comprising a total of 18 individuals. Among them, 77.8% were adults (males and females), and 11.1%, 5.6%, and 5.6% were sub-adults, juveniles, and infants, respectively, indicating low reproductive output. Five of seven groups had no offspring present in the group, and the mean group size of 2.57 individuals/group is low compared to other habitats in Bangladesh. Beside Western Hoolock Gibbon, Inani is home to many threatened wildlife species. The first record of the Slaty-backed Flycatcher *Ficedula erithacus* in Bangladesh occurred in Inani, adding this new species to the national bird checklist of Bangladesh. The presence of the globally 'Endangered' Asian Elephant *Elephas maximus*, Phayre's Langur *Trachypithecus phayrei*, & Elongated Tortoise *Indotestudo elongata* and the globally 'Vulnerable' Northern Pig-tailed Macaque *Macaca leonina*, Capped Langur *Trachypithecus pileatus*, Indian Leopard *Panthera pardus*, & Asiatic Softshell Turtle *Amyda cartilaginea* highlight the importance of Inani as a conservation area in Bangladesh. The Western Hoolock Gibbon and other threatened wildlife of Inani are now on the verge of local extinction due to a sharp increase in forest resource extraction resulting from the recent influx of large numbers of Rohingya refugees from Myanmar, many of whom have settled around Inani. Through stakeholder interviews in the area, we have identified feasible and measurable conservation actions at Inani that are urgently needed to prevent further loss of wildlife and to protect this important gibbon habitat.

Keywords: Cox's Bazar South Forest Division, Rohingya, Slaty-backed Flycatcher.

Editor: Honnavalli N. Kumara, Salim Ali Centre for Ornithology and Natural History, Coimbatore, India.

Date of publication: 26 June 2021 (online & print)

Citation: Kabir, M.T., M.F. Ahsan, S.M. Cheyne, S.A.M. Sah, S. Lappan, T.Q. Bartlett & N. Ruppert (2021). Population assessment of the endangered Western Hoolock Gibbon *Hoolock hoolock Harlan*, 1834 at Sheikh Jamal Inani National Park, Bangladesh, and conservation significance of this site for threatened wildlife species. *Journal of Threatened Taxa* 13(7): 18687–18694. https://doi.org/10.11609/jott.7207.13.7.18687-18694

**Copyright:** © Kabir et al. 2021. Creative Commons Attribution 4.0 International License. JoTT allows unrestricted use, reproduction, and distribution of this article in any medium by providing adequate credit to the author(s) and the source of publication.

Funding: This study was funded by the IUCN Section on Small Apes, Gibbon Conservation Alliance, Wildlife Conservation Network, International Primatological Society as the Galante Family Winery Conservation Scholarship, Global Wildlife Conservation: Primate Action Fund (Grant Number: 5385.006-0318) and Rufford Foundation Small Grant (Grant Number: 33003-01) through the Malaysian Primatological Society.

Competing interests: The authors declare no competing interests.

For Author details, Author contributions and Acknowledgements see end of this article.



#### Kabir et al.

# INTRODUCTION

Sheikh Jamal Inani National Park (short: Inani) is the southern-most natural, although heavily degraded, forest in Bangladesh. It was previously known as Inani Reserved Forest, and was declared a National Park in 2019 by the Bangladesh Government. Inani includes the last remnants of degraded natural forest in Cox's Bazar South Forest Division and supports many globally threatened wildlife species (Kabir et al. 2014, 2015, 2017). These forests also form a wildlife corridor between Myanmar and Bangladesh that is recognized in Bangladesh as a prominent Asian Elephant corridor (IUCN Bangladesh 2018).

Rohingya refugees are defined by the People's Republic of Bangladesh as 'forcibly-displaced Myanmar nationals' (UNDP Bangladesh and UN WOMEN Bangladesh 2018). About a million Rohingya refugees have settled in Bangladesh in successive waves of displacement since the early 1990s (https://www.unhcr.org/rohingya-emergency. html), of which 716,915 are new arrivals since 25 August 2017 (https://data2.unhcr.org/en/situations/myanmar\_ refugees). They have settled at Ukhia and Teknaf upazila (sub district) under the Cox's Bazar District of Bangladesh. The majority of them have settled around or inside the Ukhia Reserved Forest, Sheikh Jamal Inani National Park, and Teknaf Wildlife Sanctuary, administered by the Bangladesh Government and UNHCR. Makeshift camps and fuel-wood collection have had significant impacts on forested areas, resulting in forest degradation and habitat loss, wildlife habitat fragmentation, loss of wildlife corridors, and an increase in elephant-human conflict (UNDP Bangladesh and UN WOMEN Bangladesh 2018).

Several recent publications over the last 12 years describe wildlife diversity and conservation in Inani (e.g., Akhter et al. 2009; Ahmed et al. 2011; Rahman & Mannan 2011; Kabir et al. 2014, 2015, 2017; Haidar et al. 2017). Drastically decreasing habitat quality at Inani due to forest loss and other threats, such as encroachment and extraction of forest products by nearby local and Rohingya communities, however, are driving the Western Hoolock Gibbon, as well as other wildlife species, to the brink of local extinction.

No recent information has been published on the population status of Western Hoolock Gibbon *Hoolock hoolock* Harlan, 1834 at this site (Image 1). New information is provided in this paper on the population status of Western Hoolock Gibbons at Inani, and we report the occurrence of other globally threatened wildlife species, indicating the value of the site. Through stakeholder interviews in the area, we identified in situ conservation initiatives that should be undertaken




Image 1. Western Hoolock Gibbon Hoolock hoolock

immediately to protect Western Hoolock Gibbon and other threatened species at Inani.

#### MATERIALS AND METHODS

#### **STUDY AREA**

The Sheikh Jamal Inani National Park (21.226642 N and 092.081416 E) covers an area of 7085.16 ha of hill forest in the Inani Forest Range under the Cox's Bazar South Forest Division of Cox's Bazar District of Bangladesh. It is bordered by the Himchhari National Park in the north, Teknaf Wildlife Sanctuary in the south, Ukhia Reserved Forest in the east, and the Bay of Bengal in the west.

The vegetation of Inani is mixed-evergreen forest dominated by degraded secondary forests. Major tree species are Garjan *Dipterocarpus* spp., Chapalish *Artocarpus chama*, Chundul *Tetrameles nudiflora*, Civit *Swintonia floribunda*, Telsur *Hopea odorata*, Shimul *Bombax* spp., Pitraj *Aphanamixis polystachya*, Koroi *Albizia* spp., Bandorholla *Duabhanga grandiflora*, Jam *Syzygium* spp., Rata *Amoora wallichii*, Nageshwar *Mesua ferrea*, Uri-am *Magnifera longipes*, Bhadi/Jiol *Lannea coromandelica*, Jarul *Lagerstroemia* spp., Gamar *Gmelia arborea*, Figs *Ficus* spp., and Ajuli *Dillenia pentagyna* (Kabir 2012).

The composition of the undergrowth, including bamboos, varies considerably from place to place. The most common species are Mulibansh *Melocanna bambusoides*, Mitinga *Bambusa tulda*, Ground Orchid

Geodorum spp., Galla Bet Daemonorops jenkinsianus, and Bet Calamus spp.. There is an abundance of creepers, lianas, and epiphytes, including Tinospora cordifolia, Vitis spp., Spatholobus roxburghii, Entada pursaetha, Derris spp., Ipomoea spp., Passiflora spp., Oberonia spp., and others.

# METHODS

Western Hoolock Gibbon habitats in Bangladesh consist only of small habitat fragments, in contrast to the larger, more continuous habitats of the species in other countries (Ahsan 1994; Geissmann et al. 2013; Ray et al. 2015). A gibbon population census was conducted by the total-count method and groups were detected at established listening posts (following Brockelman & Ali 1987; Cheyne et al. 2007; Brockelman et al. 2009). One observer sat at one listening post carefully noting the singing times and durations of singing bouts of gibbon pairs, taking compass bearings, and estimating the distance from the singing pair to the listening post. Upon visual encounters, observer(s) assessed the group composition. Adult males, adult females, subadult males, subadult females, juveniles, and infants were estimated on the basis of the body size and coat colour (Kakati et al. 2009), and behavioral pattern (Ahsan 1994). Groups were distinguished by location, group composition and distance between groups, and all groups identified were given a distinct identification number for long-term monitoring. Gibbon groups were monitored from January 2017 to January 2021 to confirm group compositions. Gibbon population monitoring was conducted from early morning to early afternoon (0600 to 1400 h) for a period of four consecutive days/month from October to April during the monitoring period. The occurrence of other threatened wildlife species was confirmed opportunistically through direct visual observations during field trips from January 2013 to January 2021.

Threat assessment was conducted through direct field observations and feasible conservation measures were identified in discussions with focus groups, including forest-dependent people, nearby communities and villagers, community patrol groups, local community leaders and other relevant stakeholders, such as forest department staff (BOBLME 2013; Alam et al. 2014). Three focus-group discussions (FGD) were conducted with the participants at Boro Inani, Patuartake, and Swankhali between March and June 2018. There were 10-12 participants in each FGD. Participants were selected in consultation with the local forest department and village headmen. Predefined questionnaires were completed to assess the perceived impact of the huge Rohingya influx to Inani and to identify possible conservation measures to save the wildlife at Inani, including its Western Hoolock Gibbons (Alam et al. 2014).

# RESULTS

Seven groups of Western Hoolock Gibbons consisting of 18 individuals were confirmed to reside in Sheikh Jamal Inani National Park during the study period (Table 1). Six groups were reported from Inani Forest Beat (local administration unit of Bangladesh Forest Department) and one from Swankhali Forest Beat (Inani Forest Range). Only two of these groups (Groups 3 and 4) showed evidence of reproduction during the study period, including an adult pair with a subadult and an infant, and an adult pair with a subadult and a juvenile (Table 1). The mean group size was 2.57 individuals (n= 7). Synchronous singing by Groups 1, 2, 3, & 4 was heard at least twice,

Forest jurisdiction	Area	Group number		Group composition				Total individuals	
			AM	AF	SaM	SaF	Ju	In	
Inani Range	Inani Beat	1	1	1	-	-	-	-	2
Inani Range	Inani Beat	2	1	1	-	-	-	-	2
Inani Range	Inani Beat	3	1	1	1	-	-	1	4
Inani Range	Inani Beat	4	1	1		1	1	-	4
Inani Range	Inani Beat	5	1	1	-	-	-	-	2
Inani Range	Inani Beat	6	1	1	-	-	-	-	2
Inani Range	Swankhali Beat	7	1	1	-	-	-	-	2
Total			7	7	1	1	1	1	18

Table 1. Group sizes and composition of Western Hoolock Gibbons at Shekih Jamal Inani National Park, Bangladesh in January 2021.

\*AM—Adult male | AF—Adult female | SaM—Sub-adult male | SaF—Sub-adult female | Ju—Juvenile | In—Infant.

Kabir et al.

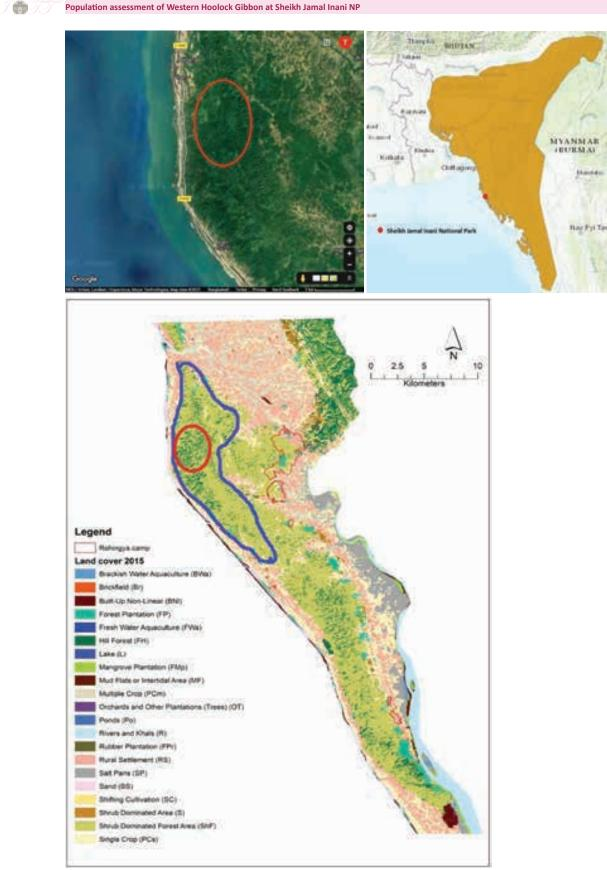


Figure 1. Sheikh Jamal Inani National Park. Top left: satellite image with proposed conservation core area (red area). Top right: IUCN distribution map of Hoolock hoolock. Bottom: Sheikh Jamal Inani National Park (blue outline) with proposed conservation core area (red circle). (Sources: top left: Google Earth; top right: www.iucnredlist.org; bottom: UNDP Bangladesh and UN WOMEN Bangladesh 2018)

etb

which indicates that they were separate groups. The area inhabited by Groups 1–4 is considered as the core area for immediate conservation action (Figure 1). Groups 1, 2, 3, 5, 6, & 7 were first observed in 2014 during an opportunistic wildlife survey at Inani and at that time, each group consisted of only an adult male and female. Group 3 produced an offspring in early 2015 and again in January 2021.

Inani is a significant habitat for many globally threatened wildlife species, which also require immediate conservation initiatives. The presence of the Indian Leopard Panthera pardus fusca in Cox's Bazar District of Bangladesh was first confirmed in 2014 in the core gibbon habitat of Inani (Kabir et al. 2017), with additional sightings in 2017 and 2018 (M. Tarik Kabir, pers. obs. 2017 & 2018). During the gibbon surveys, we also made the first observations of the Slaty-backed Flycatcher Ficedula erithacus in Bangladesh (Image 2). It was identified by its orange underparts, deep blue upperparts and black tail with white base in males (Image 2). This species was previously reported as having a global distribution in Bhutan, China, India, Laos, Myanmar, Nepal, Vietnam, and Thailand (BirdLife International 2016) and now we confirm that its range extends into Bangladesh. It was first sighted in January 2014 in an area dominated by shrubs and homestead vegetation near human habitations and was sighted again at the same place in February 2016.

The globally 'Endangered' Asian Elephant *Elephas* maximus, Phayre's Langur *Trachypithecus phayrei*, & Elongated Tortoise *Indotestudo elongata* and the 'Vulnerable' Capped Langur *Trachypithecus pileatus*, Northern Pig-tailed Macaque *Macaca leonina*, Indian Leopard *Panthera pardus*, & Asiatic Softshell Turtle *Amyda cartilaginea* were also observed in the core gibbon habitat of Inani.

IUCN Bangladesh (2018) has estimated that the total population of elephants in the five forest ranges of the Cox's Bazar South Forest Division includes only 38 individuals (31-45). Elephants are now isolated in Inani, Ukhia, Shilkhali, Whykheong, and Teknaf forest ranges due to the blocking of the Ukhia-Ghundhum Elephant Corridor by Rohingya settlements since 2017 (Irfanullah 2018). Focus-group discussions with the relevant stakeholders showed that elephant-human interaction has dramatically increased at Inani, in the area of Mohammad Shafir Beel, after the recent influx of Rohingya refugees who live around the forest and collect firewood and other forest resources on an unsustainable level. The interviewees also agreed that the wildlife habitat of Inani will vanish in a short period of time if the current situation is not mitigated. Beside the negative

impacts on wildlife and habitat quality resulting from the influx of refugees, the gibbon habitat in Inani has also been destroyed and degraded by illegal resource harvesting and encroachment by local communities and forest-dependent people. Local communities collect the stems of saplings of various tree species and use them as poles for their betel-leaf vineyards. The interviewees stated that they think that habitat destruction and degradation may be mitigated through regular patrolling of the forest department and with direct involvement of the local community, more dialogue among policy makers and the forest-living people, and an extensive habitat restoration programme.

# DISCUSSION

The Western Hoolock Gibbon is a 'Critically Endangered' species in Bangladesh (IUCN Bangladesh 2015) and an 'Endangered' species globally (Brockelman et al. 2019). About 282 individuals were reported in Bangladesh in surveys over a decade ago (Islam et al. 2006). Islam et al. (2006) observed two groups of gibbons in the Inani Range and five in the Ukhia Range during eightday (Inani) and nine-day (Ukhia) survey periods. Based on our survey results, it seems likely that Inani supported a larger gibbon population during the 2003–2004 survey period, and that not all gibbon groups were observed within the short survey period. Moreover, at that time, the habitat quality was much better than presently, but gibbons have now become locally extinct in Ukhia (M. Tarik Kabir, pers. obs. 2020).

It was revealed in this study that Sheikh Jamal Inani National Park supports the fourth largest population of Western Hoolock Gibbons in Bangladesh, after the larger populations in Lawachara National Park, Adampur Reserved Forest, and Kaptai National Park (Islam et al. 2006). Ahsan (2001) reported that the mean group size of Western Hoolock Gibbons was 3.0 (n= 8) at West Bhanugach in northeastern Bangladesh, whereas Feeroz & Islam (1992) estimated a mean group size of 3.17 (n= 6) in the same area. Comparison between group sizes in Inani and other habitats suggest a lower reproductive output at Inani. Loss of adequate food sources and changes in the habitat structures have led to low encounter rates and small group sizes at the fragmented Western Hoolock Gibbon habitats in eastern Assam, India (Kakati et al. 2009). Low population densities have also been reported among primates in Mexico and Brazil due to reduced food resources and habitat fragmentation (Estrada & Coates-Estrada 1996; Chiarello & Melo 2000). Gibbon habitat in

Kabir et al.




Image 2. A—Slaty-backed Flycatcher *Ficedula erithacus* from Inani, the first record of this species in Bangladesh | B—Western Hoolock Gibbon *Hoolock hoolock* at Inani | C—Pugmark of Indian Leopard *Panthera pardus* at Inani | D—Phayre's Leaf Monkey *Trachypithecus phayrei* at Inani | E—Fire wood collection from gibbon habitat in Ukhia | F—Loss of gibbon habitat at Ukhia. © M. Tarik Kabir.

Inani is highly degraded and fragmented without upper canopy trees, which is likely the main reason for their low reproductive output. We suggest that an extensive habitat restoration programme (Hossain et al. 2008) and the total protection of gibbon habitats at Inani are required to ensure the survival of the gibbons in this area.

Many globally threatened wildlife species, including the Western Hoolock Gibbon, are now on the verge of extinction at Inani due to sharply increased pressure on natural forest resources due to the recent influx of large numbers of Rohingya refugees from Myanmar into the area. The total number of registered Rohingya refugees in Cox's Bazar district is 866,457, according to the Bangladesh Government and UNHCR, of which 716,915 are new arrivals since 25 August 2017 (https://data2. unhcr.org/en/situations/myanmar\_refugees).

Refugees have temporarily settled in the area by clearing forests on both sides of the Cox's Bazar-Teknaf highway, mostly residing in the fringes of Ukhia Reserved Forest, Inani and Teknaf Wildlife Sanctuary, which is increasing human-wildlife conflict in the area (Irfanullah 2018). About 3,713 acres of forest land were completely cleared to make Rohingya settlements in Ukhia, Whykheong, and Teknaf forest ranges in 2017 (UNDP Bangladesh and UN WOMEN Bangladesh 2018). According to the Bangladesh Forest Department, an additional 6,163 acres of forest land was damaged in the areas affected by Rohingya settlement, with no up-todate information on the habitat status (ADB 2019).

Deforestation and forest fragmentation, changes

in forest cover, biomass reduction, loss of species, loss of wildlife habitat, shrinkage of wildlife corridors and increased mortality risk for wildlife are expected to result from the large influx of migrants into Inani (UNDP Bangladesh and UN WOMEN, Bangladesh 2018). The area influenced by Rohingya refugees is estimated to cover 44% of the 60,000 ha landscape encompassing Sheikh Jamal Inani National Park, Ukhia Forest Range and Teknaf Wildlife Sanctuary (UNDP Bangladesh and UN WOMEN Bangladesh 2018), putting enormous pressure on this landscape and the remaining forests. For example, an estimated 6,800 tons of fuel wood is required each month by the refugee population, of which approximately 50% is collected from the forests (UNDP Bangladesh and UN WOMEN Bangladesh 2018). Fortunately, the Rohingya community does not hunt the gibbons. Liquefied petroleum gas (LPG) and improved cooking stoves have been distributed since August 2018 to Rohingya refugees and host communities to reduce the demand for firewood from the nearby forest (IUCN Bangladesh 2019). Firewood demand dropped by 79 % among the Rohingya families after the LPG was provided (IUCN Bangladesh 2019), but small-scale fuel-wood collection will continue to pose huge pressure on natural resources at and around Inani.

#### RECOMMENDATIONS

Western Hoolock Gibbons are likely to disappear from Sheikh Jamal Inani National Park in the near future, if the current trend of habitat destruction continues. The presence of large Rohingya refugee settlements have created a critical situation that puts pressure on threatened species. Management and conservation by the Bangladesh Forest Department of the whole of Inani is not possible due to socio-political issues and the pressure being placed on natural resources by people living around the forest. The Forest Department also has a shortage of manpower and other resources to protect the large forest area. Nonetheless, the following steps can be considered for protection and management of the gibbon habitats of Inani:

1. Community members are urged to take immediate action to demarcate one designated area of about 2,000 ha in the core gibbon habitat of Narikella Jhuri-Bairuntali (21.229074N, 92.070104E) as a totally protected zone. Regular monitoring and patrolling of this zone should be prioritized by the Bangladesh Forest Department as extensive monitoring and patrolling to the whole Inani area is not possible;

2. Any resource harvesting from this core areas

should be strictly prohibited and wide public awareness campaigns must be organized to develop a positive response among the forest-dependent people, especially fuel and timber wood collectors;

3. Regular patrolling and habitat monitoring by the Forest Department should be conducted in partnership with community patrol groups, comprising community members and local leaders, to create a sense of stewardship and enhance protection of forests as well as wildlife;

4. Highly degraded areas identified by the Forest Department should be rehabilitated and enriched by extensive habitat restoration programmes with native tree species, including important food items for gibbons;

5. Alternative and long-lasting poles for betel vineyards should be provided by NGOs and the Government of Bangladesh at reasonable prices to prevent over-harvesting of tree saplings from the forest. Extensive awareness programmes should be conducted to discourage the collection of forest wood for poles;

6. Proper use of alternative sources of fuel wood for refugees should be ensured and regularly provided by concerned authorities; and

7. General public education and awareness programs for different stakeholders should be implemented to help to manage the globally threatened wildlife habitat of Bangladesh on a larger scale.

# REFERENCES

- ADB (2019). Assessment Report on Ecological Assessment of Some Selected Sites in UKhia and Teknaf, Cox' Bazar, Bangladesh, Prepared by M. Monirul H. Khan, Dhaka, Bangladesh, 66pp.
- Ahmed, A., M.K. Hossain & A.T.M.R. Hoque (2011). People's perception on depletion of forest resources in Ukhia and Teknaf by Rohingya Refugees. *Green University Review* 2(2): 185-199.
- Ahsan, M.F. (1994). Behavioural ecology of the Hoolock Gibbon (*Hylobates hoolock*) in Bangladesh. Ph.D. Dissertation. University of Cambridge, Cambridge, xxiv+446 pp.
- Ahsan, M.F. (2001). Socio-ecology of the Hoolock Gibbon (*Hylobates hoolock*) in two forests of Bangladesh, pp. 286–299. In: Chicago Zoological Society (ed.). *The Apes: Challenges for the 21<sup>st</sup> Century. Brookfield Zoo, May 10–13, 2000, Conference Proceedings*. Chicago Zoological Society, Brookfield, Illinois, U.S.A., viii+376pp.
- Akhter, M.S., S.I. Sohel & M.P.R.M. Alamgir (2009). Impact of forest and non-forest villagers on Ukhia and Inani forest Range under Cox's Bazar (South) Forest Division, Bangladesh. *Proceedings of the Pakistan Academy of Sciences* 46(1): 13–22.
- Alam, S., K. Misbahuzzaman, M.A. Rahman & M.H. Kabir (2014). Threats to the Teknaf Wildlife Sanctuary of Bangladesh. *Journal of Environmental Science and Natural Resources* 7(1): 233–239.
- BirdLife International (2016). Ficedula erithacus. The IUCN Red List of Threatened Species 2016: e.T22709334A94203430. Downloaded on 07 January 2019. https://doi.org/10.2305/IUCN.UK.2016-3.RLTS. T22709334A94203430.en
- **BOBLME (2013).** Marine Protected Areas in Bangladesh a framework for establishment and management. Dhaka, Bangladesh, 181pp.

Brockelman, W.Y. & R. Ali (1987). Methods of surveying and sampling

forest primate populations, pp. 23-62. In: C.W. Marsh & R.A. Mittermeier (eds.). *Primate Conservation in the Tropical Rain Forest*, New York, xviii+365pp.

- Brockelman, W.Y., H. Naing, C. Saw, A. Moe, Z. Linn, T.K. Moe, & Z. Win (2009). Census of Eastern Hoolock Gibbons (*Hoolock leuconedys*) in Mahamyaing Wildlife Sanctuary, Sagaing Division, Myanmar, pp. 435– 451. In: Lappan, S. & D. Whittaker. *The Gibbons*. Springer, New York, NY, XVIII+526pp.
- Brockelman, W., S. Molur & T. Geissmann (2019). Hoolock hoolock. The IUCN Red List of Threatened Species 2019: e.T39876A17968083. Downloaded on 23 August 2020. https://doi.org/10.2305/.UK.2019-3. RLTS.T39876A17968083.en
- Cheyne, S.M., C.J.H. Thompson, A.C. Phillips R.M.C. Hill & S.H. Limin (2007). Density and population estimate of gibbons (*Hylobates albibarbis*) in the Sabangau Catchment, Central Kalimantan, Indonesia. *Primates* 49: 50–56. https://doi.org/10.1007/s10329-007-0063-0
- Chiarello, A.G. & F.R. de Melo (2001). Primate population densities and sizes in Atlantic forest remnants of northern Espirito Santo, Brazil. International Journal of Primatology 22(3): 379–396. https://doi. org/10.1023/A:1010751527749
- Estrada, A. & R. Coates-Estrada (1996). Tropical rain forest fragmentation and wild populations of primates at Los Tuxtlas, Mexico. International Journal of Primatology 17(5): 759–783. https://doi.org/10.1007/ BF02735263
- Feeroz, M.M. & M.A. Islam (1992). Ecology and behaviour of Hoolock Gibbons of Bangladesh, MARC (Multidisciplinary Action Research Centre), Dhaka, Bangladesh, 76pp.
- Geissmann, T., M.E. Grindley, Ngwe Lwin, Saw Soe Aung, Thet Naing Aung, Saw Blaw Htoo & F. Momberg (2013). The Conservation Status of Hoolock Gibbons in Myanmar. Gibbon Conservation Alliance, Zürich, 157pp.
- Haidar, I.K.A., M.F. Ahsan, S. Abbas & M.T. Kabir (2017). Species diversity and habitat preference of butterflies (Insecta: Lepidoptera) in Inani Reserve Forest of Cox's Bazar, Bangladesh. *Journal of Insect Biodiversity* and Systematics 3(1): 47–67.
- Hossain, M.K., M.K. Alam & M.D. Miah (2008). Forest restoration and rehabilitation in Bangladesh. *Keep Asia Green* 3: 21–66.
- Irfanullah, H.M. (2018). Elephant conservation in Bangladesh-bringing conservation efforts and humanitarian responses together. *Gajah* 49: 33–35.
- Islam, M.A., M.M. Feeroz, S.B. Muzaffar, M.M. Kabir & S. Begum (2006). Conservation of the Hoolock Gibbon (*Hoolock hoolock*): population estimates, habitat suitability and management options. Report to United States, Fish and Wildlife Service, Washington D.C. Mimeograph, 48pp.
- IUCN Bangladesh (2015). Red List of Bangladesh Volume 2: Mammals. IUCN, International Union for Conservation of Nature, Bangladesh Country Office, Dhaka, Bangladesh, xvi+232pp.
- IUCN Bangladesh (2018). Survey report on Elephant Movement, Human-Elephant Conflict Situation, and Possible Intervention Sites in and around Kutupalong Camp, Cox's Bazar. IUCN Bangladesh Country Office, Dhaka, Bangladesh, 27pp.
- **IUCN Bangladesh (2019).** Assessment report on Impact of LPG Distribution among the Rohingya and Host communities of Cox's Bazar South Forest Division on Forest Resources. IUCN Bangladesh Country Office, Dhaka, Bangladesh, 38pp.
- Johns, A.D. & J.P. Skorupa (1987). Responses of rain-forest primates to habitat disturbance: a review. *International Journal of Primatology* 8(2): 157–191. https://doi.org/10.1007/BF02735162
- Kabir, M.T. (2012). Primates of Cox's Bazar District of Bangladesh with Special Reference to Ecology of the Dwindling Long-tailed Macaque. MPhil Thesis, Department of Zoology, University of Chittagong, Chittagong, xv+94pp.
- Kabir, M.T., B.K. Das, M.F. Ahsan & A. Khatoon (2014). Status, distribution and conservation of elongated tortoise (*Indotestudo elongata* Blyth, 1853) at Cox's Bazar South Forest Division of Cox's Bazar District of Bangladesh. Journal of Taxonomy and Biodiversity Research 6: 1–4.
- Kabir, M.T., M.F. Ahsan, B.K. Das & A. Khatoon (2015). Range extension of the Asiatic Softshell Turtle (*Amyda cartilaginea* Boddaert, 1770) in

Bangladesh. Hamadryad 37: 111-113.

- Kabir, M.T., M.F. Ahsan & A. Khatoon (2017). Occurrence and conservation of the Indian leopard (Mammalia: Carnivora: Felidae: *Panthera pardus*) in Cox's Bazar District of Bangladesh. *Journal of Threatened Taxa* 9(6): 10320–10324. https://doi.org/10.11609/jott.1898.9.6.10320-10324
- Kakati, K., R. Raghavan, R. Chellam, Q. Qureshi & D.J. Chivers (2009). Status of Western Hoolock Gibbon (*Hoolock hoolock*) populations in fragmented forests of eastern Assam. *Primate Conservation* 24(1): 127–137. https://doi.org/10.1896/052.024.0111
- Rahman, M.A. & A. Mannan (2011). Challenge of forest law enforcement in Bangladesh with special reference to proposed Inani National Park. Proceedings of the First Bangladesh Forestry Congress 84–87pp.
- Ray, P.C., A. Kumar, A. Devi, M.C. Krishna, M.L. Khan & W.Y. Brockelman (2015). Habitat characteristics and their effects on the density of groups of western hoolock gibbon (*Hoolockhoolock*) in Namdapha National Park, Arunachal Pradesh, India. *International Journal of Primatology* 36(3): 445–459. https://doi.org/10.1007/s10764-015-9834-4
- UNDP Bangladesh and UN WOMEN Bangladesh (2018). Report on Environmental Impact of Rohingya Influx. Dhaka, Bangladesh, 106pp.

https://www.unhcr.org/rohingya-emergency.html, accessed on 18 February 2021

https://data2.unhcr.org/en/situations/myanmar\_refugees, accessed on 18 February 2021

Author details: M. TARIK KABIR is PhD candidate of Universiti Sains Malaysia and a wildlife biologist in Bangladesh. His major interests are primate conservation, community-based wildlife conservation, and social behavior and ecology of gibbons. DR. M. FARID AHSAN, Professor of Zoology at University of Chittagong, Bangladesh, member of the IUCN Section on Small Apes, and a Fellow of the Zoological Society of Bangladesh. He teaches undergraduates and graduates courses in wildlife biology and conservation. His interest is in primate behaviour, ecology, and biodiversity conservation, and creating awareness about snakebites. DR. SUSAN M. CHEYNE is the Vice-Chair of the IUCN SSC PSG Section on Small Apes and a Teaching Fellow at Oxford Brookes University. Her interests are in small ape conservation in the wild, in captivity and in creating opportunities for these apes to return to the wild following capture to the illegal pet trade. DR. SHAHRUL ANUAR MOHD SAH is a Professor of Zoology at Universiti Sains Malaysia. He has a long experience in teaching wildlife conservation and management, wildlife ecology, and animal behaviour. His research interests are particularly in the field of vertebrate biology, ecology and behaviour, and mainly focused on the population studies of small mammals, birds and herpetofauna. DR. SUSAN LAPPAN is a behavioural ecologist with a primary interest in primate conservation. She is an Associate Professor in the College of Arts and Sciences at Appalachian State University, USA, and a scientific advisor for Malaysian Primatological Society. DR. THAD Q. BARTLETT is a member of the IUCN Section on Small Apes and Professor of Anthropology at The University of Texas at San Antonio where he teaches undergraduate and graduate courses in human nature, human origins, and primate behavior and ecology. His primary research focus is on gibbon socioecology. DR. NADINE RUPPERT is a zoologist focusing on primates, human-wildlife interactions, plant-animal interactions, and conservation issues related to Malaysia. She is a senior lecturer at Universiti Sains Malaysia, vice president of the Malaysian Primatological Society and member of the IUCN Section on Small Apes

Author contributions: Research methodology and first manuscript draft: Kabir, M.T. and Ruppert, N.; field work: Kabir, M.T.; advisory role during field work and manuscript corrections: Ahsan, M.F., Cheyne, S.M., Sah, S.A.M., Lappan, S. and Bartlett, T.Q.

Acknowledgements: We gratefully acknowledge the financial support from IUCN Section on Small Apes, Gibbon Conservation Alliance, Wildlife Conservation Network, International Primatological Society, Rufford Foundation Small Grant (Grant Number: 33003-01) through the Malaysian Primatological Society, and Global Wildlife Conservation: Primate Action Fund (Grant Number: 5585.006-0318) for the field work. We also acknowledge the Bangladesh Forest Department; Ishtiaq Uddin Ahmad, former Chief Conservator of Forests, Bangladesh Forest Department; Divisional Forest Officer, Cox's Bazar South Forest Division; local forest officials, and our local research assistants for their generous support and suggestions in support of this effort. We also acknowledge to School of Biological Sciences, Universiti Sains Malaysia, Malaysia for providing us necessary supports. We are also grateful to Sayam U. Chowdhury, an ornithologist, for identification of Slaty-backed Flycatcher. We gratefully acknowledge the participants of our focus group discussions. Journal of Threatened Taxa | www.threatenedtaxa.org | 26 June 2021 | 13(7): 18695–18702 ISSN 0974-7907 (Online) | ISSN 0974-7893 (Print) https://doi.org/10.11609/jott.7177.13.7.18695-18702 #7177 | Received 09 February 2021 | Final received 18 March 2021 | Finally accepted 16 June 2021

# Assessment of changes over a decade in the patterns of livestock depredation by the Himalayan Brown Bear in Ladakh, India

# Aishwarya Maheshwari 10, A. Arun Kumar 20 & Sambandam Sathyakumar 30

<sup>1</sup>Department of Wildlife Sciences, College of Forestry, Banda University of Agriculture and Technology, Banda, Uttar Pradesh 210001, India. <sup>2,3</sup> Wildlife Institute of India, Chandrabani, Dehradun, Uttarakhand 248001, India.

<sup>1</sup>aishwaryamaheshwari@gmail.com (corresponding author), <sup>2</sup>arunkumar.gis@gmail.com, <sup>3</sup>ssk@wii.gov.in

Abstract: Conflicts between large carnivores and shepherds constitute a major socio-ecological concern across the Himalaya and affects community attitudes and tolerance toward carnivores. We assessed the extent and intensity of Human-Brown Bear interactions in the same villages of Zanskar and Suru Valleys, Ladakh, in the Indian Trans-Himalaya during two time periods (2001–2003 and 2009–2012) through field and questionnaire surveys. During 2001–2003, 180 families of 32 villages in Zanskar, and 232 families of 49 villages in Suru were interviewed, and during 2009–2012, 145 families of 23 villages in Zanskar and 115 families of 33 villages in Suru were interviewed. Overall, 475 (119/year) and 454 (151/year) heads of livestock were reportedly killed by Brown Bears. The surveys of 2009–2012 revealed that livestock predation in 'doksas' (summer grazing camps) was higher (68 %) compared to the surveys carried out during 2001–2003 (42 %). The increased livestock depredation in doksas might be due to the extended stay and use of pastures by the local communities during spring and autumn. Damage to property in the form of breaking open of doors and windows by Brown Bear were reported during both the surveys. Economic losses and declining tolerance of people may trigger retaliatory killings of Brown Bear in Ladakh. We recommend compensation for livestock loss and improved husbandry practices in the conflict zones for bear-human coexistence.

Keywords: Conflict, Himalayan Brown Bear, Human-Brown Bear interactions, field and questionnaire surveys, Ladakh, livestock depredation, Suru, Trans-Himalaya, Zanskar.

#### Editor: L.A.K. Singh, Bhubaneswar, Odisha, India.

Date of publication: 26 June 2021 (online & print)

**OPEN ACCESS** 

0 0

Citation: Maheshwari, A., A.A. Kumar & S. Sathyakumar (2021). Assessment of changes over a decade in the patterns of livestock depredation by the Himalayan Brown Bear in Ladakh, India. *Journal of Threatened Taxa* 13(7): 18695–18702. https://doi.org/10.11609/jott.7177.13.7.18695-18702

**Copyright:** <sup>©</sup> Maheshwari et al. 2021. Creative Commons Attribution 4.0 International License. JoTT allows unrestricted use, reproduction, and distribution of this article in any medium by providing adequate credit to the author(s) and the source of publication.

**Funding:** Wildlife Institute of India and the International Association for Bear Research and Management for providing funding support to SSK for the study (2001–2003) and Rufford Foundation for providing funding support to AM for the study (2009–12).

Competing interests: The authors declare no competing interests.

Author details: AISHWARYA MAHESHWARI focuses on biodiversity research and conservation with particular interest in the sustainable development and communitybased biodiversity conservation in the Himalaya. SAMBANDAM SATHYAKUMAR is interested in the ecology and conservation of the wildlife of the Himalaya, where he has been following research interests in mountain ungulates, bears, other large carnivores and Galliformes. A. ARUN KUMAR is an engineer and focuses on remote sensing technology in the wildlife research.

Author contributions: Initially SSK conceived the idea in early 2000s and carried our the fieldwork during 2001 to 2003. Later, AM followed the similar habitats and carried out the fieldwork and analysed the data during 2009 to 2012. AM, AAK and SSK wrote, reviewed and approved the article.

Acknowledgements: We thank the Wildlife Institute of India and the International Association for Bear Research and Management for providing funding support to SSK for the study (2001–2003) and Rufford Foundation for providing funding support to AM for the study (2009–12); Jagdish, Ringchen Angdus, T. Sangay, Kazim for their assistance during the field surveys; the Department of Wildlife Protection, Jammu & Kashmir for providing permission for the study; acknowledge the cooperation of the people of Kargil, Suru and Zanskar during the field and questionnaire surveys; and thanks are due to Lalit and Mukesh for their valuable comments on the draft manuscript.



#### Maheshwari et al.

# INTRODUCTION

Worldwide, the Brown Bear Ursus arctos is the most widely distributed species among the eight species of bears (Servheen 1990; Schwartz et al. 2003; Nawaz 2007). They are distributed in most of the northern hemisphere, including the Palearctic and Nearctic regions of the world (Servheen 1990). They inhabit alpine and sub-alpine mountainous landscapes of Asia, Europe, and North America. Their numbers and distribution range have contracted by more than 50% in Asia during the past century (Servheen 1990). The Himalayan Brown Bear U. a. isabellinus (Image 1), a subspecies that represents an ancient lineage of the Brown Bear (Galbreath et al. 2007), has a restricted distribution in the Greater and Trans-Himalayan regions of Jammu & Kashmir, Ladakh, Himachal Pradesh, and Uttarakhand in India (Sathyakumar 2001, 2006). The Himalayan Brown Bear occurs in subalpine forests and alpine meadows in the Greater Himalaya of Jammu & Kashmir, Himachal Pradesh, and Uttarakhand, and in the cold-arid alpine scrub and meadows in the trans-Himalayan regions of Ladakh (Sathyakumar 2003, 2006). Sathyakumar (2001, 2006) reported, through questionnaire-based surveys, Brown Bears are present in 23 protected areas and 35 other localities throughout the northwestern and western Himalayan regions of India.

In the Himalayan landscapes, local communities generate their livelihoods largely through nomadic pastoralism, horticulture, subsistence farming, and eco-tourism activities (Jaypal 2000; Maheshwari et al. 2010; Maheshwari 2018; Maheshwari & Sathyakumar 2019, 2020); however, due to increase in livestock densities and consequent expansion of pastoralism into new areas that were historically natural and undisturbed habitats, domestic species (e.g., cattle such as cow, yak Bos grunniens, dzo-dzomo (yak-cow hybrids), sheep Ovis aries, goat Capra aegagrus and equids) are more vulnerable to predation by Himalayan Brown Bear, which may lead to retaliatory killing by local communities (Karimov et al. 2018; Maheshwari 2018; Dai et al. 2020). In India, Brown Bears are threatened due to poaching for bear parts and retaliatory killings to reduce livestock depredation (Sathyakumar 2001, 2006) and has significantly contributed to the local declines of the populations of Brown Bear and other large carnivores such as Snow Leopard Panthera uncia and Wolf Canis lupus in the Himalayan region (Jackson et al. 2001; Spearing 2002; Maheshwari et al. 2010; Can et al. 2014; Maheshwari 2016; Maheshwari 2018; Maheshwari & Sathyakumar 2019, 2020; Dai et al.




Image 1. Brown Bear Ursus arctos isabellinus .

2020). Sound scientific research is necessary for making management decisions related to Brown Bears and for sustainable management of their populations (Servheen 1990; Sharief et al. 2020); however, there has not yet been detailed field research on the Himalayan Brown Bears in Ladakh.

We conducted field and questionnaire surveys in Zanskar and Suru valleys of Ladakh, India, during two time periods, viz., 2001–2003 and 2009–2012 to understand the patterns of Human-Brown Bear interactions in order to plan effective conservation and management actions for Brown Bears and their co-existence with local communities.

# MATERIALS AND METHODS

# **STUDY AREA**

The Zanskar and Suru valleys of Kargil District in the Union Territory of Ladakh (Figure 1) falls within the Trans-Himalayan biotic province (1B) of India (Rodgers et al. 2000). Topographically, the region is mountainous with vast valleys characterised by open and dry steppe vegetation indicating arid conditions. Major vegetation formations include open or desert steppe dominated by grasses, sedges, and dwarf shrubs such as *Ephedra gerardiana*, *Capparis spinosa*, *Salsola collina*, *Stipa klimesii*, *Leymus nutans*, *Eurotia ceratoides*, *Artemisia* 

#### Livestock depredation by the Himalayan Brown Bear in Ladakh, India

# 

Figure 1. Map of the study area showing major villages interviewed to gather information on livestock depredation by Brown Bear in Kargil.

macrocephala, Hippophae rhamnoides, Myricaria elegans, and Caragana species (Kala 2011; Maheshwari 2016). Large mammals that co-exist with Brown Bears in the Kargil Himalaya include the Snow Leopard, Wolf, and Ibex Capra ibex. The elevation in the study area ranges 3,400–7,510 m with significant land surface under permafrost coverage (Maheshwari 2016). The climate in the study area is largely dry with extreme cold conditions throughout the region (Maheshwari 2016).

The Suru Valley forms a major portion (4,500 km<sup>2</sup>) of Kargil District (Figure 1) and it is characterised by steep and rocky mountains, wide valleys with human habitations and agriculture/horticulture lands. Rivers Suru and Drass drain the valley which join the Indus flowing in the north (Maheshwari 2016). The Zanskar Valley (3,000 km<sup>2</sup>) is the region located south of Pensi La (4,400 m) and it is characterised by large valleys with human habitations and agriculture/horticulture lands and surrounded by mountains. Zanskar River drains the valley and joins the Indus at Nimmo (Maheshwari 2016). The Zanskar Valley is bordered by the Great Himalayan high mountains to the south and west. Traditionally, the local communities are involved in subsistence agriculture

and agro-pastoral based lifestyle, they cultivate the land along the course of the drainage system, wherever artificial irrigation from mountain streams is possible. Kargil is one of the sparsely populated regions in India and settlement pattern is just along the river valleys and a few broad valleys (Maheshwari 2016). The human population in the study area is dominated by Buddhists (in Zanskar Valley) and Muslims (in Suru Valley) with human density of 8 persons/km<sup>2</sup> for Kargil District (Census of India 2011).

# METHODS

# Characterization of human-bear interaction: (a) semistructured interviews.

We carried out field and questionnaire surveys for 75 days during the summer months of 2001 (40 days), 2002 (20 days) and 2003 (15 days) in Zanskar and Suru valleys to assess the extent and intensity of Brown Bear-Human interactions. The surveyed localities include most of the villages along the main Kargil-Padum motor road and in the side valleys of Sanku, Umba, Rangdum, and Padum that are representative of the Zanskar and Suru valleys. We repeated these surveys in the same

Maheshwari et al.

villages (as it was conducted during 2001–2003) during the summer months of 2009–2012 (90 field days). Informal semi-structured interviews (Sathyakumar 2001; Maheshwari et al. 2014; Dai et al. 2020) were used to collect information on livestock holdings and livestock depredations from the villagers.

We interviewed a minimum of five families in a village and if livestock depredations due to Brown Bear were reported by even one of these five families, then we sampled at least 30% of the total families living in that village (Sathyakumar 2003). Villagers living in doksa (seasonal nomadic settlement used by agro-pastoral communities to shelter their livestock during summer in the Greater and Trans-Himalaya of India; Maheshwari 2013) were also interviewed. To reduce and avoid overestimation of livestock depredation, we employed participatory rural appraisal (PRA), a standardised approach for collecting data on large carnivore-human interaction using the semi-structured interview technique of PRA (Maheshwari et al. 2014). We conducted informal meetings in public places (e.g., community centres) and personal visits to the villages, to explain study objectives to local communities. Meetings were open to all. We recorded people's complaints about wildlife damage, especially damage by Brown Bears. Following these meetings, a semi-structured questionnaire format was developed in line with preliminary interviews. Interviews were then carried out in all the villages, doksa and seasonal settlements that were known to experience frequent conflict incidents. Our sampling involved faceto-face interviews with villagers and reflected first-hand experience and knowledge. Moreover, through personal interaction, we believe it was generally possible to judge the authenticity of the claims or cross check them, thus improving overall reliability (Maheshwari et al. 2014).

# Characterization of human-bear interactions: (b) field survey.

To understand the spatial distribution of livestock predation by Brown Bear, the GPS locations of the predation cases were recorded during the surveys and a kernel-density transformation were adopted to understand predation density across the study area. It provides a median to visualize point pattern to detect hotspots (O'Sullivan & Unwin 2003). Kerneldensity estimation provides a map of estimates of local intensity of any spatial process from a set of observed occurrences (Bailey & Gatrell 1995). A development gradient representing the conflict intensities through varying densities of conflict was created (Worton 1989) using kernel-density tool in ArcGIS 10.5 (ESRI 2016). The

method begins by centring a bivariate probability density function with unit volume (i.e., the 'kernel') over livestock predation locations. A regular grid is then superimposed on the data and a probability density estimate was calculated at each grid intersection by summing the overlapping volumes of the kernels. A bivariate kernel probability density estimator (i.e., a 'utilization distribution') was then calculated over the entire grid using the probability density estimates at each grid intersection (Kernohan et al. 2001). The resulting kernel probability density estimator would have relatively large values in areas with many observations and low values in areas with few. We calculated the distribution using the fixed kernel estimator with least squares cross validation (LSCV) as the smoothing parameter, with a sample size ≥30. This search radius (bandwidth) is computed specifically to the input dataset using a spatial variant of Silverman's rule of thumb that is robust to spatial outliers (Silverman 1986).

# RESULTS

# Interviews distribution

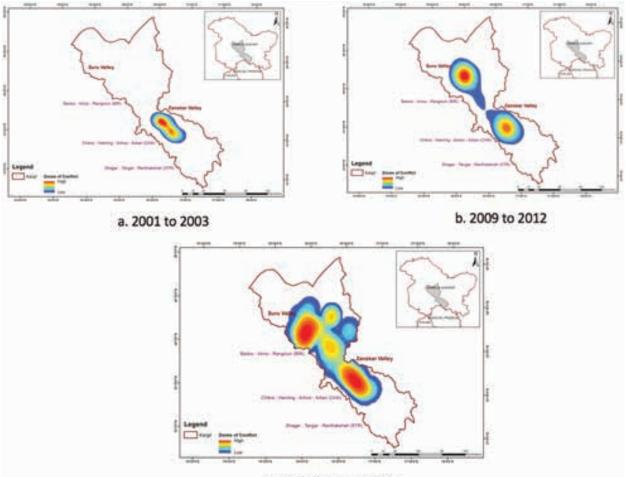
In total, 412 respondents from 81 villages were interviewed during the 2001–2003 survey. It comprised 180 respondents from 32 villages of Zanskar, and 232 respondents from 49 villages of Suru. Additionally, in Zanskar, 16 villagers living in eight doksas were also interviewed. Whereas, during second time survey (2009–2012), 145 respondents representing 23 villages of Zanskar and 115 respondents from 33 villages of Suru Valley were interviewed and a total of 20 villagers in doksas were also interviewed in Zanskar Valley.

# Livestock holding

The overall livestock population had increased by about 9% (from 2001 to 2010; Table 1) which was mostly due to increase in the numbers of cattle (18%), sheep and goats (10%), and the decline in the numbers of equids (7%). Further, shepherds reported a marginal shift in the increased use of high-altitude pastures (at doksa) during spring and autumn as compared to the 2001–2003 surveys.

# Livestock predation by Brown Bear

Data from 2001 to 2003: The average livestock predation by brown bear was of 3.15 (29.05±1.65) animals per household (i.e., on average 151 livestock/ annum were reportedly killed by brown bear for those sampled families). Majority of the incidences took place



# c. Pooled time periods

Figure 2. Map showing Brown Bear-Human interactions in Kargil through kernel distributions of the events of livestock depredation during 2001 to 2003 (a), 2009 to 2012 (b), and 2001 to 2012 (c).

Number of families and	20	01	2010		
their livestock details	Zanskar	Suru	Zanskar	Suru	
No. of families surveyed	180	232	145	115	
Cattle (cow, yak, dzo-dzomo)	1379	989	1651	1154	
Sheep and goats	1489	1249	1628	1389	
Equids (horses /mules/ donkeys)	834	747	849	619	

Table 1. Livestock holdings in the Brown Bear habitats surveyed in Zanskar and Suru valleys during 2001 and 2010.

in the villages (n= 257; 54 %) followed by doksa (n= 200; 42 %) and livestock night shelters (n= 19; 4 %) (Table 2). Brown Bears preyed mainly on young ones of cow, yak and dzo-dzomo (age= <1 year; n= 248; 52 %) and goat and sheep (n= 195; 41 %). Most of the depredations were reported during summer (n= 195; 63 %) and to some extent in spring (n= 87; 28 %). Locals reported

Table 2. Comparison of livestock predation by brown bear at various sites in Ladakh during two time periods, 2001 to 2003 and 2009 to 2012. Key: BIR- Bartoo-Ichoo-Rangdum, STR- Shagar-Tangar-Ranthakshah, CHA- Chibra-Hamling-Achoo-Abran.

Livestock predation across sites	2001 to 2003	2009 to 2012
Doksas	200	309
Villages	257	145
Night shelter	19	-
Livestock pred	lation conflict hotspot	5
BIR	-	173
STR	208	281
СНА	267	-

visual encounters of Brown Bears on livestock kills (n= 153; 37 %) or have confirmed it based on tracks and signs (n= 259; 63 %) found near kills and their predation behaviour.

000

Data from 2009 to 2012: The average livestock predation was of 4.56 (44.34 $\pm$ 2.65) animals per household (i.e., 119 livestock/annum were reportedly killed by brown bear for the sampled families). Majority of the incidences took place in doksas (n= 309; 68 %) followed by villages (n= 145; 32 %; Table 2). Brown Bears preyed mainly on sheep and goats (n= 245; 54 %) followed by young ones of cow, yak and dzo-dzomo (age= <1 year; n= 209; 46 %). Most of the depredations were reported during summer (n= 185; 66 %) and spring (n= 95; 34 %). Locals reported more frequent Brown Bear visual encounters on livestock kills in Zanskar Valley (n= 177; 68 %) than Suru Valley (n= 83; 32 %).

#### Spatial patterns in Brown Bear-Human conflicts:

Data from 2001 to 2003: In Zanskar, two conflict zones were identified (i.e., Shagar-Tangar-Ranthakshah areas (STR) and Chibra-Hamling-Achoo-Abran areas (CHA); Figure 1a). The Brown Bear was reported to have preyed upon 6.3 % (total livestock population 3,301 in sampled families) and 7.9 % (total livestock population 3,386 in sampled families) of the livestock population of CHA and STR, respectively (Table 2).

Data from 2009 to 2012: We recorded two-conflict zones viz., one in Suru (Bartoo-Ichoo-Rangdum; BIR) and another one in Zanskar (Shagar-Tangar-Ranthakshah; STR) (Figure 2b). The Brown Bears were reported to have preyed upon 5 % (total livestock population 3,450 in sampled villages) and 7.3 % (total livestock population 3,840 in sampled villages) of the livestock population of BIR and STR, respectively (Table 2).

# **Trend in Brown Bear-Human interactions**

A kernel distribution of the events determined three interaction zones, viz., BIR, in Suru and CHA and STR in Zanskar Valleys in both the time periods (Figure 2c). During the period 2009 to 2012, the total livestock loss due to Brown Bears (including both valleys) was of 6.5 % (n= 7,290), of which Zanskar and Suru reported 6.9 % (n= 3,840) and 6.1 % (n= 3,450) livestock loss, respectively. Similarly, in 2001 to 2003, the total livestock loss due to Brown Bears (including both valleys), was of 6.8 % (n= 6,687), of this, Zanskar and Suru reported 6 % (n= 3,310) and 7.5 % (n= 3,386) of their livestock loss respectively.

# DISCUSSION

Local communities were primarily concerned for the livestock depredation and damage to their properties by the Brown Bear in Zanskar and Suru valleys. Both led to economic losses in the local communities, and possibly therefore, retaliatory killing cannot be ruled out. Spearing (2002) reported that three Brown Bears were killed in Zanskar in retaliation during 1998-2001; however, we did not register any such case during the study duration. Retributory killing of Brown Bear have been reported from the neighbouring state of Himachal Pradesh, India in which the migratory shepherds (gaddis) often kill Brown Bears to reduce livestock predation (Sathyakumar 2001; Rathore & Chauhan 2007; Sharief et al. 2020). Rathore (2008) reported that livestock depredation by Brown Bear ranged from 2.2 % to 12.9 % livestock/annum in Kugti Wildlife Sanctuary, Himachal Pradesh, India. There had not been any cases of attacks on humans by Brown Bear in Himachal Pradesh (Rathore 2008); however, during the 2001-03 survey, first-hand accounts of Brown Bear attack on humans (in 2001) was recorded from a villager in Abran Village (Zanskar Valley; Sathyakumar 2003). In Sanjiangyuan of the Tibetan Plateau, the Tibetan Brown Bears Ursus arctos pruinosus were estimated to damage properties more significantly than livestock depredation (Dai et al. 2020). Whereas, in our findings there is a comparatively more loss (almost 132 heads of livestock annually) of livestock in Kargil. This disparity is explained by the poor guarding practices and unsupervised livestock grazing in the Indian Himalaya region (Rawat 2007; Maheshwari 2016). We observed that most people around Zanskar kept dogs to guard the livestock but efficiency of such measures was limited, which are widely used probably lead to habituation to brown bear (Sathyakumar 2001; Ambarlı & Bilgin 2008; Rathore 2008; Can et al. 2014; Maheshwari 2018).

#### Pattern of Brown Bear-Human interaction

We estimated a decline of 37 % (n= 152; from 2001-2003 to 2009-2012) in the number of respondents who reported cases of Brown Bear-Human interaction. Although there was an 18 % increase in the total number of livestock holdings by the respondents, the livestock loss to Brown Bear remained almost the same. The present study also made an attempt to understand the presence of Brown Bear with livestock predation caused by it in the conflict zones. During 2009-12, we recorded 88 evidences of Brown Bear with 6 % livestock loss in BIR and 31 evidences of Brown Bear with 9 % livestock loss in STR of the total livestock population in both the conflict zones. This high number of Brown Bear evidences and low levels of conflict may be due to improved livestock husbandry practices in BIR. Government owned livestock (sheep and goats) were not depredated by any wild carnivore as 5-6 staff members of the Sheep

#### Livestock depredation by the Himalayan Brown Bear in Ladakh, India

Husbandry Department guarded the animals efficiently. Moreover, damage frequency seems to have increased in the summer pastures due to unsupervised grazing of the livestock, which in turn was caused by many residents either moving to big cities for better jobs or opportunities in the eco-tourism sector in Zanskar range.

# CONCLUSION AND PERSPECTIVES

Livestock is one of the major sources of livelihood for the agro-pastoral communities in Kargil and Zanskar (Maheshwari 2016; Maheshwari & Sathyakumar 2020). Due to a lack of proper infrastructure and poor guarding practices, livestock is more exposed to Brown Bear depredation in Kargil and Zanskar. In addition, unsupervised grazing of cattle and horses in hill slopes or nullas (streams in narrow valleys) and sheep and goat grazing by children are two of the key contributing factors for Brown Bear depredation in Kargil and Zanksar Himalaya. We propose adoption of adult supervised livestock grazing at the village level and improved predator proof livestock corrals and night shelters for reducing Brown Bear depredations (Maheshwari & Sathyakumar 2020). Since the Brown Bear population is declining throughout most of its range in southern Asia, and their population is still small, the species have poor growth potential, and a relatively low genetic diversity (Nawaz 2007). It requires a continuous field and genetic monitoring. Maintaining and improving the connectivity with adjacent populations in Pakistan and India will be of utmost importance for its long-term survival. We also recommend payment of compassionate grants for livestock loss and improved husbandry practices in the interaction zones for bear-human coexistence.

# REFERENCES

- Ambarlı, H. & C.C. Bilgin (2008). Human–Brown Bear Conflicts in Artvin, Northeastern Turkey: Encounters, Damage, and Attitudes. Ursus 19: 146–153.
- Bailey, T.C., & A.C. Gatrell (1995). Interactive Spatial Data Analysis. Longman Scientific and Technical, Harlow, Essex, UK, 413pp.
- Can, O.E., N. D'Cruze, D.L. Garshelis, J. Beecham & D.W. Macdonald (2014). Resolving human-bear conflict: A global survey of countries, experts, and key factors. *Conservation Letters* 7: 501–513.
- **Census of India (2011).** Provisional population totals. Paper 2, volume 1 of 2011. Rural-urban distribution India series 1. Office of the Registrar General and Census Commissioner, New Delhi, India. Data product 00-004-2011-Cen-Book (E).
- Dai, Y., C.E. Hacker, Y. Zhang, Y. Li, J. Li, Y. Xue & D. Li (2020). Conflicts of human with the Tibetan brown bear (*Ursus arctos pruinosus*) in the Sanjiangyuan region, China. *Global Ecology and Conservation* 22: e01039. https://doi.org/10.1016/j.gecco.2020.e01039

- ESRI (2016). ArcGIS Desktop. Release 10.5. Redlands, CA. Environmental Systems Research Institute.
- Galbreath, G.J., C.P. Groves & L.P. Waits (2007). Genetic resolution of composition and phylogenetic placement of the Isabelline Bear. Ursus 18: 129–131.
- Jackson, R., D. Hillard & R. Wangchuk (2001). Encouraging local participation in efforts to reduce livestock depredation by Snow Leopard and wolf in Ladakh, India. *Carnivore Damage Prevention News* 4: 2–6.
- Jayapal, R. (2000). Livestock depredation by wild animals in Zanskar, Ladakh. Report submitted to Wildlife Institute of India, Dehradun.
- Kala, C.P. (2011). Floral Diversity and Distribution in the high-altitude cold desert of Ladakh, India. *Journal of Sustainable Forestry* 30: 360–369.
- Karimov, K., S.M. Kachel, & K. Hackländer (2018). Responses of snow leopards, wolves and wild ungulates to livestock grazing in the Zorkul Strictly Protected Area, Tajikistan. *PLOS ONE* 13: e0208329. https://doi.org/10.1371/journal.pone.0208329
- Kernohan, B.J., R.A. Gitzen, & J.J. Millspaugh (2001). Analysis of animal space use and movements. Radio tracking and animal populations. Academic Press, San Diego, USA, 125–166pp.
- Maheshwari, A, J. Takpa, S. Kujur, & T. Shawl (2010). An investigation of carnivore-human conflicts in Kargil and Drass areas of Jammu and Kashmir. Report submitted to Rufford Small Grant. 30 pp. Available: https://www.rufford.org/projects/aishwarya-maheshwari/aninvestigation-of-carnivore-human-conflicts-in-kargil-and-drassareas-of-jammu-and-kashmir/. Accessed 15 September 2019.
- Maheshwari, A. (2013). Doksa: Summer home of domestic livestock. Hornbill October–December, 20pp.
- Maheshwari, A., N. Midha & A. Cherukupalli (2014). Participatory rural appraisal and compensation intervention: challenges and protocols while managing large carnivore-human conflict. *Human Dimensions of Wildlife* 19: 62–71.
- Maheshwari, A. (2016). Conservation and management of Snow leopard and co- predators with special reference of large carnivorehuman conflicts in the select areas of western Himalayas. PhD Thesis. Saurashtra University, Rajkot, Gujarat, India, 170pp.
- Maheshwari, A. (2018). Foraging habits of the red fox Vulpes vulpes (Mammalia: Carnivora: Canidae) in the Himalaya, India. Journal of Threatened Taxa 10(10): 12418–12421. https://doi.org/10.11609/ jott.3968.10.10.12418-12421
- Maheshwari, A. & S. Sathyakumar (2019). Snow leopard stewardship in mitigating human-wildlife conflict in Hemis National Park, Ladakh, India. *Human Dimensions of Wildlife* 24: 395–399.
- Maheshwari, A. & S. Sathyakumar (2020). Patterns of livestock depredation and large carnivore conservation implications in the Indian Trans-Himalaya. *Journal of Arid Environments* 182: 104241.
- Nawaz, M.A. (2007). Status of the brown bear in Pakistan. Ursus 18: 89–100.
- O'Sullivan, D. & D.J. Unwin (2003). Geographic Information Analysis. John Wiley & Sons, New Jersey, USA. 395pp.
- Rawat, G.S. (2007). Pastoral practices, wild mammals and conservation status of alpine meadows in western Himalaya. *Journal of the Bombay Natural History Society* 104: 5–11.
- Rathore, B.C. & N.P.S. Chauhan (2007). Predatory behavior and interaction of Himalayan brown bear with nomadic shepherds in Pir-Panjal Himalayan range, India. Proceedings of the 18<sup>th</sup> International Conference on Bear Research and Management, Monterrey City, Mexico.
- Rathore, B.C. (2008). Ecology of brown bear (*Ursus arctos*) with special reference to assessment of human-brown bear conflicts in Kugti Wildlife Sanctuary, Himachal Pradesh and mitigation strategies. PhD Thesis. Saurashtra University, Rajkot, Gujarat, India, 239pp.
- Rodgers, W.A., H.S. Panwar & V.B. Mathur (2000). Wildlife Protected Area Network in India: A Review (Executive Summary). Wildlife Institute of India, Dehradun, India.
- Sathyakumar, S. (2001). Status and management of Asiatic black bear and Himalayan brown bear in India. *Ursus* 12: 21–30.
- Sathyakumar, S. (2003). Brown Bear-Human conflicts in Zanskar and

#### Livestock depredation by the Himalayan Brown Bear in Ladakh, India

Ö

*Suru Valleys, Ladakh*. Report submitted to Wildlife Institute of India, Dehradun, India, 22pp.

- Sathyakumar, S. (2006). Status and distribution of Himalayan Brown Bear (*Ursus arctos isabellinus*) in India: An assessment of changes over ten years. *The Indian Forester* 132: 89–96.
- Schwartz, C.C., M.A. Haroldson, K.A. Gunther & D. Moody (2003). Distribution of grizzly bears in the Greater Yellowstone Ecosystem, 1990–2000. *Ursus* 13: 203–212.
- Servheen, C. (1990). The status and management of the bears of the world. International Conference on Bear Research and Management. *Monograph Series* 2: 32.
- Sharief, A., , B.D. Joshi, V. Kumar, M. Kumar, R. Dutta, C.M. Sharma, A. Thapa, H.S. Rana, T. Mukherjee, A. Singh, M. Thakur, L.K. Sharma & K. Chandra (2020). Identifying Himalayan Brown Bear (Ursus arctos isabellinus) conservation areas in Lahaul Valley, Himachal Pradesh. Global Ecology and Conservation 21: e0090. https://doi. org/10.1016/j.gecco.2019.e00900
- Silverman, B.W. (1986). Density Estimation for Statistics and Data Analysis. Chapman & Hall, London, UK, 176pp.
- Worton, B.J. (1989). Kernel methods for estimating the utilization distribution in home range studies. *Ecology* 70: 164–168.



Journal of Threatened Taxa | www.threatenedtaxa.org | 26 June 2021 | 13(7): 18703–18712 ISSN 0974-7907 (Online) | ISSN 0974-7893 (Print) https://doi.org/10.11609/jott.6725.13.7.18703-18712 #6725 | Received 18 September 2020 | Final received 06 June 2021 | Finally accepted 09 June 2021

# Habitat selection of Himalayan Musk Deer Moschus leucogaster (Mammalia: Artiodactyla: Moschidae) with respect to biophysical attributes in Annapurna Conservation Area of Nepal

# Bijaya Neupane 🗐, Nar Bahadur Chhetri 🗐 & Bijaya Dhami 🗐

<sup>1,3</sup> Tribhuvan University, Institute of Forestry, Pokhara Campus, Kaski, 33700, Nepal. <sup>2</sup> Division Forest Office, Myagdi, 33200 Nepal. <sup>1</sup> bijneu@gmail.com (corresponding author), <sup>2</sup> narbahadurchhetri947@gmail.com, <sup>3</sup> bijaysinghdhami@gmail.com

Abstract: Himalayan or White-bellied Musk Deer Moschus leucogaster, an IUCN indexed endangered species, is distributed in isolated pockets in the Himalaya. The deer population is decreasing owing to several pressures that include habitat loss and fragmentation, and poaching. It is essential to identify preferred habitat characteristics to support appropriate management strategies for conserving this endangered species. This study was carried out in the Nysheang basin of Annapurna Conservation Area of Nepal to identify habitats preferred by the musk deer. Habitat field parameters were collected using transect surveys. To analyze vegetation use and availability, nested quadrate plots size 20 m<sup>2</sup> were established. Ivlev's electivity index (IV) (-1 to +1) was employed to determine habitat preference, and one-way ANOVA (F) and chi-square tests ( $\chi$ 2) were used to examine different habitat parameters. Similarly, the importance value index (IVI) of the vegetation was calculated. Our results showed that the Himalayan Musk Deer strongly preferred habitats at 3601-3800 m altitude (IV= 0.3, F= 4.58, P < 0.05), with 21–30° slope (IV= 0.2, F= 4.14, P < 0.05), 26–50 % crown cover (IV= 0.25, F= 4.45, P < 0.05), 26–50 % ground cover (IV= 0.15, F= 4.13, P < 0.05), and mixed forest (IV= 0.29,  $\chi$ 2= 28.82, df= 3, p < 0.001). Among the trees, Abies spectabilis (IVI= 74.87, IV= 0.035) and Rhododendron arboretum (IVI= 55.41, IV= 0.02) were the most preferred, while Rhododendron lepidotum, Cassiope fastigiata (IV= 0.35) and Berberis aristata (IV= 0.25) were the most preferred shrubs, and Primula denticulata (IV= 0.87) and Primula rotundifolia (IV= 0.31) were the most preferred herbs. These preferred habitat conditions should be maintained and conserved to sustain a viable population of deer in the study area. Further studies will be required to assess the effects of climate change on habitat suitability.

#### Keywords: Climate change, conservation, habitat suitability, Nysheang Valley, White-bellied Musk Deer.

Nepali संक्षिप्त: हिमालयन अथवा स्वाईट विल्ड कस्त्री मग Moschus leucogaster, IUCN मा सुचित लापोन्मुख प्रजाति, हिमालिय क्षेत्रका विभिन्न ठाउँहरुमा अवस्थित छन् । यी मृग प्रजातिको संख्यामा कमी हनको मुख्य कारण वासस्थानको क्षेती र विखण्डनका साथै चोरी शिकारी हन । यी लोपोन्मुख प्रजातिको संरक्षणका लागि उपयक्त व्यवस्थापनको रणनितीहरु तय गर्न उनीहरुको प्राथमिकतामा पर्ने वासंस्थानहरुको विशेषताहरु पहिचान आवश्यकता छ । यो अध्ययन नेपालको अन्नपूर्ण संरक्षण क्षेत्रको निस्याङ्ग भ्यालीमा कस्तुरी मुगले मन पराउने वासंस्थानको पहिचान गर्न गरि एको थियो । यस अध्ययनका लागि ट्रान्जेट सर्भेक्षण प्रयोग गरि उनीहरुको वासस्थान क्षेत्रका प्यारामिटरहरु संकलन गरिएको थियो । वनस्पति प्रजातिहरुको प्रयोग र उपलब्धताको विश्लेषण गर्न २० वर्ग मिटर आकारको नेप्टेड क्वाडरेट प्लटहरु स्थापना गरिएको थियो। उनीहरुको वासस्थानको प्राथमिकताको निर्धारण गर्नका लागि Ivelv's electivity index (IV) (-1 to +1) प्रयोग गरिएको थियो भने विभिन्न वासस्थान प्यारामिटरहरुको परिक्षण गर्नका लागि वान वोय ANOVA (F) र chi-square tests (γ2) टेस्टहरु प्रयोग गरिएको थियो। त्यसै गरि वनस्पतिहरुको लागि Importance Value Index (IVI) निर्धारण गरिएको थियो। हाम्रो अध्ययनले हिमालयन कस्तुरी मुगले ३६०१-३६०० उचाई (IV= 0.3, F= 4.58, P < 0.05), २१-३० डिग्री भिरालोपन (IV= 0.2, F= 4.14,  $P < 0.05), \ 8 + 4 \circ \ \text{yfatta and} \ \text{and} \ 1 V = 0.25, \ F = 4.45, \ P < 0.05), \ 8 + 4 \circ \ \text{yfatta and} \ \text{yfatta and} \ V = 0.15, \ F = 4.13, \ P < 0.05) \ \text{This} \ r = 0.29, \ \chi = 28.82, \ df = 1.23, \ M = 0.25, \ M = 0.2$ 3, p <0.001), रहेका वासस्थाहरुलाई निकै मन पराएको देखिन्छ। रुख प्रजातिहरूमा Abies spectabilis (IVI= 74.87, IV= 0.035) र Rhododendron arboretum (IVI= 55.41, IV= 0.02) धेरै मन पराईएका छन् भने भाडी प्रजातिहरुमा Rhododendron lepidotum, Cassiope fastigiata (IV=0.35) र Berberis aristata (IV=0.25) धेरै मन पराईएका छन् र भुई घाँस प्रजातिहरुमा Primula denticulata (IV= 0.87) र Primula rotundifolia (IV= 0.31) वढि मन पराईएका छन्। यस अध्ययन क्षेत्रका करूत्री मृगको स्वयंसमर्थता जनसंख्यालाई दिगो वनाउन उनीहरुको प्राथमिकतामा परेका वासस्थानहरुको अवस्थालाई कायम राख्न र संरक्षण गर्न आवश्यकता देखिन्छ । साथसाथै, उनीहरुको वासस्थान उपयुक्तामा जलवाय् परिवर्तनका प्रभावहरुको आंकलन गर्न थप अध्ययन अनसन्धान आवश्यक छ ।

#### Editor: L.A.K. Singh, Bhubaneswar, Odisha, India.

#### Date of publication: 26 June 2021 (online & print)

Citation: Neupane, B., N.B. Chhetri & B. Dhami (2021). Habitat selection of Himalayan Musk Deer Moschus leucogaster (Mammalia: Artiodactyla: Moschidae) with respect to biophysical attributes in Annapurna Conservation Area of Nepal. Journal of Threatened Taxa 13(7): 18703-18712. https://doi.org/10.11609/ jott.6725.13.7.18703-18712

Copyright: O Neupane et al. 2021. Creative Commons Attribution 4.0 International License. JoTT allows unrestricted use, reproduction, and distribution of this article in any medium by providing adequate credit to the author(s) and the source of publication.

Funding: The Rufford Foundation, UK Funding number is 20257-1.

Competing interests: The authors declare no competing interests.

For Author details and Author contributions see end of this article.

Acknowledgements: We are very grateful to The Rufford Foundation. UK for funding with the Small Research Grant to accomplish this research: Prof. Dr. Santosh Rayamajhi, Tribhuvan, University, Institute of Forestry, Office of Dean, Kathmandu, Nepal and Dr. Paras Bikram Singh, Chinese Academy of Sciences, Beijing, China for their guidance and support throughout the research; all the field assistants and local people for their contributions during our fieldwork; and the anonymous reviewers and editors for their precious time, suggestions, and comments on the manuscript.





0 (0)

# INTRODUCTION

6

Musk Deer under genus *Moschus* are of taxonomic, biological, and commercial interest; the latter primarily arising from the value of the musk produced by adult male deer (Khadka & James 2016). Refined and improved knowledge has enabled the recognition of seven *Moschus* species (Li et al. 2016), with three occurring in Nepal (Satyakumar et al. 2015): the Black Musk Deer *M. fuscus*, Alpine Musk Deer *M. chrysogaster* of the eastern Himalaya, and the Himalayan or White-bellied Musk Deer *M. leucogaster* of the central Himalaya. Based on the mtDNA analysis, Singh et al. (2019) validated that the southern parts of the Himalaya of Nepal, India, and Pakistan hold the ranges of two species, Himalayan Musk Deer and Kashmir Musk Deer *M. cupreus* of western Himalaya and Hindu Kush.

The National Parks and Wildlife Conservation Act, 2029 (1973), Nepal (GoN 1973) includes the Musk Deer *Moschus chrysogaster* (Image 1) in Schedule-1 as a "Protected Wildlife" species. Earlier, *M. chrysogaster* was believed to be the only Musk Deer species of Nepal. *M. fuscus* was believed to be extinct, or not recorded in Nepal (Bhuju et al. 2007, page 30, 106), and *M. leucogaster* was earlier treated as subspecies of *M. chrysogaster* (Satyakumar et al. 2015). In the present study, we have treated the Musk Deer of Annapurna Conservation Area as *Moschus leucogaster* (hereby Musk Deer) in central Nepal. The species is categorized as 'Endangered' in the IUCN Red List (Harris 2016).

The Musk Deer is a solidary and crepuscular mammal that is found at higher elevations from 2500 to 4500 m (Green 1986). The species inhabits in the mountain forest of China, northern India, Bhutan, and Nepal (Green 1986; Grubb 2005). It is confined in protected areas of high mountainous regions of Nepal, namely Api Nampa Conservation Area (ANCA), Khaptad National Park (KNP), Rara National Park (RNP), Shey Phoksundo National Park (SPNP), Sagarmatha National Park (SNP), Dhorpatan Hunting Reserve (DHR), Annapurna Conservation Area (ACA), Manaslu Conservation Area (MCA), Langtang National Park (LNP), Makalu Barun National Park (MBNP), and Kanchenjunga Conservation Area (KCA) (Jnawali et al. 2011; Aryal & Subedi 2011). Forests of oak, rhododendron, blue pine, juniper, and grasslands are the preferred habitat types of the Musk Deer (Green 1986; Kattel & Alldredge 1991).

Habitat preference is an intrinsic behavior that determines the selection and fitness of species to particular habitat (Jaenike & Holt 1991). It is an element of natural factors which may prompt to



Image 1. Musk Deer captured during fieldwork in Annapurna Conservation Area.

the improvement of asset choice behavior (Boyce & McDonald 1999; Manly et al. 2007). An asset choice may be forever or briefly exhausted by the action of the creature (Green 1986). Moreover, habitat preference is the disproportionality among utilization and accessibility (Manly et al. 2007). Creatures are liable to contending requests and inspirations for example, must secure nourishment, discover mates, raise offspring, protect restricted assets, and maintain a strategic distance from predators. So as to achieve these goals, their decision of natural surrounding selection is influenced and balanced over their area in space (Hebblewhite & Merrill 2009). The majority of the wildlife conservationists have concentrated on natural surrounding selection for managing the populaces and anticipating impacts of natural surrounding disturbances (Boroski et al. 1996). Other than this, however, it can be utilized as an apparatus to see how environment, behavior and wellness are connected (McLoughlin et al. 2008; Gaillard et al. 2010). The growing anthropogenic weight and their following impacts on natural life has been well seen all around (Millenium Ecosystem Assessment 2005).

The population of Musk Deer is declining due to several anthropogenic pressures, including illegal hunting and habitat loss or degradation (Jnawali et al. 2011) due to human encroachment, firewood collection, etc. (Thapa et al. 2018). Suitable living space for deer is principally limited to protected areas in fragmented habitats (Singh et al. 2018a). As per Shrestha (2012), Musk Deer is one of the least studied mammals and its population is found in highly isolated areas. Hence taking all these considerations, our study was focused to identify and explore the state of the habitats in respect

#### Neupane et al. 🦯 👘

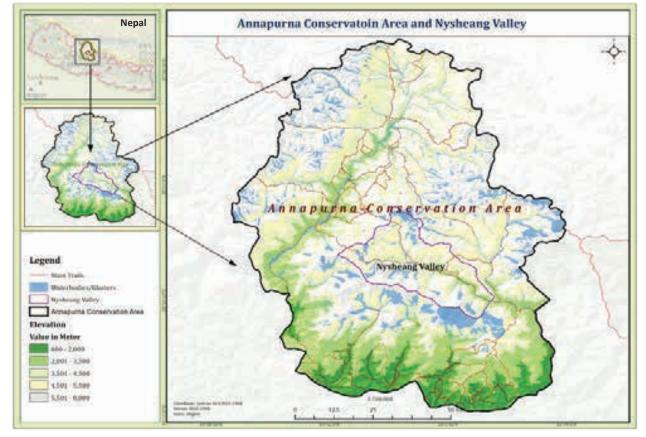


Figure 1. Location map of Annapurna Conservation Area and Nysheang Valley, Nepal.

of topographic and vegetation highlights that portray their habitat preferences.

# MATERIALS AND METHODS

#### Study Area

The Annapurna Conservation Area (ACA) is located in the hills and mountain of west-central Nepal (28.231-29.336°N and 83.486-84.445°E) and covers a total area of 7,629 km<sup>2</sup> under five districts (DNPWC 2016). It is the first and largest conservation area of the country. To the north, it is bounded by the dry mountainous deserts of Dolpa and Tibet, toward the west by the Dhaulagiri Himal and the Kaligandaki Valley, toward the east by the Marshyangdi basin, and toward the south by the valleys and lower regions incorporating Pokhara. It harbors number of faunal species including 488 birds, 23 amphibians, 20 fish, 105 mammals, 40 reptiles and 347 butterflies (DNPWC 2016). ACA supports living space for several threatened mammal species including Himalayan Brown Bear Ursus arctos, Red Panda Ailurus fulgens, Common Goral Nemorhardus goral, Lynx Felis

*lynx*, Himalayan Marmot *Marmota himalayana*, Red Fox Vulpes *vulpes*, and bird species including Danphe *Lophophorus impejanus*, Lammergier *Gypaetus barbatus*, Golden Eagle *Aquila chrysaetos*, Cheer Pheasant *Catreus wallichi*, Crimson-horned Pheasant *Tragopan satyra* (Inskipp & Inskipp 2001; DNPWC 2016). The Musk Deer mainly occurs in the valleys of Manang and Mustang districts of ACA. The Nysheang Valley of Manang (Figure 1), within the north-east portion of ACA is one of the major pocket areas for Musk Deer (Singh et al. 2018a). It occupies an area 689.6 km<sup>2</sup> and elevation ranging 2,900–7,939 m.

## **Data Collection**

The study was conducted during March of 2018. At that time, the snowfall had decreased and the melting of snow had accelerated, which aided our investigation. To identify habitat parameters, a random sampling technique was utilized. Throughout the study area 'habitat use plots' (U) and availability plots (A) were adopted. On each location where indirect signs of Musk Deer such as latrine, hair, pugmark, and bed site were observed; 'habitat use plot' was established within 50 m

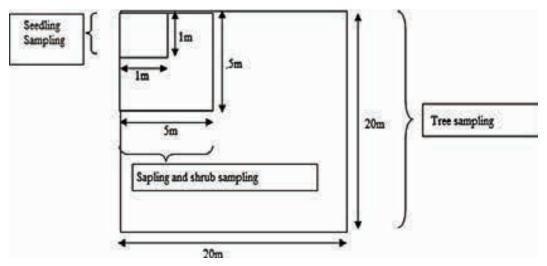


Figure 2. Layout of quadrats within the transect in the study area.

distance. Habitat parameters, in particular the gradient, altitude, crown cover, ground cover and land features were noted from each plot. 'Habitat availability plots' were chosen at 100 m distance from the use plots in a random direction (Panthi et al. 2012) and the similar habitat parameters were noted as recorded in the use plots. 'Availability plots' were renamed as 'use plots' if signs of the deer were present in availability plots. Vegetation analysis was performed within both the use and availability plots. Quadrats of size 20 × 20 m were placed on each transect at the intervals of 100 m (Singh et al. 2018a). Within the quadrats, nested structured small quadrats of size  $5 \times 5$  m and  $1 \times 1$  m were laid (Figure 2). Trees (dbh >10cm) were measured in each 20 × 20 m quadrat, shrubs and sapling (tree species >1 m height and <10 cm diameter) were measured in 5  $\times$ 5 m quadrats and seedlings (tree <1 m in height) were measured in 1 × 1 m quadrats and those measurements were recorded. Besides, information such as the tree diameter at breast height (DBH), height, crown cover, number of trees, ground cover, frequency of tree, shrub and herb as well as signs of animals were collected within the quadrats.

# **Data Analysis**

Using Ivlev's electivity index (IV), habitat preference of deer was analyzed. The IV value ranges from -1.0 to + 1.0. Habitat preference is indicated by the positive value, whereas negative value indicates avoidance and finally, 0 values indicate random use (Ivlev 1964). For this purpose, following relation was used.

I or IV = (U%-A%) / (U%+A %) (Ivlev 1964; Krebs 1989; Panthi et al. 2012), where U and A refer to use and

availability plots, respectively.

Regarding vegetation analysis, the field data was utilized to calculate the species richness, frequency and relative frequency, density, and relative density of tree using following formulae (Smith 1980).

# Density of species

$$A = \frac{Total \ number \ of \ individuals \ of \ species \ A}{Total \ number \ of \ areas \ surveyed \ * \ Area \ of \ plot}$$

Relative density of species

$$A = \frac{\text{Total number of individual of species A}}{\text{Total number of individuals of all species}}$$

Frequency of species

$$A = \frac{Number \ of \ plots \ in \ which \ species \ A \ occurs \ * \ 100}{Total \ number \ of \ sample \ plots}$$

**Relative Frequency of species** 

$$A = \frac{Frequency \ value \ of \ species \ A * \ 100}{Total \ frequency \ values \ of \ all \ species}$$

Relative dominance of species

$$A = \frac{Total \ basal \ area \ of \ species \ A * \ 100}{Total \ basal \ area \ of \ all \ species}$$

Importance value index (IVI) was calculated as IVI = Relative density + relative frequency + relative dominance.

Besides, one-way ANOVA and Chi-square test were used to identify the significances of different habitat variables; crown cover, ground cover, forest types with respect to Musk Deer presence at 5% level of significance.

# RESULTS

## **Habitat Preferences**

Altitude Preference: The Musk Deer mainly preferred altitudinal ranges of 3,601-3,800 m with (IV= 0.3) (Figure 3). Altitudinal preference increased from 3201 m to 3800 m in a gradual manner. The altitudinal range of 3,801-4,000 m (IV= 0.2) was least preferred. Similarly, the region beneath the elevation 3,200 m (IV= -0.25) and above 4,000 m (IV= -0.8) was avoided. The utilization of different altitude intervals in extent to their availabilities was statistically significant (F= 4.58, P <0.05).

Slope Preference: Primarily, the Musk Deer preferred the slope 21<sup>o</sup> to 30<sup>o</sup> (IV= 0.2) (Figure 4). Preference slope expanded in continuous way from 11<sup>o</sup> to 30<sup>o</sup> and somewhat diminished up to 40<sup>o</sup>. It avoided the slope <10<sup>o</sup> (IV= -0.25) and >40<sup>o</sup> (IV= -0.71). The use of different slopes in extent to their availability was statistically significant (F= 4.14, P <0.05).

Crown Cover Preference: Mainly, the Musk Deer favored the crown cover of 26 to 50 % (IV= 0.25) followed by crown cover of 51 to 75 % (IV= 0.05), while 76 to 100 % (IV= -0.65) crown cover was evaded (Figure 5). The utilization of different crown cover in extent to their availability was statistically significant (F= 4.45, P <0.05).

Ground Cover Preference: Initially ground cover was partitioned in 4 classes for the analysis. Ground cover having 26–50 % (IV= 0.15) and 0–25% (IV= 0.09) was mostly preferred by Musk Deer while it completely

Table 1. Affiliation of different biophysical variables with the living space of Musk Deer in the study area.

Variables	Estimate	SE	Z-value	P-value
(Intercept)	-5.36	2.36	-2.27	<0.05
Betula forest	1.44	1.67	0.85	0.39
Mixed forest	5.06	2.09	2.41	<0.05
Rhododendron forest	1.73	1.63	1.05	0.28
Distance to settlements	0.002	0.001	1.53	0.012
Rock cover	0.02	0.01	1.71	0.08
Litter cover	-0.14	0.06	-2.20	<0.05

SE—Standard error.

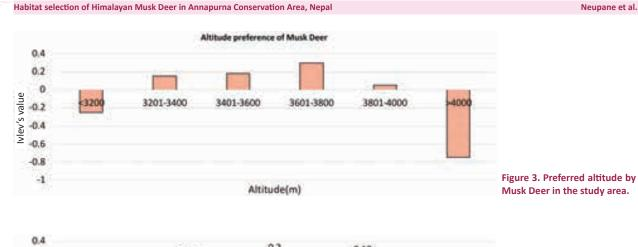
avoided 76–100 % cover (IV = -0.75) (Figure 6). This suggests that it preferred scarce and modest ground cover. The use of different ground cover in extent to their availability was statistically significant (F= 4.13, P <0.05).

Since most of pellet was documented in forest, it was figured out that the Musk Deer preferred forest (IV= 0.15) (Figure 7). The cliff (IV= 0) and rock (IV= 0) were utilized randomly and the stream-bed (IV= -0.43) was totally dodged. The use of different ground features in extent to their availability was statistically significant (F= 3.29, P <0.05).

Forest Types Preference: The proportion of forest types utilized by the Musk Deer was statistically significant ( $\chi$ 2= 28.82, df= 3, p <0.001). From Figure 8, it can be concluded that mixed forest (IV= 0.29) was

	Species	Relative Density	Relative Dominance	Relative Frequency	IVI	Ivlev's Value	Status
1.	Abies spectablis	21.46	32.25	21.16	74.87	0.035	Prefer
2.	Rhododendron arboretum	16.34	23.73	15.34	55.41	0.02	Prefer
3.	Betula utilis	13.66	5.3	11.82	30.78	0.01	Prefer
4.	Rhododendron campanulate	13.9	19.55	13.4	46.85	0.034	Prefer
5.	Spruce spp	7.56	2.5	7.58	17.64	0.16	Prefer
6.	Taxus bacata	5.61	4.04	6	15.65	0.15	Prefer
7.	Cupresus spp	5.85	2.1	5.82	13.77	- 0.36	Avoid
8.	Abies pindrow	4.15	1.56	4.76	10.47	0.14	Prefer
9.	Berberis spp	3.9	3.6	3.88	11.38	0.135	Prefer
10.	Honey suckle	1.71	0.98	2.65	5.34	0.12	Prefer
11.	Pinus wallichiana	2.2	0.62	3	5.82	-0.4	Avoid
12.	Sorbus lanata	0.73	1.22	1.59	3.54	-0.5	Avoid
13.	Rododendron anthopogan	1.46	1.19	1.41	4.06	0.12	Prefer
14.	Acer spp	0.98	0.88	0.88	2.74	0.15	Prefer
15	Sorbus sapling	0.49	0.48	0.71	1.68	0.12	Prefer
	Total	100	100	100	300		

Table 2. Musk Deer presence and the occurrence of different tree species in the study area.







Figure 4. Preferred slope by Musk Deer in the study area.

		own cover preference of Musk			
0.4		0.25			
value 0	0.01		0.05		
v -0.7	0-25	26-50	51-75	76-100	
Na 0.4 10.6					
-0.8		Crow	wn %	-0.65	Fig by

Figure 5. Preferred crown cover by Musk Deer in the study area.

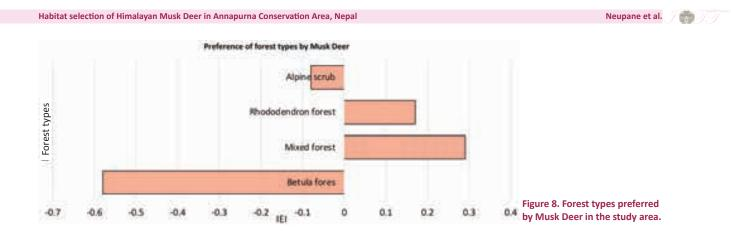






**D2** Figure 7. Ground cover types preferred by Musk Deer in the study area.

ð



mostly preferred, and the second preference was for *Rhododendron* forest (IV= 0.17), whereas, *Betula* forest (IV= -0.58) along with alpine scrub (IV= -0.08) were completely avoided by the Musk Deer.

Influencing Biophysical Variables: Habitat sorts, fuel wood and wood cutting, rock cover, litter cover and distance to settlements influenced on the choice of the living space of the Musk Deer where mixed forest, distance to settlements and litter cover were the foremost and critical influencing factors (Table 1).

Tree Species Preference: Altogether 15 species of trees were recorded from 72 plots. Out of 15 tree species, the Musk Deer showed preference for 12 species and avoidance for 3 species (Table 2). Tree species that appeared to have been avoided include *Pinus wallichiana* (IVI= 5.82, IV= -0.4), *Cupresus* spp. (IVI= 13.77, IV= -0.36) and *Sorbus slanata* (IVI= 3.54, IV= -0.5).

Shrub Species Preference: A sum of 10 shrub species was documented within the 72 plots. The Musk Deer preferred *Rhododendron lepidotum* (IV= 0.35), *Cassiope fastigiata* (IV= 0.35), *Berberis aristata* (IV= 0.25), and *Rhododendron anthopogon* (IV= 0.02). Whereas, *Juniperus squamata* (IV= -0.15), *Incarvillea arguta* and *Rhododendron cillatum* (IV= -0.14) and *Caragana gerardiana* (IV= -0.34) were avoided (Table 3).

Herb Species Preference: Out of total 18 herb species documented, the Musk Deer favored nine species and avoided the remaining nine species. *Primula denticulata* (IV= 0.87), and *Primula rotundifolia, Primula sikkimensis, Bistorta macrophylla, Anaphalis triplinervis, Viola biflora, Primula gembeliana, Potentilla cuneata* and *Artemisia dubia* were in the preferred herbaceous habitat. Whereas, *Rumex nepalensis* and *Saussurea deltoidea* (IV= -0.35) were the most avoided herb species, and *Anemone demissa, Thalictrum alpinum, Aster albescens, Pedicularis poluninii, Morina nepalensis*, and *Meconopsis horridula* were in the area avoided by the Musk Deer Table 3. Musk Deer presence and the occurrence of different shrub species in the study area.

	Species	Ivlev's value	Status
1	Rhododendron lepidotum	0.35	Prefer
2	Cassiope fastigiata	0.35	Prefer
3	Berberis aristata	0.25	Prefer
4	Rhododendron anthopogon	0.02	Prefer
6	Incarvillea argute	-0.14	Avoid
7	Rhododendron ciliatum	-0.14	Avoid
8	Juniperus squamata	-0.15	Avoid
9	Rosa sericea	-0.29	Avoid
10	Caragana gerardiana	-0.34	Avoid

(Table 4).

# DISCUSSION

Habitat usage relies upon factors like the creature's behavior, length of the day and the time of year in relation to accessibility of food, shelter, and cover (Green & Kattel 1997). Anthropogenic and natural factors may also influence accessibility to habitats and modify habitat preference (Pulliam & Daielson 1991). It is also possible that preferences vary among species of the same genus. In this context, without attempting to specify species level differences, we observed that our base-line findings (Table 1) on habitat preference by Musk Deer from ACA are comparable to certain extents with other studies in Nepal and neighborhood.

Khadka & James (2016) found that Musk Deer preferred small patch of pine and fir forest in the central Himalayas. While in ACA the preferences were the maximum in mixed forest to the minimum in Betula forest, and the preference for Rhododendron forest was low, close to that of Betula forest. The preference for de

Table 4. Musk Deer presence and the occurrence of different herb species in the study area.

	Species	Ivlev's Value	Status
1	Primula denticulate	0.87	Prefer
2	Primula rotundifolia	0.31	Prefer
3	Primula sikkimensis	0.2	Prefer
4	Bistorta macrophylla	0.16	Prefer
5	Anaphalis triplinervis	0.15	Prefer
6	Viola biflora	0.14	Prefer
7	Primula gembeliana	0.12	Prefer
8	Potentilla cuneate	0.04	Prefer
9	Artemisia dubia	0.02	Prefer
10	Anemone demissa	-0.11	Avoid
11	Thalictrum alpinum	-0.13	Avoid
12	Aster albescens	-0.15	Avoid
13	Pedicularis poluninii	-0.16	Avoid
14	Morina nepalensis	-0.16	Avoid
15	Meconopsis horridula	-0.2	Avoid
16	Oxytropis microphylla	-0.34	Avoid
17	Saussurea deltoidea	-0.35	Avoid
18	Rumex nepalensis	-0.35	Avoid

forests of mixed stands and Rhododendron in our study appears similar to the findings by Shrestha & Meng (2014) in Gaurishankar Conservation Area, Nepal.

Concerning preferences for altitude range, Timmins & Duckworth (2015) suggested that 2,500-4,800 m is the most preferred for *M. leucogaster*, while Thapa et al. (2019) mentioned that 3,700-3,800 m was the foremost favored altitudinal extent for Moschus in Khaptad National Park, Nepal. Ilyas (2015) observed that a majority of the latrines of M. chrysogaster in Uttarakhand Himalaya, India occurred from 4,200 m down to 2,500 m. A study carried out by Srivastava & Kumar (2018) revealed that Musk Deer preferred the habitat within the altitude range 3,600–3,900 m in Sikkim Himalaya. Likewise, the Musk Deer highly preferred that altitude range 3,600-3,900 m in Api-Nampa Conservation Area, Nepal (ANCA 2018). In our study, the species favored the altitudes of 3,600-3,800 m, which is similar to the altitudinal preference in Api-Nampa Conservation Area, Nepal and Himalaya of Sikkim. However, elevation alone does not directly affect the Musk Deer's distribution. Instead, elevation is correlated with other climatic predictors like precipitation, temperature and solar radiations (Elith & Leathwick 2009) that lead to the change in habitat features and its quality to support the occurrence of the species.

In Api-Nampa Conservation Area, the slopes of 21–30° are highly preferred followed by slopes >40° by Musk Deer and avoid the slope of 0–10° (ANCA 2018). The study carried by Singh et al. (2018b) recorded the majority of latrines of Musk Deer in the slope of 20–40° in ACA. Our study in ACA coincides with these two studies as the principally preferred slope lie at 20–30° and completely avoid the slopes of 0–10° and >41°. Plain slope in our study was avoided due to presence of cattle grazing. Shrestha (2012) also suggested that Musk Deer avoid areas with high human disturbances like fuel wood collection and cattle grazing. And the slope >41° might have been avoided because of difficult terrain that resist them escaping from their predator.

Study carried out by Singh et al. (2018b) reported that Musk Deer prefer greater crown cover with high shrub diversity. In contrast to this, Musk Deer preferred moderate crown cover, i.e., 26–50 % in Api-Nampa Conservation Area (ANCA 2018), which is similar to our study. This is because the dense cover suppresses the growth of the ground level vegetation due to low light penetration, which might create the food shortage for the Musk Deer. This insight is supported by the study of Awasti et al. (2003) who recognized Musk Deer as the mixed feeder, i.e., grazers and browsers.

The thickness of ground cover governs the habitat preference of Musk Deer. The study carried out by Ilyas (2015) stated that Musk Deer prefer sparse ground cover. This study is supported by the study carried out in Api-Nampa Conservation Area where Musk Deer principally prefer the ground cover of 26-50 % (ANCA 2018), which is similar to our study in ACA. The dense ground cover is avoided; the reason could be that it is less friendly since it resists the rapid movement of Musk Deer that hinders to escape from predator. Singh et al. (2018b) reported that 69 % of the Musk Deer latrines were observed under tree, 26.4 % under canopy, and 4.6 % under rock. Similar to this study, forest and cave were found to be preferred and stream bed was found to be avoided in our study, which may be because the forest and caves are used for thermal requirements and escape whereas the streams are difficult to move across.

According to Khadka & James (2016), the Himalayan Musk Deer seems to utilize the region featured by presence of *Pinus* species and *Abies* species forest with moderately thick canopy cover (26–50 %) on higher elevation zone (≥ 3600 m) of the northern aspect. These choices are apparently social and structural adjustments (Futuyma & Moreno 1988). Musk Deer are shy and elusive creatures (Kattel 1993) with longer rear appendages compared to forelimbs, an adaptation for

throughout the year. Data on habitat parameters and their levels of preference recorded from different protected areas provide valuable baseline data, and offer the scope for determining micro-habitat for different species of Moschus in Nepal. Correlations in future when camera traps or molecular studies enable to have clear knowledge on the profile of species in each protected area.

# CONCLUSION

The Musk Deer appear to have habitually utilized mixed and Rhododendron stands for defecation and foraging. Deer occurrence is sparse at lower elevations and higher elevations close to the tree line, and they are mostly distributed between 3,600 and 4,000 m. Thus altitudinal ranges of 3,800-4,000 m with mixed and Rhododendron woods adjacent to water sources are appropriate regions to execute conservation programs to protect Musk Deer and their environment. The likelihood of pellet presence diminished with the rise in ground elevation. A total of 15, 10 and 18 species of tree, shrub and herb were recorded, respectively, in the study area. The occurrence of Musk Deer was more around the forested area with crown cover of 26-50 %, and the tree species Abies spectablis, Betula utilis, Acer spp., Rododendron spp., Spruce spp., Taxus bacata, Honey suckle, Berberis spp. etc. The terrain with Pinus wallichiana, Cupresus spp. and Sorbus spp. appear to have been avoided. Likewise, the deer appear to have preferred areas where we have listed four species of shrub and nine species of herb, and further studies are required to assess the habitat suitability of the Musk Deer in response to climate change.

#### REFERENCES

- ANCA (2018). An Assessment of status, distribution and habitat preferenece of Himalayan Musk Deer (Moschus Chrysogaster) in Api Nampa Conservation Area (ANCA). (A Case Study of Byas Rural Municipality). Submitted by: Peoples' Help Group Dadhikot-9, Bhaktapur, 66pp. Downloaded on 9 June 2021. http://ancadarchula. gov.np/media/download\_attachment/final\_report\_Musk\_deer.pdf
- Aryal, A. & A. Subedi (2011). The conservation and potential habitat of the Himalayan Musk Deer Moschur Chrysogaster in the protected areas of Nepal. International Journal of Conservation Science 2: 127-141

- Awasti, A., S.K. Uniyal, G.S. Rawat & S. Sathyakumar (2003). Food plants and feeding habits of Himalayan ungulates. Current Science 85: 719-723
- Bhuju, U.R., P.R. Shakya, T.B. Basnet & S. Shrestha (2007). Nepal Biodiversity Resource Book: Protected Areas, Ramsar Sites, and World Heritage Sites. International Centre for Integrated Mountain Development Ministry of Environment, Science and Technology, Government of Nepal in cooperation with United Nations Environment Programme, Regional Office for Asia and the Pacific, 161pp.
- Boroski, B.B., R.H. Barrett, I.C. Timossi & J.G. Kie (1996). Modelling habitat suitability for black-tailed deer (Odocoileus hemionus columbianus) in heterogeneous landscapes. Forest Ecology and Management 88: 157-165. https://doi.org/10.1016/S0378-1127(96)03821-2
- Boyce, M.S. & L.L. McDonald (1999). Relating populations to habitats using resource selection functions. Trends in Ecology & Evolution 14: 268-272. https://doi.org/10.1016/S0169-5347(99)01593-1
- DNPWC (2016). The annual report. Department of National Park and Wildlife Conservation, Ministry of Forest and Environment, Government of Nepal, Kathmandu, Nepal.
- Elith, J. & J.R. Leathwick (2009). Species distribution models: ecological explanation and prediction across space and time. Annual Review of Ecology, Evolution, and Systematics 40: 677–697. https:// doi.org/10.1146/annurev.ecolsys.110308.120159
- Futuyma, D.J. & G. Moreno (1988). The evolution of ecological specialization. Annual Review of Ecology and Systematics 19: 207-233.
- Gaillard, J.M., M. Hebblewhite, A. Loison, M. Fuller, R. Powell, M. Basille & B. van Moorter (2010). Habitat-performance relationships: finding the right metric at a given spatial scale. Philosophical transactions of the Royal Society of London B: Biological Sciences 365: 2255-2265. https://doi.org/10.1098/rstb.2010.0085
- GoN (1973). National Parks and Wildlife Conservation Act. Nepal Law Commission, Kathmandu, Nepal.
- Green, M.J. (1986). The distribution, status and conservation of the Himalayan Musk Deer Moschus chrysogaster. Biological Conservation 35: 347-375. https://doi.org/10.1016/0006-3207(86)90094-7
- Green, M.J.B. & B. Kattel (1997). Musk Deer: little understood, even its scent. Paper presented at: The first international symposium on endangered species used in traditional East Asian Medicine: substitutes for tiger bone and musk; December 7-8; Hong Kong, 5pp.
- Grubb, P. (2005). Artiodactyla. Mammal species of the world: a taxonomic and geographic reference, 637–722pp.
- Harris, R. (2016). IUCN Red List of threatened species. Version 2020.1. www.iucnredlist.org Downloaded on 9 June 2020.
- Hebblewhite, M. & E.H Merrill (2009). Trade-offs between predation risk and forage differ between migrant strategies in a migratory ungulate. Ecology 90: 3445-3454. https://doi.org/10.1890/08-2090.1
- Ilvas. O. (2015). Status, habitat use and conservation of Alpine Musk Deer (Moschus chrysogaster) in Uttarakhand Himalayas, India. Journal of Applied Animal Research 43: 83–91. https://doi.org/10 .1080/09712119.2014.899495
- Ivlev, V.S. (1961). Experimental Ecology of the Feeding of Fishes. University Microfilms, 302pp.
- Jaenike, J. & R.D. Holt (1991). Genetic variation for habitat preference: evidence and explanations. The American Naturalist 137: 67–90.
- Jnawali, S.R., H.S. Baral, S. Lee, N. Subedi, K.P. Acharya, G.P. Upadhaya, M. Pandey, R. Shrestha, D. Joshi, B.R. Lamichhane, J. Friffiths & A.P. Khatiwada (2011). The Status of Nepal's Mammals: The National Red List Series. Department of National Parks and Wildlife Conservation, Kathmandu, Nepal, 266pp.
- Kattel, B. (1993). Ecology of the Himalayan Musk Deer in Sagarmatha National Park, Nepal. PhD thesis. Colorado State University, USA.
- Kattel, B. & A.W. Alldredge (1991). Capturing and handling of the Himalayan Musk Deer. Wildlife Society Bulletin, 19: 397-399.

070

#### Habitat selection of Himalayan Musk Deer in Annapurna Conservation Area, Nepal

de

Khadka, K.K. & D.A. James (2016). Habitat selection by endangered Himalayan Musk Deer (Moschus chrysogaster) and impacts of livestock grazing in Nepal Himalaya: Implications for conservation. Journal for Nature Conservation 31: 38–42. https://doi.org/10.1016/j.jnc.2016.03.002

Krebs, C.J. (1989). Ecological Methodology. Harper and Row, New York, USA.

- Li, X., W.V. Bleisch & X. Jiang (2016). Effects of ethnic settlements and land management status on species distribution patterns: a case study of endangered Musk Deer (*Moschus Spp.*) in Northwest Yunnan, China. *PLoS One* 11(5): e0155042. https://doi.org/10.1371/journal.pone.0155042
- Manly, B.F.L., L. McDonald, D.L. Thomas, T.L. McDonald & W.P. Erickson (2007). Resource selection by animals: statistical design and analysis for field studies. *Springer Science & Business Media*.
- McLoughlin, P.D., T. Coulson & T. Clutton-Brock (2008). Cross-generational effects of habitat and density on life history in red deer. *Ecology* 89: 3317–3326. https://doi.org/10.1890/07-1044.1
- Millennium Ecosystem Assessment (2005). Ecosystems and human well-being: biodiversity synthesis. World Resources Institute, Washington, DC.
- Panthi, S., A. Aryal, D. Raubenheimer, J. Lord & B. Adhikari (2012). Summer diet and distribution of the Red Panda (*Ailurus Fulgens Fulgens*) in Dhorpatan Hunting Reserve, Nepal. *Zoological Studies* 51(5): 701–709.
- Pulliam, H.R. & B.J. Danielson (1991). Sources, sinks, and habitat selection: a landscape perspective on population dynamics. *The American Naturalist* 137: 50–66.
- Satyakumar, S., G.S. Rawat & A.J.T. Johnsingh (2015). Order Artiodactyla, Family Moschidae Evolution, Taxonomy and Distribution. *Mammals of South Asia* 2(1): 159–175.
- Shrestha, B.B. (2012). Communal pellet deposition sites of Himalayan Musk Deer (Moschus chrysogaster) and associated vegetation composition. Master's Thesis, Norwegian University of Life Sciences, Norway.
- Shrestha, B.B. & X. Meng (2014). Spring habitat preference, association and threats of Himalayan Musk Deer (*Moschus leucogaster*) in Gaurishankar Conservation Area, Nepal. *International Journal of Conservation Science* 5: 535–546.
- Singh, P.B., B.B. Shrestha, A. Thapa, P. Saud & Z. Jiang (2018a). Selection of latrine sites by Himalayan Musk Deer (*Moschus leucogaster*) in Neshyang Valley, Annapurna Conservation Area, Nepal. *Journal of Applied Animal Research* 46: 920–926. https://doi.org/10.1080/09712119.2018.1430578
- Singh, P.B, P. Saud, D. Cram, K. Mainali, A. Thapa, N.B. Chhetri, L.P. Poudyal, H.S. Baral & Z. Jiang (2018b). Ecological correlates of Himalayan Musk Deer Moschus leucogaster. Ecology and Evolution 9: 4–18. https://doi.org/10.1002/ece3.4435
- Singh, P.B., J.R. Khatiwada, P. Saud & Z. Jiang (2019). mtDNA analysis confirms the endangered Kashmir Musk Deer extends its range to Nepal. *Scientific Reports* 9: 4895. https://doi.org/10.1038/s41598-019-41167-4
- Smith, R.L. (1980). Ecology and Field Biology. Harper Collins, New York, 311pp.
- Srivastava, T. & A. Kumar (2018). Seasonal habitat use in three species of wild ungulates in Sikkim Himalaya. *Mammalian Biology* 88(1): 100–106. https://doi.org/10.1016/j.mambio.2017.11.013
- Thapa, A., Y. Hu & F. Wei (2018). The endangered red panda (*Ailurus fulgens*): Ecology and conservation approaches across the entire range. *Biological Conservation* 220: 112–121. https://doi.org/10.1016/j. biocon.2018.02.014
- Thapa, M.T., S. Bhandari, K. Ghimire & D.R. Bhusal (2019). Threats to endangered Musk Deer (Moschus chrysogaster) in the Khaptad National Park, Nepal. Folia Oecologica 46: 170–173. https://doi.org/10.2478/foecol-2019-0020
- Timmins, J. & J.W. Duckworth (2015). Moschus leucogaster. The IUCN Red List of Threatened Species 2015; e.T13901A61977764. Downloaded on 09 June 2021. https://doi.org/10.2305/IUCN.UK.2015-2.RLTS. T13901A61977764.en

5/j. nus loi.

Assistant Professor and belongs to Department of Park Recreation and Wildlife Management since December 2016. He possesses more than 5 years of research and teaching experiences in ecology and wildlife conservation in Nepal as well as some field and lab experiences in Norway and Sweden. NAR BAHADUR CHHETRI is a forest Officer: graduated in the M.Sc. Forestry program and has more than four years of experiences in the wildlife conservation field. BIJAYA DHAMI is an undergraduate final year student and is actively involved in several conservation activities and is the president of his NGO, one of green organizations of Pokhara.

Author details: BIJAYA NEUPANE is an

Author contributions: Conceptualization and design – BN and NBC; methodology - BN, NBC and BD; data analysis and interpretations – BN, NBC and BD; conducting field work – NBC; Preparing manuscript and editorial inputs – All authors contributed equally; finalizing the manuscript and corresponding to the journal-BN.

#### Neupane et al.

Journal of Threatened Taxa | www.threatenedtaxa.org | 26 June 2021 | 13(7): 18713-18718

ISSN 0974-7907 (Online) | ISSN 0974-7893 (Print)

https://doi.org/10.11609/jott.5502.13.7.18713-18718

#5502 | Received 28 October 2019 | Final received 10 April 2021 | Finally accepted 27 April 2021

# Sero-diagnosis of tuberculosis in elephants in Maharashtra, India

## Utkarsh Rajhans 100, Gayatri Wankhede 200, Balaji Ambore 300, Sandeep Chaudhari 400, Navnath Nighot 500, Vitthal Dhaygude 6 k Chhaya Sonekar 7

<sup>1,2,3</sup> Department of Veterinary Clinical Medicine Ethics and Jurisprudence, <sup>6</sup> Department of Veterinary Pathology, Krantisinh Nana Patil College of Veterinary Science (KNPCVS), Shirwal, Satara District, Maharashtra 412801, India. <sup>4,7</sup> Department of Veterinary Public Health and Epidemiology, Nagpur Veterinary College, Maharashtra Animal and Fisheries Sciences UniveristY, Maharashtra 440006, India.

<sup>5</sup> Rajiv Gandhi Zoological Park and Wildlife Research Centre, Katraj, Pune, Maharashtra 411046, India.

<sup>1</sup>utkarshrajhans01@gmail.com (corresponding author), <sup>2</sup> gayatriwd87@gmail.com, <sup>3</sup>balajiavet@gmail.com, <sup>4</sup>vphsandeep@gmail.com, <sup>5</sup>drnknighot@rediffmail.com, <sup>6</sup>drvitthalp@gmail.com, <sup>7</sup>chhayasonekar178@gmail.com

Abstract: Tuberculosis is a highly contagious zoonotic disease caused by Mycobacterium spp. A study was conducted to detect the presence of Mycobacterium in captive elephants. A total of 15 captive elephants were screened from various regions in Maharashtra. The blood and serum samples collected were subjected to rapid test kit, BacT/ALERT 3D system, Ziehl-Neelsen (ZN) staining and PCR. All the samples were found seronegative using rapid test kit and whole blood PCR. Whereas, all samples were signalled culture positive in BacT/ ALERT 3D system which were further subjected to PCR, only one amplicon was produced of 176bp of RD4 gene (Mycobacterium bovis) and no acid-fast organism was detected upon ZN. Due to the atypical nature of this organism, diagnosis of this disease in elephants using various tests is complicated unlike the diagnostic tests that are validated in domestic animals. Therefore, many tests have sub-optimal sensitivity and specificity in elephants. As TB is a zoonotic disease, transmission can occur between human-livestock-elephants interface. Therefore, the zoos and state forest authority should inculcate a protocol of periodic TB screening for Mahouts and elephants in captivity along with protocol of elephant-visitor interaction, thus helping in conservation of this endangered species in India.

Keywords: Elephants, mycobacterium, serodiagnosis, Tuberculosis.

#### Editor: Bahar S. Baviskar, Wild-CER, Nagpur, India.

#### Date of publication: 26 June 2021 (online & print)

Citation: Rajhans, U., G. Wankhede, B. Ambore, S. Chaudhari, N. Nighot, V. Dhaygude & C. Sonekar (2021). Sero-diagnosis of tuberculosis in elephants in Maharashtra, India. Journal of Threatened Taxa 13(7): 18713–18718. https://doi.org/10.11609/jott.5502.13.7.18713-18718

Copyright: © Raihans et al. 2021. Creative Commons Attribution 4.0 International License. JoTT allows unrestricted use, reproduction, and distribution of this article in any medium by providing adequate credit to the author(s) and the source of publication.

Funding: (1) Department of Veterinary Public Health and Epidemiology, Nagpur Veterinary College, Maharashtra Animal and Fisheries Sciences University, India; (2) Department of Veterinary Medicine, Ethic and Jurisprudence, Department of Veterinary Pathology, Krantisinh Nana Patil College of Veterinary Science, Shirwal, Satara District, Maharashtra, Inida [Project Number: 10(14)/2014-EP & HS].

Competing interests: The authors declare no competing interests.

For Author details & Author contributions see end of this article.

Acknowledgements: This research work was possible due to the permission granted by central zoo authority (CZA), New Delhi and principal chief conservator of forests (PCCF), Maharashtra. Dr. G.D. Wankhede, assistant professor and Dr. B.N. Ambore, assistant professor and sectional head, Department of Veterinary Clinical of Medicine, Ethics and Jurisprudence, Krantisinh Nana Patil College of Veterinary Science, Shirwal or her valuable guidance moral support and constant encouragement during the entire course of studies. Dr. S.P. Chaudhari Professor and Head, Department of Veterinary Public Health and Epidemiology, Nagpur Veterinary College, Nagpur for his expertise to formulate the research methodology in particular and for providing chance to work at his departmental laboratory facility. I wish to record special thanks to Dr. N.K. Nighot, Deputy Director, Rajiv Gandhi Zoological Park and Wildlife Research Centre, Pune whose proficiency was invaluable in formulating the research topic and his timely guidance. This work would not have been possible without the support of my committee member Dr. V.S. Dhaygude.





0 (0)

## INTRODUCTION

Elephants are the largest terrestrial mammals on the earth. Elephants belong to the family Elephantidae in animal kingdom. Two genera *Elephas* and *Loxodonta* and three species are present today – the Asian Elephant *Elephas maximus*, the African Bush Elephant *Loxodonta africana*, and the African Forest Elephant *Loxodonta cyclotis*.

Currently, a population of 27,312 elephants has been estimated from 23 states in India (Project Elephant Division, Government of India, 2017). In past decades, the population of elephants has drastically been reduced and since 1986, the Asian Elephant has been listed as 'Endangered' species on the IUCN Red List, as the wild population has declined by at least 50% (Choudhury et al. 2008). The Asian Elephant is placed in Schedule I and Part I of Indian Wildlife Protection Act (1972); conferring it the highest level of protection.

Tuberculosis is a highly contagious zoonotic disease in animals as well as humans. It is caused by highly pathogenic bacteria of Mycobacterium tuberculosis complex (MTBC) which are M. tuberculosis, M. bovis, and M. canetti. The M. tuberculosis and M. bovis are most pathogenic. Tuberculosis (TB) in elephants was first observed more than 2,000 years ago by ancient Ayurvedic physicians in Ceylon (Iyer 1937; McGaughey Transmission between human and captive 1961). animals has occurred following close and frequent contact (Kathleen et al. 2002). More frequent reporting of this disease occurs in Asian Elephants than in African Elephants may be due to closer human contact related to their use for performances, rides and in temple rituals. Mycobacterium tuberculosis is the predominating disease-causing agent in elephants, although TB cases have been caused by M. bovis (Mikota 2008). The reservoirs for M. tuberculosis and M. bovis are infected human and cattle (Hirsch 2004).

Elephants with tuberculosis infection show clinical signs like weight loss, wasting and weakness, coughing or dyspnoea have been reported but appear to be uncommon. Exercise intolerance may be observed in working elephants (Mikota 2008). In some cases, ventral oedema has been reported, but other pathologic factors could be the initiating cause (Seneviratna et al. 1966). Majority of times elephants infected with TB do not have any clinical signs. In some cases, elephants manifest symptoms only in advance stage of disease or may not be diagnosed until necropsy (Paudel & Tsubota 2016).

The study presents the clinical, serological, and culture data from 15 elephants present in captivity thus

. \_\_ . . . .

helping to diagnose and decrease TB risk to these wild animals.

## MATERIALS AND METHODS

## Study animals and sample collection

Blood and serum samples were collected from the 15 elephants in captivity of Forest Camp areas of Gadchiroli (19.4290° N, 80.0563° E), Pune Zoo (18.452°N, 73.865°E), Mumbai Zoo (18.978°N, 72.835°E), Shegaon temple (20.789°N, 76.701°E) in Maharashtra. The elephants were included in the study irrespective of their health status, age, sex or habitat.

### Serological testing

The Wild TB alert kit is a lateral flow chromatographic immunoassay for the detection of antibodies of mycobacterium tuberculosis complex antigenserum, plasma and whole blood of elephants. This kit contents a unique cocktail of tuberculosis specific recombinant proteins (ESAT-6, CFP-10, MPB83, MPB70) and crude protein impregnated on nitrocellulose membrane housed in a disposable plastic cassette. After adding sample to the well followed by addition of diluent they travel through the membrane by capillary action. If antibodies are present, they bind to the antigen and a red colour band is observed in test area.

## BacT/ALERT 3D system

BacT/ALERT 3D system is an automated microbial detection system which offers microbiological culture of blood. This mycobacteria detection systems utilize a colorimetric sensor and reflected light to monitor the presence and production of carbon dioxide (CO<sub>2</sub>) dissolved in the culture medium. BacT/ALERT MB are disposable culture bottles with a removable closure contain 10 ml of media and an internal sensor that detects carbon dioxide as an indicator of microbial growth. The media formulation consists of: Middlebrook 7H9 Broth (0.47% w/v), Pancreatic Digest of Casein (0.1% w/v), Bovine Serum Albumin (1.0% w/v), Catalyse (48  $\mu$ / ml), in purified water. Bottle reflectance is monitored and recorded by the instrument every 10 minutes. The growth curve enters lag phase then the bottle is flagged positive. At the time of detection, approximate colony forming units (CFUs) are 106–107 per ml.

## Ziehl-Neelsen/Acid Fast staining

Bacterial culture smear was prepared from samples indicated positive in BacT/ALERT 3D system on clean

#### Sero-diagnosis of tuberculosis in elephants

and grease free slide, using standard protocol of Ziehl-Neelsen staining kit (Hi-Media Pvt. Ltd, India).

#### PCR detection of mycobacterium

DNA was extracted from blood samples and samples signaled positive in BacT/ALERT 3D system of 15 elephants using the extraction protocol described by Samrook et al. 1989 and Tissue Genomic DNA Extraction Mini Kit (FAVORGEN Biotech Corp, Taiwan). The extracted DNA was subjected to PCR by using the standard primer RD4 F 5'-AATGGTTTGGTCATGACGCCTTC-3': R 5'-CCCGTAGCGTTACTGAGAAATTGC-3' and RD1 5'-CCCTTTCTCGTGTTTATAGTTTGA-3' F R 5'-GCCATATCGTCCGGAGCTT-3' which was amplified 176 and 110 bp of Mycobacterium tuberculosis and Mycobacterium bovis. The PCR reaction was carried out at 94°C for 10 minutes followed by 35 cycles of denaturation at 94°C for 1 minute, annealing at 60°C for 30 seconds and extension at 72°C for 1 minute, with final extension at 72°C for 10 minutes. The PCR products were analysed by electrophoresis in 1.5% agarose gel at100 V for 45 minutes and documented. Amplicon of size 176bp and 110bp is specific for Mycobacterium genus.

## RESULTS

The Table 1 shows the results of various diagnostic tests used for diagnosis of mycobacterium in elephants. The serum samples collected from the 15 elephants

#### Table 1. Overall results of test applied (n= 15).

were seronegative by the rapid test kit as no coloured band was observed in the test area of the rapid test kit (Image 1). All the 15 samples were detected positive by the BacT/ALERT 3D system in 6 mean days. These samples were further subjected to ZN staining, no sample detected the presence of acid fast bacilli (Amer et al. 2016; Bapat et al. 2017) (Image 2). Isolates of DNA extracted from the blood samples of these 15 elephants were subjected to PCR which did not produce specific amplicon of 176bp and 110bp RD4 and RD1 gene. Similarly, the DNA isolates from the BacT/ALERT culture system did not produce amplicon of 176 and 110 bp but one isolate produced amplicon of 176bp of RD4 of targeted gene indicating presence of Mycobacterium bovis (BCG) (Bapat et al. 2017) as illustrated in Image 3 and 4.

## DISCUSSION

Tuberculosis is a highly contagious zoonotic disease with high incidence and prevalence in human, domestic and wild animals of developing countries. Tuberculosis infection in captive elephants is ongoing and complex problem with respect to their conservation. Due to atypical nature of the mycobacteria that causes diseases, the diagnosis is rather complicated, apart from the fact that many diagnostic tests are developed for domestic species however, those are not validated for wild animals. Therefore, many tests have sub-optimal specificity and sensitivity.

Elephant No.	BacT/ALERT	ZN Staining	Blood PCR	BacT/ALERT + ve PCR	Rapid test
(E1)	Positive	Negative	Negative	Negative	Negative
(E2)	Positive	Negative	Negative	Negative	Negative
(E3)	Positive	Negative	Negative	Negative	Negative
(E4)	Positive	Negative	Negative	Negative	Negative
(E5)	Positive	Negative	Negative	Negative	Negative
(E6)	Positive	Negative	Negative	Negative	Negative
(E7)	Positive	Negative	Negative	Negative	Negative
(E8)	Positive	Negative	Negative	Positive	Negative
(E9)	Positive	Negative	Negative	Negative	Negative
(E10)	Positive	Negative	Negative	Negative	Negative
(E11)	Positive	Negative	Negative	Negative	Negative
(E12)	Positive	Negative	Negative	Negative	Negative
(E13)	Positive	Negative	Negative	Negative	Negative
(E14)	Positive	Negative	Negative	Negative	Negative
(E15)	Positive	Negative	Negative	Negative	Negative


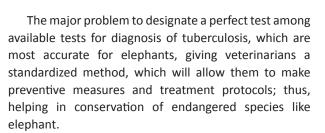


Image 1. Results of rapid TB test kit in elephants screened for tuberculosis.



Image 2. Non-acid fast bacilli under microscope (100x) in elephants screened for tuberculosis.



These samples were subjected to diagnostic tests like BacT/ALERT 3D system, ZN staining, PCR, Rapid TB test kit. All 15 samples were signalled positive by BacT/ ALERT 3D system. This test is not yet used and validated in animals, like in humans. This was the first time when the test was used in detection of TB in wild animals. Therefore, the specificity still remains a question. On the other hand, other tests like ZN staining, Rapid TB test kit and blood PCR did not detect any mycobacteria in the

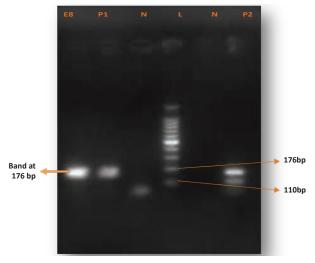


Image 3. PCR pattern of RD4 and RD1 gene at 176bp and 110bp of BacT/ALERT tuberculosis positive sample. Lane E8: positive sample showing band at 176bp of RD4 gene, Lane P1: positive control (*M. bovis*), Lane P2: Postive control (*M. tuberculosis* &

M. bovis), Lane N: negative control, Lane L: DNA ladder 100 bp.

samples.

Molecular detection (duplex PCR) of the samples that signalled positive in BacT/ALERT 3D system was carried out using RD4 and RD1 gene primer with amplicon size of 176bp and 110bp respectively as described by Bapat et al. (2017). Only one sample was positive detecting the presence of *M. bovis* (BCG) at 176bp of RD4 gene.

During the study it was not possible to calculate the specificity of various diagnostic tests used. Development and use of new and more species specific diagnostic methods are needed at the moment, as it will help in early and accurate diagnosis that might permit early application of preventive measures and will ensure

#### Sero-diagnosis of tuberculosis in elephants

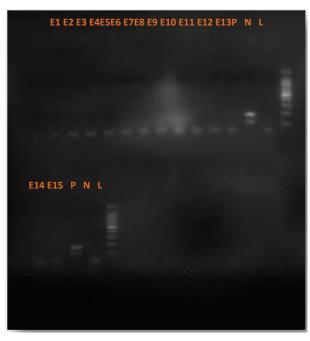


Image 4. PCR pattern of RD4 and RD1 gene at 176bp and 110bp of blood samples

Lane E1-15: negative elephant DNA isolates, Lane P: Positive control (*M. tuberculosis* & *M. bovis*), Lane N: negative control, Lane L: DNA ladder 100bp.

## Specimen/DNA Museum Information:

Specimen: Blood. Museum: Niche Area of Excellence, Centre for Zoonoses, Indian Council of Agriculture Research (Central India), Nagpur Veterinary College, Nagpur. Voucher Number: NAE9299.

safety of endangered species as well as human staff involved. Moreover, this mycobacterial disease requires long term surveillance plans in order to be effective, as this organism has prolonged incubation and latency.

Although, the reported case of TB in elephant in present study was caused by M. bovis (BCG) which is vaccine strain, its species predilection is still unidentified. Moreover, this animal should be screened multiple times over the period of time to confirm the disease. Cultural isolation of mycobacterium is currently the only gold standard test for TB diagnosis in elephants, but ancillary tests like PCR, BacT/Alert 3D system, rapid TB test kit etc. may be useful. The molecular method (PCR) used in diagnosis of mycobacterium in present study is not a confirmatory test due to its possibility of cross contamination (false positive) and inability to determine the pathogenicity of the organism. As this is a zoonotic disease, transmission of TB can occur between humans, livestock and elephants. Elephants are at risk of contracting TB from infected human (Mahouts). Therefore, Mahouts (handlers) and elephants should undergo periodic TB screening to minimize the risk of animals' health. Zoos and forest elephant camp areas should be encouraged to incorporate protocol for elephant-visitor interactions and periodic screening of animals for tuberculosis.

This study highlights the potential usefulness and efficacy of ante-mortem diagnostic methods. Use of multiple tests helps to achieve high possibility (sensitivity) of tuberculosis detection in elephants rather than using single test; however, it is important to evaluate and validate the test regime and will require addition of more animals in to the study; expectantly allowing in better understanding of tuberculosis in elephants, thus contributing to undertake control measures by state forest department and zoo authorities for conservation of this endangered species.

## REFERENCES

- Bapat, P.R., A.S. Satav, S.D. Shekhawat, S.D. Manke, A.A. Husain, A.R. Nayak, A.P. Kawle, L.R. Singh, H.F. Daginawala & R.S. Kashyap (2017a). Molecular diagnosis of zoonotic *Mycobacterium bovis* infection in Melghat, India. *Journal of Zoonotic Diseases* 2(2): 2–16.
- Bapat, P.R., R.S. Dubey, S.D. Shekhawat, A.A. Husain, A.R. Nayak, A.P. Kawle, H.F. Daginawala, L.R. Singh & R.S. Kashyap (2017b). Prevalence of zoonotic tuberculosis and associated risk factors in Central Indian populations. *Journal of Epidemiology and Global Health* 7: 277–283.
- Choudhury, L., D.K. Desai, A. Duckworth, J.W. Easa, P.S. Johnsingh, A.J.T. Fernando, P. Hedges, S. Gunawardena, M. Kurt, F. Karanth, U. Lister, A. Menon, V. Riddle, H. Rubel & A.E. Wikaranayake (2008). *Elephas maximus*. The ICUN Red List of Threatened Species [online] https://doi.org/10.2305/IUCN.UK.2008.RLTS.T7140A12828813.en [viewed 6 March 2019].
- Hirsch, D.C., N.. MacLachian & R.L. Walker (eds.) (2004). Veterinary Microbiology. 2<sup>nd</sup> edition. Blackwell Publishing Ltd., USA, 223pp.
- Iyer, A.K. (1937). Veterinary science in India, Ancient and modern with special reference to tuberculosis. *Agriculture Livestock India* 7: 718–724.
- Kathleen, A.A., E. Pleydell, M.C. Williams, E.P. Lane, J.F.C. Nyange & A.L. Michel (2002). Mycobacterium tuberculosis: an emerging disease of free-ranging wildlife. *Emerging Infectious Diseases* 8(6): 598–601.
- Mikota, S.K. (ed.) (2008). Zoo and Wild Animal Medicine 6<sup>th</sup> Edition. Elsevier Saunders Inc., USA, 355pp.
- Mc Gaughey C.A. (1961). Diseases of elephants Part 3. Ceylon Veterinary Journal 9: 94–98.
- Paudel, S. & T. Tsubota (2016). Tuberculosis in elephants: a zoonotic disease at the human-elephant interface. *Japanese Journal of Zoo* and Wildlife Medicine 21(3): 65–69.
- Project Elephant Division Government of India (2017). [online] http:// www.moef.nic.in/division/project-elephant/
- Seneviratna, P., S.G. Wttimuny & D. Senevirtna (1966).Fatal tuberculosis pneumonia in an elephant. Veterinary Medicine, Small Animal Clinician 60: 129–132.
- Samrook J., E.F. Fritsch & T. Maniatis (1989). Molecular cloning: alaboratory manual. Cold Spring Harbor Laboratory Press, New York. *Brazilian Journal of Biology* 62(3): 387–408.

#### Sero-diagnosis of tuberculosis in elephants

**6**0.07

Author details: UTKARSH RAJHANS is currently working as Veterinarian and is Managing director at Fauna Healthcare Veterinary Clinic, Pune, Maharashtra. He has also worked as Veterinarian and CT scan consultant at Cessna Lifeline Veterinary Hospital, Bangalore, Karnataka for 2 years. GAYATRI WANKHEDE is currently working as Assistant Professor. Author is young veterinarian & academician having experience of 8yrs of teaching, research & extension activities. She has published research more than 10 articles in reputed national journals. BALAJI AMBORE is currently working as Assistant Professor & Head. Author has total 24 years of experience in teaching, research, extension and Clinician in the field of Veterinary Science. He has published more than 30 research articles in national and international journals of repute. Dr. SANDEEP CHAUDHARI is currently working as Professor & Head, having experience of 21 years in teaching, research and extension activities has published more than 80 research articles in reputed international and national journals. Dr. NAVNATH KESHAV NIGHOT, MVSc (Vet. Medicine), Formarly Deupty Director, Rajiv Gandhi Zoological Park and Wildlife Research Center, Pune. Having more 16yrs experience of wild animal medicine and therapeutics. VITTHAL DYAGUDE is currently working as Assistant Professor and Head. Author has 13 years of experience as an academician and He has published more than 30 research papers and articles in journal of national and international tentational fournals. Dr. CHHYAA P. SONEKAR, PhD scholar in the Department of Veterinary Public Health, Nagpur Veterinary College, Nagpur. Currently working on tuberculosis in livestock animals, in and around the Nagpur region along with the zoonotic aspect in humans.

Author contributions: Dr. Utkarsh Rajhans, designed and conducted study on Sero-diagnosis of tuberculosis in elephants in Maharashtra, India. Dr. Gayatri Wankhede and Dr. Balaji Ambore helped in coordinated and guided in the research and manuscript writeup. Dr. Sandeep Chaudhari, Dr. Vithal Dhaygude and Dr. Chhaya Sonekar designed, performed and analyzed the diagnostic procedures and data. The manuscript was written by Dr. Utkarsh Rajhans and commented by all authors.



Journal of Threatened Taxa | www.threatenedtaxa.org | 26 June 2021 | 13(7): 18719-18737

ISSN 0974-7907 (Online) | ISSN 0974-7893 (Print)

https://doi.org/10.11609/jott.6992.13.7.18719-18737

#6992 | Received 14 December 2020 | Final received 10 April 2021 | Finally accepted 16 June 2021

# Avian species richness in traditional rice ecosystems: a case study from upper Myanmar

# Steven G. Platt <sup>1</sup><sup>(1)</sup>, Myo Min Win <sup>2</sup><sup>(1)</sup>, Naing Lin <sup>3</sup><sup>(1)</sup>, Swann Htet Naing Aung <sup>4</sup><sup>(1)</sup>, Ashish John <sup>5</sup><sup>(1)</sup>, Koras R. Rainwater <sup>6</sup><sup>(1)</sup>

 <sup>1-4</sup> Wildlife Conservation Society–Myanmar Program, No. 12, Nanrattaw St., Kamayut Township, Yangon, Myanmar.
 <sup>5</sup> Wildlife Conservation Society–Cambodia Program, #21 Street 21, Sangkat Tonle Bassac, Kam Chamkamon, P.O. Box 1620, Phnom Penh, Cambodia.
 <sup>6</sup> Tom Yawkey Wildlife Center & Belle W. Baruch Institute of Coastal Ecology and Forest Science, Clemson University,

P.O. Box 596, Georgetown, South Carolina 29442, USA. <sup>1</sup>sgplatt@gmail.com, <sup>2</sup>mmwin@wcs.org, <sup>3</sup>nilzmw@gmail.com, <sup>4</sup>saung@wcs.org, <sup>5</sup>ajohn@wcs.org,

<sup>6</sup>trrainwater@gmail.com (corresponding author)

Abstract: Rice Oryza sativa ecosystems provide foraging and nesting habitat for a variety of birds. Myanmar is a major rice-producing nation and yet bird use of rice ecosystems remains largely unstudied. We present the results of a case study of avian species richness in a traditional rice ecosystem at Limpha Village in upper Myanmar. The rice field at Limpha occupies 17.5 ha where a single crop is produced each year without chemical inputs (fertilizer and pesticides). Village lands are contiguous with the buffer zone of Htamanthi Wildlife Sanctuary. We conducted bird surveys of the rice field during dry and wet seasons (2013-20) and documented the occurrence of 85 species (exclusive of Buttonquail these included 58 resident species, 20 migratory species, six species with both resident and migratory populations in upper Myanmar), including 10 species of conservation concern. Species richness was greatest during the dry season when an influx of Palearctic migrants was present. We ranked 52 species as Common, 23 as Uncommon, and 10 as Rare. Most birds used the rice field as foraging rather than breeding habitat. Insectivore was the most common feeding guild (43 species), followed by Omnivore (22 species), Carnivore (12 species), Granivore (6 species), Frugivore (1 species), and Nectarivore (1 species) guilds. We observed eight species associated with domestic Water Buffalo Bubalus bubalis and 15 species foraging at active fires or in burned areas in the rice field. Piles of rice straw are important foraging sites for several species. Low intensity agricultural practices, habitat heterogeneity, and proximity to the nearby swamp, forest, & Chindwin River are probably responsible for the relatively high avian species richness at Limpha. Future agricultural intensification could negatively impact avian species richness in the Limpha rice field. Our findings suggest that traditional rice agriculture is compatible with conservation objectives in the buffer zone of Htamanthi Wildlife Sanctuary. Our study, however, requires replication before generalizations can be made concerning the value of traditional rice ecosystems to avian conservation in Myanmar.

**Keywords:** Bird conservation, bird diversity, buffer zone, Chindwin River, Htamanthi Wildlife Sanctuary, *Oryza sativa*, rice field, Sagaing Region, traditional agriculture, water buffalo.

#### Editor: Anonymity requested.

Citation: Platt, S.G., M.M. Win, N. Lin, S.H.N. Aung, A. John & T.R. Rainwater (2021). Avian species richness in traditional rice ecosystems: a case study from upper Myanmar. *Journal of Threatened Taxa* 13(7): 18719–18737. https://doi.org/10.11609/jott.6992.13.7.18719-18737

**Copyright:** © Platt et al. 2021. Creative Commons Attribution 4.0 International License. JoTT allows unrestricted use, reproduction, and distribution of this article in any medium by providing adequate credit to the author(s) and the source of publication.

Funding: Andrew Sabin and the Andrew Sabin Family Foundation; Critical Ecosystem Partnership Fund; Save Our Species (IUCN).

Competing interests: The authors declare no competing interests.

For Author details, Author contributions & Myanmar abstract see end of this article.

Acknowledgements: We thank the Ministry of Environmental Conservation and Forestry for granting us permission to conduct research in Myanmar. Fieldwork was made possible by generous grants from Andrew Sabin and the Andrew Sabin Family Foundation, the Critical Ecosystem Partnership Fund, and Save Our Species (IUCN). TRR was supported by the Yawkey Foundation and Clemson University. The able field assistance of Tun Win Zaw and Zaw Naing Oo was critical to the success of our project. We also thank Saw Htun for facilitating our work in many ways, Cassandra Paul, Richard Kaminski, and Alex Diment for providing literature, Robert Tizard, Thet Zaw Naing, and Simon Mahood for sharing their extensive knowledge of Southeast Asian birds, and Lewis Medlock and two anonymous reviewers for insightful comments on an early draft of this manuscript. This paper represents technical contribution number 6925 of the Clemson University Experimental Station.





Date of publication: 26 June 2021 (online & print)

OPEN ACCESS

## INTRODUCTION

(B)

Land devoted to the production of food, fiber, plant oils, and other resources used by human society occupies a substantial and increasing proportion of terrestrial biomes around the world (Bennett et al. 2006). As the extent of anthropogenically-modified landscapes expands to meet the needs of a growing human population, the fate of global biodiversity will increasingly depend on the quality and characteristics of farming landscapes (Pimental et al. 1992; Pino et al. 2000; Perfecto et al. 2009; Friskhoff et al. 2014). Farmlands vary widely in their ability to support biodiversity with some species being lost from agricultural landscapes, while other species persist and can even proliferate (Friskhoff et al. 2014). Despite the species loss that accompanies the conversion of wildlands to farmland (Rutt et al. 2019), a growing body of literature suggests that agricultural landscapes can make substantial contributions to global biodiversity conservation (Pimental et al. 1992; Jackson & Jackson 2002; Perfecto et al. 2009; Van der Weijden 2010).

Rice Oryza sativa is one of the most important food crops in the world (Fores & Comín 1992; Bambaradeniya & Amarasinghe 2003). Rice is the primary source of nutrition for over half of the global human population and constitutes one-fifth of the world's grain supply (Elphick 2010). Rice is grown in at least 114 countries, rice ecosystems occupy >156 million ha of land (Elphick 2010), and more land is devoted to rice than any other agricultural crop (Fores & Comín 1992). Because most rice is grown under flooded conditions (Lawler 2001), rice ecosystems are in effect, agronomically-managed freshwater marshes supporting a single species of cultivated grass (Bambaradeniya & Amarasinghe 2003). As managed wetlands, rice ecosystems constitute important habitat for a diverse array of wetland plants, invertebrates, and vertebrates (Lawler 2001; Czech & Parsons 2002; Bambaradeniya & Amarasinghe 2003; Halwart 2006; Elphick 2010). Among vertebrates, rice ecosystems are notable for providing foraging and nesting habitat for a wide variety of birds (Remsen et al. 1991; Dhindsa & Saini 1994; Hohman et al. 1994; Czech & Parsons 2002; Elphick 2010), including locally rare and globally imperiled species (Van der Weijden 2010). Furthermore, in some areas, (particularly in Asia) waterbirds have come to rely on rice ecosystems owing to the widespread loss of natural wetlands (Fasola & Ruiz 1996; Czech & Parsons 2002; Elphick 2010). Indeed, rice fields are often the best remaining wetland habitat for birds in many regions of the world (Fasola & Ruiz 1996; Elphick 2010; Fujioka et al. 2010).

Despite the acknowledged importance of rice ecosystems to avian conservation (Round 2002; Amano 2009; Van der Weijden 2010), bird use of this habitat outside of North America and Europe remains understudied (Czech & Parsons 2002; Elphick 2010). This is especially true in Asia where 90 % of the global rice crop is produced (Lawler 2001; Czech & Parsons 2002), and yet information on bird use of rice ecosystems remains surprisingly sparse (Duckworth 2007; Amano 2009; Fujioka et al. 2010; Sundar & Subramanya 2010). This situation is lamentable given the potentially high conservation value of rice ecosystems (Hohman et al. 1994; Amano 2009), coupled with the need to craft biologically-based management strategies that can maintain avian diversity without compromising agricultural production objectives (Van der Weijden 2010; Kumar & Sahu 2020). Furthermore, an enhanced understanding of avian ecology in rice ecosystems is critical for predicting the impacts of agricultural intensification likely to accompany the rapid economic development now occurring in much of southeastern Asia (e.g., Rao et al. 2013; Clements et al. 2014; Bhagwat et al. 2017).

Myanmar is one of the largest rice-producing nations in the world (GRiSP 2013), and rice production generates direct or indirect livelihoods for >75 % of the population (Naing et al. 2008). Rice is grown on 8 million ha of farmland with annual production amounting to >30 million tons (GRiSP 2013). Major rice-growing areas of Myanmar include the Ayeyarwady Delta, with significant production also occurring in the lowlands of Mandalay, Sagaing, and Magway Regions (Hla Myo Thwe et al. 2019). Rice was traditionally a monsoon crop until the 1970-80s when high-yielding varieties were introduced by the Myanmar government that allow doublecropping, i.e., cultivation of a crop during both the wet and dry seasons, with the dry season crop dependent on adequate irrigation (Naing et al. 2008; GRiSP 2013). Rice is typically grown on small farms (averaging 2.3 ha) by resource-poor farmers or landless agricultural laborers (Naing et al. 2008)

Despite the large amount of land devoted to rice production and the importance of this crop to the agricultural sector, other than passing mention of rice fields in scattered sources (Smythies 1953; Thet Zaw Naing et al. 2017) virtually nothing is known about bird use of rice ecosystems in Myanmar. We here present a case of study of avian species richness in a traditional rice ecosystem of upper Myanmar. In this study, we follow Bambaradeniya & Amarasinghe (2003) and define

a traditional rice ecosystem as a sustainable agricultural system dedicated primarily to the production of rice (and occasionally other crops such as fish) that employs minimal mechanization and few if any chemical inputs. Traditional rice ecosystems are generally assumed to support higher levels of biodiversity than modern intensive systems of cultivation, although little empirical data exist (Wood et al. 2010). Our objective was to determine what species of birds are seasonally present in a traditional rice ecosystem in upper Myanmar and their respective habitat use. To our knowledge, this is the only study (but see also Suarez-Rubio et al. 2016) that highlights the importance of rice ecosystems to birds in Myanmar.

#### Study Area and Overview of Rice Cultivation

Our study was conducted at Limpha Village (25.805N & 95.528E; elevation= 132m) in Sagaing Region (formerly Division) of northwestern Myanmar. This region experiences a tropical monsoonal climate with a wet season extending from early June through mid-October (mean annual rainfall varies from 1,250 to 2,500 mm depending on elevation), followed by a dry season from late October through May (Terra 1944). High diurnal temperatures (to 43 °C maximum) are typical of the dry season with low nocturnal temperatures (to 4 °C minimum) occurring in the winter months (January and February) (Terra 1944). Limpha is located within the Western Ornithological Region of Myanmar as defined by King et al. (1975).

Limpha is situated on the east bank of the Chindwin River approximately 40 km downstream from the regional administrative center of Khamti (Image 1). Limpha is the site of the Wildlife Conservation Society/ Turtle Survival Alliance River Turtle Conservation Project, hence our long-term (since 2008) institutional presence in the village (Platt & Platt 2019). The village consists of 34 occupied houses with an estimated population of 129 adults (≥18 years-old), most of whom are ethnic Shan. Subsistence agriculture supplemented by fishing and collection of non-timber forest products are the principal livelihoods, with many adult males employed as laborers in distant amber, jade, and gold mines. The origin of the rice ecosystem at Limpha is obscured by time; the rice field has been in existence for as long as the oldest residents (>80 years-old) of the community can remember. With the exception of the rice field (see below), the lands surrounding Limpha support dense tropical evergreen and semi-evergreen forest (Platt et al. 2013). Village lands are contiguous with the buffer zone that surrounds Htamanthi Wildlife Sanctuary (2,151 km<sup>2</sup>).

The rice field is located adjacent to the village and occupies 17.5 ha of a terraced natural levee along the Chindwin River (Image 2a,b). The highest elevation in the rice field is along the natural levee (elevation ca. 134 m). The rice field slopes downwards, away from the river, and into a seasonally flooded swamp (elevation ca. 128 m) comprising about 5 ha that is filled by backwater flooding when river levels rise early in the wet season (July and August) and usually has dried completely by late March. Maximum water depth (ca. 2.0 m) in the swamp occurs in August and September. Soils under rice cultivation range from light silt-sand at the natural levee crest to heavy clay near the swamp. Much of the rice field is subdivided by low berms (20-30 cm high) into smaller square and rectangular-shaped paddies (mean ±1SD= 110.2 ± 46.2 m<sup>2</sup>; range= 9.9 to 286 m<sup>2</sup>) allotted to individual families for cultivation (Image 2b). Unlike more extensive rice ecosystems in central and southern Myanmar, the rice field at Limpha contains no irrigation ditches. A hedgerow (0.9 km) along the natural levee crest separates the rice field from the bed of the Chindwin River (Image 2c). The hedgerow is characterized by large clumps of bamboo, small to medium-stature trees, and thickets of the invasive perennial weed Chromolaena odorata (L.) King & H.E. Robbins, and serves as a source of construction materials (e.g., bamboo and timber) for the village.

Rice cultivation in Limpha is a subsistence activity to produce grain for domestic consumption, and little if any of the crop is sold. Rice is cultivated only during the wet season with a single crop being produced each year. Planting coincides with the onset of the wet season and generally begins in the last week of June or first two weeks of July, depending on rainfall. Tillage is accomplished with either wooden plows drawn by Water Buffalo Bubalus bubalis (Linnaeus, 1758) and Zebu Cattle Bos taurus indicus Linnaeus, 1758 or hand tractors; the latter came into use only in 2014 and four are now available in the village. Hand tractors are leased out by the hour with users responsible for the purchase of fuel. Rice seedlings are germinated in specially prepared beds in the village and then hand-planted into the field after the paddy substrate has been prepared by plowing (Image 3a). Planting is a communal activity with villagers reciprocally assisting one another as paddies are made ready to receive seedlings (Image 3b,c). Water for irrigation is supplied solely by rainfall and usually remains on the crop through the wet season. As defined by Khush (1984), the rice field at Limpha is a "rain-fed rice ecosystem"; i.e., lowland rice ecosystem dependent on rainfall, with water depth uncontrolled but usually



Image 1. Map of our study area showing Limpha Village, rice field, and Chindwin River. Inset shows the location of our study area (yellow star) within Myanmar. Ayeyarwady River= Red. Chindwin River= Blue.

shallow (1-50 cm).

Catastrophic crop failure is rare at Limpha but has occurred in the past when heavy rains in the headwaters caused prolonged overbank flooding of the Chindwin River. Herbicide and pesticide use is minimal to nonexistent because villagers lack capital to purchase agrochemicals. Dung deposited by free-ranging domestic ungulates (Water Buffalo and Cattle) that graze the fallow rice field provides some fertilization. The rice crop is manually harvested during late October and early November. Hand threshing takes place at several locations scattered around the rice field. Like planting, harvesting is a reciprocal communal activity (Image 4). Although record keeping is minimal, villagers stated that annual rice yields can vary greatly, but average 900-1,000 kg/ha. Piles of rice straw are left at the threshing site and often (but not always) burned during the dry season. Rice straw is occasionally used as fodder for Water Buffalo. Rice stubble remains in the paddies to be

plowed under during the next growing season.

Rice is cultivated in about 50 % of the paddies every year, with the remainder being left fallow for varying periods. Fallow paddies support grasses and sedges, various herbaceous weeds, scattered perennial shrubs, and thickets of C. odorata. Berms of active and fallow paddies support stands of high (2-3 m) grass. A herd of 20-25 Water Buffalo and two domestic cattle are kept by villagers; domestic ungulates serve as draft animals, provide fertilizer, and represent a capital investment that can be quickly converted to cash if the need arises. During the fallow season (October or early November through June) domestic ungulates graze in rice paddies, the adjacent swamp, and surrounding forest (Image 5a). At this time, ungulates are unrestrained and roam freely during the day, but are domiciled in the village at night to prevent the animals from straying into the forest and becoming feral. To protect the rice crop during the growing season, ungulates are tethered in

areas of favorable grazing and returned to the village in the evening. Owners are financially responsible for any inadvertent damage wrought to the rice crop by their livestock.

Grazing and trampling by free-ranging domestic ungulates creates "lawns" (sensu Owen-Smith 1987) of closely cropped grass in fallow paddies and around the periphery of the rice field (Image 5b). Water Buffalo also create wallows in fallow paddies that are in effect, small ephemeral waterholes. Wallows generally contain water throughout the wet season but are dry by early December and remain so until the rains begin in June (Image 5c). The rice field is burned during the dry season to kill encroaching vegetation (particularly C. odorata) and stimulate the growth of new grass for grazing ungulates (Image 5d). Burning usually begins in March and continues through the dry season and seems to be a haphazard activity with fires being opportunistically ignited when weather conditions are favorable. The resulting conflagrations are low intensity ground fires that often burn for >24 hours and ultimately create a patchwork of burned and unburned vegetation. The system of rice cultivation and domestic ungulate husbandry that we describe here appears typical of other villages along the Chindwin River, including those within the buffer zone of Htamanthi Wildlife Sanctuary.

## METHODS

We made preliminary observations of birds in the rice ecosystem at Limpha during our initial, brief, and sporadic visits to the village during February-March of 2013–15. Our preliminary observations were followed by more intensive surveys conducted during February-March 2016-20, October-November 2017, and July-September 2020 when the bulk of fieldwork was completed. On most days we searched for birds during the morning (0730-1100 h) and afternoon (1600-1800 h), although sampling during parts of the wet season was less frequent owing to heavy rainfall and occasional flooding. When searching for birds, we used footpaths that originate in the village and radiate throughout the rice field as sampling transects. These footpaths run atop paddy berms and alongside the hedgerow and forest edge (Image 2c). The complete study area was accessible during the dry season, although flooding occasionally precluded access to some areas during the wet season. We also recorded birds opportunistically encountered in the rice field during the course of other fieldwork (e.g., Platt et al. 2018; Platt & Duckworth 2019). We

identified birds with the aid of binoculars (Zeiss<sup>®</sup> and Nikon<sup>®</sup> 8 × 42) and occasionally by vocalizations. Our observations were augmented by two motion-sensitive game cameras (Moultrie<sup>®</sup> Series A programmed to take three photographs at 1-minute intervals), each mounted on a wooden post (approximately 0.5 m above-ground) and positioned near piles of discarded straw at two threshing areas in the rice field. Both game cameras were continuously operational from 10 February through 31 March 2019 (98 camera-trap days).

We classified the different habitats where birds were observed in the rice field as (1) rice paddy (paddies under rice cultivation or where rice was cultivated within past 12 months), (2) grass (fallow rice paddies and field margins now supporting primarily grasses), and (3) hedgerow. We included birds that were observed aerially foraging above the study area (e.g., swifts, swallows, and martins), but not high-flying raptors; however, raptors perched in the hedgerow or in trees around the field periphery, and low-flying birds obviously searching for prey were considered to be using the rice field. We used a modification of methods outlined by Kumar & Sahu (2020) to rank each species according to relative abundance as Common (60-100 % of field visits), Uncommon (20-59 % of field visits), and Rare (<20 % of field visits). We followed Sundar & Subramanya (2010) and classified birds according to feeding guilds as Carnivore (consume mainly non-insect invertebrates and vertebrates), Frugivore (consume primarily fruits), Granivore (consume seeds), Herbivore (consume mainly plants and plant parts), Insectivore (consume mostly insects), Omnivore (consume animals and plant material), and Nectarivore (consume mainly nectar). We used information provided in Smythies (1953), Robson (2008), Ali & Ripley (1989), Sundar & Subramanya (2010), and Birds of the World (www.birdsoftheworld. org), supplemented by our personal observations to assign each species to a particular foraging guild. We determined whether a species was resident or migratory in the study area based on Smythies (1953), Robson (2008), Birds of the World (www.birdsoftheworld.org), and our personal observations. Geographic distribution records are based on comparisons with Smythies (1953), Robson (2008), and Thet Zaw Naing (2017). Rankings of conservation threat level are according to the IUCN Red List (2019) and Bird Conservation Society of Thailand (BCST 2020). Our taxonomic nomenclature (common and scientific names) follows Robson (2008) and scientific names for birds mentioned in the text are provided in Table 1.




Image 2a–c. Rice field at Limpha in the late wet season just before harvest (2a) and during the dry season (2b); note low berms delineating individual rice paddies. A hedgerow separates village rice field from the Chindwin River (2c).

## RESULTS

We recorded a total of 85 species of birds in the rice ecosystem at Limpha in 2013–20 (Table 1). Excluding Buttonquail (see below), we recorded 58 (69.0 %) resident species, 20 migratory species (23.8 %), and six (7.1 %) species with both resident and migrant populations in upper Myanmar (Table 1). Of the 85 species observed on our study site, 53 (62.3 %) and 14 (16.4 %) species were recorded only during the dry and wet seasons, respectively, while 18 (21.1 %) species were present during both seasons. Wading birds (except Cattle Egret), kingfishers, Pheasant-tailed Jacana, and waterfowl were recorded only during the wet season. Twelve (14.1 %) species were recorded only from the hedgerow, while 16 (18.8 %) used the hedgerow as well as rice paddy and/or grass habitats of our study area. Trees in the hedgerow appeared to provide important observation sites for smaller raptors (Collared Falconet, Amur Falcon). Six (7.0 %) species were only recorded while aerially foraging over the study area. We confirmed nesting by four species (4.7 %) of birds within the rice field, while four other species (4.7 %) nested in the adjacent swamp, forest, hedgerow, and village (Table 1). We ranked 52 (61.1 %) species as Common, 23 (27.0 %) as Uncommon, and 10 (11.7 %) as Rare (Table 2); three of the latter were recorded only once during our study (Indian Thick-knee, Amur Falcon, and Glossy Ibis). Indian Thick-knee and Glossy Ibis (Image 6a) have not previously been reported from the Western Ornithological Region of Myanmar. Buttonguail was encountered only in 2014 but observed on multiple occasions. We were unable to confidently identify the Buttonquail to species; three species of Buttonquail potentially occur in the area, one (Yellow-legged Buttonquail) of which is migratory (Table 1). Spotted Dove was the most abundant species in the study area with individual flocks often consisting of >50 birds (Image 6b,c). The Insectivore guild (43 species; 50.5 %) was the best represented feeding guild in our study area, followed by Omnivore (22 species; 25.8 %), Carnivore (12 species; 14.1%), and Granivore (6 species; 7.0 %) guilds; Frugivore and Nectarivore guilds were each represented by a single species (1.1 %) that was only recorded in the hedgerow (Table 2; Figure 1). We recorded 8 (9.4 %) species of birds in association with domestic ungulates (primarily Water Buffalo), including members of the Omnivore (6 species), Carnivore (1 species), and Insectivore (1 species) feeding guilds (Table 1). We recorded 15 (17.6 %) species of birds foraging at active fires or within recently burned areas, including members of four feeding guilds (Insectivores= 7; Granivore= 4; Carnivore= 2; Omnivore= 2). Our automated game cameras detected three species (Red Junglefowl, White-breasted Waterhen, and Spotted Dove) foraging in piles of discarded rice straw (Images 6d,e), and we directly observed three additional species (Baya Weaver, Scaly-breasted Munia, and White-rumped

Table 1. Annotated checklist of birds observed in a traditional rice ecosystem at Limpha Village, Sagaing Region, Myanmar (2013–20). Season: D= Dry; W= Wet. Asterisk denotes species observed foraging in burned areas. Status: R= Resident; M= Migratory; R/M= Resident and Migratory populations present in Upper Myanmar. Our taxonomic nomenclature (common and scientific names) follows Robson (2008).

			Habitat		
Species	Season	Rice Paddy	Grass	Hedgerow	Status; notes and observations
Buttonquail ( <i>Turnix</i> sp.)	D	x	х	_	Observed on multiple occasions in 2014; encountered among weeds around periphery of field and in fallow paddies. Three species of Buttonquail known to occur in this area, including Barred Buttonquail ( <i>T. suscitator</i> ), Yellow-legged Buttonquail ( <i>T. tanki</i> ), and Small Buttonquail ( <i>T. sylvaticus</i> ).
Red Junglefowl (Gallus gallus)	D,W	x	х	-	R; Occasionally feeding with domestic ungulates; foraging in piles of discarded rice straw; nesting in forest adjacent to rice field.
White-winged Duck (Asarcornis scutulata)	w	_	х	-	R; Observed in flooded rice field during late wet season; occurs in adjacent swamp throughout much of the year.
Lesser Whistling Duck (Dendrocygna javanica)	W	x	х	-	R; Nesting in flooded rice and grass
Lineated Barbet (Megalaima lineata)	D	-	_	x	R; Fruiting trees in hedgerow are important food resource.
Common Hoopoe (Upupa epops)*	D,W	х	х	-	R/M
Indian Roller (Coracias benghalensis)	D	х	_	-	R
Plaintive Cuckoo (Cacomantis merulinus)	D	-	х	-	R
Asian Koel (Eudynamys scolopaceus)	D	-	_	x	R
Greater Coucal (Centropus sinensis)	D,W	x	х	-	R; Usually encountered where ungulate "lawns" are interspersed with high grass and scrub.
White-throated Kingfisher (Halcyon smyrnensis)	W	x	_	-	R; Occasional in flooded rice paddies.
Common Kingfisher (Alcedo atthis)	w	х	х	-	R/M; In flooded rice paddies and around field margins.
Chestnut-headed Bee-eater ( <i>Merops</i> <i>leschenaulti</i> )*	D	x	х	x	R; Nest burrows constructed in fallow paddies, paddy berms, and ungulate "lawns"; large communal roost in trees at village monastery until nesting begins.
Little Green Bee-eater ( <i>Merops</i> orientalis)	D	x	х	-	R; Sally from small trees on edge of field and fenceposts.
Blue-tailed Bee-eater (Merops philippinus)	w	x	х	-	R
Himalayan Swiftlet (Aerodramus brevirostris)	D	-	-	-	M; Aerial foraging
Asian Palm-swift (Cypsiurus balasiensis)	D	-	-	-	R; Aerial foraging
Mountain Scops Owl (Otus spilocephalus)	D	-	-	x	R
Spotted Dove (Streptopelia chinensis)*	D,W	x	х	x	R; Large flocks (>50) feed on spilled rice in threshing areas; nesting and large communal roosts in hedgerow.
Oriental Turtle-dove (Streptopelia orientalis)	D	x	х	-	R/M
Common Crane (Grus grus)	D	х	х	-	M; Brief (< 24 hrs) migratory stopover in 2019 and 2020.
White-breasted Waterhen (Amaurornis phoenicurus)	D,W	x	_	x	R; Feeding in straw piles and on insects flushed by grazing ungulates; common in swamp adjacent to rice field.
Gray-headed Swamphen (Poryphyrio poliocephalus)	w	х	х	-	R
Common Moorhen (Gallinula chloropus)	w	x	х	-	R; Common throughout year in swamp adjacent to rice field.
Pheasant-tailed Jacana (Hydrophasianus chirugus)	W	x	х	-	R
Indian Thick-knee (Burhinus indicus)	D	-	х	-	R; Single observation (March 2013).
Small Pratincole (Glareola lactea)	D	-	-	-	R; Aerial foraging, often in late afternoon; nesting on nearby island in Chindwin River.
River Lapwing (Vanellus duvaucelii)	D,W	х	х	-	R; Nesting on nearby island in Chindwin River.
Grey-headed Lapwing (Vanellus cinereus)	D,W	х	х	-	М
Red-wattled Lapwing (Vanellus indicus)	D,W	Х	х	-	R; Nesting in ungulate "lawn"

**0**77

Platt et al.

			Habitat		
Species	Season	Rice Paddy	Grass	Hedgerow	Status; notes and observations
Pacific Golden Plover (Pluvialis fulva)	W	х	х	-	Μ
Little Ringed Plover (Charadrius dubius)	D	х	х	-	М
Pied Harrier (Circus melanoleucos)*	D	х	х	-	М
Collared Falconet (Microhierax caerulescens)	W	х	х	x	R
Common Kestrel (Falco tinnunculus)*	D	х	х	-	R/M
Amur Falcon (Falco amurensis)	W	х	-	х	M; Single record (November 2018).
Black-shouldered Kite ( <i>Elanus</i> caeruleus)	D	х	х	-	R
Eastern Cattle Egret (Bubulcus coromandus)	D,W	x	х	-	R; Feeding on insects flushed by grazing ungulates.
Chinese Pond Heron (Ardeola bacchus)	W	Х	х	-	R
Black-crowned Night Heron ( <i>Nycticorax nycticorax</i> )	W	x	х	-	R
Glossy Ibis (Plegadis falcinellus)	W	x	-	-	R; Single record (October 2018); foraging in water-filled buffalo wallows.
Long-tailed Broadbill (Psarisomus dalhousiae)	D	-	-	x	R; fruiting trees in hedgerow are important food resource; common in adjacent forest.
Golden-fronted Leafbird (Chloropsis aurifrons)	D	-	-	х	R
Grey-backed Shrike (Lanius tephronotus)*	D	x	Х	x	М
Long-tailed Shrike (Lanius schach)	D	Х	Х	-	R
Eastern Jungle Crow (Corvus levaillanti)	D	x	-	-	R; Occasionally with domestic ungulates; gleaning ectoparasites?
Black-hooded Oriole (Oriolus xanthornus)	D	-	-	x	R; three observations of birds consuming large caterpillars.
Hair-crested Drongo (Dicrurus hottentottus)	D	-	-	х	R/M
Black Drongo (Dicrurus macrocercus)	D	Х	Х	-	R/M
Ashy Woodswallow (Artamus fuscus)	D	Х	Х	x	R; Aerial foraging; roost and nest in village.
White-throated Fantail (Rhipidura albicollis)	D	-	-	x	R
Bluethroat (Luscinia svecica)	D	-	Х	-	М
Siberian Rubythroat (Luscinia calliope)	D	-	х	-	М
Oriental Magpie-robin (Copsychus saularis)	D,W	x	х	-	R
White-tailed Stonechat (Saxicola leucura)	D,W	x	х	-	R
Eastern Stonechat (Saxicola maurus)	D	х	х	-	М
Pied Bushchat (Saxicola caprata)*	D	х	х	-	R; Nesting in rice paddy berm.
Daurian Redstart (Phoenicurus auroreus)	D	x	х	-	Μ
Black Redstart (Phoenicurus ochruros)	D	х	х	-	Μ
Chestnut-tailed Starling (Sturnus malabaricus)*	D	-	х	х	R
Common Myna (Acridotheres tristis)	D	х	х	x	R
White-vented Myna (Acridotheres grandis)	D,W	x	х	-	R; Feeding on insects flushed by grazing ungulates; glea ectoparasites from ungulates.
Collared Myna (Acridotheres albocinctus)	D	х	х	-	R; Feeding no insects flushed by grazing ungulates.
Asian Pied Starling (Gracucpica contra)*	D	х	х	-	R; Feeding on insects flushed by grazing ungulates.
Grey-throated Sand Martin (Riparia chinensis)	D	-	-	-	R; Aerial foraging; scattered nesting colonies on banks c Chindwin River.
Red-rumped Swallow (Cecropis daurica)	D	-	-	-	M; Aerial foraging.
Red-whiskered Bulbul ( <i>Pycnonotus jocosus</i> )	D,W	-	х	x	R; Large communal roost in secondary forest adjacent to rice field.

Ы	-		<b>.</b> +	al.
<b>F</b>	d	u	eι	di.

			Habitat		
Species	Season	Rice Paddy	Grass	Hedgerow	Status; notes and observations
Red-vented Bulbul (Pycnonotus cafer)	D,W	-	х	х	R
Striated Grassbird (Megalurus palustris)	D	х	х	-	R; Feeding on insects flushed by grazing ungulates.
Yellow-bellied Prinia (Prinia flaventris)	D	-	х	-	R; In high grass of fallow rice paddies; vocalizing males; nesting?
Indian Reed-warbler (Acrocephalus brunnescens)	D	-	х	-	M; Present in dense thickets of Chromolaena odorata.
Common Tailorbird (Orthotomus sutorius)*	D,W	-	х	х	R
Dusky Warbler (Phylloscopus fuscatus)	D	-	-	х	М
Chestnut-crowned Warbler (Seicercus castaniceps)	D	-	_	х	R
Pin-striped Tit-babbler ( <i>Macronous gularis</i> )	D	-	-	x	R; Often encountered in bamboo clumps of hedgerow.
Purple Sunbird (Cinnyris asiaticus)	D	-	-	х	R
Citrine Wagtail (Motacilla citreola)	D	x	х	-	M; Frequently in mixed flocks with White Wagtail and occasionally Red Junglefowl; present on closely cropped lawns and in fallow rice paddies.
White Wagtail (Motacilla alba)	D,W	х	х	-	M; See comments for Citrine Wagtail.
Olive-backed Pipit (Anthus hodgsoni)*	D	х	х	-	M; Present on closely cropped lawns and fallow rice paddies; avoid areas with thick grass.
Paddyfield Pipit (Anthus rufulus)*	D	х	х	-	R; See comments for Olive-backed Pipit.
Rosy Pipit (Anthus roseatus)	D	х	х	-	M; See comments for Olive-backed Pipit.
Baya Weaver (Ploceus phillippinus)*	D,W	х	х	х	R; Feeding on waste rice in piles of discarded straw; nesting in coconut palms in village.
Scaly-breasted Munia (Lonchura punctulata)*	D	х	х	х	R; Feeding on waste rice in piles of discarded straw.
White-rumped Munia ( <i>Lonchura</i> striata)	D	x	х	x	R; Feeding on waste rice in piles of discarded straw.
Black-faced Bunting (Emberiza spodocephala)*	D	x	х	x	M; Commonly encountered among weeds and high grass in fallow rice paddies and in thickets on field margin.

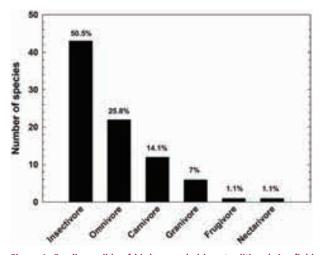


Figure 1. Feeding guilds of birds recorded in a traditional rice field at Limpha, Sagaing Region, Myanmar (2013–20). Percent of total species above columns.

Munia) foraging in piles of rice straw. We recorded 10 species considered to be of conservation concern by the IUCN and BCST in the rice ecosystem at Limpha (Table 3).

White-winged Duck was the only Critically Endangered (BCST) or Endangered (IUCN) species that we recorded in the Limpha rice ecosystem (Image 6f). We observed White-winged Duck foraging in shallow water only when the rice field was flooded during the late wet season; however, they were present in the adjacent swamp throughout much of the year so long as water was available.

## DISCUSSION

Our study documented significant avian species richness in a traditional rice ecosystem along the Chindwin River in upper Myanmar. In the only similar study available for Myanmar, Suarez-Rubio et al. (2016) recorded 33 species in rice fields along an urbanrural gradient near Mandalay. A comparison with rice ecosystems elsewhere in Asia is challenging because most published studies are region-wide in scope rather than focused on a single site (e.g., Fujioka et al. 2010; Sundar & Subramanya 2010; Wood et al. 2010). A limited Table 2. Feeding guild and relative abundance of birds observed in a traditional rice ecosystem at Limpha Village, Sagaing Region, Myanmar (2013–20). Feeding guild: C= Carnivore; F= Frugivore; G= Granivore; H= Herbivore; I= Insectivore; O= Omnivore; N= Nectarivore. Relative abundance: C= Common; U= Uncommon; R= Rare.

	Common name	Scientific name	Feeding guild	Relative abundance
1	Buttonquail	<i>Turnix</i> sp.	0	U
2	Red Junglefowl	Gallus gallus	0	С
3	White-winged Duck	Asarcornis scutulata	0	R
4	Lesser Whistling Duck	Dendrocygna javanica	0	U
5	Lineated Barbet	Megalaima lineata	F	С
6	Common Hoopoe	Upupa epops	I	С
7	Indian Roller	Coracias benghalensis	I	U
8	Plaintive Cuckoo	Cacomantis merulinus	I	U
9	Asian Koel	Eudynamys scolopaceus	0	С
10	Greater Coucal	Centropus sinensis	0	С
11	White-throated Kingfisher	Halcyon smyrnensis	С	С
12	Common Kingfisher	Alcedo atthis	С	U
13	Chestnut-headed Bee-eater	Merops leschenaulti	I	С
14	Little Green Bee-eater	Merops orientalis	I	U
15	Blue-tailed Bee-eater	Merops philippinus	I	U
16	Himalayan Swiftlet	Aerodramus brevirostris	I	С
17	Asian Palm-swift	Cypsiurus balasiensis	I	С
18	Mountain Scops Owl	Otus spilocephalus	С	С
19	Spotted Dove	Streptopelia chinensis	G	С
20	Oriental Turtle-dove	Streptopelia orientalis	G	R
21	Common Crane	Grus grus	0	R
22	White-breasted Waterhen	Amaurornis phoenicurus	0	С
23	Gray-headed Swamphen	Poryphyrio poliocephalus	0	U
24	Common Moorhen	Gallinula chloropus	0	С
25	Pheasant-tailed Jacana	Hydrophasianus chirugus	С	U
26	Indian Thick-knee	Burhinus indicus	0	R
27	Small Pratincole	Glareola lactea	I	С
28	River Lapwing	Vanellus duvaucelii	I	U
29	Grey-headed Lapwing	Vanellus cinereus	I	С
30	Red-wattled Lapwing	Vanellus indicus	I	С
31	Pacific Golden Plover	Pluvialis fulva	0	U
32	Little Ringed Plover	Charadrius dubius	0	U
33	Pied Harrier	Circus melanoleucos	С	U
34	Collared Falconet	Microhierax caerulescens	С	U
35	Common Kestrel	Falco tinnunculus	С	С
36	Amur Falcon	Falco amurensis	С	R
37	Black-shouldered Kite	Elanus caeruleus	С	U
38	Eastern Cattle Egret	Bubulcus coromandus	С	С
39	Chinese Pond Heron	Ardeola bacchusx	С	С
40	Black-crowned Night Heron	Nycticorax nycticorax	С	U
41	Glossy Ibis	Plegadis falcinellus	I	R
42	Long-tailed Broadbill	Psarisomus dalhousiae	I	С
43	Golden-fronted Leafbird	Chloropsis aurifrons	I	С

	Common name	Scientific name	Feeding guild	Relative abundance
44	Grey-backed Shrike	Lanius tephronotus	1	С
45	Long-tailed Shrike	Lanius schach	1	С
46	Eastern Jungle Crow	Corvus levaillanti	0	С
47	Black-hooded Oriole	Oriolus xanthornus	0	С
48	Hair-crested Drongo	Dicrurus hottentottus	1	С
49	Black Drongo	Dicrurus macrocercus	I	R
50	Ashy Woodswallow	Artamus fuscus	I	С
51	White-throated Fantail	Rhipidura albicollis	1	U
52	Bluethroat	Luscinia svecica	1	U
53	Siberian Rubythroat	Luscinia calliope	1	U
54	Oriental Magpie-robin	Copsychus saularis	1	С
55	White-tailed Stonechat	Saxicola leucura	1	С
56	Eastern Stonechat	Saxicola maurus	1	С
57	Pied Bushchat	Saxicola caprata	I	С
58	Daurian Redstart	Phoenicurus auroreus	1	R
59	Black Redstart	Phoenicurus ochruros	1	R
60	Chestnut-tailed Starling	Sturnus malabaricus	0	С
61	Common Myna	Acridotheres tristis	0	С
62	White-vented Myna	Acridotheres grandis	0	С
63	Collared Myna	Acridotheres albocinctus	0	U
64	Asian Pied Starling	Gracucpica contra	0	С
65	Grey-throated Sand Martin	Riparia chinensis	I	С
66	Red-rumped Swallow	Cecropis daurica	I	С
67	Red-whiskered Bulbul	Pycnonotus jocosus	0	С
68	Red-vented Bulbul	Pycnonotus cafer	0	С
69	Striated Grassbird	Megalurus palustris	1	R
70	Yellow-bellied Prinia	Prinia flaventris	1	С
71	Indian Reed-warbler	Acrocephalus brunnescens	1	U
72	Common Tailorbird	Orthotomus sutorius	1	С
73	Dusky Warbler	Phylloscopus fuscatus	1	С
74	Chestnut-crowned Warbler	Seicercus castaniceps	1	U
75	Pin-striped Tit-babbler	Macronous gularis	1	С
76	Purple Sunbird	Cinnyris asiaticus	N	С
77	Citrine Wagtail	Motacilla citreola	I	С
78	White Wagtail	Motacilla alba	I	С
79	Olive-backed Pipit	Anthus hodgsoni	I	С
80	Paddyfield Pipit	Anthus rufulus	I	С
81	Rosy Pipit	Anthus roseatus	I	U
82	Baya Weaver	Ploceus phillippinus	G	С
83	Scaly-breasted Munia	Lonchura punctulata	G	С
84	White-rumped Munia	Lonchura striata	G	С
85	Black-faced Bunting	Emberiza spodocephala	G	с









Image 3a–c. Rice seedlings (3a) are germinated in specially prepared beds, transported to the field (3b), and then hand-planted in paddies by villagers (3c).



Image 4. Harvesting and threshing the rice is a communal activity at Limpha.

Table 3. Species of conservation concern recorded in a rice agroecosystem at Limpha Village, Sagaing Region, Myanmar (2013-2020). Rankings of threat level from International Union for Conservation of Nature and Natural Resources (IUCN) and Bird Conservation Society of Thailand (BCST). Threat level: CR= Critically Endangered; E= Endangered; VU= Vulnerable; NT= Near Threatened; LC= Least Concern.

	Common name	Scientific name	IUCN	BCST
1	White-winged Duck	Asarcornis scutulata	EN	CR
2	Small Pratincole	Glareola lactea	LC	NT
3	River Lapwing	Vanellus duvaucelii	NT	VU
4	Pied Harrier	Circus melanoleucos	LC	NT
5	Collared Falconent	Microhierax caerulescens	LC	NT
6	Black-shouldered Kite	Elanus caeruleus	LC	NT
7	Long-tailed Shrike	Lanius schach	LC	VU
8	Grey-throated Sand Martin	Riparia chinensis	LC	VU
9	Red-whiskered Bulbul	Pycnonotus jocosus	LC	VU
10	Black-faced Bunting	Emberiza spodocephala	LC	NT

number of site-based studies are available, however, from rice ecosystems in India and Sri Lanka; these found 34-65 species of birds (Nathan & Rajendran 1982; Srinivasulu et al. 1997; Borad et al. 2000; Bambaradeniya et al. 2004) suggesting that avian species richness at our study site is comparatively quite high, even after removing those species (N= 12) recorded only in the hedgerow and other species more typical of forested habitats (Red Junglefowl, White-winged Duck). That said, among-site comparisons must be undertaken with caution given differences in sampling methodologies, geographic location, farming intensity, position within migratory flyways, and differing systems of cultivation (Hohman et al. 1994; Valente et al. 2012; Cunningham et al. 2013). Most of the species we recorded at Limpha are birds of open-country, grassland, and early successional vegetation, which is typical of species inhabiting not just rice ecosystems (Sundar & Subramanya 2010), but agricultural habitats in general (Friskhoff et al. 2014; Kumar & Sahu 2020). In common with most studies of birds in rice ecosystems (Fasola & Ruiz 1996; Townsend et al. 2006; Fujioka et al. 2010; Pierluissi 2010; Sundar & Subramanya 2010), the rice field at Limpha appears to be used by birds primarily as foraging rather than breeding habitat.

We attribute the relatively high levels of bird species richness at Limpha to the low intensity (i.e., non-mechanized, absence of agrochemicals) farming practices used by villagers to produce a single crop of

rice each year. Farming intensity is known to determine the abundance and diversity of birds within agricultural landscapes (Cunningham et al. 2013), with intensification usually leading to declines in avian biodiversity (Maeda 2001; Ibáñez et al. 2010; Friskhoff 2014). At Limpha, farming practices create a heterogeneous mosaic of different habitats within the rice monoculture that includes rice paddies under cultivation, fallow rice paddies in various successional stages, closely grazed "lawns" maintained by domestic ungulates, tangles of weeds and high grass, and a hedgerow with vertical woody structure. Previous studies at varying spatial scales have consistently found that landscape heterogeneity is the single most important factor in determining species richness of birds (Böhning-Gaese 1997; Pino et al. 2000; Söderström et al. 2003; Tews et al. 2004). Moreover, the dearth of agrochemical inputs at our study site probably favors the development of speciose communities of arthropods and weeds (Fasola & Ruiz 1996; Bambaradeniya & Amarasinghe 2003; Ibáñez et al. 2010), many of which are important food resources for birds (Stafford et al. 2010). Finally, the close proximity of forest, swamp, and the Chindwin River provides cover and additional food resources for birds using the rice field at Limpha and probably serves as a source for some species (e.g., White-winged Duck, River Lapwing, Small Pratincole, Grey-throated Sand Martin) that would otherwise be unlikely to occur in more expansive and homogenous rice landscapes (e.g., Pierluissi 2010; Kumar & Sahu 2020).

We recorded considerably more species of birds during the dry season in comparison to the wet season, and attribute this disparity to the influx of Palearctic migrants that occurs during the dry season in upper Myanmar; i.e., almost 25 % of the species we recorded at Limpha were migrants. We recorded wading birds and waterfowl at Limpha only during the wet season, most likely because moist-soil and flooded habitat was unavailable in the rice field during the dry season. Irrigation reservoirs and water-filled ditches are absent from the rice ecosystem at Limpha, and these habitats can serve as critical dry season refugia for wetland birds when flooded fields are unavailable (Herzon & Helenius 2008; Valente et al. 2012). Although not included as part of our study, the swamp adjacent to the rice field appears to function in this capacity, harboring wetland birds (e.g., White-winged Duck, Common Moorhen, and White-breasted Waterhen) throughout most of the dry season.

Rice seed is perhaps the most important food resource available to birds in rice agroecosystems

(Borad et al. 2000; Stafford et al. 2010). Rice seed is a concentrated energy source made available to birds when spilled during harvest, i.e., "waste rice" (Stafford et al. 2006), but birds also forage on recently planted rice seeds, rice seedlings, and grains in maturing seed heads before harvest (Stafford et al. 2010). Waste rice is most abundant immediately after harvest and resists decomposition (Stafford et al. 2006), and in North America and Japan, the dry mass of rice seed remaining in fields after mechanized harvest ranged from 56-627 kg/ha (Stafford et al. 2010). Because hand threshing is more efficient than mechanical threshing, lesser but nonetheless significant amounts of rice seeds are lost to wastage in traditional rice ecosystems (Borad et al. 2000). For example, in India Borad et al. (2000) found the dry mass of rice seed remaining in fields after hand threshing ranged from 60-199 kg/ha. Our observations suggest that waste rice is an abundant and important food resource for several species of birds at Limpha, most notably small seed-eaters, Spotted Dove, and Red Junglefowl. Additionally, piles of rice straw left in fields after harvesting contain abundant waste rice and arthropods (Bird et al. 2000; Lawler & Dritz 2005) and as such are important avian foraging sites in the Limpha rice ecosystem.

Our observations suggest that free-ranging ungulates, primarily Water Buffalo, provide a number of benefits for birds in the Limpha rice ecosystem. As reported for wild ungulates and birds (Heatwole 1965; Dean & MacDonald 1981; Isenhart & DeSante 1985), we observed two common interactions between domestic ungulates and birds: 1) grazing ungulates acted as "beaters" to flush insects towards waiting birds, and 2) cleaning symbiosis, whereby birds gleaned nutritionally rich ectoparasites directly from ungulates. Water Buffalo also appear to function as "ecosystem engineers" (sensu Jones et al. 1994) in the Limpha rice ecosystem by maintaining closely grazed "lawns" favored by some birds (e.g., Red Junglefowl, wagtails, pipits, lapwings), and creating wallows that harbor invertebrates, small fish, and amphibians and serve as foraging sites for wading birds during the wet season. Furthermore, Water Buffalo disperse seeds, especially those of small-seeded herbs and grasses inadvertently consumed while grazing (Corlett 2017), and possibly aid in the passive dispersal of aquatic invertebrates in the same manner described for large wallowing mammals in Africa (Vanschoenwinkel et al. 2011). Wild Water Buffalo once played a critical role in maintaining the ecological integrity of wetlands in southeastern Asia (Wharton 1968), and Grey et al. (2019) recommend using domestic




Image 5a–d. Village Water Buffalo grazing in fallow rice paddies with typical vegetation of grasses, herbaceous weeds, and scattered perennial shrubs (5a). Grazing water buffalo maintain "lawns" of closely cropped grass around the periphery of the rice field (5b). Water Buffalo wallow during the dry season (5c). These wallows contain water throughout much of the year. Low-intensity ground fire ignited to prevent encroachment of weeds and other vegetation into rice field (5d).

Water Buffalo as ecological surrogates for extinct (or nearly so) megafauna to replicate historic patterns of grazing and wallowing in rewilding projects.

The effects of anthropogenic burning on wildlife in southeastern Asia remain largely unstudied (Rabinowitz 1990). Dry season burning at Limpha is no doubt at least partly responsible for the heterogeneous mosaic of early successional vegetation in the rice ecosystem (e.g., Peterson & Reich 2001). Additionally, we frequently observed birds in association with fires and in recently burned-over areas, suggesting burning is important in ways other than maintaining early successional habitats. Fires can remove concealing vegetative cover and flush insects and small vertebrates, providing foraging opportunities for insectivorous and carnivorous birds as reported by others (Komarek 1969; Woinarski & Recher 1997; Bonta et al. 2017), and by incinerating ground litter, fires expose seeds that would otherwise remain hidden and unavailable to birds (Komarek 1969; Woinarski &

Recher 1997). Furthermore, arthropod abundance is generally high in post-fire regrowth, creating foraging opportunities favorable for insectivorous birds (Woinarski & Recher 1997). At Limpha, fires ignited to remove piles of rice straw leftover from the harvest expose waste rice, which is resistant to burning (Havens et al. 2009), and in turn attracts flocks of foraging Spotted Dove and small seed-eaters. Anthropogenic dry season burning as practiced at Limpha would seem to pose little threat to nesting birds because most species reproduce during the wet season when moist fuel conditions preclude ignition.

Similar to our observations at Limpha, Sundar & Subramanya (2010) found the guild structure of birds using rice fields in the Indian Subcontinent was dominated by insectivorous and omnivorous species. Although the most abundant species at Limpha (Spotted Dove) is largely granivorous (Fujioka et al. 2010), we otherwise recorded few granivorous birds, which is



Image 6a–e. Birds of the Limpha rice field. Two Glossy Ibis (previously unrecorded in this region of Myanmar) foraging on the flooded margins of the rice field near the end of the wet season (6a). Spotted Doves were the most abundant species of bird recorded in the rice field. Large flocks gathered in late afternoon to roost in the hedgerow (6b). Spotted Doves often foraged on bare soil exposed by dry season burns (6c). Camera trap images of White-breasted Waterhen (6d) and Red Junglefowl (6e) foraging in piles of discarded rice straw remaining after the harvest. White-winged Duck was the only Critically Endangered or Endangered Species recorded in the Limpha rice field (6f).

somewhat surprising given the abundance of waste rice and weed seeds typically present in rice ecosystems (Stafford et al. 2010). Our results stand in contrast to previous mist-netting studies that yielded primarily seed-eating birds from rice fields in Malaysia (reviewed by Bambaradeniya & Amarasinghe 2003).

The preponderance of insectivorous species in rice ecosystems suggests this avifauna could be at particular risk from pesticide exposure (Czech & Parsons 2002; Ibáñez et al. 2010). Pesticides can result

in direct mortality as well as sublethal effects that include reproductive and behavioral impairment (Fry 1995; Smith et al. 2010; Parsons et al. 2010). Pesticides can also negatively impact local avian abundance by reducing or eliminating insect prey (Ibáñez et al. 2010; Parsons et al. 2010; Nocera et al. 2012), and widespread use of herbicides can eliminate important food plants (Czech & Parsons 2002; Stafford et al. 2010). Pearlstine et al. (2004) suggest that some agricultural lands could function as population sinks by attracting birds to use ette -

habitat that is potentially hazardous to their survival owing to the likelihood of pesticide exposure. Pesticide and herbicide use is currently of little concern at Limpha because capital is unavailable to purchase agrochemicals, although this situation could change as villagers become increasingly enmeshed in the global economy.

The importance of rice ecosystems as foraging and in some cases, breeding habitat for threatened and endangered birds is well-documented (e.g., Pearlstine et al. 2004; Yu et al. 2006; Acosta et al. 2010; Elphick 2010; Van der Weijden 2010; Pickens & King 2011). Although the threat status for most of the species we recorded at Limpha is listed as 'Least Concern' by the IUCN (IUCN 2019) and BCST (2020), complacency is unwarranted because even common species can undergo rapid and catastrophic declines if land-use changes or agriculture intensifies (Newton 2004; Friskhoff et al. 2014; Amano et al. 2010). This is certainly the case in Europe where some of the most threatened birds were once considered common farmland species (Fuller et al. 1995; Sotherton 1998; Van der Weijden 2010). Similarly, a trend towards "clean farming" practices (e.g., removal of hedgerows, chemical elimination of weeds and brush, etc.) in agricultural landscapes of the Southeastern United States is in part responsible for declines among Northern Bobwhite Colinus virginanus (Linnaeus, 1758) populations (Brennan 1991; Hernández et al. 2013). In rice ecosystems, intensification usually involves a transition to mechanized, capital-intensive production systems, the planting of rapidly maturing, high-yielding rice varieties that require high inputs of agrochemicals, and substantial increases in water consumption (Bambaradeniya & Amarasinghe 2003). In Japan, several species of once common rice field birds are now declining, largely as the result of agricultural intensification (Amano et al. 2010; Kasahara & Koyama 2010). Intensification of rice agriculture probably represents the single greatest threat to avian biodiversity in traditional rice ecosystems in Myanmar and elsewhere (Bambaradeniya & Amarasinghe 2003).

In conclusion, our case study at Limpha demonstrates that a relatively small traditional rice ecosystem in Myanmar can host a rich assemblage of birds, including species of conservation concern and others that are likely to be so in the near future. In accordance with speciesarea relationships (Bennett et al. 2006), we predict that even higher levels of avian richness will be found in larger rice ecosystems elsewhere in Myanmar. Anecdotally, this indeed seems to be the case in an extensive (151 ha) rice ecosystem surrounding Htamanthi Village (ca. 65 km downstream from Limpha) where our recreational

bird-watching has documented a number of species of shorebirds, wading birds, waterfowl, passerines, and raptors not recorded at Limpha. Given these apparent high levels of observed avian biodiversity, traditional rice agriculture seems compatible with conservation objectives in the ecologically-sensitive buffer zone surrounding Htamanthi Wildlife Sanctuary. According to Bambaradeniya & Amarasinghe (2003), traditional rice ecosystems that have been cultivated over long periods can be considered stable, climax communities that meet the criteria of sustainability; i.e., maintain or enhance the quality of the environment and conserve natural resources. Finally, we close with a cautionary caveat and emphasize that our study constitutes but a single datum that requires replication before generalizations can be made concerning the value of traditional rice ecosystems to avian conservation in Myanmar. To this end, additional studies of rice field biodiversity should be undertaken, especially in central Myanmar and the Ayeyarwady Delta, where the bulk of the national rice crop is produced (Hla Myo Thwe et al. 2019).

#### REFERENCES

- Acosta, M., L. Mugica, D. Blanco, B. López-Lanús, R.A. Dias, L.W. Doodnath & J. Hurtado (2010). Birds of rice fields in the Americas. *Waterbirds* 33 (Special Publication 1): 105–122. https://dx.doi. org/10.1675/063.033.s108
- Ali, S. & S.D. Ripley (1989). Handbook of the Birds of India and Pakistan. Oxford University Press, Bombay, India. 730pp.
- Amano, T. (2009). Conserving bird species in Japanese farmland: Past achievements and future challenges. *Biological Conservation* 142: 1913–1921.
- Amano, T., H.M. Li & H. Yoshida (2010). Silent night in Japanese rice fields? A population decline in the Greater Painted Snipe. *Ornithological Research* 9: 49–53.
- Bambaradeniya, C.N.B. & F.P. Amarasinghe (2003). Biodiversity associated with the rice field agroecosystem in Asian countries: A brief review. Working Paper 63, International Water Management Institute, Colombo, Sri Lanka, 29pp.
- Bambaradeniya, C.N.B., J.P. Edirinsinghe, D.N. De Silva, C.V.S. Gunatilleke, K.B. Ranawana & S. Wijekoon (2004). Biodiversity associated with an irrigated rice agro-ecosystem in Sri Lanka. *Biodiversity and Conservation* 13: 1715–1753.
- Bennett, A.F., J.Q. Radford & A. Haslem (2006). Properties of land mosaics: Implications for nature conservation in agricultural environments. *Biological Conservation* 133: 250–264.
- Bhagwat, T., A. Hess, N. Horning, Thiri Khaing, Zaw Min Thein, Kyaw Moe Aung, Kyaw Htet Aung, Paing Phyo, Ye Lin Tun, Aung Htat Oo, A. Neil, Win Myo Thu, M. Songer, K.L. Connette, A. Bernd, Q. Huang, G. Connette & P. Lemigruber (2017). Losing a jewel-rapid declines in Myanmar's intact forests from 2002–2014. *PLoS ONE* 12(5): e0176364. https://doi.org/10.1371/journal.pone0176364
- **BCST (2020).** Checklist of Thai Birds September 2020. Bird Conservation Society of Thailand. www.bcst.or.th/report-archives/. Downloaded 2 April 2021.
- Bird, J.A., G.S. Pettygrove & J.M. Eadie (2000). The impact of waterfowl foraging on decomposition of rice straw: mutual benefits for rice growers and waterfowl. *Journal of Applied Ecology* 37: 728–741.

- Brennan, L.A. (1991). How can we reverse the Northern Bobwhite decline? *Wildlife Society Bulletin* 19: 544–555.
- Böhning-Gaese, K. (1997). Determinants of avian species richness at different spatial scales. *Journal of Biogeography* 24: 49–60.
- Bonta, M., R. Gosford, D. Eussen, N. Ferguson, E. Loveless & M. Witwer (2017). Intentional fire-spreading by "firehawk" raptors in northern Australia. *Journal of Ethnobiology* 37: 700–718. https:// doi.org/10.2993/0278-0771-37.4.700
- Borad, C.K., A. Mukherjee & B.M. Parasharya (2000). Conservation of avian biodiversity in paddy (*Oryza sativa*) crop ecosystem. Indian Journal of Agricultural Science 70: 378–381.
- Clements, G.R., A.J. Lynam, D. Gaveau, W.L. Yap, S. Lhota, M. Goosem, S. Laurence & W.F. Laurence (2014). Where and how are roads endangering mammals in Southeast Asia's forests? *PLoS ONE* 9(12): e115376. https://doi.org/10.1371/journal.pone.0115376
- Corlett, R.T. (2017). Frugivory and seed dispersal by vertebrates in tropical and subtropical Asia: An update. *Global Ecology* and Conservation 11: 1–22. https://doi.org/10.1016/j. gecco.2017.04.007
- Cunningham, S.A., S.J. Attwood, K.S. Bawa, T.G. Benton, L.M. Broadhurst, R.K. Didham, S. McIntyre, I. Perfecto, M.J. Samways, T. Tscharntke & J. Vandermeer (2013). To close the yield-gap while saving biodiversity will require multiple locally relevant strategies. Agriculture, Ecosystems & Environment 173: 20–27. https://doi. org/10.1016/j.agee.2013.04.007
- Czech, H.A. & K.C. Parsons (2002). Agricultural wetlands and waterbirds: A review. Waterbirds 25 (Special Publication 2): 56–65.
- Dean, W.R.J. & I.A.W. MacDonald (1981). A review of African birds feeding in association with mammals. *Ostrich* 52: 135–155.
- Dhindsa, M.S. & H.K. Saini (1994). Agricultural ornithology: An Indian perspective. *Journal of Bioscience* 19: 391–402.
- Duckworth, J.W. (2007). The Oriental Skylark Alauda gulgula in Laos: An overlooked and threatened farmland bird. *Revue d'Écologie (la Terre et la Vie)* 62: 58–71.
- Elphick, C.S. (2010). Why study birds in rice fields? *Waterbirds* 33 (Special Publication 1): 1–7. https://doi.org/10.1675/063.033.s101
- Fasola, M. & X. Ruiz (1996). The value of rice fields as substitutes for natural wetlands for waterbirds in the Mediterranean region. *Colonial Waterbirds* 19 (Special Publication 1): 122–128.
- Forěs, E. & F. Comín (1992). Ricefields, a limnological perspective. *Limnetica* 8: 101–109.
- Friskhoff, L.O. D.S. Karp, L.K. M'Gonigle, C.D. Mendenhall, J. Zook, C. Kremen, E.A. Hadly & G.C. Daily (2014). Loss of avian phylogenetic diversity in neotropical agricultural systems. *Science* 345: 1343– 1346. https://doi.org/10.1126/science.125461
- Fry, D.M. (1995). Reproductive effects in birds exposed to pesticides and industrial chemicals. *Environmental Health Perspectives* 103(Supplement 7): 165–171.
- Fujioka, M., S.D. Lee, M. Kurechi & H. Yoshida (2010). Bird use of rice fields in Korea and Japan. Waterbirds 33 (Special Publication 1): 8–29. https://doi.org/10.1675/063.033.s102
- Fuller, R.J., R.D. Gregory, D.W. Gibbons, J.H. Marchant, J.D. Wilson, S.R. Ballie & N. Carter (1995). Population declines and range contractions among lowland farmland birds in Britain. *Conservation Biology* 9: 1425–1441.
- Grey, T.N.E., J.C. Eames, J.R.A. Lyon & M. Meyerhoff (2019). Rewilding Southeast Asia: an assessment of conservation opportunities in Western Siem Pang Wildlife Sanctuary, Cambodia. *Cambodian Journal of Natural History* 2019: 98–112.
- GRiSP (2013). Rice Almanac. 4<sup>th</sup> Edition. Global Rice Science Partnership. International Rice Research Institute, Los Banos, Philippines. 283 pp.
- Halwart, M. (2006). Biodiversity and nutrition in rice-based aquatic ecosystems. *Journal of Food Composition and Analysis* 19: 747–751.
- Havens, J.H., R.M. Kaminski, J.B. Davis & S.K. Riffell (2009). Winter abundance of waterfowl and waste rice in managed Arkansas rice fields. *Proceedings Annual Conference of Southeastern Association* of Fish and Wildlife Agencies 63: 41–46.
- Heatwole, H. (1965). Some aspects of the association of Cattle Egrets with cattle. *Animal Behaviour* 20: 421–424.

- Hernández, F., L.A. Brennan, S.J. Demaso, J.P. Sands & D.B. Webster (2013). On reversing the Northern Bobwhite population decline: 20 years later. Wildlife Society Bulletin 37: 177–188.
- Herzon, J. & J. Helenius (2008). Agricultural drainage ditches, their biological importance and functioning. *Biological Conservation* 141: 1171–1183. https://dx.doi.org.10.1016/j.biocon.208.03.005
- Hla Myo Thwe, P.K. Kristianson & D.F. Herridge (2019). Benchmarks for improved productivity and profitability of monsoon rice in lower Myanmar. *Field Crops Research* 233: 59–69. https://doi. org/10.1016/j.fcr2019.01.004
- Hohman, W.L., J.L. Moore, T.M. Stark, G.A. Wersbrich & R.A. Coon (1994). Breeding waterbird use of Louisiana rice fields in relation to planting practices. *Proceedings Annual Conference of Southeastern Association of Fish and Wildlife Agencies* 48: 31–37.
- Ibáñez, C., A. Curcć, X. Riera, I. Ripoll & C. Sanchez (2010). Influence on birds of rice field management practices during the growing season: a review and an experiment. *Waterbirds* (Special Publication 1): 167–180. https://doi.org/10.1675/063.033.s113
- Isenhart, F.R. & D.F. DeSante (1985). Observations of Scrub Jays cleaning ecotoparasites from Black-tailed Deer. Condor 87: 145–147.
- IUCN (2019). IUCN Redlist of Threatened Species. Version 2019-1. Downloaded 24 January 2020; www.iucnredlist.org
- Jackson, D. L. & L. L. Jackson (2002). The Farm as Natural Habitat: Reconnecting Food Systems with Ecosystems. Island Press, Washington, D.C., 312pp.
- Jones, C.G., J.H. Lawton & M. Shachakm (1994). Organisms as ecosystem engineers. *Oikos* 69: 373–386.
- Kasahara, S. & K. Koyama (2010). Population trends of common wintering waterfowl in Japan: participatory monitoring data from 1996 to 2009. Ornithological Science 9: 23–26.
- Khush, G.S. (1984). Terminology for rice growing environments. International Rice Research Institute, Manila, 37pp.
- King, B.F., E.C. Dickinson & M.V. Woodcock (1975). A Field Guide to the Birds of South-east Asia. Collins, London, 480pp.
- Komarek, E.V. (1969). Fire and animal behavior. Proceedings Annual Tall Timbers Fire Ecology Conference 9: 161–207.
- Kumar, P. & S. Sahu (2020). Composition, diversity and foraging guilds of avifauna in agricultural landscapes in Panipat, Haryana, India. *Journal of Threatened Taxa* 12(1): 15140–15153. https://doi. org/10.11609/jott.5267.12.1.15140-15153
- Lawler, S.P. (2001). Rice fields as temporary wetlands: A review. Israel Journal of Zoology 47: 513–528.
- Lawler, S.P. & D.A. Dritz (2005). Straw and winter flooding benefit mosquitoes and other insects in a rice agroecosystem. *Ecological Applications* 15: 2052–2059.
- Maeda, T. (2001). Patterns of bird abundance and habitat use in rice fields of the Kanto Plain, central Japan. *Ecological Research* 16: 569–589.
- Naing, T.A., A.J. Kingsbury, A. Buerkert & M.R. Finckh (2008). A survey of Myanmar rice production and constraints. *Journal of Agriculture* and Rural Development in Tropics and Subtropics 109: 151–168.
- Nathan, S.P.F. & B. Rajendran (1982). Bird fauna of the rice crop ecosystem in Pondicherry region. *Journal of the Bombay Natural History Society* 79: 204–206.
- Newton, I. (2004). The recent declines of farmland bird populations in Britain: an appraisal of causal factors and conservation actions. *Ibis* 146: 579–600.
- Nocera, J.J., J.M. Blais, D.V. Beresford, L.K. Finity, C. Grooms, L.E. Kimpe, K. Kyser, N. Michelutti, M.W. Reudink & J.P. Smol. (2012). Historical pesticide applications coincided with an altered diet of aerially foraging insectivorous chimney swifts. *Proceedings* of the Royal Society B 279: 3114–3120. https://doi.org/10.98/ rspb.2012.0445
- **Owen-Smith, N. (1987).** Pleistocene extinctions: the pivotal role of megaherbivores. Paleobiology 13:351–362.
- Parsons, K.C., P. Mineau & R.B. Renfrew (2010). Effects of pesticide use in rice fields on birds. Waterbirds 33: 193–218.
- Pearlstine, E.V., F.J. Mazzotti, K.G. Rice & A. Liner (2004). Bird observations in five agricultural field types of the Everglades

- Perfecto, I., J.H. Vandermer & S.A. Wright (2009). Nature's Matrix: Linking Agriculture, Conservation, and Food Sovereignty. Cromwell, London, 242pp.
- Peterson, D.W. & P.B. Reich (2001). Prescribed fire in oak savanna: fire frequency effects on stand structure and dynamics. *Ecological Applications* 11: 914–927.
- Pickens, B.A. & S.L. King (2011). Predicting the spatial distribution of King Rails in an agricultural landscape. *Condor* 114: 1–10. https:// dx.doi.org/10.1525/cond.2011.110025
- Pierluissi, S. (2010). Breeding waterbirds in rice fields: A global review. Waterbirds 33 (Special Publication 1): 123–132
- Pimental, D., U. Stachow, D. Takacs, H.W. Burbaker, A.R. Dumas, J.J. Meany, J.A.S. O'Neil, D.E. Onsi & D.B. Corzilius (1992). Conserving biological diversity in agricultural/forestry systems. *BioScience* 42: 354–362.
- Pino, J., F. Rodà, J. Ribas & X. Pons (2000). Landscape structure and bird species richness: implications for conservation in rural areas between national parks. *Landscape and Urban Planning* 49: 35–48.
- Platt, S.G. & J.W. Duckworth (2019). Claw imprints in Leopard Cat tracks – implications for footprint-based Fishing Cat tracks. *Cat News* 69: 36–38.
- Platt, S.G. & K. Platt (2019). Turtle Survival Alliance and Wildlife Conservation Society work together to avert the extinction of turtles in Myanmar. *Turtle Survival* 2019: 30–35.
- Platt, S.G., K. Platt, Khin Myo Myo, Kyaw Moe, Me Me Soe, Thet Zaw Naing, Naing Lin & T.R. Rainwater (2013). Noteworthy records of chelonians from the Chindwin River basin and Naga Hills of western Myanmar. *Herpetological Conservation and Biology* 8: 335–350.
- Platt, S.G., Myo Min Win & T.R. Rainwater (2018). Additional field records provide further resolution of the distribution of the Water Monitor Varanus salvator (Squamata: Varanidae) in northwestern Myanmar. Journal of Threatened Taxa 10: 12425–12428. https:// doi.org/10.11609/jott.4425.10.10.12425-12428
- Rao, M., Saw Htun, S.G. Platt, R. Tizard, C. Poole, Than Myint & J.E.M. Watson (2013). Biodiversity conservation in a changing climate: a review of threats and implications for conservation planning in Myanmar. Ambio 42: 789–804. https://doi.org/10.1007/s13280-013-0423-5
- Rabinowitz, A. (1990). Fire, dry dipterocarp forest, and the carnivore community in Hua Kha Khaeng Wildlife Sanctuary, Thailand. *Natural History Bulletin of the Siam Society* 38: 99–115.
- Remsen, J.V., Jr., M.M. Swan, S.W. Cardiff & K.V. Rosenberg (1991). The importance of the rice-growing region of South-Central Louisiana to winter populations of shorebirds, raptors, waders, and other birds. *Journal of Louisiana Ornithology* 1: 35–47.
- Robson, C. (2008). A Field Guide to the Birds of South-East Asia. New Holland Publishers, London, 544 pp.
- Round, P. (2002). A bright-green poisoned landscape. *Bird Conservation Society of Thailand Bulletin* 19: 13–16.
- Rutt, C.L., V. Jirinec, M. Cohn-Haft, W.F. Laurance & P.C. Stouffer (2019). Avian ecological succession in the Amazon: A long-term case study following experimental deforestation. *Ecology and Evolution* 9: 13850–13861. https://doi.org/10.1002/ece3.5822
- Smith, P.N., G.P. Cobb, C. Godard-Codding, D. Hoff, S.T. McMurry, T.R. Rainwater & K.D. Reynolds. (2007). Contaminant exposure in terrestrial vertebrates. *Environmental Pollution* 150: 41-64.
- Smythies, B.E. (1953). The Birds of Burma. 2<sup>nd</sup> Edition. Oliver & Boyd, London. 668 pp.

- Söderström, B., S. Kiema & R.S. Reid (2003). Intensified agricultural land-use and bird conservation in Burkina Faso. Agriculture, *Ecosystems, and Environment* 99: 113–124.
- Sotherton, N.F. (1998). Land use change and the decline of farmland wildlife: an appraisal of the set-aside approach. *Biological Conservation* 83: 259–268.
- Srinivasulu, B., C. Srinivasulu, V.V. Rao, C. Koteshwarulu & V. Nagulu (1997). Avian use of paddy agro-ecosystem. *Pavo* 35: 75–84.
- Stafford, J.D., R.M. Kaminski, K.J. Reinecke & S.W. Manley (2006). Waste rice for waterfowl in the Mississippi Alluvial Valley. *Journal of Wildlife Management* 70: 61–69.
- Stafford, J.D., R.M. Kaminski & K.J. Reinecke (2010). Avian foods, foraging and habitat conservation in world rice fields. *Waterbirds* 33 (Special Publication 1): 133–150. https://doi.org/10.1675/063.033. s110
- Sundar, K.S.G. & S. Subramanya (2010). Bird use of rice fields in the Indian Subcontinent. Waterbirds 33 (Special Publication 1): 44–70. https://doi.org/10.1675/063.033.s104
- Suarez-Rubio, M., Thein Aung, Sai Sein Lin Oo, Nay Myo Shwe, Nay Myo Hlaing, Kyaw Myo Naing, Tun Oo, Mie Mie Sein & S.C. Renner (2016). Nonbreeding bird communities along an urban-rural gradient of a tropical city in central Myanmar. *Tropical Conservation Science* 2016: 1–9. https://doi.org/10.1177/1940082916675961
- Terra, H. de. (1944). Component geographic factors of the natural regions of Burma. Annals Association of American Geographers 34: 67–96.
- Tews, J., U. Brose, U. Grimm, K. Tielbörger, M.C. Wichmann, M. Schwager & F. Jeltsch (2004). Animal species diversity driven by habitat heterogeneity/diversity: the importance of keystone structures. *Journal of Biogeography* 31: 79–92.
- Thet Zaw Naing, Naing Lin, S.G. Platt, K. Platt, Lay Lay Khaing, Thin Thin Yu, Khin Myo Myo, Me Me Soe, San San New & R.J. Tizard (2017). Birds of the Chindwin River and adjacent areas of the Chin and Naga Hills in western Myanmar. *Fortktail* 33: 64–76.
- Townsend, S.E., E.V. Pearlstine, F.J. Mazzotti & C.W. Deren (2006). Wading birds, shorebirds, and waterfowl in rice fields within the Everglades Agricultural Area. *Florida Field Naturalist* 34: 9–20.
- Valente, J.J., S.L. King & R.R. Wilson (2012). Summer use of rice fields by secretive marsh birds in the Mississippi Alluvial Valley of Northeastern Louisiana. *Southeastern Naturalist* 11: 423–436.
- Van der Weijden, W. (2010). Rice Fields, pp. 63–81. In: Van der Weijden, W., P. Terwan & A. Guldemond (eds.). Farmland Birds Across the World. Lynx Editions, Barcelona, Spain.
- Vanschoenwinkel, B., A. Waterkeyn, T. Nhiwatwa, T. Pinceel, E. Spooren, A. Geerts, B. Clegg & L. Brendock (2011). Passive external transport of freshwater invertebrates by elephants and other mud-wallowing mammals in an African savannah habitat. *Freshwater Biology* 56: 1606–1609. https://doi.org/10.1111/j.1365-2427.2011.02600.x
- Wharton, C.H. (1968). Man, fire and wild cattle in Southeast Asia. Proceedings of the Annual Tall Timbers Fire Ecology Conference 8: 7–167.
- Woinarski, J.C.Z. & H.F. Recher (1997). Impact and response: a review of the effects of fire on the Australian avifauna. *Pacific Conservation Biology* 3: 183–205.
- Wood, C., Y. Qiao, P. Li, P. Ding, B. Lu & Y. Xi (2010). Implications of rice agriculture for wild birds in China. *Waterbirds* 33 (Special Publication 1): 30–43. https://doi.org/10.1675/063.033.s103
- Yu, X.P., N.F. Liu, Y.M. Xi & B.Z. Lu (2006). Reproductive success of the Crested Ibis Nipponia nippon. Bird Conservation International 16: 325–343.

## Platt et al.

အကျဉ်းချပ်း ဆန်စပါးစိုက်ပျိုးရေး ဂေဟစနစ်များသည် ငှက်မျိုးစိတ်များ၏ အစားအသောက် နှင့် အသိုက် ဆောက်လုပ် မျိုးပွားခြင်းများအတွက် များစွာအထောက်အကူပြုပါသည်။ မြန်မာနိုင်ငံသည် ဆန်၊စပါးကို အဓိကစိုက်ပျိုးထုတ်လုပ်သော နိုင်ငံဖြစ်ပြီး ငှက်မျိုးစိတ်ကြွယ်ဝမှုများ၏ လေ့လာမှု စစ်တမ်းတစ်ခု၏ ရလဒ်များကို တင်ပြချင်ပါသည်။ လင်းဖါးကျေးရွာရှိ ဆန်၊စပါးစိုက်ခင်းသည် ၁၇.၅ ဟတ်တာ ကျယ်ဝန်၊ပြီး ဓာက်ခောက်မှုလံုပြီး တုပ်မျိုးစုပါးကို တင်ပြချင်ပါသည်။ လင်းဖါးကျေးရွာရှိ မိန်းဖလာ ဆန်၊ စပါးစိုက်ကွင်းများ၏ ငှက်မျိုးစိတ်ကြွယ်ဝမှုများ၏ လေ့လာမှု စစ်တမ်းတစ်ခု၏ ရလဒ်များကို တင်ပြချင်ပါသည်။ လင်းဖါးကျေးရွာရှိ ဆန်၊စပါးစိုက်ခင်းသည် ၁၇.၅ ဟတ်တာ ကျယ်ဝန်၊ပြီး ဓာတုဆေးဝါးများ (ဓါတ်မြေညြစာနှင့်ပိုးသတ်ဆေး) အသုံးပြုခြင်းမပြကဲ နှစ်နှင့် သီးနံတစ်မျိုး သာ စိုက်ပျိုးလျက်ရှိပါသည်။ ကျေးရွာပိုင်မြေများသည် ထမံသီတောရှိုင်းတိရစ္ဆာန် ဘောမဲ့တော ၏ ကြားခံနယ်နိမိတ်နှင့်ဆက်စက်လျက်ရှိပါသည်။ ငှက်သုတေသန ကွင်းဆင်းလုပ်ငန်းများကို ၂၀၁၃ ခုနစ်မှ ၂၀၂၀ ခုနစ်အထိ မိုးရာသီ နှင့် ပွင့်လင်းရာသီအချိန်များတွင် ဆောင်ရွက်ခံပါသည်။ ဆောင်းနိုငက်မျိုးစိတ် ၅၈ မျိုးကြိမ်နေပြာမြာကိုင်း၏ ဌာနေနင့က် နှင့် ဆောင်ခိုငက်မျိုးစိတ်များ၏ တက်လုပ်ဆေးသော အခိုးခြတ်က်နှင့်ကတာက် တင်နိုင်ခဲ့ပြီး ထိန်းသမ်းရေးအတွက် အရေးပါသော ငှက်မျိုးစိတ် ၁၀ မျိုးကွာတွက်လေသည် ကန်ရှိကျက်တားခိုးစိုက်မျိုးတတစ် တန်ရှိကများမှုမှာ လယ်ကွင်းများတွင် မျိုးလွာ၊ အသိကအဆက်လုပ်ခြင်းထက် အစားအစာ စားသုံးရာနေရာအဖြစ် အသုံးပြုမှု ပိုမိုများ၊ ပါသည်။ အောင်းခိုငက်မျိုးစိတ် ၁၀ မျိုးကို မတ်တမ်းတင်နိုင်ခဲ့ပါသည်။ ငက်မျိုးစိတ်များ တက်မျိုးစိတ်ကေကို ရမဲ့စစ်များကဲ့ ရမ်ကျေးစွာကရာမနေများတွင် မရာတစ်များဆုံ ရောက်မျိုးစိတ်ကျောက်သူသီသံရားများမှုမှာ လယ်တွင်းများတွင် မျိုးစိတာများ၏ အရေးကြီးသေားအားများခဲ့ရာအဖြစ် အသုံပြုမှု ပိုမိုများသည် ကိုမျိုးစိတ်များ၏ အရေးကြီးသော အားအစားအားစားချာအတွင် မရာကရာများ၊ အလွန်မများများမှာ နေမိုးများအတွင်း မီးစေကျားရာရှိ၊ မိုက်မျိုးတာကနေမ်များတွက်များတာကို မိတ်လုတာကနောကိုကံရားစတ်၊ လောကကာကာကာများစိုက်များတာ ဆနေမ်တာကို ကောကိုကာကောက်လေ၊ ရာများစာကာကာများအတွင်းများအတွင်း မီးစေကျားရာရှိလများ၊ အရောကီလာကာကာသာ အစာကသောကာမာကာမကာမကာအာရာများမှားများစာတာကမ္ကကမ္ဘာများတာကာမရာကျာရာရှိ၊ ကျားရာကျာရာများများရာကျားရာရှာ ကမာရေးရာနေနေများရားရားကာကနေနေများကရာ နေများမှာကောကနေမာများ

Author details: STEVEN G. PLATT is the Associate Conservation Herpetologist for Wildlife Conservation Society in Southeast Asia. He is responsible for herpetological conservation projects in Myanmar, Lao, PDR, and Cambodia. Conservation of endemic tortoises and freshwater turtles in Myanmar is a major focus of his work. MYo MIN WIN is the Manager of the Burmese Roofed Turtle Restoration Project for Wildlife Conservation Society-Myanmar Program. He oversees all aspects of the field project on the upper Chindwin River, including egg collection and incubation, head-starting, assurance colonies, and community-based conservation efforts. NAING LIN is the Wildlife Conservation Society-Myanmar Program. He oversees all aspects of the field up conservation initiative that focuses on the regions unique biodiversity. He is currently pursuing a graduate degree in Conservation Project Management at the University of Kent, UK. SWANN HTET NAING AUNG is a Field Research Officer with the Wildlife Conservation Society—Myanmar Program responsible for reintroduction of the critically endangered Burmese Star Tortoise at Shwe Settaw Wildlife Sanctuary. Swann is also involved in various other turtle conservation efforts, including the Burmese Roofed Turtle on the Chindwin River. ASHISH JOHN is a Community Conservation Management Advisor with the Wildlife Conservation Society - Cambodia Program. In this capacity he assists rural communities with developing and implementing conservation schemes linked to community-based natural resource management and ecotourism. He works primarily in Cambodia and Myanmar. THOMAS R. RAINWATER is a Research Scientist with the Tom Yawkey Wildlife Centery and Baruch Institute of Coastal Ecology and Forest Science of Clemson University in Georgetown, South Carolina, USA. His current research focuses on the ecology, ecotoxicology, and conservation of wild reptiles, birds, and mammals.

Author contributions: Steven G. Platt—Conceived and designed the study, conducted fieldwork, analyzed data, wrote the manuscript, and secured funding. Myo Min Win—Conducted fieldwork, and assisted with manuscript preparation. Naing Lin—Conducted fieldwork, assisted with manuscript preparation, and prepared the abstract translation. Swann Htet Naing Aung—Conducted fieldwork, prepared maps and figures, and assisted with manuscript preparation. Ashish John—Conducted fieldwork and assisted with manuscript preparation. Thomas R. Rainwater—Conceived and designed the study, analyzed data, prepared figures, and assisted with manuscript preparation. All authors reviewed and approved the final draft.



Journal of Threatened Taxa | www.threatenedtaxa.org | 26 June 2021 | 13(7): 18738–18751 ISSN 0974-7907 (Online) | ISSN 0974-7893 (Print) https://doi.org/10.11609/jott.6855.13.7.18738-18751 #6855 | Received 02 November 2020 | Final received 27 May 2021 | Finally accepted 08 June 2021

# Conservation status, feeding guilds, and diversity of birds in Daroji Sloth Bear Sanctuary, Karnataka, India

### M.N. Harisha<sup>1</sup>, K.S. Abdul Samad<sup>2</sup> & B.B. Hosetti<sup>3</sup>

<sup>1–3</sup> Department of Post Graduate Studies and Research in Wildlife and Management, Kuvempu University, Jnana Sahyadri, Shankaraghatta, Shivamogga, Karnataka 577451, India.

<sup>1</sup>harishwild@gmail.com (corresponding author), <sup>2</sup>samadkottur@gmail.com, <sup>3</sup>hosetti57@gmail.com

Abstract: The present study was carried out to investigate the importance of habitat quality for the diversity, distribution, and abundance of avifauna in Daroji Sloth Bear Sanctuary, Ballari District from February 2015 to January 2016. A total number of 189 species of birds, belonging to 62 families and 18 orders were recorded during the survey. A family-wise analysis showed that the families Accipitridae (12 species), followed by Muscicapidae (11 species), Ardeidae & Alaudidae (8 species each), and Cuculidae (7 species) dominated the avifauna of the region. The residential status of birds revealed that 74% (140 species) were resident, 23% (44 species) were winter, 2% (3 species) were summer and 1% (2 species) was passage migrant's species. The study resulted in the recording of fives globally Near Threatened category, viz, Painted Stork, Black-headed Ibis, Oriental Darter, River Tern, and Pallid Harrier; and two Vulnerable species, viz, Yellow-throated Bulbul and Woolly-necked Stork. The feeding guild analysis revealed that the insectivorous guild has the most number of recorded avian species (33%, 63 species), followed by carnivorous (31%, 58 species) and least by nectarivorous (1%, 2 species). This study provides baseline data for monitoring the avifauna in the sanctuary and demonstrates the importance of the area in bird conservation. The study also highlights the negative impact of anthropogenic activities as the main cause for the loss of diversity of both birds and their habitat and the urgent need to conserve this biodiversity-rich area with long-term monitoring programs.

Keywords: Avifaunal diversity, Ballari District, feeding guild, relative abundance, southern Deccan Plateau, threatened fauna, Yellowthroated Bulbul.

#### Editor: H. Byju, Coimbatore, Tamil Nadu, India.

Date of publication: 26 June 2021 (online & print)

**OPEN ACCESS** 

0

Citation: Harisha, M.N., K.S.A. Samad & B.B. Hosetti (2021). Conservation status, feeding guilds, and diversity of birds in Daroji Sloth Bear Sanctuary, Karnataka, India. Journal of Threatened Taxa 13(7): 18738–18751. https://doi.org/10.11609/jott.6855.13.7.18738-18751

Copyright: © Harisha et al. 2021. Creative Commons Attribution 4.0 International License. JoTT allows unrestricted use, reproduction, and distribution of this article in any medium by providing adequate credit to the author(s) and the source of publication.

Funding: None.

Competing interests: The authors declare no competing interests.

Author details: HARISHA. M.N, is serving as a guest faculty in the Department of Wildlife and Management, Kuvempu University, Shivamogga, Karnataka. He participated in curriculum development and various other community services. He advised more than 24 postgraduate students and published 22 articles in reputable journals. His areas of research interest include animal ecology, conservation biology, entomology and ornithology. K.S.A. SAMAD KOTTUR, currently working as a lecturer at the department of Pre-University Education, Kottur. He is a bird conservationist, freelance writer, wildlife activist and honorary president of North Karnataka Birders' Network (NKBN) and Society for Wildlife and Nature (SWaN), Hospet. He has authored 'Birds of Hampi' and 'Daroji-an ecological destination' and published more than 6 articles in reputed journals. B.B. HOSETTI is a retired professor in the department of Applied Zoology and Wildlife management, Kuvempu University. He conducted many researches in various fields, especially in wetland ecology, environmental pollution, biodiversity and entomology. He advised more than 22 PhD students and published more than 120 articles in reputed journals, and edited more than 12 books on biodiversity and wildlife conservation etc.

Author contributions: MNH involved in the design of the research, data collection, analysis and write up of the manuscript. ABS participated in survey, data collection and identification as well as write up of the manuscript. BBH contributed in supervision of data collection and manuscript preparation.

Acknowledgements: We are extremely grateful to all faculty members of the Department of Applied Zoology and Wildlife Management, for their support. We are grateful to the Ballari Department for granting permission to conduct the study in the Daroji Sloth Bear Sanctuary and for their gracious hospitality during the study period.



## INTRODUCTION

Birds are good indicators of the ecological status of any ecosystem (Bilgrami 1995). Ecologically; birds are of tremendous importance because of their key roles as pollinators and agents of seed dispersal (Nason 1992; Bibi & Ali 2013). Changes in their population, behavior patterns, and reproductive ability have been used mostly to examine the long-term effects of habitat fragmentation (Harisha & Hosetti 2009). Given the significance of birds for conservation planning and environmental assessments, there is a need for a better ecological understanding of the role of bird diversity patterns and community structure in conservation decision-making (Kati & Sekercioglu 2006).

Forests attract a significant number of birds because they provide suitable habitats for most birds, especially those birds associated with vegetation, and for most, the existence of trees is a vital component of their life cycle. The birds' level of interest in various forests depends on the age of the stand. The composition of bird species is highly related to the vegetation structure of forests (Robertson & Hackwell 1995). The habitat type and structural complexity influence species diversity and the inter-relationship between vegetation and avian population (MacArthur & MacArthur 1961).

Approximately, 9,990 bird species are recorded on our planet and the Indian subcontinent is home to 1,263 bird species (Praveen et al. 2016a), constituting about 12% of the world avifauna. Of these, approximately 531 species of birds have been reported from Karnataka. Due to geographical variation, the Deccan Plateau region of India possesses great diversity in agricultural as well as wild floral and faunal diversity. Therefore, understanding the diversity and structure of bird communities is essential to delineate the importance of regional or local landscapes for avian conservation (Kattan & Franco 2004).

Very few avifaunal works have been done in Daroji Sloth Bear Sanctuary (DSBS). Previously, Neginhal et al. (2003) reported 90 species of birds. Later, Harisha (2013) recorded 135 bird species belonging to 43 families under 16 orders from 2009 to 2012. Except for these earlier reports, no detailed long-term studies have been made on the biodiversity of birds in the study area. In this context, the present study was undertaken to highlight the status, composition, feeding guilds, and diversity of birds of DSBS, Ballari District, Karnataka.

## MATERIALS AND METHODS

#### **Study Area**

Daroji Sloth Bear Sanctuary is located between Hospet and Sandur Taluk of Ballari District of Karnataka and is spread over 82.72 km<sup>2</sup> (Figure 1). It is about 50 km from Ballari and about 15 km from the World Heritage Site Hampi. In October 1994, the Government of Karnataka declared 5587.30 ha of the Bilikallu Forest Reserve as Daroji Sloth Bear Sanctuary. After 15 years, in October 2009, the government added 2685.50 ha of the Bukkasagara Forest Reserve to the sanctuary. This resulted in the overall area increasing from 5587.3 ha to 8272.8 ha. It lies between 15.269°N and 76.571°E with an average elevation of 521 m, temperature of 20-46°C & annual rainfall of 450-500 mm. It is a strewn hillock that stretches between Daroji of Sandur Taluk and Ramasagar of Hospet taluk in Ballari District (Image 1, 2). The sanctuary has rich floral and faunal diversity. The flora of this sanctuary is primarily dry deciduous scrub and southern thorn forests. The typical species of scrub jungle, Grewia damine is found to be the most abundant species of the plant followed by Senegalia catechu and Albizia amara in the habitat. It has a very stable population of Sloth Bears and they reside in the numerous caves found in the hillocks within the sanctuary. Leopards, monitor lizards, mongoose, pangolins, and Star Tortoises are some of the other animals that abound in the sanctuary.

#### Sampling method

A study on avifaunal diversity was carried out from February 2015 to January 2016. The line transect method was used, as the habitat of the study area was of open type (Sutherland et al. 2005). Six line transects were set up, which were approximately 500m in length and 20-30 meters in width. The transect line was walked at a constant pace for approximately 30 minutes. Twelve field visits (1 visit per month) were conducted observing the status and diversity of birds. The field surveys were conducted in the morning (0600-1000 h) and the evening (1600–1900 h), depending on the season when birds were most active. Birds were observed using the Olympus binoculars (10x50), and were identified with the help of field guides (Ali & Ripley 1983; Grimmett et al. 2011) and were given standardized common and scientific names (Praveen et al. 2016b). The residential status of the birds was worked out and birds are grouped under different categories like resident, summer, passage, and winter migrants or visitors depending on their timing and duration of occurrence (Grimmett et

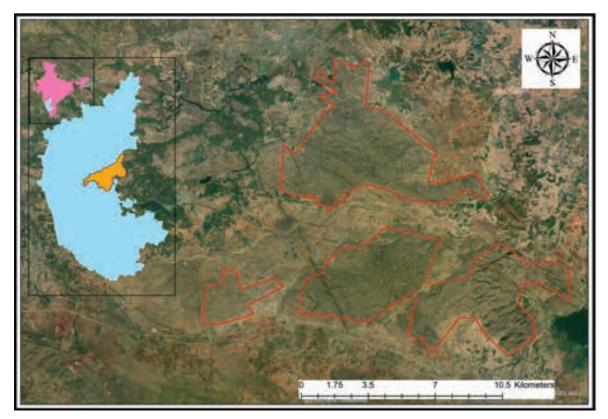


Figure 1. Daroji Sloth Bear Sanctuary, Ballari District, Karnataka.



Image 1. Study area during dry seasons. © M.N. Harisha



Image 2. Study area during wet seasons. © M.N. Harisha

al. 2011). The International Union for the Conservation of Nature (IUCN) Red List status was additionally used to compare the local status with the global status. During the surveys, other information or threats to bird conservation were noted. The data recorded in each survey were kept separate, and later analyzed for relative abundance based on the frequency of bird sightings and are categorized, as very common (Vc) sighted >10 times; common (Co) sighted 7–9 times; uncommon (Uc) sighted 3–6 times; rare (Ra) sighted 1–2 times (MacKinnon & Phillipps 1993). Feeding guilds were classified based on direct observations and available literature (Ali & Ripley 1987). The relative diversity (RDI) of families was calculated adopting the following formula (Torre-Cuadros et al. 2007):

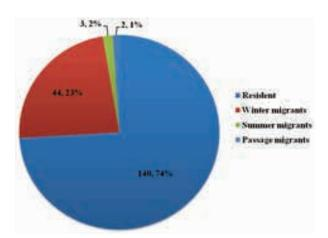
## **RESULTS AND DISCUSSION**

## Avian diversity

A total of 189 species of birds belonging to 62 families under 18 orders were recorded from DSBS. Nonpasserine birds dominated the diversity with 98 species (52%) compared to passerine birds (91 species, 48%) (Table1). The present investigation revealed that out of 62 families, Accipitridae dominated the study area with maximum number of species and RDI value, i.e., 12 species (RDI= 6.45%), followed by Muscicapidae with 11 species (RDI= 5.91%), Ardeidae and Alaudidae with 8 species (RDI= 4.30%) each, Cuculidae with seven species (RDI= 3.76%), Phasianidae, Scolopacidae, Cisticolidae with six species (RDI= 3.23%) each, Anatidae, Columbidae, Motacillidae, Hirundinidae, Sturnidae, Rallidae with five species (RDI= 2.69%) each, Laniidae, Estrildidae, Pycnonotidae, Leiothrichidae with four species (RDI= 2.15%) each, Ciconiidae, Phalacrocoracidae, Charadriidae, Strigidae, Picidae, Alcedinidae, Corvidae, Emberizidae, Acrocephalidae, Phylloscopidae with three species (RDI= 1.61%) each, Pteroclidae, Apodidae, Threskiornithidae, Jacanidae, Meropidae, Falconidae, Psittaculidae, Campephagidae, Dicruridae, Dicaeidae, Nectariniidae, Ploceidae, Passeridae, Sylviidae with two species (Rdi=1.08%), Podicipitidae, Caprimulgidae, Anhingidae, Burhinidae, Recurvirostridae, Turnicidae, Laridae, Tytonidae, Bucerotidae, Upupidae, Ramphastidae, Coraciidae, Pittidae, Oriolidae, Vangidae, Aegithinidae, Monarchidae, Paridae, Zosteropidae, Timaliidae with one species (RDI= 0.54) each respectively (Table 2). A similar pattern of dominance of Accipitridae was observed by different authors from different protected areas in India, i.e., from Araku Valley of Ananthagiri Hills of the Eastern Ghats in Visakhapatnam, Andhra Pradesh (Kumar et al. 2010), a scrub forest of Sri Lankamalleswara Wildlife Sanctuary, Andhra Pradesh (Mali et al. 2017), Tamhini Wildlife Sanctuary, the northern Western Ghats, Maharashtra (Vinayak & Mali 2018), and Bhimbandh Wildlife Sanctuary, Bihar (Khan & Pant 2017).

# Avian community structure as per residential status and relative abundance

The analysis of data on the residential status revealed that out of 189 species, 140 (74%) were resident, 44 (23%) winter, 3 (2%) summer, and 2 (1%) passage migrants respectively (Figure 2). The occurrence of a significant number of winter migrant species can be attributed partly to the study area being on the Central Asian Flyway and serving as a wintering and stopover site for migratory birds that breed in the Palearctic region



Harisha et al.

effe

Figure 2. Residential status (%) of birds at Daroji Sloth Bear Sanctuary.

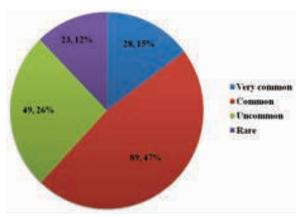


Figure 3. Relative abundance (%) of birds at Daroji Sloth Bear Sanctuary.

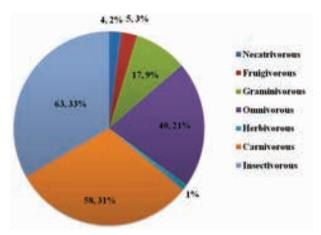


Figure 4. Feeding guilds (%) of birds at Daroji Sloth Bear Sanctuary.

(Kumar et al. 2016). The spatio-temporal distribution and relative abundance of avifauna in any given habitat are determined based on the quality and quantity of food available as the major factor (Wiens 1989; Ma et

## Birds in Daroji Sloth Bear Sanctuary

] 👘 🖅

## Table 1. Systematic list and status of Birds in Daroji Sloth Bear Sanctuary, Karnataka.

	Common name	Scientific name	Feeding guilds	Residential status	Relative abundance	IUCN	WPA
	Order: Anseriformes						
	Family: Anatidae						
1	Lesser Whistling Duck	Dendrocygna javanica Horsfield, 1821	0	R	Co	LC	Sch. IV
2	Garganey	Spatula querquedula Linnaeus, 1758	н	Wm	Ra	LC	Sch. IV
3	Northern Shoveler	Spatula clypeata Linnaeus, 1758	с	Wm	Ra	LC	Sch. IV
4	Indian Spot-billed Duck	Anas poecilorhyncha J.R. Forster, 1781	н	R	Co	LC	Sch. IV
5	Northern Pintail	Anas acuta Linnaeus, 1758	с	Wm	Ra	LC	Sch. IV
	Order: Galliformes						
	Family: Phasianidae						
6	Rain Quail	Coturnix coromandelica J.F. Gmelin, 1789	G	R	Co	LC	Sch. IV
7	Jungle Bush Quail	Perdicula asiatica Latham, 1790	G	R	Vc	LC	Sch. IV
8	Rock Bush Quail	Perdicula argoondah Sykes, 1832	G	R	Vc	LC	Sch. IV
9	Grey Francolin	Francolinus pondicerianus J.F. Gmelin, 1789	G	R	Vc	LC	Sch. IV
10	Painted Spurfowl	Galloperdix lunulata Valenciennes, 1825	0	R	Vc	LC	Sch. IV
11	Indian Peafowl	Pavo cristatus Linnaeus, 1758	0	R	Vc	LC	Sch. I
	Order: Phoenicopteriformes						
	Family: Podicipitidae						
12	Little Grebe	Tachybaptus ruficollis Pallas, 1764	С	R	Со	LC	Sch. IV
	Order: Columbiformes						
	Family: Columbidae						
13	Rock Pigeon	Columba livia J.F. Gmelin, 1789	G	R	Vc	LC	Sch. IV
14	Spotted Dove	Streptopelia chinensis Scopoli, 1786	G	R	Vc		Sch. IV
15	Eurasian Collared Dove	Streptopelia decaocto Frivaldszky, 1838	G	R	Vc		Sch. IV
16	Laughing Dove	Streptopelia senegalensis Linnaeus, 1766	G	R	Vc		Sch. IV
17	Red Collared Dove	Streptopelia tranquebarica Hermann, 1804	G	R	Со		Sch. IV
	Order: Pterocliformes						001111
	Family: Pteroclidae						
18	Chestnut-bellied Sandgrouse	Pterocles exustus Temminck, 1825	G	R	Со	IC	Sch. IV
19	Painted Sandgrouse	Pterocles indicus J.F. Gmelin, 1789	G	R	Co	aLC <td>Sch. IV</td>	Sch. IV
15	Order: Caprimulgiformes						561.17
	Family: Caprimulgidae						
20	Indian Nightjar	Caprimulgus asiaticus Latham, 1790	1	R	UC	10	Sch. IV
20	Family: Apodidae	Cupriniugus asiaticus Latitatii, 1790	1	n.			3011.17
21	Indian House Swift	Apus affinis J.E. Gray, 1830	1	R	VC	10	Sch. IV
							Sch. IV
22	Asian Palm Swift	Cypsiurus balasiensis J.E. Gray, 1829	1	R	Co		Sch. IV
	Order: Cuculiformes						
	Family: Cuculidae						
23	Asian Koel	Eudynamys scolopaceus Linnaeus, 1758	F	R	Co		Sch. IV
24	Greater Coucal	Centropus sinensis Stephens, 1815	0	R	Co		Sch. IV
25	Blue-faced Malkoha	Phaenicophaeus viridirostris Jerdon, 1840	0	R	Co		Sch. IV
26	Common Hawk Cuckoo	Hierococcyx varius Vahl, 1797	I	R	Co		Sch. IV
27	Sirkeer Malkoha	Taccocua leschenaultia Lesson, 1830	I	R	Uc	LC	Sch. IV
28	Crested Pied Cuckoo	Clamator jacobinus Boddaert, 1783	1	Sm			Sch. IV

## Birds in Daroji Sloth Bear Sanctuary

Harisha et al.	. J 💼 T.T

	Common name	Scientific name	Feeding guilds	Residential status	Relative abundance	IUCN	WPA
	Order: Gruiformes						
	Family: Rallidae						
30	Common Coot	Fulica atra Linnaeus, 1758	0	R	Co	LC	Sch. IV
31	White-breasted Waterhen	Amaurornis phoenicurus Pennant, 1769	0	R	Co	LC	Sch. IV
32	Slaty-breasted Rail	Lewinia striata Linnaeus, 1766	0	R	Uc	LC	Sch. IV
33	Brown Crake	Zapornia akool Sykes, 1832	0	R	Co	LC	Sch. IV
34	Purple Swamphen	Porphyrio porphyrio Linnaeus, 1758	0	R	Co	LC	Sch. IV
	Order: Pelecaniformes						
	Family: Ciconiidae						
35	Painted Stork	Mycteria leucocephala Pennant, 1769	С	R	Ra	NT	Sch. IV
36	Woolly-necked Stork	Ciconia episcopus Boddaert, 1783	с	R	Co	VU	Sch. IV
37	Asian Openbill	Anastomus oscitans Boddaert, 1783	с	R	Co	LC	Sch. IV
	Family: Ardeidae						
38	Little Egret	Egretta garzetta Linnaeus, 1766	с	R	Vc	LC	Sch. IV
39	Intermediate Egret	Ardea intermedia Wagler, 1829	с	R	Co	LC	Sch. IV
40	Cattle Egret	Bubulcus ibis Linnaeus, 1758	с	R	Vc	LC	Sch. IV
41	Great Egret	Ardea alba Linnaeus, 1758	С	R	Co	LC	Sch. IV
42	Indian Pond Heron	Ardeola grayii Sykes, 1832	С	R	Vc	LC	Sch. IV
43	Striated Heron	Butorides striata Linnaeus, 1758	с	R	Co	LC	Sch. IV
44	Grey Heron	Ardea cinerea Linnaeus, 1758	с	Pm	Со	LC	Sch. IV
45	Purple Heron	Ardea purpurea Linnaeus, 1766	с	R	Со	LC	Sch. IV
	Family: Threskiornithidae						
46	Black-headed Ibis	Threskiornis melanocephalus Latham, 1790	с	R	Со	NT	Sch. IV
47	Indian Black Ibis	Pseudibis papillosa Temminck, 1824	С	R	Co	LC	Sch. IV
	Family: Phalacrocoracidae						
48	Little Cormorant	Microcarbo niger Vieillot, 1817	с	R	Co	LC	Sch. IV
49	Indian Cormorant	Phalacrocorax fuscicollis Stephens, 1826	С	R	Co	LC	Sch. IV
50	Great Cormorant	Phalacrocorax carbo Linnaeus, 1758	с	R	Co	LC	Sch. IV
	Family: Anhingidae						
51	Oriental Darter	Anhinga melanogaster Pennant, 1769	с	R	Co	NT	Sch. IV
51	Order: Charadriiformes						
	Family: Burhinidae						
52	Indian Thick-knee	Burhinus oedicnemus Linnaeus, 1758	с	R	Uc	LC	Sch. IV
52	Family: Charadriidae						5011.11
53	Yellow-wattled Lapwing	Vanellus malabaricus Boddaert, 1783	с	R	Uc	LC	Sch. IV
54	Red-wattled Lapwing	Vanellus indicus Boddaert, 1783	c	R	Co	LC	Sch. IV
55	Little Ringed Plover	Charadrius dubius Scopoli, 1786	c	Wm	Uc	LC	Sch. IV
55	Family: Recurvirostridae		C				501.10
56	Black-winged Stilt	Himantopus himantopus Linnaeus, 1758	с	Wm	Uc	LC	Sch. IV
30	-	Himantopus Himantopus Linnaeus, 1758		VVIII			3CH. IV
57	Family: Jacanidae	Metonidius indicus Latham 1700	с	R	Co	LC	Sch. IV
	Bronze-winged Jacana	Metopidius indicus Latham, 1790	c c				
58	Pheasant-tailed jacana	Hydrophasianus chirurgus Scopoli, 1786		R	Co	LC	Sch. IV
50	Family: Scolopacidae						C.1
59	Little Stint	Calidris minuta Leisler, 1812	С	Wm	Uc	LC	Sch. IV
60	Wood Sandpiper	Tringa glareola Linnaeus, 1758	С	Wm	Uc	LC	Sch. IV



# J Birds in Daroji Sloth Bear Sanctuary

	Common name	Scientific name	Feeding guilds	Residential status	Relative abundance	IUCN	WPA
62	Common Sandpiper	Actitis hypoleucos Linnaeus, 1758	с	Wm	Uc	LC	Sch. IV
63	Marsh Sandpiper	Tringa stagnatilis Bechstein, 1803	С	Wm	Uc	LC	Sch. IV
64	Green Sandpiper	Tringa ochropus Linnaeus, 1758	С	Wm	Uc	LC	Sch. IV
	Family: Turnicidae						
65	Barred Buttonquail	Turnix suscitator J.F. Gmelin, 1789	С	R	Co	LC	Sch. IV
	Family: Laridae						
66	River Tern	Sterna aurantia J.E. Gray, 1831	С	R	Co	NT	Sch. IV
	Order: Accipitriformes						
	Family: Accipitridae						
67	Oriental Honey Buzzard	Pernis ptilorhynchus Temminck, 1821	С	R	Uc	LC	Sch. I
68	Black-winged Kite	Elanus caeruleus Desfontaines, 1789	С	R	Co	LC	Sch. I
69	Short-toed Snake Eagle	Circaetus gallicus J.F. Gmelin, 1788	С	R	Uc	LC	Sch. I
70	Shikra	Accipiter badius J.F. Gmelin, 1788	С	R	Co	LC	Sch. I
71	Black Eagle	Ictinaetus malaiensis Temminck, 1822	С	R	Uc	LC	Sch. I
72	Booted Eagle	Hieraaetus pennatus J.F. Gmelin, 1788	с	Wm	Uc	LC	Sch. I
73	Bonelli's Eagle	Aquila fasciata vieillot, 1822	С	R	Co	LC	Sch. I
74	Pallid Harrier	Circus macrourus S.G. Gmelin, 1770	С	Wm	Ra	NT	Sch. I
75	Western Marsh Harrier	Circus aeruginosus Linnaeus, 1758	С	Wm	Uc	LC	Sch. I
76	Montagu's Harrier	Circus pygargus Linnaeus, 1758	С	Wm	Ra	LC	Sch. I
77	Black Kite	Milvus migrans Boddaert, 1783	С	R	Co	LC	Sch. I
78	Brahminy Kite	Haliastur Indus Boddaert, 1783	С	R	Co	LC	Sch. I
	Order: Strigiformes					LC	
	Family: Tytonidae						
79	Barn Owl	Tyto alba Scopoli, 1769	С	R	Со	LC	Sch. IV
	Family: Strigidae						
80	Indian Eagle Owl	Bubo bengalensis Franklin, 1831	С	R	Co	LC	Sch. IV
81	Brown Fish Owl	Ketupa zeylonensis J.F. Gmelin, 1788	С	R	Co	LC	Sch. IV
82	Spotted Owlet	Athene brama Temminck, 1821	С	R	Co	LC	Sch. IV
	Order: Bucerotiformes						
	Family: Bucerotidae						
83	Indian Grey Hornbill	Ocyceros birostris Scopoli, 1786	F	R	Uc	LC	Sch. I
	Family: Upupidae						
84	Common Hoopoe	Upupa epops Linnaeus, 1758	1	R	Co	LC	Sch. IV
	Order: Piciformes						
	Family: Picidae						
85	Eurasian Wryneck	Jynx torquilla Linnaeus, 1758	1	Wm	Ra	LC	Sch. IV
86	Yellow-crowned Woodpecker	Dendrocopos mahrattensis Latham, 1801	1	R	Со	LC	Sch. IV
87	Lesser Golden-blacked Woodpecker	Dinopium benghalense Linnaeus, 1758	I	R	Со	LC	Sch. IV
	Family: Ramphastidae						
88	Coppersmith Barbet	Psilopogon haemacephalus Muller, 1776	F	R	Co	LC	Sch. IV
	Order: Coraciiformes						
	Family: Meropidae						
89	Green Bee-eater	Merops orientalis Latham, 1801	1	R	Vc	LC	Sch. IV
90	Blue-tailed Bee-eater	Merops philippinus Linnaeus, 1767	1	Wm	Uc	LC	Sch. IV
	Family: Coraciidae						
91	Indian Roller	Coracias benghalensis Linnaeus, 1758	С	R	Со	LC	Sch. IV

## Birds in Daroji Sloth Bear Sanctuary

Ha	ric	ha	ot.	21

I 👘 TT

	Common name	Scientific name	Feeding guilds	Residential status	Relative abundance	IUCN	WPA
	Family: Alcedinidae						
92	Common Kingfisher	Alcedo atthis Linnaeus, 1758	С	R	Co	LC	Sch. IV
93	White-throated Kingfisher	Halcyon smyrnensis Linnaeus, 1758	С	R	Co	LC	Sch. IV
94	Pied Kingfisher	Ceryle rudis Linnaeus, 1758	С	R	Co	LC	Sch. IV
	Order: Falconiformes						
	Family: Falconidae						
95	Common Kestrel	Falco tinnunculus Linnaeus, 1758	С	Wm	Uc	LC	Sch. IV
96	Peregrine Falcon	Falco peregrinus Tunstall, 1771	с	Wm	Uc	LC	Sch. I
	Order: Psittaciformes						
	Family: Psittaculidae						
97	Rose-ringed Parakeet	Psittacula krameri Scopoli, 1769	F	R	Vc	LC	Sch. IV
98	Plum-headed Parakeet	Psittacula cyanocephala Linnaeus, 1766	F	R	Uc	LC	Sch. IV
	Order: Passeriformes						
	Family: Pittidae						
99	Indian Pitta	Pitta brachyuran Linnaeus, 1766	I	Sm	Ra	LC	Sch. IV
	Family: Campephagidae						
100	Black-headed Cuckooshrike	Lalage melanoptera Ruppell, 1839	I	R	Uc	LC	Sch. IV
101	Small Minivet	Pericrocotus cinnamomeus Linnaeus, 1766	I	R	Uc	LC	Sch. IV
	Family: Oriolidae						
102	Indian Golden Oriole	Oriolus kundoo Sykes, 1832	0	Sm	Co	LC	Sch. IV
	Family: Vangidae						
103	Common Woodshrike	Tephrodornis pondicerianus J.F. Gmelin, 1789	I	R	Co	LC	Sch. IV
	Family: Aegithinidae						
104	Common lora	Aegithina tiphia Linnaeus, 1758	I	R	Co	LC	Sch. IV
	Family: Dicruridae						
105	Black Drongo	Dicrurus macrocercus Vieillot, 1817	0	R	Co	LC	Sch. IV
106	White-bellied Drongo	Dicrurus caerulescens Linnaeus, 1758	0	R	Uc	LC	Sch. IV
107	Ashy Drongo	Dicrurus leucophaeus Vieillot, 1817	0	Wm	Uc	LC	Sch. IV
	Family: Laniidae						
108	Brown Shrike	Lanius cristatus Linnaeus, 1758	I	Wm	Uc	LC	Sch. IV
109	Long-tailed Shrike	Lanius schach Linnaeus, 1758	I	R	Co	LC	Sch. IV
110	Bay-backed Shrike	Lanius vittaus Valenciennes, 1826	I	R	Co	LC	Sch. IV
111	Southern Grey Shrike	Lanius excubitor Linnaeus, 1758	с	R	Co	LC	Sch. IV
	Family: Corvidae						
112	Rufous Treepie	Dendrocitta vagabunda Latham, 1790	0	R	Co	LC	Sch. IV
113	House Crow	Corvus splendens Vieillot, 1817	0	R	Co	LC	Sch. IV
114	Jungle Crow	Corvus macrorhynchos Wagler, 1827	0	R	Co	LC	Sch. IV
	Family: Monarchidae						
115	Indian Paradise Flycatcher	Terpsiphone paradise Linnaeus, 1758	I	R	Co	LC	Sch. IV
	Family: Dicaeidae						
116	Pale-billed Flowerpecker	Dicaeum erythrorynchos Latham, 1790	N	R	Со	LC	Sch. IV
117	Thick-billed Flowerpecker	Dicaeum agile Tickell, 1833	N	R	Co	LC	Sch. IV
	Family: Nectariniidae						
118	Purple-rumped Sunbird	Leptocoma zeylonica Linnaeus, 1766	N	R	Vc	LC	Sch. IV
119	Purple Sunbird	Cinnyris asiaticus Latham, 1790	N	R	Vc	LC	Sch. IV

# J Birds in Daroji Sloth Bear Sanctuary

	Common name	Scientific name	Feeding guilds	Residential status	Relative abundance	IUCN	WPA
	Family: Ploceidae						
120	Baya Weaver	Ploceus philippinus Linnaeus, 1766	G	R	Vc	LC	Sch. IV
121	Streaked Weaver	Ploceus manyar Horsfield, 1821	G	R	Uc	LC	Sch. IV
	Family: Estrildidae						
122	Red Avadavat	Amandava amandava Linnaeus, 1758	G	R	Uc	LC	Sch. IV
123	Indian Silverbill	Euodice malabarica Linnaeus, 1758	G	R	Vc	LC	Sch. IV
124	Black-headed Munia	Lonchura Malacca Linnaeus, 1766	G	R	Co	LC	Sch. IV
125	Scaly-breasted Munia	Lonchura punctulata Linnaeus, 1758	G	R	Vc	LC	Sch. IV
	Family: Passeridae						
126	House Sparrow	Passer domesticus Linnaeus, 1758	0	R	Vc	LC	Sch. IV
127	Yellow-throated Sparrow	Gymnoris xanthocollis E. Burton, 1838	0	R	Uc	LC	Sch. IV
	Family: Motacillidae						
128	White-browed Wagtail	Motacilla maderaspatensis J.F. Gmelin, 1789	I	R	Co	LC	Sch. IV
129	Western Yellow Wagtail	Motacilla flava Linnaeus, 1758	I	Wm	Uc	LC	Sch. IV
130	Grey Wagtail	Motacilla cinerea Tunstall, 1771	I	Wm	Uc	LC	Sch. IV
131	White Wagtail	Motacilla alba Linnaeus, 1758	I	Wm	Uc	LC	Sch. IV
132	Paddyfield Pipit	Anthus rufulus Vieillot, 1818	1	R	Uc	LC	Sch. IV
	Family: Emberizidae						
133	Red-headed Bunting	Granativora bruniceps von Brandt, 1841	I	Wm	Ra	LC	Sch. IV
134	Black-headed Bunting	Granativora melanocephala Scopoli, 1769	I	Wm	Ra	LC	Sch. IV
135	Grey-necked Bunting	Emberiza buchanani Blyth, 1845	1	Wm	Ra	LC	Sch. IV
	Family: Paridae						
136	Cinereous (Great) Tit	Parus cinereus Vieillot, 1818	1	R	Co	LC	Sch. IV
	Family: Alaudidae						
137	Ashy-crowned Sparrow Lark	Eremopterix grisea Scopoli, 1786	1	R	Vc	LC	Sch. IV
138	Singing Bushlark	Mirafra cantillans Blyth, 1845	0	R	Co	LC	Sch. IV
139	Sykes's Lark	Galerida deva Sykes, 1832	0	R	Co	LC	Sch. IV
140	Crested Lark	Galerida cristata Linnaeus, 1758	0	R	Co	LC	Sch. IV
141	Jerdon's Bushlark	Mirafra affinis Blyth, 1845	0	R	Co	LC	Sch. IV
142	Oriental Skylark	Alauda gulgula Franklin, 1831	0	Wm	Uc	LC	Sch. IV
143	Indian Bushlark	Mirafra erythroptera Blyth, 1845	0	R	Co	LC	Sch. IV
144	Rufous-tailed Finch Lark	Ammomanes phoenicura Franklin, 1831	0	R	Co	LC	Sch. IV
	Family: Cisticolidae						
145	Zitting Cisticola	Cisticola juncidis Rafinesque, 1810	1	R	Uc	LC	Sch. IV
146	Grey-breasted Prinia	Prinia hodgsonii Blyth, 1844	1	R	Co	LC	Sch. IV
147	Ashy Prinia	Prinia socialis Sykes, 1832	1	R	Co	LC	Sch. IV
148	Plain Prinia	Prinia inornata Sykes, 1832	1	R	Co	LC	Sch. IV
149	Jungle Prinia	Prinia sylvatica Jerdon, 1840	1	R	Co	LC	Sch. IV
150	Common Tailorbird	Orthotomus sutorius Pennant, 1769	1	R	Со	LC	Sch. IV
	Family: Acrocephalidae						
151	Blyth's Reed Warbler	Acrocephalus dumetorum Blyth, 1849	1	Wm	Ra	LC	Sch. IV
152	Clamorous Reed Warbler	Acrocephalus stentoreus Hemprich & Ehrenberg, 1833	1	R	Ra	LC	Sch. IV
153	Booted Warbler	Iduna caligata M.H.C. Lichtenstein, 1823	1	Wm	Ra	LC	Sch. IV
	Family: Hirundinidae						
154	Dusky Crag Martin	Ptyonoprogne concolor Sykes, 1832	1	R	Vc	LC	Sch. IV

#### Birds in Daroji Sloth Bear Sanctuary

	Common name	Scientific name	Feeding guilds	Residential status	Relative abundance	IUCN	WPA
155	Barn Swallow	Hirundo rustica Linnaeus, 1758	I	Wm	Ra	LC	Sch. IV
156	Wire-tailed Swallow	Hirundo smithii Leach, 1818	I	R	Со	LC	Sch. IV
157	Red-rumped Swallow	Cecropis daurica Laxmann, 1769	I	R	Ra	LC	Sch. IV
158	Streak-throated Swallow	Petrochelidon fluvicola Blyth, 1855	I	R	Ra	LC	Sch. IV
	Family: Pycnonotidae						
159	Red-whiskered Bulbul	Pycnonotus jucosus Linnaeus, 1758	0	R	Vc	LC	Sch. IV
160	Red-vented Bulbul	Pycnonotus cafer Linnaeus, 1766	0	R	Vc	LC	Sch. IV
161	White-browed Bulbul	Pycnonotus luteolus Lesson, 1841	0	R	Co	LC	Sch. IV
162	Yellow-throated Bulbul	Pycnonotus xantholaemus Jerdon, 1845	0	R	Uc	VU	Sch. IV
	Family: Phylloscopidae						
163	Greenish Leaf Warbler	Seicercus trochiloides Sundevall, 1837	I	Wm	Ra	LC	Sch. IV
164	Tickell's leaf warbler	Phylloscopus affinis Tickell, 1833	1	Wm	Ra	LC	Sch. IV
165	Green Leaf Warbler	Seicercus nitidus Blyth, 1843	1	Pm	Ra	LC	Sch. IV
	Family: Sylviidae						
166	Yellow-eyed Babbler	Chrysomma sinense J.F. Gmelin, 1789	1	R	Со	LC	Sch. IV
167	Hume's (Lesser) Whitethroat	Curruca curruca Linnaeus, 1758	1	Wm	Ra	LC	Sch. IV
	Family Zosteropidae						
168	Oriental White-eye	Zosterops palpebrosus Temminck, 1824	I	R	Uc	LC	Sch. IV
	Family: Timaliidae						
169	Tawny-bellied babbler	Dumetia hyperythra Franklin, 1831	0	R	Uc	LC	Sch. IV
	Family: Leiothrichidae						
170	Common Babbler	Argya caudata Dumont, 1823	0	R	Со	LC	Sch. IV
171	Jungle Babbler	Turdoides striata Dumont, 1823	0	R	Vc	LC	Sch. IV
172	Large Grey Babbler	Argya malcolmi Sykes, 1832	0	R	Vc	LC	Sch. IV
173	Yellow-billed Babbler	Turdoides affinis Jerdon, 1845	0	R	Vc	LC	Sch. IV
	Family: Sturnidae						
174	Chestnut-tailed Starling	Sturnia malabarica J.F. Gmelin, 1789	0	Wm	Uc	LC	Sch. IV
175	Brahminy Starling	Sturnia pagodarum J.F. Gmelin, 1789	0	R	Со	LC	Sch. IV
176	Common Myna	Acridotheres tristis Linnaeus, 1766	0	R	Co	LC	Sch. IV
177	Jungle Myna	Acridotheres fuscus Wagler, 1827	0	R	Co	LC	Sch. IV
178	Rosy Starling	Pastor roseus Linnaeus, 1758	0	Wm	Uc	LC	Sch. IV
	Family: Muscicapidae						
179	Bluethroat	Luscinia svecica Linnaeus, 1758	I	Wm	Ra	LC	Sch. IV
180	Indian Robin	Saxicoloides fulicatus Linnaeus, 1766	1	R	Со	LC	Sch. IV
181	Oriental Magpie Robin	Copsychus saularis Linnaeus, 1758	1	R	Со	LC	Sch. IV
182	Asian Brown Flycatcher	Muscicapa dauurica Pallas, 1811	1	Wm	Ra	LC	Sch. IV
183	Tickell's Blue Flycatcher	Cyornis tickelliae Blyth, 1843	1	R	Со	LC	Sch. IV
184	Verditer Flycatcher	Eumyias thalassinus Swainson, 1838	1	Wm	Uc	LC	Sch. IV
185	Red-breasted Flycatcher	Ficedula parva Bechstein, 1792	1	Wm	Uc	LC	Sch. IV
186	Black Redstart	Phoenicurus ochruros S.G. Gmelin, 1774	1	Wm	Uc	LC	Sch. IV
187	Blue Rock Thrush	Monticola solitarius Linnaeus, 1758	1	Wm	Uc	LC	Sch. IV
188	Pied Bushchat	Saxicola caprata Linnaeus, 1766	1	R	Co	LC	Sch. IV
189	Siberian Stonechat	Saxicola maurus Pallas, 1773	1	Wm	Uc	LC	Sch. IV

IUCN Red List categories: LC—Least Concern | NT—Near Threatened | VU—Vulnerable | WPA Schedules (I, II, III, IV) as per Indian Wildlife (Protection) Act, 1972 | Residential Status: R—Resident | Wm—Winter migrant | Sm—Summer migrant | Pm—Passage migrant | Feeding guilds: I—Insectivorous | C—Carnivorous | H— Herbivorous | O—Omnivorous | G—Granivorous | F—Frugivorous | N—Nectarivorous | Relative Abundance: Co—Common | Uc—Uncommon | Vc—Very common | Ra—Rare.

#### Birds in Daroji Sloth Bear Sanctuary

(T)

Table 2. Relative diversity index (RDI) of various avian families at Daroji Sloth Bear Sanctuary, Karnataka.

	Family	No. of species	RDI
1	Accipitridae	12	6.45
	Muscicapidae	11	5.91
2	Ardeidae Alaudidae	8	4.30
3	Cuculidae	7	3.76
4	Phasianidae Scolopacidae Cisticolidae	6	3.23
5	Anatidae Columbidae Motacillidae Hirundinidae Sturnidae Rallidae	5	2.69
6	Laniidae Estrildidae Pycnonotidae Leiothrichidae	4	2.15
7	Ciconiidae Phalacrocoracidae Charadriidae Strigidae Picidae Alcedinidae Corvidae Emberizidae Acrocephalidae Phylloscopidae	3	1.61
8	Pteroclidae Apodidae Threskiornithidae Jacanidae Meropidae Falconidae Psittaculidae Campephagidae Dicruridae Dicaeidae Nectariniidae Ploceidae Passeridae Sylviidae	2	1.08
9	Podicipitidae Caprimulgidae Anhingidae Burhinidae Recurvirostridae Turnicidae Laridae Tytonidae Bucerotidae Upupidae Ramphastidae Coraciidae Pittidae Oriolidae Vangidae Aegithinidae Monarchidae Paridae Zosteropidae Timaliidae	1	0.54

al. 2010; Jha 2013). The analysis of relative abundance based on the frequency of sightings indicated that 89 species were common, 49 were uncommon, 28 were very common and 23 were rare species, which accounts for 47%, 26%, 15%, and 12% of the frequency of distribution in the study area (Figure 3).

#### Avian community structure as per habitat

From the earlier studies undertaken elsewhere, it is evident that variation in vegetation structure influences species distribution (MacArthur et al., 1962; Karr & Roth, 1971; Pearman 2002) within a habitat. Of the 189 species recorded, 139 species were associated with terrestrial habitat and 50 species were wetlandassociated, which account for 74% and 26% of total bird species recorded (Table 1). Wetland characteristics like size, water depth, quality of water, trophic structure, and presence of suitable roosting and nursery sites influence the abundance and diversity of birds (Wiens 1989; Mukherjee et al. 2002; Ma et al. 2010). During the present study, wetland birds such as ducks, herons, egrets, cormorants, grebes, storks, jacanas, and kingfishers, which were observed to feed on aquatic organisms (fish, amphibians, invertebrates, etc.,) at different water depths available in the wetlands and adjoining agriculture fields and marshy area.

#### Feeding guild structure

The diversity of avifauna in the study area may be due to the presence of a wide spectrum of food niches. The different species of birds occupying a particular feeding guild and space have evolved specialized foraging strategies to explore and obtain food resources efficiently and thus to reduce competition among diverse species (Nudds & Bowlby 1984; Jose & Zacharias 2003). An analysis of the feeding guilds of these birds revealed that 33% (63 species) were insectivorous and 31% (58 species) were carnivorous, 21% (40 species) were omnivorous, 9% (17 species) were granivorous, 3% (5 species) were frugivorous, 2% (4 species) were nectarivorous and 1% (2 species) were herbivorous respectively (Figure 3). Due to their specialized diet and low availability of preferable food resources, the nectarivores and piscivores are traditionally less represented (Wiens 1989). Occurrence of a significant number of insectivorous bird communities indicates that the area consists rich insect diversity as well as less disturbance in the form of forest fire consequences (Gregory et al. 2001) and also play a major role as important bio-control agents of insect pest of agriculture, horticulture, and forest ecosystem (Mahabal 2005; Thakur et al. 2010).

Among the 21 species of birds of prey recorded from the study area, 17 species were diurnal raptors like Oriental Honey Buzzard *Pernis ptilorhynchus*, Black-

18748



Images 3, 4 & 5 Anthropogenic activities in Daroji Sloth Bear Sanctuary. © K.S. Abdul Samad

winged Kite *Elanus caeruleus*, Short-toed Snake Eagle *Circaetus gallicus*, Shikra *Accipiter badius*, Black Eagle *Ictinaetus malaiensis*, Booted Eagle *Hieraaetus pennatus*, Bonelli's Eagle *Aquila fasciata*, Pallid Harrier *Circus macrourus*, Western Marsh Harrier *Circus aeruginosus*, Montagu's Harrier *Circus pygargus*, Black Kite *Milvus migrans*, Brahminy Kite *Haliastur indus*, Common Kestrel *Falco tinnunculus*, and Peregrine Falcon *Falco peregrines* and the other four were nocturnal raptors like Barn Owl *Tyto alba*, Indian Eagle Owl *Bubo bengalensis*, Brown Fish Owl *Ketupa zeylonensis*, and Spotted Owlet *Athene brama*. The presence of carnivorous species in the study area, which is primarily influenced by the availability of food sources, however, indicates the abundance of their prey. Prey bases such as small birds, lizards, snakes, rats, are among the food sources for carnivores in the area. The study area also supports four species of nectarivorous birds which include, Thick-billed Flowerpecker *Dicaeum agile*, Pale-billed Flowerpecker *Dicaeum erythrorynchos*, Purple-rumped Sunbird *Leptocoma zeylonica*, and Purple Sunbird *Cinnyris asiaticus* have been regularly seen from the area.

#### Conservation status of avian fauna

To understand the importance of a site it is necessary to examine the significance in terms of the presence and abundance of species (Bruford 2002). DSBS supports 15 (8%) species of birds included in Schedule I, and 174 (92%) species included in Schedule IV of the Wildlife Protection Act (WPA, 1972). As per IUCN red list, Daroji supports, two globally Vulnerable (VU) species—Yellow-throated Bulbul *Pycnonotus xantholaemus* & Woolly-necked Stork *Ciconia episcopus*—five Near Threatened (NT) species— Painted Stork *Mycteria leucocephala*, Black-headed Ibis *Threskiornis melanocephalus*, Oriental Darter *Anhinga melanogaster*, River Tern *Sterna aurantia*, & Pallid Harrier *Circus macrourus* (IUCN, 2010)—and remaining 180 species are under Least Concern (LC) (Table 1).

It is evident from earlier studies that the landscape with diverse habitats provides opportunities for diverse avian fauna assemblages (Karr & Roth 1971). The study area has been selected as an important bird area in India (IBA), as it maintains a significant thriving population of a globally threatened and vulnerable species, i.e., Yellow-throated Bulbul with its fragmented population is restricted to the southern Deccan Plateau of India (Birdlife International 2001). Earlier recorded sighting (Allen 1908) of 20 pairs was in June 1901 in the Ballari District. Kottur (2014) observed this species around Matanga Hill in Hampi, Daroji Sloth Bear Sanctuary, and Sannapura Forest in the Koppal District. This species has been considered as Vulnerable because of threats caused due to degradation of its scrub forest habitats by various anthropogenic activities such as total clearance of vegetation, excessive wood-cutting, cattle-grazing and the quarrying of hillocks, etc (Subramanya et al. 1993, 1995; Stattersfield et al. 1998).

Daroji Sloth Bear Sanctuary lies in an important biogeographic zone, i.e., Deccan Peninsula with its amazingly diverse vegetation structure and environments not only attracts a variety of resident as well as migratory bird species but also influence their diversity and distribution within the habitat (MacArthur et al. 1962; Karr & Roth 1971; Pearman 2002). Anthropogenic disturbances on ()

forest structure and function are well on record (Bhat & Murali 2001; Chandrashekara et al. 2006) and indicated a negative influence of the anthropogenic intervention on overall bird diversity (Image 3–5). The present study also revealed that the avifauna and their habitat was under threats due to intensive anthropogenic activities, highlighted earlier along with those other disturbances like habitat alternations, construction of roads, firewood collection, and poaching in the forest areas that impacted the environment adversely which intern disturbing many threatened and migratory bird species. Hence, documentation of the bird community and identification of potential threats are the primary concerns of conservation at present.

The data recorded in the present study provides valuable information about the diversity of avifauna of Daroji Sloth Bear Sanctuary, as a baseline data for future EIA studies, and helping in formulating future conservation strategies to improve the forest habitats, which will attract the number of the resident bird as well as migratory species. Further, more long-term scientific studies and monitoring along with local participation needed to understand the ecological status, seasonal wise abundance, and diversity, and conservation of birds in this particular area.

### REFERENCES

- Ali, S. & S.D. Ripley (1983). Hand Book of Birds of India and Pakistan. Oxford University Press, Delhi, xiii+327pp.
- Ali, S. & S.D. Ripley (1987). Compact Handbook of the Birds of India and Pakistan together with those of Bangladesh, Nepal, Bhutan, and Sri Lanka. Oxford University Press, Delhi, 737pp.
- Bhat, D.M. & K.S. Murali (2001). Phenology of understorey species of the tropical moist forest of Western Ghats region of Uttara Kannada District in South India. *Current Science* 81(7): 799–805.
- Bibi, F. & Z. Ali (2013). Measurement of diversity indices of avian communities at Taunsa Barrage Wildlife Sanctuary, Pakistan. *Journal* of Animal and Plant Sciences 23: 469–474.
- Bilgrami, K.S. (1995). Concept and Conservation of Biodiversity. CBS Publishers and Distributors, Delhi.
- BirdLife International (2001). Threatened Birds of Asia: The BirdLife International Red Data Book. BirdLife International, Cambridge, UK.
- Bruford, M.W. (2002). Biodiversity-Evolution. Species, Genes, pp. 1–19. In: Norris, K. & D.J. Pain (eds.). Conserving Bird Biodiversity: General Principle and their Application, Conservation Biology, vol. 7. Cambridge University Press, Cambridge.
- Chandrashekara, U.M., P.K. Muraleedharan & V. Sibichan (2006). Anthropogenic pressure on structure and composition of a shoal forest in Kerala. *Indian Journal of Mountain Science* 3(1): 58–70.
- Grimmett, R., C. Inskipp, T. Inskipp and R. Allen (2011). *Birds of the Indian Subcontinent*. London: Christopher Helm, 480pp.
- Gregory, N.C., R.L. Sensenig & D.S. Wilcove (2001). Effects of controlled fire and livestock grazing on bird communities in East African savannas. *Conservation Biology* 24: 1606–1616.
- Harisha, M.N. & B.B. Hosetti (2009). Diversity and distribution of avifauna of Lakkavalli range forest, Bhadra Wildlife Sanctuary, Western Ghat, India. *Ecoprint* 16: 21–27.

- Harisha, M.N. (2013). Evaluation of Daroji Wildlife Sanctuary with special reference to the feeding ecology of Sloth Bears *Melursus ursinus*, Hospet, Karnataka. Ph.D. Thesis. Department of Wildlife and Management, Kuvempu University, 224pp.
- Jha, K.K. (2013). Aquatic food plants and their consumer birds at Sandi Bird Sanctuary, Hardoi, Northern India. Asian Journal of Conservation Biology 2(1): 30–43.
- Jose, B. & V.J. Zacharias (2003). Distribution of birds in relation to vegetation in the Calicut University Campus, Kerala. Zoos' Print Journal 18(9): 1187–1192. http://doi.org/10.11609/JoTT. ZPJ.18.9.1187-92
- Karr, J. & R. Roth (1971). Vegetation Structure and Avian Diversity in Several New World Areas. *The American Naturalist* 105(945): 423– 435.
- Kati, V. & C.H. Sekercioglu (2006). Diversity, ecological structure, and conservation of the landbird community of a Greek reserve. *Diversity & Distributions* 12: 620–629.
- Kattan, G.H. & P. Franco (2004). Bird diversity along elevation gradients in the Andes of Colombia: area and mass effects. *Global Ecology and Biogeography* 13: 451–458.
- Khan, M.S. & A. Pant (2017). Conservation status, species composition, and distribution of Avian Community in Bhimbandh Wildlife Sanctuary, India. Journal of Asia-Pacific Biodiversity 10: 20–26. https://doi.org/10.1016/j.japb.2016.07.004
- Kumar, T.S., R. Chandra & P.A. Azeez (2010). The birds of Araku, Visakhapatnam, Andhra Pradesh, India. *Journal of Threatened Taxa* 2(1): 662–665. https://doi.org/10.11609/JoTT.o2108.662-5
- Kumar, P., D. Rai & S.K. Gupta (2016). Wetland bird assemblage in rural ponds of Kurukshetra, India. Waterbirds 39(1): 86–98. https:// doi.org/10.1675/063.039.0111
- Kottur, S. (2014). Birds of Hampi. INTACH-Hampi-Anegundi Chapter, Anegundi, Koppal District, Karnataka, 236pp.
- Ma, Z., Y. Cai, B. Li & J. Chen (2010). Managing wetland habitats for waterbirds: an international perspective. Wetlands 30(1): 15–27. https://doi.org/10.1007/s13157-009-0001-6
- MacArthur, R.H. & J.W. MacArthur (1961). On bird species diversity. Ecology 42: 594–598.
- MacArthur, R., J. MacArthur & J. Preer (1962). on bird species diversity. ii. prediction of bird census from habitat measurements. *The American Naturalist* 96(888): 167–174.
- MacKinnon, J. & K. Phillipps (1993). A Field Guide to the Birds of Borneo, Sumatra, Java, and Bali. Oxford University Press, Oxford, 692pp.
- Mahabal, A. (2005). Aves, pp. 275–339. In: The Director (ed.). Fauna of Western Himalaya: Zoological Survey of India, Kolkata,.
- Mali, S., C. Srinivasulu & A.R. Rahmani (2017). Avifaunal diversity in the scrub forest of Sri Lankamalleswara Wildlife Sanctuary, Andhra Pradesh, India. *Journal of Threatened Taxa* 9(9): 10679–10691. https://doi.org/10.11609/jott.2720.9.9.10679-10691
- Mukherjee, A., C.K. Borad & B.M. Parasharya (2002). A study of the ecological requirements of waterfowl at man-made reservoirs in Kheda District, Gujarat, India, with a view towards conservation, management, and planning. *Zoos' Print Journal* 17(5): 775–785. https://doi.org/10.11609/JoTT.ZPJ.17.5.775-85

Nason, I. (1992). Discovering Birds. Pisces Publication, 104pp.

- Neginhal, S.G., H.R. Bhat, S. Pramod & G. Karthik (2003). Biodiversity Hotspot Report for Daroji Bear Sanctuary. Retrieved on 02/11/2020. http://www.ces.iisc.ernet.in/biodiversity/sahyadrienews/ newsletter/issue11/hotspot/hotspots/Daroji.htm
- Nudds, T.D. & J.N. Bowlby (1984). Predator-prey size relationships in North American dabbling ducks. *Canadian Journal of Zoology* 62(10): 2002–2008.
- Pearman, P.B. (2002). The scale of community structure: Habitat variation and avian guilds in the tropical forest understory. *Ecological Monographs* 72(1): 19–39.
- Praveen, J, S. Subramanya & V.M. Raj (2016a). A checklist of the birds of Karnataka. *Indian BIRDS* 12(4&5): 89–118.
- Praveen J., R. Jayapal & A. Pittie (2016b). A checklist of the birds of India. Indian BIRDS 11(5&6): 113–172.

#### Birds in Daroji Sloth Bear Sanctuary

- Robertson, H.A. & K.R. Hackwell (1995). Habitat preferences of birds in seral kahikatea Dacrycarpus dacrydiodes (Podocarpaceae) forest of south wetland, New Zealand. *Biological Conservation* 71: 275– 280.
- Stattersfield, A.J., M.J. Crosby, A.J. Long & D.C. Wege (1998). Endemic Bird Areas of the World: Priorities for Biodiversity Conservation. BirdLife Conservation Series No. 7. BirdLife International, Cambridge, UK.
- Subramanaya, S., J.N. Prasad & S. Karthikeyan (1995). In search of the Yellow-throated Bulbul. *Sanctuary-Asia* 15(5): 68–70.
- Subramanya, S., J.N. Prasad & S. Karthikeyan (2003). (in press) Status, habitat, habits, and conservation of Yellow-throated Bulbul Pycnonotus xantholaemus (Jerdon) in South India. In A Look at Threatened Species. Proceedings of the Centenary Journal Seminar, November 2003, Bombay Natural History Society, Mumbai.

Sutherland, W.J., I. Newton & R.E. Green (2005). Bird Ecology and

Conservation, A Handbook of Techniques. Oxford University Press, New York.

- Thakur, M. L., V.K. Mattu, H. Lal, V.N. Sharma, H. Raj & V. Thakur (2010). Avifauna of Arki Hills, Solan (Himachal Pradesh), India. *Indian Birds* 5(6): 162–166.
- Torre-Cuadros MDLAL., S. Herrando-Perez & K.R. Young (2007). Diversity and structure patterns for tropical montane and premontane forests of central Peru, with an assessment of the use of higher-taxon surrogacy. *Biodiversity and Conservation* 16: 2965– 2988.
- Vinayak, D.C. & S.V. Mali (2018). A checklist of bird communities In Tamhini Wildlife Sanctuary, the northern Western Ghats, Maharashtra, India. *Journal of Threatened Taxa* 10(3): 11399– 11409. https://doi.org/10.11609/jott.3377.10.3.11399-11409
- Wiens, J.A. (1989). *The Ecology of Bird Communities*. Cambridge University Press, Cambridge, 539pp.



## Birds of Surat-Dangs: a consolidated checklist of 75 years (1944–2020) with special emphasis on noteworthy bird records and bird hotspots from northern Western Ghats of Gujarat, India

COMMUNICATION

**OPEN ACCESS** 

 $\odot$ 

### Nikunj Jambu 100 & Kaushal G. Patel 200

 <sup>1</sup>A/5, Sainath Society, B/h Yash complex, Gotri Road, Vadodara, Gujarat 390021, India.
 <sup>1</sup>Division of Avian Biology and Wildlife Biology, Department of Zoology, The Maharaja Sayajirao University of Baroda, Pratapgunj, Vadodara, Gujarat 390002, India.
 <sup>2</sup>07, Shiv Shakti Co-operative Housing Society, Deshara-Bhatha Road, Bilimora, Gujarat 396321, India.
 <sup>2</sup>Current affiliation: Wildlife Conservation Society - India, Rajiv Gandhi Nagar, 2 Phase, Bengaluru, Karnataka 560097, India.
 <sup>1</sup>jambu.nikunj@gmail.com, <sup>2</sup>kaushalgpatel4@gmail.com (corresponding author)

**Abstract:** Surat-Dangs, historically known as a Bhil State, is the northernmost tip of Western Ghats in the state of Gujarat. Despite being a part of an endemic bird area and global biodiversity hotspot, avifaunal diversity has been less documented in the landscape. Two protected areas, Purna Wildlife Sanctuary and Vansda National Park, are designated in the landscape. A handful of studies on birds have been conducted after Dr. Salim Ali's collection in 1944–48. We surveyed the landscape (both protected and non-protected areas) in 2012–13 and 2015–2018 for documentation of the avifaunal diversity. We present a consolidated checklist of birds from our surveys as primary data and all published literature and eBird checklists as secondary data. We have reported a total of 297 bird species belonging to 70 families and 21 orders including the first record of Nilgiri Wood-Pigeon *Columba elphinstonii* for the State as well as Purna Wildlife Sanctuary. Here, we have re-reported various species, which was suspected to be locally extinct from the protected area or landscape among other noteworthy bird records. We have identified bird-rich localities outside the protected areas based on the survey done by Salim Ali (1944–48) that can be used for future surveys. We also propose the landscape to be declared as an Important Bird Area (IBA) as per Global IBA criteria (A1, A2, & A3), which will pave the milestone for future conservation endeavors in the landscape.

Keywords: Avian diversity, eBird, Important Bird Area, Gujarat Forest Department, Nilgiri Wood-Pigeon.

Gujarati abstract: સુરત-ડાંગ્સ, જે ઐતહિાસકિ રીતે ભીલ રાજ્ય તરીકે જાણીતો છે તે ગુજરાત રાજ્યમાં પશ્ચમિ ઘાટનો ઉત્તરીય ભાગ છે. સથાનકિ પક્ષી ક્ષેત્ર અને વૈશ્વકિ જૈવવવિધિતા હોટસપોટનો ભાગ હોવા છતાં, આ વસ્તિારના પક્ષીવૈવધિય વર્ષિ ઘણી ઓછી માહતિ ઉપલબધ છે. આ વસ્તિરમાં પૂરણા વનચપરાણી અભયારણય અને વાંસદા રાષ્ટ્રીય ઉદ્યાન એ બે આરક્ષતિ કૃષેત્ર ઘોષતિ કરવામાં આવ્યા છે. ૧૯૪૪-૪૮ દરમથિાન ડૉ. સલીમ અલીના સંગરહ પછી પક્ષીઓ પર થોડા ઘણાં સંશોધનો કરવામાં આવ્યા છે. ૧૯૪૪-૪૮ દરમથિાન ડૉ. સલીમ અલીના સંગરહ પછી પક્ષીઓ પર થોડા ઘણાં સંશોધનો કરવામાં આવ્યા છે. ૧૯૪૪-૪૮ દરમથિાન ડૉ. સલીમ અલીના સંગરહ પછી પક્ષીઓ પર થોડા ઘણાં સંશોધનો કરવામાં આવ્યા છે. ૧૯૪૪-૪૮ દરમથિાન ડૉ. સલીમ અલીના સંગરહ પછી પક્ષીઓ પર થોડા ઘણાં સંશોધનો કરવામાં આવ્યા છે. ૧૯૪૬ ૪૮ દરમથિાન નોધલા પક્ષીઓને પરથીઓ પર થોડા ઘણાં સંશોધનો કરવામાં આવ્યા છે. ૧૯૪૮-૪૮ દરમથિાન નોધલા પક્ષીઓને પરથીઓ પર થોડા ઘણાં સંશોધનો કરવામાં સરવે દરમથિાન નોધલા પક્ષીઓને પરાથક્રિ અને અનય પરકાશતિ સાહતિય અને ઈ-બરડ ચેકલસિટ્સનો ગૌણ માહતિ તરીકે ઉપયોગ કરીને એક એકીફત ચેકલસિટ રજૂ કરીએ છીએ. અમે ૭૦ ફેમલી અને ૨૧ ઑરડરમાં વરગીફત કુલ ૨૯૭ પક્ષીઓની પરજાતોઓની નોંધ કરી છે, જેમાં રાજ્ય અને પૂરણા વનચપરાણી અભયારણ્ય માટે નીવગારિવડ-પીજ કરીએ છીએ. અમે ૭૦ ફેમલી અને ૨૧ ઑરડરમાં વરગીફત કુલ ૨૯૭ પક્ષીઓની પરજાતોઓની નોંધ કરી છે, જેમાં રાજ્ય અને પૂરણા વનથપરાણી અભયારણ્ય માટે નિવગિત્વરિટ્સની ગૌણ માહતિ તરીકે ઉપયોગ કરીને અધ્યારણ્ય માટે નીવગારિવડ-પીજન કોલે છી એ. અમે ૭૦ ફેમલી અને પર્ટયાવર્યા વરગીફત કુલ ૨૯૭ પક્ષીઓની પરજાતોઓની નોંધ કરી જે અને પૂરણા વનચપરાણા અભયારણ્ય માટે નિવસ્તિ કરવા માટે ના નવિત્તરારી અથા બાર સારે પરંચા અને પરંચ સરવા વર્યા સ્વર્ય સરવા વર્યિત કર્યાતે વરિત્ત પતા વર્યાલ વર્યા ત કર્યા પરંચા વર્યા પર સ્વર્ય વરિત્વર પાર પ્રથ નો છે પર પાર પ્રલ્યા અને હત કરત પટ પર વર વર્ય બધા વરિત્તર ચી બાય સરપાર વર્યા વરિત્તર ચટા પરધ્યો બા વરિત્વર ચટા પરંચ બધ વરિત્વર વરિત વર્યા સરવા વરિત્તર ચટા પરલ થય સરવ વરિત્વર અટ વર છે અન ચા ચાર વરિત થય પરચ્ય સરવે થય સરવ થય સરવ શ છે અન્ય ચાય સરવ થય છે અન્ય અપ પર પર્ય અચ ચ પર પર પર ચટે પર છે છે. અને અડ પર અટો પાય સરવ વરિત્વર વર્યા સરવ થય સરવ થય છે છે છે અન્ય ચાર પર પર ચટ છે છે અન્ય ચ સરવ વર્ય ચર પર સરવ છે અન ચ પર ચાય ચર પર અચ ચઢ અપ પ

Editor: P.A. Azeez, Salim Ali Centre for Ornithology and Natural History (SACON), Coimbatore, India. Date of publication: 26 June 2021 (online & print)

Citation: Jambu, N. & K. Patel (2021). Birds of Surat-Dangs: a consolidated checklist of 75 years (1944–2020) with special emphasis on noteworthy bird records and bird hotspots from northern Western Ghats of Gujarat, India. Journal of Threatened Taxa 13(7): 18752–18780. https://doi.org/10.11609/jott.6259.13.7.18752-18780

**Copyright:** © Jambu & Patel 2021. Creative Commons Attribution 4.0 International License. JoTT allows unrestricted use, reproduction, and distribution of this article in any medium by providing adequate credit to the author(s) and the source of publication.

Funding: This work was supported by Rufford Small Grant, UK (Project number 17768-1) to author NJ and by Mohamed bin Zayed Species, Abu Dhabi (Project number 152510567) & IDEA WILD (equipment grant) to author KP.

Competing interests: The authors declare no competing interests.

For Author details, Author contributions and Acknowledgements see end of this article.



### INTRODUCTION

Gujarat State occupies the northern extremity of the western seaboard of India. Its natural ecosystems range from marine and wetlands to deserts, grasslands, moist deciduous forests, and a coastline of 1,650km, with two gulfs (Gulf of Khambhat and Gulf of Kachchh), the longest in India. The State is home to nearly 582 species of birds (Ganpule 2017). Gujarat falls on the Indus Flyway that makes it an important place on the ornithological map of India (Jambu 2013).

The Dangs District (20.550–21.083 <sup>o</sup>N, 73.450– 73.950 <sup>o</sup>E; 105–1,317 m; 1,764km<sup>2</sup>) lies in the southern part of Gujarat State bordering Maharashtra. It forms the northernmost tip of the Western Ghats (hereafter referred to as WG) and is endowed with closed-canopy forest with trees of 30m height or more. WG has been identified as a global biodiversity hotspot and endemic bird area (Stattersfield et al. 1998; Myers et al. 2000); however, only a few avifaunal studies have been undertaken in the Dangs District in the past (Ali 1954–55; Shull 1962; Worah 1991; Singh et al. 2000; Trivedi 2003).

The landscape starts from the rugged mountain chains of Sahyadri Hills in the east and descends in the west to the plains of Gujarat. Most of the region of the Dangs District is endowed with hilly terrain. With elevation ranging from 105m in the west to 1,317m in the eastern border, with some hills in the east and south, the region is chained with a series of flat-topped low hills. Along with forest patches in Surat District, the landscape was noted as "Surat-Dangs", a tribal country since British time. The Dangs District is divided mainly into four valleys of Gira, Purna, Khapri, and Ambika rivers, arising from the hills and flowing down towards the west into the Arabian Sea. These are perennial rivers retaining some water even in the dry hot summer season.

Forests of the Dangs are known to be the richest in diversity and density in Gujarat State. The district has a forest cover of 77.16%, with 440–550 plant species, of which, 120 species are medicinal and economically valuable timber species (Jain 1963; Patel 1971; Shah & Yadav 1979; Singh et al. 2000; Kumar et al. 2007). Two protected areas (hereafter referred to as PAs) designated in the Surat-Dangs landscape are Purna Wildlife Sanctuary (160km<sup>2</sup>) (hereafter referred to as PWS) and Vansda National Park (24km<sup>2</sup>) (hereafter referred to as VNP, Image 1). The entire forest area of the VNP falls under the following subtypes: 3B/C2 southern moist mixed deciduous forest, 5/E9 dry bamboo brakes, 5/IS1 tropical riverine forest (Champion & Seth 1968). The PWS forest is under eight sub-types: 3B/C1 a very moist teak forest,

**1** 

3B/C1b moist teak forest, 3B/C1c slightly moist teak forest, 3B/C2 southern moist mixed deciduous forest, 5A/C1b dry teak forests, 5A/C3 dry mixed deciduous forests, 5E9 dry bamboo brakes, and 5/IS1 dry tropical riverine forest (Champion & Seth 1968).

Dangs forest has a long history of timber exploitation and systematic forestry since 1840 (Worah 1991), and selective felling had eliminated almost all large trees (mostly teak with a girth of 90cm) since 1897 (Khanchandani 1970). In addition, forestry operations of thinning and climber-cutting remove lianas as well as several species of low timber value associated with teak (Anonymous 2001). Worah (1991) had documented the negative impact of forest fragmentation on the avian community in the Dangs forests. In Dangs, mass flowering of Bambusa arudinacea (Retz.) Willd., a species widespread in the area, happened in 2007. Owing to its ecology, all the bamboos dried up post-flowering, forest fires became frequent. Hence, as per bamboo management, harvesting license was given for three years. During these years, most of the bamboo in the sanctuary was harvested, altering the habitat into an open and sparse forest (Jambu 2013).

After the bamboo flowering of 2007 and subsequent harvesting, a 30-day survey, spanning various months and seasons of the year (2012-2013), was done by Nikunj Jambu (hereafter referred to as NJ) in PWS and surrounding areas to document the avifaunal species present therein. After the survey, various sporadic field trips were made by NJ and Kaushal Patel (hereafter referred to as KP) covering various localities of Dangs District. Another year-long survey was carried out by NJ and KP during 2015–2016, covering various regions of the district, with special focus on PWS. A vulture census was also carried out in April 2016, in collaboration with the local forest department, to estimate the vulture population in the Gadad region of Dangs. For the endangered and endemic species, Forest Owlet, KP carried out special status and distribution surveys in 2015–2016 in the district. Also, a citizen science initiative called Dangs Bird Festival (hereafter referred to as DBF) was initiated by NJ and KP in collaboration with the local forest department for three consecutive years from 2016 to 2018. Data collected through DBFs is also mentioned here. Lastly, previous surveys by Ali (1954–1955), Shull (1962), Worah (1991), Singh et al. (2000), Trivedi (2003), earlier published records, reports and eBird sightings are incorporated here to prepare a consolidated checklist of the last 75 years (1944-2020).

### METHODS

The methodology used (for example, direct sightings, call recording, call playback, survey timings) for bird surveys were different with different time series. These are mentioned in detailed year-wise descriptions in the following section.

NJ surveyed 18 different trails across PWS in winter and summer seasons from December 2012 to April 2013 (referred to as NJ 2012–2013), multiple times, both during day and evening, once each between 06.45–10.00 h and 16.00–18.45 h. The trails were selected in such a way that different types of habitats are covered. Call playback and call recording methods were not used during this study period. Ad libitum data collection was also done at random locations in PWS. Also, different habitats were thoroughly and intensively surveyed for selective bird species.

During the study of 2015–2016, we surveyed 23 random trails, covering various habitats (dense forest, open forest, moist deciduous forest, dry deciduous forest, mixed deciduous forest, agricultural fields near the edge of the PA boundary) of PWS. These trails were covered in winter and summer seasons during day and evening times. Call play-back method and opportunistic surveys were done to cover reserve forests and agricultural fields, in addition to the PAs, in the Dangs District (referred to as NJ and KP 2015–16). The call play-back method was used to identify nocturnal bird species (owlets, owls and nightjars). Pre-recorded calls were obtained from www. xeno-canto.org/asia for use in call play-back method in locations where the species were expected to occur.

As a part of a citizen science and outreach program, during DBF, the participants were divided into five teams and each team walked different forest trails varying 2–8 km to cover all the types of habitats in and around the PWS. Volunteers and forest staff also accompanied each team on all three days at 06.30–11.00 h. All the sightings were verified by volunteers as well as confirmed with the bird photographs taken during the walk. DBF was conducted for three consecutive years: 5–7 February 2016, 3–5 February 2017 and 9–11 February 2018. No call play-back, call recording or nocturnal surveys were done during these events (referred to as DBF 2016, DBF 2017, and DBF 2018).

For the confirmation records of the Forest Owlet, KP used the knowledge of locals. KP conducted interviews using both audio and visual clues. Confirmation was further made by playing pre-recorded call of the species. Calls were played from October 2015 to May 2016, known to be its breeding season (Mehta et al. 2008).

The species is vocal during this season and easy to detect using the call play-back method. As the species is diurnal, the call was played in the morning (07.00–11.00 h) and afternoon (13.00–18.00 h) in teak-dominated open drydeciduous forests or seasonal agricultural fields. After selecting a site, the pre-recorded call was broadcast for 1 minute, followed by 5 minutes of pause. The presence/ absence record of the species was confirmed by direct sighting, call response, or both by visiting all 111 sites thrice.

A census (total count) of *Gyps indicus* (Long-billed Vulture) was carried out on 2 and 3 April 2016 at Gadad Village, Piplai Devi range by NJ and KP, in collaboration with the forest department - North Dangs division, Ahwa. Around 20 volunteers accompanied with the forest department staff participated in this activity.

eBird (www.ebird.org) is an online platform, where bird-watchers around the world share their sightings and checklists. Verified data from such open-source platforms is used as secondary data by many researchers in preparing consolidated checklists. We have also incorporated certain eBird checklists from seasoned birders in our consolidated checklist (Referred to as eBird- The Dangs County, Gujarat India and Vansda NP).

Finally, data collected by the authors (NJ 2012–13, NJ and KP 2015–16, DBF 2016, DBF 2017, and DBF 2018) as primary data and previous bird surveys (Ali (1954–1955), Shull (1962), Worah (1991), Singh et al. (2000), Trivedi (2003), ebird records, and other published article on new bird sightings from the landscape) as secondary data are incorporated in preparing a consolidated checklist for the last 75 years (1944–48 to 2020) from Surat-Dangs landscape. Lastly, bird hotspots and localities have been identified from the surveys done by Ali (1954–55) and Shull (1962).

### RESULTS

In total 297 species (Table 1, Figure 1) belonging to 21 orders and 70 families (Figure 2) has been recorded from the Surat-Dangs landscape representing 51.03% of the avifauna recorded from the Gujarat State (Ganpule 2017) and 22.85% of India's Bird species (Rahmani et al. 2016). Both the protected areas are home to 77.44 % (PWS) and 65.32 % (VNP) of the 297 species recorded from the district. The high diversity could be due to intense alterations in habitat fidelity over the past 125 years (1897–2020). Local Dangi names for some of the bird species have also been provided here.

Order Passeriformes dominated the avifauna with

Jambu & Patel

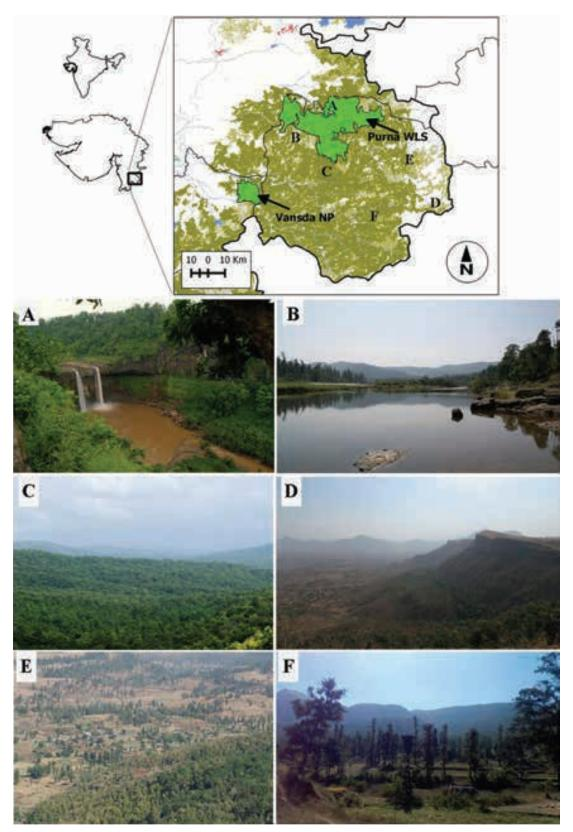


Image 1. Map of the study area with different habitat types: A—Gira waterfall, a riverine – moist deciduous forest system at Gira River, near Girmal Village | B—Riverine mixed deciduous forest system at Purna River, near Bheshkarti Village | C—Mixed deciduous (high canopy forest) Purna WS | D—Don hill chains flat plateau on the top and unique wild mango forest in the valley, near Gadad Village | E—Top view of forest edge with village and agriculture complex | F—Open teak dominated dry deciduous forest and agriculture field. (D- Don hills- Vulture nesting sites, F- One of the Forest Owlet positive sites) (© A,B,C,F—Kaushal Patel | © D,E—Parul Bhatnagar).

141 species belonging to 37 families (see Figure 2). Family Accipitridae exhibited the highest richness with 25 species, followed by Muscicapidae and Strigidae with 18 and 13 species, respectively. The birds of Surat-Dangs belong to seven basic foraging guilds (Figure 3). Insectivores (133 spp, 44.78 %) dominated the birds' assemblages followed by carnivores (45 spp, 15.15%) and omnivores (48 spp, 16.16%); 42 species (14.14%) are aquatic; granivore (15 spp, 5.05%), frugivore (11 spp, 3.70%), and nectarivore (3 spp, 1.01%) are least represented (Figure 3). We have rereported the following species: Red Spurfowl Galloperdix spadicea (J.F. Gmelin, 1789), Jungle Bush Quail Perdicula asiatica (Latham, 1790), White-spotted Fantail Rhipidura (albicollis) albogularis (Lesson, 1832), and Indian Yellow Tit Parus (xanthogenys) aplonotus (Blyth, 1847), which were suspected to be locally extinct from PWS (Trivedi & Soni 2006).

Nineteen species fall under various categories as per the IUCN Red List. Seven species were categorized as Near Threatened, seven Vulnerable, two each Critically Endangered and Endangered, while one as Data Deficient (Table 2). Record of WG endemic Nilgiri Wood Pigeon Columba elphinstonii (Sykes, 1832) from Surat-Dangs is an addition to the bird list of the State. Surat-Dangs is home to four range-restricted species to WG (15.38%, 4 out of 26) and one range-restricted species (Forest Owlet Athene blewitti) to central Indian forests (Rehmani et al. 2016), 17 country endemic birds (22.67%, 17 out of 75) (Birdlife International 2020) and 49 Biome restricted species (AS07 Sino-Himalayan Temperate Forest- 1 out of 183= 0.55%, AS08 Sino-Himalayan temperate forest-1 out of 169= 0.59%, AS10 Indian peninsula tropical moist forest: 8 out of 55= 14.54%, Indio-Malayan tropical dry zone- 37 out of 78= 47.44%, AS13 Saharo-Sindian desert-2 out of 20= 10%) (Chan et al. 2004) (See Table 2 for details).

### PROBABLE FIRST RECORD FOR GUJARAT STATE Nilgiri Wood-Pigeon Columba elphinstonii (Sykes, 1832)

On 3 March 2016, during a forest walk in conservation plot (a part of PWS), KP observed a bird similar to Turtle Dove on a teak tree of about 15m height. After close inspection with binocular (Steiner Predator Pro 8×42), KP observed that the bird had darker maroon-brown underparts, darker under-wing and uniform slate-grey tail, a black and white chequered pattern on the hindneck and purple-green gloss on the mantle, foreneck and breast. After a thorough inspection, the individual was identified to be a WG endemic *Columba elphinstonii* (Nilgiri Wood Pigeon), normally found in moist deciduous and shola forests (Grimmett et al. 2014). It is listed under the 'Vulnerable' category by IUCN (Birdlife International 2017a). This is probably the first record from PWS and Gujarat State, as the species has not been listed in the 'Birds of Gujarat State Checklist' by Ganpule (2016). The species can be confused with the common and similar appearing species of Turtle Dove and thereby could be easily ignored. The closest record of this species is from the adjoining Nashik District in Maharashtra (Gaidhani 2019). KP was not able to photograph the individual, owing to not having a camera, but had satisfactorily confirmed the species using binocular and Grimmett et al. (2014) as the field guide. The species could be a rare resident in the landscape. Further surveys are required to understand the population status and distribution of this species in Surat-Dangs.

# NOTEWORTHY FIRST RECORDS FROM THE SURAT-DANGS FORESTS

### Western Reef-Egret Egretta gularis (Bosc, 1792)

Western Reef-Egret *Egretta gularis* is usually found around seashores, estuaries, mangroves and tidal creeks, but occasionally in freshwater (Grimmett et al. 2014). One of the team spotted an individual during the DBF 2016 in a river near Duldha Village on 7 February 2016. This sighting record from Dangs is more than 100km away from the nearest coastline. NJ and KP photographed and reconfirmed the sighting, along with five other members of the DBF at the same location on 8 February 2016.

### Taiga Flycatcher Ficedula albicilla (Pallas, 1811)

Taiga Flycatcher Ficedula albicilla can be easily mistaken with the recently split subspecies Red-breasted Flycatcher F. Parva (Rasmussen & Anderton 2005). It is a winter migrant to India and its distribution is mainly in northeastern, eastern, and central India, the Eastern Ghats (hereafter referred to as EG) reaching up to western Maharashtra and Goa (Rasmussen & Anderton 2005; Grimmett et al. 2014). No sightings were recorded from Gujarat State until 2011 from the Saurashtra region (Ganpule 2013). On 13 January 2013, NJ photographed the species in PWS from a trail near the Mahal campsite. Records in 2014, 2017, and 2018 from PWS during the winter suggest that the Taiga Flycatcher is a common winter visitor in Dangs forests. Apart from Dangs, the species has been recorded from Gir NP, Sagai, Rajpipla, Morbi, Rajkot, Thol WS, and Girnar WS from October to March in the state (Ganpule 2014a).

## Large-tailed Nightjar *Caprimulgus macrurus* Horsfield, 1821

On 6 April 2013, after surveying the trail in

- OTO

#### Table 1. Consolidated checklist of the birds of Surat-Dangs over 75 years (1944–2020).

**Data set:** 1—Ali S. (1954–55) & Shull (1962) | 2—Worah (1991) | 3—Singh et al. (2000) | 4—Trivedi (2003) | 5—NJ (2012–2013) | 6—NJ & KP (2015–2016) | 7—DBF 2016 | 8—DBF 2017 | 9—DBF 2018 | 10—eBird sightings | 11—Published Articles

Published article: A—Jat (2015) | B—Patel et al. (2017) | C—Maheria et al. (2018) | D—Patel (2017a) | E—McMaster A.S. (1871) | F—Bharti (2017).

Guild: C-Carnivore | AQ-Aquatic | I-Insectivore | F-Frugivore | O-Omnivore | G-Granivore | N-Nectarivore

Habitat Preference: FIS—Forest-Interior Species | FES—Forest-Edge Sepcies | IES—Interior-Edge Species (used by Worah (1991) for her study) IUCN Status: LC—Least Concern | DD—Data Deficient | NT—Near Threatened | VU—Vulnerable | EN—Endangered | CR—Critically Endangered Local Status: R—Resident | WV—Winter Visitor | MV—Monsoon Visitor | PV—Passage Visitor | SV—Summer Visitor | VAG—Vagrant | UNK— Unknown

**Note:** we have followed Praveen et al. (2020) for nomenclature. (Exceptions: We have considered Black-eared Kite *Milvus lineatus* and Black Kite *Milvus migrans*, Barbary Falcon *Falco (peregrinus) pelegrinoides* and Peregrine Falcon *Falco peregrinus*, Hume's Whitethroat *Sylvia althaea* and Lesser Whitethroat *Sylvia curruca* as separate species.)

Common name	Scientific name	Guild	Local name	Habitat preference	IUCN Status	Local status	1	2	3	4	5	6	7	8	9	10	11
Order Accipitriformes																	
Family Accipitridae																	
Shikra	Accipiter badius	С	Shashina	FIS	LC	R	+	+	+	+	+	+	+	+	+	+	
Eurasian Sparrowhawk	Accipiter nisus	с			LC	wv	+	-	-	-	-	-	-	-	+	+	
Greater Spotted Eagle	Clanga clanga	с			VU	WV	-	-	-	-	-	+	-	-	-	-	
Bonelli's Eagle	Aquila fasciata	С			LC	R	-	-	-	-	-	+	-	-	+	+	
Tawny Eagle	Aquila rapax	С			VU	R	+	-	-	+	-	-	-	-	-	-	
White-eyed Buzzard	Butastur teesa	С			LC	R	+	-	-	+	+	+	+	-	+	+	
Common Buzzard	Buteo buteo	С			LC	WV	-	-	-	-	-	-	-	-	-	+	
Long-legged Buzzard	Buteo rufinus	С			LC	WV	-	-	-	-	-	+	-	-	-	+	
Short-toed Snake Eagle	Circaetus gallicus	с			LC	R	+	+	-	-	+	+	-	+	-	+	
Eastern Marsh Harrier	Circus spilonotus	С			LC	wv	+	-	-	-	-	-	-	-	-	-	
Pallid Harrier	Circus macrourus	с			NT	WV	+	+	-	-	-	-	-	-	-	+	
Montagu's Harrier	Circus pygargus	С			LC	WV	+	-	-	-	-	-	-	-	-	+	
Black-winged Kite	Elanus caeruleus	с			LC	R	+	+	-	+	+	+	+	+	-	+	
White-rumped Vulture	Gyps bengalensis	с	Gidh		CR	R	+	+	+	+	+	-	-	-	-	+	
Indian Vulture	Gyps indicus	С	Gidh		CR	R	+	-	-	+	-	+	-	-	-	+	
Brahminy Kite	Haliastur indus	С			LC	R	+	-	-	-	+	-	-	-	-	-	
Booted Eagle	Hieraaetus pennatus	с			LC	WV	-	-	-	-	-	+	-	-	-	+	
Grey-Headed Fish Eagle	Haliaeetus ichthyaetus	с			NT	R	-	-	-	-	+	-	-	-	-	-	
Black Eagle	lctinaetus malaiensis	С			LC	R	-	-	-	+	+	-	-	-	-	-	
Black-eared Kite	Milvus lineatus	С	Shamdi		LC	WV	-	-	-	-	-	-	-	-	+	-	
Black Kite	Milvus migrans	С	Shamdi		LC	R	+	+	+	-	+	-	-	+	-	+	
Egyptian Vulture	Neophron percnopterus	с			EN	R	+	-	-	-	-	-	-	-	-	-	
Crested Hawk Eagle	Nisaetus cirrhatus	С			LC	R	+	-	-	-	-	+	-	+	-	+	
Oriental Honey- Buzzard	Pernis ptilorhynchus	с	Madhiyo/ Duggho		LC	R	+	+	-	+	+	+	+	+	+	+	
Crested Serpent Eagle	Spilornis cheela	с	Kokhi	IES	LC	R	+	+	+	+	+	+	+	+	+	+	
Order Anseriformes																	
Family Anatidae																	
Common Teal	Anas crecca	AQ			LC	WV	-	-	-	-	-	-	+	-	-	+	

### Jambu & Patel

Common name	Scientific name	Guild	Local name	Habitat preference	IUCN Status	Local status	1	2	3	4	5	6	7	8	9	10	11
Indian Spot-billed Duck	Anas poecilorhyncha	AQ	Batak		LC	R	-	-	-	-	-	-	+	-	-	+	
Lesser Whistling Duck	Dendrocygna javanica	AQ	Batak		LC	R	-	-	-	-	+	-	-	-	-	-	
Knob-billed Duck	Sarkidiornis melanotos	AQ			LC	R	-	-	-	-	-	-	-	-	-	+	
Order Apodiformes																	
Family Apodidae																	
Indian House Swift	Apus affinis	I	Abholi		LC	R	-	+	-	-	-	-	-	+	-	+	
Asian Palm Swift	Cypsiurus balasiensis	I	Abholi		LC	R	-	+	+	-	-	-	-	+	-	+	
Alpine Swift	Tachymarptis melba	Ι	Abholi		LC	R	+	-	-	+	+	-	-	+	-	+	
Family Hemiprocnidae																	
Crested Treeswift	Hemiprocne coronata	Ι			LC	R	+	+	+	+	+	+	+	-	-	+	
Order Bucerotiformes																	
Family Bucerotidae																	
Indian Grey Hornbill	Ocyceros birostris	F	Bhenas	FIS	LC	R	+	+	+	+	+	+	+	-	+	+	
family Upupidae																	
Common Hoopoe	Upupa epops	I	Sagarfani		LC	R	-	-	+	+	+	+	-	-	+	+	
Order Caprimulgiformes																	
Family Caprimulgidae																	
Indian Nightjar	Caprimulgus asiaticus	I			LC	R	-	-	+	+	-	+	-	+	-	+	
Jungle Nightjar	Caprimulgus indicus	Ι	Таари		LC	R	+	+	-	+	-	+	-	-	-	-	
Large-tailed Nightjar	Caprimulgus macrurus	Ι			LC	R	-	-	-	-	+	-	-	-	-	+	
Syke's Nightjar	caprimulgus mahrattensis	I			LC	R	-	-	-	-	-	-	-	-	-	+	
Order Charadriiformes																	
Family Burhinidae																	
Indian Thick-Knee	Burhinus indicus	I			LC	R	+	-	-	-	-	-	-	-	-	+	
Great Thick-knee	Esacus recurvirostris	Ι			NT	R	-	-	-	-	-	-	-	-	-	+	
Family Charadriidae																	
Red-wattled Lapwing	Vanellus indicus	AQ	Titodi		LC	R	-	-	+	+	+	+	+	+	-	+	
Yellow-wattled Lapwing	Vanellus malabaricus	AQ	Titodi		LC	R	-	-	-	-	-	-	-	-	-	+	
Family Laridae																	
Gull-billed Tern	Gelochelidon nilotica	AQ			LC	WV	-	-	-	-	-	+	-	-	-	-	
River Tern	Sterna aurantia	AQ			NT	R	-	-	-	-	-	+	-	-	-	+	
Family Recurvirostridae																	
Black-winged Stilt	Himantopus himantopus	AQ			LC	R	-	+	-	-	-	+	-	-	-	+	
Family Scolopacidae																	
Common Sandpiper	Actitis hypoleucos	AQ	Titodi	IES	LC	WV	-	+	+	+	+	+	+	+	+	+	
Wood Sandpiper	Tringa glareola	AQ	Titodi		LC	WV	-	-	-	-	-	-	-	+	-	+	
Common Greenshank	Tringa nebularia	AQ			LC	WV	-	-	-	-	-	-	-	+	-	+	
Green Sandpiper	Tringa ochropus	AQ	Titodi		LC	WV	+	+	+	+	+	-	-	+	-	+	

Common name	Scientific name	Guild	Local name	Habitat preference	IUCN Status	Local status	1	2	3	4	5	6	7	8	9	10	11
Marsh Sandpiper	Tringa stagnatilis	AQ	Titodi		LC	WV	-	-	-	-	+	-	-	+	-	+	
Common Redshank	Tringa totanus	AQ			LC	WV	-	-	-	-	-	-	-	+	-	+	
Family Turnicidae																	
Barred Buttonquail	Turnix suscitator	0			LC	R	-	-	-	+	+	+	-	-	-	-	
Order Ciconiiformes																	
Family Ciconiidae																	
Asian Openbill	Anastomus oscitans	AQ			LC	R	-	-	-	-	-	+	-	+	-	+	
European White Stork	Ciconia ciconia	AQ			LC	wv	+	-	-	-	-	-	-	-	-	-	
Wolly-necked Stork	Ciconia episcopus	AQ			VU	R	+	+	-	-	-	-	-	-	-	-	
Painted Stork	Mycteria leucocephala	AQ			NT	wv	+	-	-	-	-	-	-	-	-	-	
Order Columbiformes																	
Family Columbidae																	
Asian Emerald Dove	Chalcophaps indica	F	Nir/Nil holo	FIS	LC	R	+	+	-	+	+	+	-	+	+	+	
Nilgiri Wood Pigeon	Columba elphinstonii	F			VU	R	-	-	-	-	-	+	-	-	-	-	
Rock Pigeon	Columba livia	G	Pareva		LC	R	+	+	-	+	+	+	+	-	-	+	
Spotted Dove	Streptopelia chinensis	G	Holi	IES	LC	R	+	+	+	+	+	+	+	-	+	+	
Laughing Dove	Streptopelia senegalensis	G	Hasti Holi	FES	LC	R	-	+	+	-	+	+	+	-	+	+	
Eurasian Collared Dove	Streptopelia decaocto	G	Holi		LC	R	-	-	+	+	-	+	-	+	+	+	
Oriental Turtle Dove	Streptopelia orientalis	G	Holi		LC	wv	+	+	-	+	+	+	-	+	-	+	
Red Collared Dove	Streptopelia tranquebarica	G	Holi		LC	R	-	-	-	-	+	-	+	+	-	+	
Grey-fronted Green Pigeon	Treron affinis	F		FIS	LC	R	-	-	+	-	-	-	-	-	-	-	
Yellow-footed Green Pigeon	Treron phoenicopterus	F	Halid/Harod	FIS	LC	R	+	+	+	+	+	+	+	-	+	+	
Order Coraciiformes																	
Family Alcedinidae																	
Common Kingfisher	Alcedo atthis	AQ	Dhindha		LC	R	-	+	-	+	+	+	+	+	+	+	
Pied Kingfisher	Ceryle rudis	С	Dhindhla		LC	R	-	-	+	-	+	-	-	+	-	+	
Oriental Dwarf Kingfisher	Ceyx erithaca	AQ	Dhindhla		LC	MV	-	-	-	-	-	-	-	-	-	-	Α
Black-capped Kingfisher	Halcyon pileata	AQ			LC	R	+	-	-	-	-	-	-	-	-	+	
White-throated Kingfisher	Halcyon smyrnensis	AQ	Dhindhla	FES	LC	R	-	+	+	+	+	+	+	+	+	+	
Stork-billed Kingfisher	Pelargopsis capensis	AQ			LC	R	+	-	-	-	-	-	-	-	-	-	
Family Coraciidae																	
Indian Roller	Coracias benghalensis	I	Tashliyo	FES	LC	R	+	+	-	+	+	+	+	-	+	+	
Eurasian Roller	Coracias garrulus	I		FES	LC	PV	-	-	-	-	-	+	-	-	-	+	
Family Meropidae																	
Green Bee-eater	Merops orientalis	I	Pirvit	FES	LC	R	+	+	+	+	+	+	+	+	+	+	
Blue-cheeked Bee- eater	Merops persicus	I	Pirvit		LC	PV	-	-	-	-	-	-	-	-	-	+	
Blue-tailed Bee- eater	Merops philippinus	I	Pirvit		LC	PV	-	-	+	-	-	-	-	-	-	+	
Blue-bearded Bee- eater	Nyctyornis athertoni	I			LC	R	+	-	-	-	-	-	-	-	-	-	



**0**79

Common name	Scientific name	Guild	Local name	Habitat preference	IUCN Status	Local status	1	2	3	4	5	6	7	8	9	10	11
Order Cuculiformes																	
Family Cuculidae																	
Grey-bellied Cuckoo	Cacomantis passerinus	I			LC	SV	-	-	-	-	-	-	+	-	-	+	
Banded Bay cuckoo	Cacomantis sonneratii	I			LC	R	+	-	-	-	-	-	-	-	-	+	
Greater Coucal	Centropus sinensis	с	Kakad Kumbhariyo	IES	LC	R	+	+	-	+	+	+	+	+	+	-	
Pied Cuckoo	Clamator jacobinus	I			LC	SV	-	-	+	-	-	+	+	-	-	-	
Indian Cuckoo	Cuculus micropterus	I		FIS	LC	SV	+	+	+	+	-	-	-	-	+	+	
Lesser Cuckoo	Cuculus poliocephalus	I			LC	PV	+	-	-	-	-	-	-	-	-	-	
Asian Koel	Eudynamys scolopaceus	0	Kohoo	IES	LC	R	-	+	+	+	+	+	-	+	-	+	
Common Hawk Cuckoo	Hierococcyx varius	I	Pipida	IES	LC	R	+	+	+	+	+	+	-	+	-	+	
Blue-faced Malkoha	Phaenicophaeus viridirostris	I			LC	R	-	-	-	-	-	-	+	-	-	-	
Fork-Tailed Drongo Cuckoo	Surniculus dicruroides	I			LC	SV	-	-	-	-	-	-	-	-	-	+	
Sqaure-tailed Drongo Cuckoo	Surniculus lugubris	I			LC	SV	-	-	+	-	-	-	-	-	-	-	
Sirkeer Malkoha	Taccocua leschenaultii	I			LC	R	+	-	+	-	-	-	-	-	-	+	
Order Falconiformes																	
Family Falconidae																	
Amur Falcon	Falco amurensis	С			LC	PV	-	-	-	-	-	-	-	-	-	+	
Barbary Falcon	Falco (peregrinus) pelegrinoides	с			LC	WV	-	-	-	-	-	+	-	-	-	-	
Peregrine Falcon	Falco peregrinus	С			LC	R	-	-	-	-	+	+	+	-	-	+	
Eurasian Hobby	Falco subbuteo	С			LC	WV	-	+	-	+	-	+	-	-	-	-	
Common Kestrel	Falco tinnunculus	С			LC	WV	-	+	-	+	+	+	-	-	-	+	
Order Galliformes																	
Family Phasianidae																	
Blue-breasted Quail	Synoicus chinensis	G			LC	R	-	-	-	-	-	-	-	-	-	-	В
Common Quail	Coturnix coturnix	G	Lavri		LC	WV	+	-	-	-	-	-	-	-	-	-	
Painted Francolin	Francolinus pictus	G	Titar	FES	LC	R	+	+	+	+	-	+	-	-	-	+	
Grey Francolin	Francolinus pondicerianus	G			LC	R	-	-	-	-	-	-	-	+	-	+	
Red Spurfowl	Galloperdix spadicea	0	Jungli Mardho/ Kukdo	FIS	LC	R	+	+	+	-	-	+	-	-	-	+	
Red Junglefowl	Gallus gallus	0	Jungli Mardho/ Kukdo	FIS	LC	R	-	-	-	-	-	+	-	-	-	+	
Grey Junglefowl	Gallus sonneratii	0	Jungli Mardho/ Kukdo	FIS	LC	R	+	+	+	+	+	+	-	-	+	+	
Indian Peafowl	Pavo cristatus	0	Mor	FIS	LC	R	+	+	+	+	+	+	-	+	+	+	
Jungle Bush Quail	Perdicula asiatica	G		IES	LC	R	+	+	+	-	-	-	-	-	-	+	
Order Gruiformes																	
Family Gruidae																	
Sarus Crane	Antigone antigone	0			VU	wv	-	-	-	-	-	-	-	-	-	+	
Common Crane	Grus grus	0	Karkucha		LC	wv	-	-	-	-	-	-	-	-	-	+	

Common name	Scientific name	Guild	Local name	Habitat preference	IUCN Status	Local status	1	2	3	4	5	6	7	8	9	10	11
Family Rallidae																	
White-breasted Waterhen	Amaurornis phoenicurus	AQ	Kuwa		LC	R	+	+	+	+	-	-	-	+	+	+	
Eurasian Coot	Fulica atra	AQ			LC	R	-	-	-	-	+	+	-	-	-	-	
Order Passeriformes																	
Family Acrocephalidae																	
Byth's Reed Warbler	Acrocephalus dumetorum	I			LC	wv	+	-	-	-	-	+	-	-	-	+	
Large-billed Reed Warbler	Acrocephalus orinus	I			DD	PV	-	-	-	-	-	-	-	-	-	-	с
Clamorous Reed Warbler	Acrocephalus stentoreus	I			LC	wv	-	-	-	-	-	+	+	-	-	+	
Booted Warbler	Iduna caligata	I			LC	WV	+	-	-	-	-	+	-	-	-	+	
Sykes's Warbler	Iduna rama	I			LC	WV	+	-	-	-	-	-	-	-	-	-	
Family Aegithinidae																	
Common lora	Aegithina tiphia	I	Shirishot	IES	LC	R	+	+	+	+	+	+	+	+	+	+	
Family Alaudidae																	
Rufous-tailed Lark	Ammomanes phoenicura	0			LC	R	+	-	-	-	-	+	-	-	-	+	
Skye's Short-toed Lark	Calandrella dukhunensis	I					+	-	+	-	-	-	-	-	-	-	
Ashy-crowned Sparrow Lark	Eremopterix griseus	G			LC	R	-	-	-	-	-	-	-	-	-	+	
Crested Lark	Galerida cristata	0			LC	R	-	-	-	-	-	-	-	-	-	+	
Indian Bushlark	Mirafra erythroptera	0			LC	R	-	-	-	-	-	-	-	-	-	+	
Family Artamidae																	
Ashy Woodswallow	Artamus fuscus	I		IES	LC	R	-	+	-	-	+	+	-	-	-	+	
Family Campephagidae																	
Large Cuckooshrike	Coracina macei	I	Gaekwad	IES	LC	R	+	+	+	+	+	+	+	-	-	+	
Black-headed Cuckooshrike	Lalage melanoptera	I			LC	SV	-	-	+	+	-	-	-	-	+	+	
Small Minivet	Pericrocotus cinnamomeus	I		IES	LC	R	+	+	+	+	+	+	+	+	+	+	
White-bellied Minivet	Pericrocotus erythropygius	I			LC	UNK	-	-	-	-	-	-	-	+	-	-	
Rosy Minivet	Pericrocotus roseus	I				VAG	-	-	-	-	-	-	-	-	-	-	D
Orange Minivet	Pericrocotus flammeus	I		FIS	LC	R	+	+	+	+	+	+	+	-	+	+	
Family Chloropseidae																	
Golden-fronted Leafbird	Chloropsis aurifrons	0	Nilfesa	FIS	LC	R	+	+	+	+	+	+	+	+	+	+	
Jerdon's Leaf Bird	Chloropsis jerdoni	0	Nilfesa	IES	LC	R	-	+	-	-	+	+	+	-	+	+	
Family Cisticolidae																	
Zitting Cisticola	Cisticola juncidis	I			LC	R	-	-	-	-	-	-	-	+	-	+	
Common Tailorbird	Orthotomus sutorius	I	Darjido/ Liliyo/Tilliyo	IES	LC	R	+	+	+	+	+	+	+	+	+	+	
Rufous-fronted Prinia	Prinia buchanani	I			LC	R	-	-	-	-	-	-	-	-	-	+	
Graceful Prinia	Prinia gracilis	I			LC	R	+	-	-	-	-	-	-	-	-	-	
Grey-breasted Prinia	Prinia hodgsonii	I		IES	LC	R	-	+	+	+	+	-	-	-	+	+	
Plain Prinia	Prinia inornata	I			LC	R	-	-	-	-	-	+	+	+	+	+	
Ashy Prinia	Prinia socialis	I		FIS	LC	R	-	+	-	+	-	+	+	-	-	+	



Common name	Scientific name	Guild	Local name	Habitat preference	IUCN Status	Local status	1	2	3	4	5	6	7	8	9	10	11
Jungle Prinia	Prinia sylvatica	I			LC	R	+	-	-	-	+	+	-	-	-	+	
Family Corvidae																	
Large-billed Crow	Corvus macrorhynchos	0	Kagdo	FES	LC	R	-	+	+	+	+	+	+	-	+	+	
House Crow	Corvus splendens	0	Kagdo		LC	R	+	+	+	+	+	+	-	-	-	+	
White-bellied Treepie	Dendrocitta leucogastra	0			LC	UNK	-	-	-	-	-	-	-	-	-	-	E
Rufous Treepie	Dendrocitta vagabunda	0	Khasa/ Karooli	IES	LC	R	+	+	+	+	+	+	+	+	+	+	
Family Dicaeidae																	
Thick-billed Flowerpecker	Dicaeum agile	0	Chik-Chika		LC	R	+	+	+	+	+	+	+	+	+	+	
Pale-billed Flowerpecker	Dicaeum erythrorhynchos	0	Chik-Chika	IES	LC	R	+	+	+	+	+	+	+	+	+	+	
Family Dicruridae																	
White-bellied Drongo	Dicrurus caerulescens	I	Kabri Bandoli	IES	LC	R	+	+	+	+	+	+	+	+	+	+	
Ashy Drongo	Dicrurus Ieucophaeus	I			LC	wv	+	-	+	+	+	+	+	-	+	+	
Black Drongo	Dicrurus macrocercus	I	Kali Bandoli	FES	LC	R	-	+	+	+	+	+	+	-	+	+	
Greater Racket- tailed Drongo	Dicrurus paradiseus	I	Bhingraj	IES	LC	R	+	+	+	+	+	+	+	-	+	+	
Family Emberizidae																	
Black-headed Bunting	Emberiza melanocephala	0			LC	WV	-	-	-	-	-	-	-	+	-	+	
Crested Bunting	Emberiza lathami				LC	R	-	-	-	-	-	-	-	-	-	+	
Family Estrildidae																	
Red Avadavat	Amandava amandava	0			LC	R	-	-	+	-	+	-	-	-	-	-	
Green Avadavat	Amandava formosa	0			VU	R	-	-	+	-	-	-	-	-	-	-	
Indian Silverbill	Euodice malabarica	0			LC	R	-	-	-	-	-	+	-	+	-	+	
Tricoloured Munia	Lonchura malacca	0			LC	R	-	-	-	-	+	-	-	-	-	-	
Scaly-breasted Munia	Lonchura punctulata	0	Jhora		LC	R	-	-	+	-	+	+	-	-	-	+	
White-rumped Munia	Lonchura striata	0	Jharu		LC	R	+	-	-	+	+	+	-	-	-	+	
Family Fringillidae																	
Common Rosefinch	Carpodacus erythrinus	G			LC	WV	+	-	-	+	+	-	-	-	-	+	
Family Hirundinidae																	
Red-rumped Swallow	Cecropis daurica	I			LC	R	+	+	-	+	+	+	+	+	+	+	
Barn Swallow	Hirundo rustica	I			LC	WV	-	-	-	-	+	+	+	-	+	+	
Wire-tailed Swallow	Hirundo smithii	I			LC	R	-	-	-	-	+	+	-	+	-	+	
Streak-throated Swallow	Petrochelidon fluvicola	I			LC	R	-	-	-	-	-	+	-	-	-	+	
Dusky Crag Martin	Ptyonoprogne concolor	I			LC	R	+	+	-	+	-	+	+	+	-	+	
Eurasian Crag Martin	Ptyonoprogne rupestris	I			LC	WV	+	-	-	+	-	+	-	-	-	-	
Plain sand Martin/ Grey-throated Martin	Riparia chinensis	I			LC	R	-	-	+	-	-	-	-	-	-	+	
Family Laniidae																	
Brown Shrike	Lanius cristatus	I			LC	WV	+	-	-	+	+	+	-	-	-	+	
Masked Shrike	Lanius nubicus	1			LC	VAG	-	-	-	-	-	-	-	-	-	-	F

	Jam	bu &	Patel	
--	-----	------	-------	--

ÖIJ

Common name	Scientific name	Guild	Local name	Habitat preference	IUCN Status	Local status	1	2	3	4	5	6	7	8	9	10	11
Long-tailed Shrike	Lanius schach	I			LC	R	+	-	+	+	+	+	-	-	-	+	
Bay-backed Shrike	Lanius vittatus	I	Kanchya		LC	R	-	-	-	-	-	+	-	+	+	+	
Family Leiothrichidae																	
Common Babbler	Argya caudata	Ι			LC	R	-	-	-	-	+	-	+	-	+	+	
Large Grey Babbler	Argya malcolmi	I			LC	R	-	-	-	-	-	-	-	+	-	+	
Jungle Babbler	Argya striata	I	Khigdo	IES	LC	R	+	+	+	+	+	+	+	-	+	+	
Family Monarchidae																	
Black-naped Monarch	Hypothymis azurea	Ι		FIS	LC	R	+	+	+	+	+	+	+	+	+	+	
Indian Paradise- flycatcher	Terpsiphone paradisi	Ι	Dudhraj	IES	LC		+	+	+	+	+	+	+	+	+	+	
Family Motacillidae																	
Tawny Pipit	Anthus Campestris	I			LC	WV	-	-	-	-	-	-	-	-	-	+	
Olive-backed Pipit	Anthus hodgsoni	I			LC	WV	+	-	-	-	-	+	-	-	-	-	
Paddyfield Pipit	Anthus rufulus	I			LC	R	-	-	-	-	-	-	-	-	+	+	
Tree Pipit	Anthus trivialis	I			LC	WV	+	-	-	+	+	+	+	+	-	+	
Forest Wagtail	Dendronanthus indicus	0			LC	WV	+	-	+	-	-	-	-	-	-	+	
White Wagtail	Motacilla alba	AQ			LC	WV	-	+	-	+	+	+	+	+	+	+	
Grey Wagtail	Motacilla cinerea	AQ	Titvi	FIS	LC	WV	+	+	-	+	+	+	+	+	+	+	
Citrine Wagtail	Motacilla citreola	AQ			LC	WV	+	-	-	+	+	+	+	-	-	+	
Western Yellow Wagtail	Motacilla flava	AQ			LC	WV	-	-	+	-	+	+	+	-	+	+	
White-browed Wagtail	Motacilla maderaspatensis	AQ			LC	R	-	-	-	-	-	-	-	-	-	+	
Family Muscicapidae																	
Brown Rock Chat	Oenanthe fusca	I			LC	R	-	-	-	-	-	+	-	+	-	+	
White-rumped Shama	Copsychus malabaricus	I		FIS	LC	R	+	+	+	+	+	+	-	+	+	+	
Oriental Magpie Robin	Copsychus saularis	Ι	Khaprya chor	IES	LC	R	+	+	+	+	+	+	+	-	+	+	
Tickell's Blue Flycatcher	Cyornis tickelliae	Ι	Titari	IES	LC	R	+	+	+	+	+	+	+	+	+	+	
Verditer Flycatcher	Eumyias thalassinus	Ι	Titari	FIS	LC	WV	-	+	+	+	+	+	+	+	+	+	
Taiga Flycatcher	Ficedula albicilla	I	Titari		LC	WV	-	-	-	-	+	+	-	+	+	+	
Red-breasted Flycatcher	Ficedula parva	Ι	Titari	IES	LC	WV	+	+	+	+	+	+	+	+	+	+	
Ultramarine flycatcher	Ficedula superciliaris	Ι	Titari		LC	WV	-	+	-	-	-	+	+	+	+	+	
Bluethroat	Luscinia svecica	Ι			LC	WV	-	-	-	-	-	+	+	+	-	+	
Blue-capped Rock Thrush	Monticola cinclorhyncha	Ι			LC	WV	+	-	-	+	+	-	-	+	-	+	
Blue Rock Thrush	Monticola solitarius	Ι			LC	WV	+	-	-	+	-	-	-	+	-	+	
Asian Brown Flycatcher	Muscicapa dauurica	I	Titari		LC	WV	+	+	-	-	-	+	+	+	+	+	
Rusty-tailed Flycatcher	Ficedula ruficauda	Ι			LC	WV	-	-	-	-	-	-	-	+	-	-	
Malabar Whistling Thrush	Myophonus horsfieldii	Ι		FIS	LC	R	+	+	-	+	-	+	+	+	+	+	
Black Redstart	Phoenicurus ochruros	Ι		IES	LC	WV	-	+	-	+	+	-	-	+	-	+	
Pied bushchat	Saxicola caprata	I			LC	R	-	-	-	-	-	+	+	-	-	+	
Siberian Stonechat	Saxicola maurus	Ι			LC	WV	+	-	-	-	-	+	-	+	-	+	

Common name	Scientific name	Guild	Local name	Habitat preference	IUCN Status	Local status	1	2	3	4	5	6	7	8	9	10	11
Indian Robin	Copsychus fulicatus	I			LC	R	+	-	-	+	-	+	+	-	-	+	
Family Nectariniidae																	
Vigor's Sunbird	Aethopyga vigorsii	Ν	Choohi	FIS	LC	R	+	+	+	+	+	+	+	+	+	+	
Purple Sunbird	Cinnyris asiaticus	Ν	Choohi	IES	LC	R	+	+	+	+	+	+	+	+	+	+	
Purple-rumped Sunbird	Leptocoma zeylonica	N	Choohi		LC	R	-	-	+	+	+	+	+	+	-	+	
Family Oriolidae																	
Indian Golden Oriole	Oriolus kundoo	0	Haldiya		LC	R	+	+	+	+	+	+	+	+	+	+	
Black-hooded Oriole	Oriolus xanthornus	0	Haldiya	IES	LC	R	+	+	+	+	+	+	+	+	+	+	
Family Paridae																	
White-naped Tit	Machlolophus nuchalis	I			VU	R	-	-	-	-	-	-	-	-	-	+	
Indian Yellow Tit	Machlolophus aplonotus	I			LC	R	+	-	-	-	-	+	+	+	-	+	
Great Tit/ Cinereous Tit	Parus cinereus	I	Bibi Chowdhra	IES	LC	R	+	+	+	+	+	+	+	-	+	+	
Family Passeridae																	
Yellow-throated Sparrow	Gymnoris xanthocollis	0	Chivan Sakhar	IES	LC	R	+	+	+	+	+	+	+	+	+	+	
House Sparrow	Passer domesticus	G			LC	R	+	+	+	+	+	+	+	+	-	+	
Family Pellorneidae																	
Brown-cheeked Fulvetta/ Quaker Tit Babbler	Alcippe poioicephala	I		FIS	LC	R	+	+	+	+	+	+	+	-	+	+	
Puff-throated Babbler	Pellorneum ruficeps	I		FIS	LC	R	+	+	+	+	-	+	-	-	+	+	
Family Phylloscopidae																	
Common Chiffchaff	Phylloscopus collybita	I			LC	WV	-	-	-	+	+	+	-	-	-	+	
Sulphur-bellied Warbler	Phylloscopus griseolus	I		IES	LC	WV	+	-	-	+	+	+	+	+	-	+	
Hume's Leaf Warbler	Phylloscopus humei	I		IES	LC	WV	+	-	-	-	-	+	-	-	-	+	
Yellow-browed Warbler	phylloscopus inornatus	I		IES	LC	WV	-	+	-	+	-	-	-	-	-	-	
Green Warbler	Phylloscopus nitidus	I		IES	LC	PV	+	-	-	-	-	+	+	+	-	+	
Western Crowned Warbler	Phylloscopus occipitalis	I		IES	LC	wv	+	-	-	+	-	-	-	-	-	-	
Greenish Warbler	Phylloscopus trochiloides	Ι		IES	LC	WV	+	+	-	+	+	+	+	-	-	+	
Tytler's leaf Warbler	Phylloscopus tytleri	I		IES	LC	WV	+	-	-	-	-	-	-	-	-	-	<u> </u>
Family Pittidae																	
Indian Pitta	Pitta brachyura	I	Gofli		LC	SV	-	+	+	+	+	-	-	+	+	+	
Family Ploceidae																	
Baya Weaver	Ploceus Philippinus	G	Sugri		LC	R	-	-	-	-	-	-	-	-	-	+	
Family Pycnonotidae																	
Red-vented Bulbul	Pycnonotus cafer	0	Bulbuliyo/ Pistolia/ phesra	FES	LC	R	+	+	+	+	+	+	+	+	+	+	
Red-Whiskered Bulbul	Pycnonotus jocosus	0			LC	R	+	-	-	-	-	+	+	+	+	+	
White-eared Bulbul	Pycnonotus leucotis	0			LC	R	-	-	-	-	+	+	+	+	-	+	
White-Browed Bulbul	Pycnonotus luteolus	0		IES	LC	R	-	+	-	-	-	-	-	-	-	+	

Jambu & Patel	Jam	bu &	Patel	
---------------	-----	------	-------	--

**0**77

Common name	Scientific name	Guild	Local name	Habitat preference	IUCN Status	Local status	1	2	3	4	5	6	7	8	9	10	11
Family Rhipiduridae																	
White-spotted Fantail	Rhipidura albogularis	I		IES	LC	R	+	-	+	-	-	-	-	-	-	+	
White-browed Fantail	Rhipidura aureola	I		IES	LC	R	-	-	+	+	+	+	-	-	-	+	
White-throated fantail	Rhipidura albicollis						-	-	+	-	-	-	-	-	-	-	
Family Sittidae																	
Velvet-fronted Nuthatch	Sitta frontalis	I			LC	R	+	+	-	+	-	+	+	-	-	+	
Family Stenostiridae																	
Grey-headed Canary Flycatcher	Culicicapa ceylonensis	I	Titari	FIS	LC	wv	-	+	+	+	+	+	+	-	+	+	
Family Sturnidae																	
Bank Myna	Acridotheres ginginianus	0	Kabar	FES	LC	R	-	-	-	-	+	-	-	-	-	+	
Common Myna	Acridotheres tristis	0	Kabar	FES	LC	R	+	+	+	+	+	+	-	-	-	+	
Asian Pied Starling	Gracupica contra	0			LC	R	-	-	+	-	-	-	-	-	-	-	
Rosy Starling	Pastor roseus	0			LC	WV	-	-	+	-	-	+	-	+	-	+	
Chestnut-tailed Starling	Sturnia malabarica	0			LC	WV	-	-	-	-	-	-	-	-	-	+	
Brahminy Starling	Sturnia pagodarum	0		FES	LC	R	-	+	+	-	-	+	-	+	-	+	
Family Sylviidae																	
Yellow-eyed Babbler	Chrysomma sinense	I			LC	R	-	+	-	-	-	-	-	+	-	+	
Hume's Whitethroat	Sylvia althaea	I			LC	WV	+	-	-	-	-	-	-	-	-	-	
Lesser Whitethroat	Sylvia curruca	Т			LC	WV	+	-	-	-	-	-	-	-	-	+	
Family Timaliidae																	
Tawny-bellied Babbler	Dumetia hyperythra	I			LC	R	+	-	+	+	+	+	-	+	+	+	
Indian Scimitar Babbler	Pomatorhinus horsfieldii	I		FIS	LC	R	+	+	+	+	-	+	+	-	+	+	
Family Turdidae																	
Indian Blackbird	Turdus simillimus	0			LC	SV	+	-	-	-	-	+	+	-	-	+	
Tickell's Thrush	Turdus unicolor	0			LC	WV	-	-	-	-	-	-	-	-	-	+	
Orange-headed Thrush	Geokichla citrina	0		FIS	LC	R	-	+	+	+	+	+	+	-	-	+	
Family Vangidae																	
Bar-winged Flycatcher Shrike	Hemipus picatus	I		FIS	LC	R	+	+	-	+	-	+	+	+	-	+	
Common Woodshrike	Tephrodornis pondicerianus	I	Valbafiya	FIS	LC	R	+	+	+	+	+	+	+	-	+	+	
Malabar Woodshrike	Tephrodornis sylvicola	I	Valbafiya		LC	R	+	-	-	-	-	-	-	-	-	-	
Large Woodshirke	Tephrodornis virgatus	I	Valbafiya		LC	R	-	+	-	-	-	-	-	-	-	-	
Family Zosteropidae																	
Oriental White-eye	Zosterops palpebrosus	I	Gharya	IES	LC	R	+	+	+	+	+	+	+	+	+	+	
Order Pelecaniformes																	
Family Ardeidae																	
Grey Heron	Ardea cinerea	AQ	Kabro baglo		LC	R	-	-	-	-	-	-	-	+	-	+	
Indian Pond Heron	Ardeola grayii	AQ	Dhokla	IES	LC	R	+	+	+	+	+	+	+	+	+	+	
Cattle Egret	Bubulcus ibis	AQ	Bag		LC	R	+	+	+	+	+	+	+	+	+	+	

Common name	Scientific name	Guild	Local name	Habitat	IUCN	Local	1	2	3	4	5	6	7	8	9	10	11
Striated Heron	Butorides striata	AQ		preference	Status LC	status R	+	-	-	+	-	Ļ	+	-	-	+	
	Ardea alba	-			LC		++	-+	-+		-	-					
Great Egret Little Egret	Egretta garzetta	AQ AQ	Bag	FES	LC	R R	++	++	+	- +	-	++	-+	+	-+	++	
-		AQ	Dag	FES	LC	UNK	Ŧ	Ŧ	-	-	-	+	-	-	Ŧ	+	
Western Reef Egret	Egretta gularis Ardea intermedia	AQ				R	+	-	-	+	+	+	+	+	-	+	
Intermediate Egret Family	Arueu intermedia	AQ				ĸ	Ŧ	-	-	-	-	Ŧ	- T	-	-	-	
Threskiornithidae																	
Glossy Ibis	Plegadis falcinellus	0	Kokanghar		LC	WV	-	-	-	-	-	-	-	-	+	+	
Red-naped Ibis	Pseudibis papillosa	0	Kokanghar		LC	R	+	+	+	+	+	+	+	-	+	+	
Black-headed Ibis	Threskiornis melanocephalus	0	Kokanghar		NT	WV	-	-	-	-	+	-	-	-	-	+	
Order Piciformes																	
Family Megalaimidae																	
Coppersmith Barbet	Psilopogon haemacephalus	F	Popli	FES	LC	R	+	+	+	+	+	+	+	+	+	+	
White-cheeked Barbet	Psilopogon viridis	F	Kukroos	FIS	LC	R	+	+	-	+	-	+	+	-	-	+	
Brown-headed Barbet	Psilopogon zeylanicus	F		IES	LC	R	+	+	+	+	+	+	+	-	+	+	
Family Picidae																	
White-naped Woodpecker	Chrysocolaptes festivus	I	Tirga		LC	R	+	-	-	+	-	+	+	-	+	+	
Greater Flameback	Chrysocolaptes guttacristatus	I	Tirga		LC	R	+	-	+	+	+	+	-	+	+	+	
Yellowfronted Woodpecker	Leiopicus mahrattensis	I	Tirga	IES	LC	R	+	+	+	+	+	+	+	+	+	+	
Brown-capped pygmy Woodpecker	Yungipicus nanus	I	Bobdi Tirga	FIS	LC	R	+	+	+	+	+	+	+	+	+	+	
Black-rumped Flameback /Lesser Goldenback	Dinopium benghalense	I	Tirga	IES	LC	R	+	+	+	+	+	+	+	-	+	+	
White-bellied Woodpecker	Dryocopus javensis	I	Hardiya Tirga	FIS	LC	R	+	+	+	+	+	+	-	+	-	+	
Heart-spotted Woodpecker	Hemicircus canente	ı	Tirga	FIS	LC	R	+	+	-	+	+	+	+	-	-	+	
Eurasian Wryneck	Jynx torquilla	I			LC	WV	-	-	-	-	-	-	-	+	-	+	
Rufous Woodpecker	Micropternus brachyurus	I	Tirga		LC	R	+	+	-	+	-	+	+	+	-	+	
Lesser Yellownape	Picus chlorolophus	I	Tirga	FIS	LC	R	+	+	-	+	-	-	-	-	-	+	
Streak-throated Woodpecker	Picus xanthopygaeus	I	Tirga		LC	R	-	-	-	-	+	-	-	-	-	-	
Order Podicipediformes																	
Family Podicipedidae																	
Little Grebe	Tachybaptus ruficollis	AQ			LC	R	-	+	-	+	+	+	+	-	-	+	
Order Psittaciformes																	
Family Psittaculidae																	
Plum-headed Parakeet	Psittacula cyanocephala	F	Tuhi/Popat	IES	LC	R	+	+	+	+	+	+	+	+	+	+	
Alexandrine Parakeet	Psittacula eupatria	F	Popat/ Hudo	IES	NT	R	+	+	+	+	+	+	+	+	+	+	
Rose-ringed Parakeet	Psittacula krameri	F	Popat	FES	LC	R	+	+	+	+	+	+	+	+	+	+	
Order Strigiformes																	
Family Strigidae																	

Common name	Scientific name	Guild	Local name	Habitat preference	IUCN Status	Local status	1	2	3	4	5	6	7	8	9	10	11
Short-eared Owl	Asio Flammeus	С	Duda		LC	WV	+	-	-	-	-	-	-	-	-	-	
Spotted Owlet	Athene brama	с	Chirbiliya Duda/ Chibri		LC	R	+	-	+	+	+	+	-	+	-	+	
Indian Eagle Owl	Bubo bengalensis	С	Motha Duda		LC	R	+	+	-	-	-	+	-	-	-	+	
Dusky Eagle Owl	Bubo coromandus	С			LC	R	-	-	+	-	-	-	-	-	-	-	
Jungle Owlet	Glaucidium radiatum	С	Kabra / Jungli Duda	FIS	LC	R	+	+	+	+	+	+	+	+	+	+	
Forest Owlet	Athene blewitti	С	Barik Thorpia Duda		EN	R	-	-	+	-	-	+	-	+	-	+	
Brown Fish Owl	Ketupa zeylonensis	С	Machimaar Dudo		LC	R	-	-	-	+	-	+	+	-	-	+	
Brown Hawk Owl	Ninox scutulata	С			LC	R	+	+	-	+	-	+	-	+	-	+	
Indian Scops Owl	Otus bakkamoena	С			LC	R	+	-	-	+	+	+	-	-	-	+	
Eurasian Scops Owl	Otus scops	С			LC	WV	-	-	+	-	-	-	-	-	-	-	
Oriental Scops Owl	Otus sunia	С			LC	R	-	-	-	-	-	+	-	-	-	+	
Brown Wood Owl	Strix leptogrammica	С			LC	R	-	-	-	+	+	+	-	-	-	+	
Mottled Wood Owl	Strix ocellata	С			LC	R	+	+	-	-	+	+	-	-	-	+	
Family Tytonidae																	
Common Barn Owl	Tyto alba	С	Chihar		LC	R	-	+	+	+	+	-	-	-	-	+	
Order Suliformes																	
Family Phalacrocoracidae																	
Indian Cormorant	Phalacrocorax fuscicollis	AQ			LC	wv	-	-	-	-	-	+	-	-	-	+	
Little Cormorant	Microcarbo niger	AQ	Kar		LC	wv	-	+	+	+	+	+	+	-	+	+	
Order Trogoniformes																	
Family Trogonidae																	
Malabar Trogon	Harpactes fasciatus	I	Bhishkhigar	FIS	LC	R	+	+	+	+	+	+	+	-	+	+	

compartment 7 of PWS, while resting at Waghdarda checkpost, a call of Nightjar was heard by NJ around 20.15h. The call was typical 'Chaunk Chaunk Chaunk....'. Immediately the call was tallied with the pre-recorded call and confirmed as a call of Large-tailed Nightjar. The sighting of Trivedi & Soni (2006) in Ratanmahal WS was the first record for the state; however, the species was not recorded by Trivedi & Soni (2006) from PWS. This record substantiated the range extension of Large-tailed Nightjar further south by approximately 90km. It is also a new record for PWS. Also, eight individuals of this species have been sighted by Mishra & Singh (2010) from the Phot Mahadev thorn forest in Kutch District. Ganpule (2016) mentioned this species as a rare winter visitor.

# Streak-throated Woodpecker *Picus xanthopygaeus* (J.E. & G.R. Gray, 1847)

On 6 April 2013, while walking a trail in compartment

56 of the Bardipada range, a green woodpecker foraging in bamboo thickets was observed by NJ. Knowing that it is not among the commonly found woodpeckers, photographs of the bird were taken immediately and identified as Streak-throated Woodpecker. This species was recorded from Shoolpaneshwar Wildlife Sanctuary, which delimits its southernmost range (Desai et al. 1993). Our record extends its range approximately by 40km towards the south, and it is also a new record for PWS. According to Ganpule (2016), the species is uncommon to a rare resident in the north to south forests of Gujarat but is not recorded elsewhere in the state.

# Rusty-tailed Flycatcher *Ficedula ruficauda* Swainson, 1838

One individual of *Ficedularuficauda* was photographed by Shailesh Gupta on 4 February 2017 during DBF 2017. This sighting is the first record from Dangs. Besides

Jambu & Patel

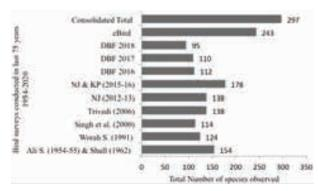


Figure 1. Number of species documented during different studies in Surat-Dangs landscape.

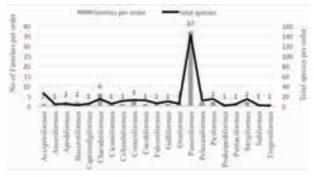


Figure 2. Family and order representation of Avifauna from the Surat-Dangs landscape.

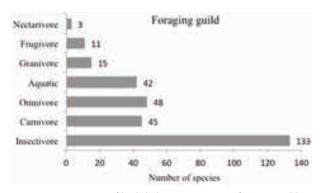


Figure 3. Composition of birds belonging to various foraging guilds in Surat-Dangs landscape.

this, one sighting from Morbi (Ganpule 2014b) and few from Girnar Mountains had been reported from Gujarat (Bagda 2017, 2019; Ghervada 2019; Vachhani 2019).

# Lesser Whistling Duck *Dendrocygna javanica* (Horsfield, 1821)

On 15 June 2012, NJ observed 10 individuals of Lesser Whistling Duck swimming in the Purna River near Mahal campsite, which is the first record from Dangs. Ali (1954–55) had noted this species as resident fairly common locally, but not abundant in Gujarat. Worah (1991) and Trivedi (2003) also did not report the species from Dangs. Recently this species has been recorded from areas surrounding Dangs, viz., Doswada (Songadh), Maya Lake (near Raghipura), Rangavali Dam (Nandurbar, Maharashtra), Vyara and Vansda NP (Chaudhari 2014; Tembhekar 2015; Patel 2015; Patel 2016; Jamadar 2019).

#### Rosy Minivet Pericrocotus roseus (Vieillot, 1818)

Rosy Minivet is mainly found (breeding) in the Himalaya from west to east up to Arunachal Pradesh and hills of Manipur, and winter-visitor to peninsular India (Birdlife International 2018b). Globally, the species is found in Afghanistan, Bangladesh, Bhutan, China, Nepal, Pakistan, Thailand, and Vietnam. The species was not listed in the Gujarat bird checklist (Ganpule 2016, 2017). First photographic evidence of this species was confirmed by Patel (2017a) from VNP. Another record was from VNP (Prakash 2017) and a closest photographic evidence was found on eBird platform from Tansa Wildlife Sanctuary (in Maharashtra State) in 2016 (Kasare 2016).

# White-bellied Minivet *Pericrocotus erythropygius* (Jerdon, 1840)

Two individuals were sighted by one of the participants of DBF 2017 from the Bheskatri Trail team led by NJ. Ganpule (2016) mentions the species as uncommon to a rare resident. The species has been reported from the thorn and scrub forests of Kutch, Gir National Park and Hingolgadh in Saurashtra (Ganpule 2016). There has been no other record of the species from Dangs landscape till date and further investigation on the distribution of species in the landscape is necessary.

## THREATENED SPECIES TO LOCAL EXTINCTION

Long-billed Vulture Gyps indicus (Scopoli, 1786)

In March 2016, 43 individuals of Long-billed Vulture were observed during the 'Dangs Vulture Census' with nesting and egg hatchling activity at Gadad Village, Piplai Devi range, Dangs. The state level vulture census was also conducted by the GEER foundation on 28 and 29 May 2016 from Dangs District (Kamboj et al. 2016). Since 2007, the Long-billed Vulture is the only vulture species reported from the Dangs. Its population is becoming stable now: eight individuals in 2005, 43 in 2007, 58 in 2010, 67 in 2012, and 43 in 2016 (Kamboj et al. 2016). Within the Gujarat State, the *Gyps* Vulture population has undergone a drastic decline to complete extirpation from the Surat District (Kamboj et al. 2016). The nesting

population of 43 Long-billed Vulture in Dangs needs immediate conservation attention to prevent its local extinction from the district. The same locality (Gadad) has seen local extinction of *Gyps bengalensis* (Whiterumped Vulture) recently. Although, one sighting of *Gyps bengalensis* has been recorded from Dangs in flight (Patel 2016; Andharia 2019), possibly a passer-by from the neighboring population in Valsad (Gujarat) and Nashik (Maharashtra) districts (Kamboj et al. 2016).

#### Indian Peafowl Pavo cristatus Linnaeus, 1758

The species is common and highly abundant in many protected areas and metro city parks or humandominated areas. The species is also part of the diet of large carnivores like Tiger, Leopard, and Dhole (Arviazhagan et al. 2007). In Dangs, the species is heavily poached for its meat due to its large body size and tasteful flesh. There are very few records of the species from Dangs. It is a rare resident in the landscape.

### Red Junglefowl Gallus gallus (Linnaeus, 1758)

Ali (1954–55) had not mentioned about Red Junglefowl *Gallus gallus* during his field-trips to Gujarat State. Ali (1954–55) had collected *G. spadicea* and *G. Sonneratii* (but not *G. gallus*) from Dangs; however, Ganpule (2016) mentioned that the species could be vagrant or rare resident with probable occurrence ("?") in the forest belt of southern Gujarat. The species was once spotted on 6 February 2016 on Girmal track by one of the DBF 2016 team. Two individuals were also recorded from Girmal, carrying nesting material on 26 July 2017 (Theba 2017a).

#### Grey Junglefowl Gallus sonneratii Temminck, 1813

Grey Junglefowl *Gallus sonneratii* was observed in 2012–13 from the Mahal waterfall trail, in 2016 from Girmal, Bardipada, conservation plot, Koshmal, and Bheskatri. During DBF 2018, on 10 and 11 February 2018, it was observed by two different teams in Mahal track. The species can be easily heard in the early mornings near the Mahal campsite and relatively common among two other members (*G. spadicea* and *G. gallus*); however, the species is also susceptible to habitat change as well as hunting.

# White-bellied Woodpecker Dryocopus javensis (Horsfield, 1821)

Surat-Dangs is the northernmost site for the Whitebellied Woodpecker in India and the westernmost limit of its global range (Grimmett et al. 2014). The species is found only in Surat-Dangs forests of Gujarat State (Ganpule 2016). It is the largest woodpecker of peninsular India and is a bird of primary moist deciduous forest and secondary forest. It is also seen in tropical evergreen and semi-evergreen forest, while it nests in large dead trees (Ali & Ripley 1983; Grimmett et al. 1998). In Gujarat, primary moist deciduous forest is the preferred habitat of species. The conversion of primary moist deciduous forests to either secondary forests or plantations has resulted in reduced availability of suitable nesting trees (Worah 1991; Santharam 2003). The population of this species is patchy and not connected. Ali (1954–1955) reported that tribal people hunt the species in Dangs The species is highly susceptible to local District. extinction due to hunting and less availability of nesting trees. It is comparatively easy to find the species in Conservation plot in PWS and VNP, but is rare in other parts of the landscape. Evaluation of its distribution and immediate conservation action is needed to prevent the local extinction of the species in the landscape.

#### **ENDEMIC BIRD SPECIES**

### Forest Owlet Athene blewitti Hume, 1873

Existence of this rare and endemic species has been doubtful in Dangs District of Gujarat State for many years (Khacher 1996). The first unconfirmed record was noted during the biodiversity survey of VNP on 30.12.1998 from Kevdi locality (Singh et al. 2000). The first confirmed record with photographic evidence was reported from PWS in 2015 (Patel et al. 2015). The survey by KP (2015-2016) has revealed that the species is not restricted to PAs, but widely distributed throughout the Dangs District (Figure 4) and is fairly common in the agricultural fields, along with the teak dominated forest patches. The Dangs forest holds the second largest population with a total of at least 51 individuals, next only to Melghat, Maharashtra. Also, the population size could be much higher than what has been observed in the landscape; however, the positive locations outside the protected area are highly vulnerable to forest fire, habitat destruction, poaching and hunting, use of its body parts in religious rituals as well as illegal wildlife trade. The species is listed under the Endangered category of IUCN (Birdlife International 2018a). Dangs forests possess one of the highly suitable sites for the species and negligible use of rodenticide in the landscape (Worah 1991; Trivedi & Soni 2006) could provide sufficient prey species to the diet of Forest Owlet. The Dangs forests are one of the strongholds for the species and can support its long-term conservation.

### Grey-fronted Green Pigeon Treron affinis (Jerdon, 1840)

Grey-fronted Green Pigeon is a bird species endemic

di b

	Family	English name	Scientific name	IUCN Red List			
IBA Cr	iteria A1. Globally threa	tened species					
1	Accipitridae	White-rumped Vulture	Gyps bengalensis	CR			
2	Accipitridae	Indian Vulture	Gyps indicus	CR			
3	Accipitridae	Egyptian Vulture	Neophron percnopterus	EN			
4	Strigidae	Forest Owlet	Athene blewitti	EN			
5	Accipitridae	Greater Spotted Eagle	Clanga clanga	VU			
6	Accipitridae	Tawny Eagle	Aquila rapax	VU			
7	Ciconiidae	Wolly-necked Stork	Ciconia episcopus	VU			
8	Columbidae	Nilgiri Wood Pigeon	Columba elphinstonii	VU			
9	Estrildidae	Green Avadavat	Amandava formosa	VU			
10	Paridae	White-naped Tit	Machlolophus nuchalis	VU			
11	Gruidae	Sarus Crane	Antigone antigone	VU			
12	Acrocephalidae	Large-billed Reed Warbler	Acrocephalus orinus	DD			
13	Accipitridae	Pallid Harrier	Circus macrourus	NT			
14	Accipitridae	Grey-Headed Fish Eagle	Haliaeetus ichthyaetus	NT			
15	Burhinidae	Great Thick-knee	Esacus recurvirostris	NT			
16	Ciconiidae	Painted Stork	Mycteria leucocephala	NT			
17	Laridae	River Tern	Sterna aurantia	NT			
18	Psittaculidae	Alexandrine Parakeet	Psittacula eupatria	NT			
19	Threskiornithidae	Black-headed Ibis	Threskiornis melanocephalus	NT			
IBA C	riteria A2. Restricted ra	nge species					
1	Columbidae	Nilgiri Wood Pigeon	Columba elphinstonii	VU			
2	Columbidae	Grey-fronted Green Pigeon	Treron (pompadora) affinis	LC			
3	Vangidae	Malabar Woodshrike	Tephrodornis (virgatus) sylvicola	LC			
4	Nectariniidae	Vigor's Sunbird	Aethopyga (siparaja) vigorsii	LC			
5	Strigidae	Forest Owlet	Athene blewitti	EN			
IBA Cr	iteria A3. Biome restricto	ed species					
	AS07 Sino-Himalayan	temperate forest	1 out of 183= 0.55%				
1	Muscicapidae	Ultramarine flycatcher	Ficedula superciliaris	LC			
	AS08	Sino-Himalayan sub-tropical forest	1 out of 169= 0.59%				
2	Sturnidae	Rosy Starling	Pastor roseus	LC			
	AS10 Indian peninsula	tropical moist forest	8 out of 55= 14.54%				
3	Columbidae	Nilgiri Wood Pigeon	Columba elphinstonii	VU			
4	Cuculidae	Blue-faced Malkoha	Phaenicophaeus viridirostris	LC			
5	Strigidae	Forest Owlet	Athene blewitti	EN			
6	Trogonidae	Malabar Trogon	Harpactes fasciatus	LC			
7	Megalaimidae	White-cheeked Barbet	Psilopogon viridis	LC			
8	Muscicapidae	Malabar Whistling Thrush	Myophonus horsfieldii	LC			
9	Timaliidae	Indian Scimitar Babbler	Pomatorhinus horsfieldii	LC			
10	Corvidae	White Bellied Treepie	Dendrocitta leucogastra	LC			
	AS11 Indio-Malayan t	ropical dry zone	37 out of 78= 47.44%				
11	Accipitridae	White-rumped Vulture	Gyps bengalensis	CR			
12	Accipitridae	Indian Vulture	Gyps indicus	CR			

	Family	English name	Scientific name	IUCN Red List		
13	Accipitridae	White-eyed Buzzard	Butastur teesa	LC		
14	Phasianidae	Painted Francolin	Francolinus pictus	LC		
15	Phasianidae	Jungle Bush Quail	Perdicula asiatica	LC		
16	Phasianidae	Indian Peafowl	dian Peafowl Pavo cristatus			
17	Columbidae	Grey-fronted Green Pigeon	Grey-fronted Green Pigeon Treron (pompadora) affinis			
18	Psittaculidae	Plum-headed Parakeet	m-headed Parakeet Psittacula cyanocephala			
19	Cuculidae	Sirkeer Malkoha	Taccocua leschenaultii	LC		
20	Strigidae	Dusky Eagle Owl	Bubo coromandus	LC		
21	Muscicapidae	Indian Robin	Saxicoloides fulicatus	LC		
22	Pycnonotidae	White-Browed Bulbul	Pycnonotus luteolus	LC		
23	Vangidae	Common Woodshrike	Tephrodornis pondicerianus	LC		
24	Campephagidae	Small Minivet	Pericrocotus cinnamomeus	LC		
25	Campephagidae	White-bellied Minivet	Pericrocotus erythropygius	LC		
26	Alaudidae	Ashy-crowned Sparrow Lark	Eremopterix griseus	LC		
27	Alaudidae	Indian Bushlark	Mirafa erythroptera	LC		
28	Picidae	White-naped Woodpecker	Chrysocolaptes festivus	LC		
29	Picidae	Lesser Goldenback	Dinopium benghalense	LC		
30	Picidae	Yellow-fronted Woodpecker	Dendrocopos mahrattensis	LC		
31	Megalaimidae	White-cheeked Barbet	Psilopogon viridis	LC		
32	Bucerotidae	Indian Grey Hornbill	Ocyceros birostris	LC		
33	Caprimulgidae	Indian Nightjar	Caprimulgus asiaticus	LC		
34	Strigidae	Mottled Wood Owl	Strix ocellata	LC		
35	Muscicapidae	Brown Rock Chat	Cercomela fusca	LC		
36	Timaliidae	Tawny-bellied Babbler	Dumetia hyperythra	LC		
37	Leiothrichidae	Large Grey Babbler	Turdoides malcolmi	LC		
38	Leiothrichidae	Jungle Babbler	Turdoides striata	LC		
39	Cisticolidae	Rufous-fronted Prinia	Prinia buchanani	LC		
40	Cisticolidae	Ashy Prinia	Prinia socialis	LC		
41	Cisticolidae	Jungle Prinia	Prinia sylvatica	LC		
42	Rhipiduridae	White-browed Fantail	Rhipidura aureola	LC		
43	Paridae	White-naped Tit	Machlolophus nuchalis	VU		
44	Estrildidae	Green Avadavat	Amandava formosa	VU		
45	Sturnidae	Brahminy Starling	Sturnia pagodarum	LC		
46	Sturnidae	Bank Myna	Acridotheres ginginianus			
47	Artamidae Ashy Woodswallow		Artamus fuscus	LC		
	AS13 Saharo-Sindian de	esert	2 out of 20 = 10%			
48	Caprimulgidae	Syke's Nightjar	caprimulgus mahrattensis	LC		
49	Pycnonotidae	White-eared Bulbul	Pycnonotus leucotis	LC		

Jambu & Patel **m** 7.7

to WG and southern EG (Grimmett et al. 2014). It was recorded for the first time from VNP (Singh et al. 2000) and also mentioned earlier by Parasharya et al. (2004). Ganpule (2016) mentioned that it is a rare resident from Dangs forests.

### Vigor's Sunbird Aethopyga vigorsii (Sykes, 1832)

Rasmussen & Anderton (2005) have upgraded the WG subspecies to species rank Aethopyga vigorsii based on morphological differences. Vigor's sunbird is endemic to WG from south of Narmada up to Goa and in western

Satpura, Khandesh (Grimmett et al. 2014). The species is fairly common in moist deciduous and woodlands of Dangs forests.

#### Malabar Trogon Harpactes fasciatus (Pennant, 1769)

Malabar Trogon is endemic to Indian sub-continent-WG, EG, and Sri Lanka (Grimmett et al. 2014). Ali (1954–55) had collected 11 specimens of Malabar trogon from five different localities of the Dangs forests and considered it common. Today, it is uncommon resident found in moist deciduous forest with bamboo and secondary growth in protected areas of PWS and VNP (Singh et al. 2000; Trivedi & Soni 2006), where human disturbance is minimal. The species has been found sensitive to forest fragmentation (Trivedi & Soni 2006) in the Dangs forests as is the case in southern WG (Raman 2001). The species is common in conservation plot, Mahal trail and Dhuldha in PWS and undisturbed forests in VNP; however, the species is uncommon or infrequent in other parts of the landscape.

## Malabar Whistling-thrush *Myophonus horsfieldii* Vigors, 1831

Malabar Whistling-Thrush is resident to WG and associated hills of peninsular India (central India and parts of EG) (Grimmett et al. 2014). This species is postmonsoon and winter visitor in the Dangs forests, mainly near stream banks and moist deciduous forests. Ali (1954–55) recorded it as a resident in Surat-Dangs forests, but it becomes rare in summer season. It is known for its melodious songs and the species is an indicator for change in hydrology (Trivedi & Soni 2006). The species is relatively common throughout the Dangs forests, but easy to find in undisturbed areas in PAs.

## White-cheeked Barbet *Psilopogon viridis* (Boddaert, 1783)

White-cheeked Barbet is endemic to and found across WG and associated ranges, southern EG, while Surat-Dangs being the northernmost extent for the species (Grimmett et al. 2014). The species is restricted to moist deciduous forests and is not common. The species is accompanied by common and highly vocal species Brown-headed Barbet *M. zeylanica*, locally known as "Kukroos" owing to its call. Surat-Dangs is the only place to find this species in the Gujarat State (Trivedi & Soni 2006; Ganpule 2016).

## Malabar Woodshrike *Tephrodornis sylvicola* Jerdon, 1839

Malabar Woodshrike is endemic to WGs and found

in Surat-Dangs and south-west of WG from south Goa mostly at lower elevations (Birdlife International 2017c). There is a lot of discrepancy in the historical records of this species. Ali (1954-55) had collected a specimen from Waghai, Dangs; and described about its range extension from Gujarat State (page 377), where he had mentioned its name as Large Woodshrike Tephrodornis gularis, while on page 738, the species was mentioned as The Large Malabar Wood Shrike Tephrodornis virgatus sylvicola Jerdon. He had collected one male individual in breeding plumage, evidently in mating phase. The collected specimen and vocalization pattern positively matched with specimens collected from Travancore and were of sylvicola race (full species rank now). Worah (1991) had mentioned both Common Woodshrike and Large Woodshrike in her list, but used Tephrodornis virgatus for both the species. Trivedi & Soni (2006) had mentioned Large Woodshrike (Tephrodornis) gularis but did not report the species from PWS and suggested the species to be locally extinct from the area. It is interesting to note here that sylvicola was designated as a separate species by Rasmussen & Anderton (2005). Ganpule (2016) mentioned that the species is a rare vagrant in Gujarat. We believe that the species is still found in the landscape and is probably overlooked and dismissed as the more common Tephrodornis pondicerianus.

## Indian Scimitar Babbler *Pomatorhinus horsfieldii* Sykes, 1832

Indian Scimitar Babbler is fairly common in the forests of Surat-Dangs, often foraging in parties of two to seven, hunting with mixed-species flock in the bamboo and mixed deciduous forests. The species is endemic to peninsular India (Grimmett et al. 2014). Undisturbed dense mixed deciduous forests in PAs are the best place to find the species.

### White-naped Tit Machlolophus nuchalis (Jerdon, 1845)

White-naped tit is found in two (disjunct) populations: northwest peninsula (west and north Gujarat and southeastern Rajasthan) and southern peninsula (northwestern Karnataka to northwestern Tamil Nadu) (Jathar & Rehmani 2006). It is globally 'Vulnerable', due to natural scarcity and habitat degradation and can be used as an indicator of human disturbance and clearing forests (Birdlife International 2017b). The species is recorded from Girmal locality in PWS by Patel (2017b).

### Other noteworthy bird records

Here, we give details of the species referred as forestinterior species and most of which show a documented

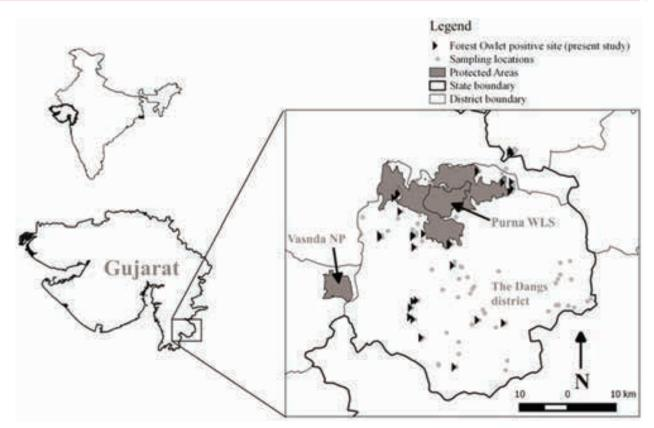


Figure 4. Forest Owlet positive sites in Dangs District.

vulnerability to forest fragmentation, alteration (Worah 1991; Trivedi & Soni 2006).

#### Brown Wood Owl Strix leptogrammica Temminck, 1832

Brown Wood Owl is widely distributed in the Himalaya, northeastern India, WG and EG (Grimmett et al. 1998); however, the species is noteworthy because it is only found in the forests of southern Gujarat State (Ganpule 2016). The species is fairly common, but tends to be missed due to its nocturnal and skulking nature. We (NJ 2012–2013, NJ and KP 2015–16) have confirmed the presence of the species from Roopgard Fort, Bardipada, Bheskatri, Kalibel, Ahwa, Malegaon and localities across the Dangs landscape by using call play-back method. There have been a few organic sightings (NJ 2012–2013) of this species too.

### Black Eagle Ictinaetus malaiensis (Temminck, 1822)

There have been very few sightings of Black Eagle from Dangs. In 1995, two individuals were reported from VNP (Santharam 1995). In 2001, the species was spotted twice from PWS (Trivedi 2006). NJ photographed one individual from a forest near Mahal village on 19 December 2012 (Jambu 2013). No other sighting has been reported from the district. It is a rare resident of the district and more data is needed to understand its population trend.

# Greater Racket-tailed Drongo *Dicrurus paradiseus* (Linnaeus, 1766)

Greater Racket-tailed Drongo is a widely distributed species (Grimmett et al. 2014); however, it is noteworthy because it is fairly common in the Dangs forests and plays a very critical role in mixed-species flocks (Trivedi & Soni 2006). The species is very active and mimic various bird calls to join hunting parties. The species plays a key role in maintaining avian diversity and controlling insect populations by forming mixed-species flocks.

# Rufous Woodpecker *Micropternus brachyurus* (Vieillot, 1818)

Rufous Woodpecker is known for its peculiar habit of nesting in the nests of *Crematogaster* ants (Ali 1969). It was reported previously from Dangs (Ali 1954–1955; Worah 1991; Trivedi 2003; Bhatt 2004) but not elsewhere from Gujarat. The species can be found in bamboos with mixed deciduous forests and sometimes in a mixedspecies flock. This is another species, which is likely to go locally extinct as it is sensitive to habitat degradation. Its distribution is very patchy and there have been very few sightings from PWS in the last couple of years. The species can be sighted in the conservation plot of PWS.

#### Lesser Yellownape Picus chlorolophus Vieillot, 1818

Lesser Yellownape is widely distributed species, but in Gujarat State, it is found only from Surat-Dangs (Ganpule 2016). The species was reported earlier by Ali (1954–1955), Worah (1991), Bhatt (2004), and Trivedi (2003) from Dangs District. It is a rare resident to the Dangs forests and inhabits moist deciduous forests with bamboo (Ganpule 2016). We could not sight any individual during our surveys in PWS. This species faces a high risk of extinction from the forests of Dangs.

# Bar-winged Flycatcher-Shrike *Hemipus picatus* (Sykes, 1832)

Bar-winged Flycatcher-Shrike is a widely distributed species in southern Asia from the Himalaya and hills of southern India and Indonesia. It is mainly insectivorous and often found with mixed-species flock hunting groups in the mixed canopy. The species is recorded from PWS (Ali 1954–55; Worah 1991; Trivedi 2003) and VNP (Shah 2017). It is a rare resident in the Dangs forests and best place to find this species is the Conservation Plot in Bardipada locality. The species is noteworthy because the genus *Hemipus* is considered to be sensitive to forest degradation (Johns 1986; Castelletta et al. 2000).

## White-rumped Shama *Copsychus malabaricus* (Scopoli, 1786)

It was previously reported as a resident of Dangs by Ali (1954–1955) and Worah (1991) and from VNP by Singh et al. (2000). The species has a patchy distribution in India (Grimmett et al. 1998) and belongs to the terrestrial insectivore guild. The species is noteworthy because it is susceptible to forest fragmentation (Raman 2001) and resident only to Surat-Dangs in Gujarat State (Ganpule 2016). The species is fairly common in VNP and Conservation Plot, Mahal camp site and Roopgarh fort of PWS.

### Bonelli's Eagle Aquila fasciata (Vieillot, 1822)

During the vulture census in Dangs, on 3 April 2016, we observed one individual flying, carrying nesting material in its claws. Don Hills are the best habitat for the raptors and probably the species breeds in this locality. Another observation was made during DBF 2018 from Girmal range of PWS on 11 February 2018. Ganpule (2016) has mentioned the species to be a rare resident but is widely distributed with isolated records across the Gujarat State.

# Oriental Dwarf Kingfisher Ceyx *erithaca* (Linnaeus, 1758)

Oriental Dwarf Kingfisher is a summer visitor to Himalayan foothills and resident in southwestern India (Grimmett et al. 2014). The species was not recorded from Gujarat until 2014. The first record was made from VNP in Gujarat State (Jat 2015) and later Mistri et al. (2017) reported that the species is possibly breeding visitor in monsoon. Records of the species are mainly from VNP and nearest forests in Surat-Dangs landscape. This might be because of good road connectivity to VNP during the monsoon season whereas PWS is almost cutoff from the main road network due to heavy rain. Also, forest areas are closed in the monsoon seasons for the visitors, making it likely that even though the species is monsoon visitor to PWS, birdwatchers are missing it due to inaccessibility to the slippery and risky stream.

## Black-capped Kingfisher Halcyon pileata (Boddaert, 1783)

Black-capped Kingfisher was collected only from Sakalpatal, Surat-Dangs by Ali (1954–55). It was not noted elsewhere in Gujarat earlier. Based on the three sightings from Surat-Dangs in 2017 and 2018 (December, January, and March) (Theba 2017b; Khan 2018; Patel 2018a), it is possible that the species is a winter visitor to the landscape. Ganpule (2016) mentioned that the species is an uncommon-to-rare resident and local migrant.

## Blue-faced Malkoha *Phaenicophaeus viridirostris* (Jerdon 1840)

One individual of this species was observed by a team member from the group led by NJ in DBF 2016. The individual was sighted in the bamboo thickets nearby the starting point of the trail near Bheskatri range office. On 6 March 1948, Abdulali (1953) shot one individual, but lost the specimen at Pandwa during his ornithological survey. He confirmed the identification through few collected feathers. There has been no other record of the bird from Dangs. One individual has been recorded by Monga & Naoroji (1983) from the forests of Rajpipla from South Gujarat and one historical record from Vadodara (Ali 1954–55). Ganpule (2016) has considered the species as a vagrant and could be occurring in southern Gujarat forests.

### PRESUMED LOCALLY EXTINCT SPECIES Red Spurfowl *Galloperdix spadicea* (Gmelin JF, 1789)

Members of the Phasianidae family are highly preferred as a game bird across the WG, especially in the tribal country. Red Spurfowl is highly susceptible to habitat loss and was reported as locally extinct from PWS by Trivedi and Soni (2006). Although, two individuals were observed near Kalibel Village and Sarvar Village by KP on 2 February 2016 and 12 March 2016, respectively. NJ has also sighted the species many times in Savardakasad, Bardipada, Dhulda, and Singhana during the survey of 2012–2013. The species is also recorded from VNP (call heard and recorded) by Patel (2018b), four individuals by Joshi (2014), three individuals by Joshi (2012), and two individuals by Gazdar (2019) who mentioned that "The birds were clearly seen, their features noted and differences with similar species, such as Grey Junglefowl, ruled out". The species still exists in the Surat-Dangs forests in low numbers, but definitely not extinct.

#### Jungle Bush Quail Perdicula asiatica (Latham, 1790)

Jungle Bush Quail has been reported locally extinct from PWS (Trivedi & Soni 2006). The species was also not spotted during field surveys by authors (2012–2018); however, the species was reported on the eBird platform from three different localities of the landscape (Pankaj 2016; Theba 2017a,b). The species faces high hunting pressure and predation of its nests by feral dogs and cats. The species might be extremely rare and recovering, but still highly susceptible to hunting.

# White-spotted Fantail *Rhipidura albogularis* (Lesson R, 1831)

This fantail species used to be considered as subspecies of White-throated Fantail *Rhipidura albicollis*. Trivedi & Soni (2006) has also mentioned this species as *Rhipidura albicollis* and stated it to be possibly extinct from PWS. Grimmett et al. (2016) have considered White-spotted Fantail as a distinct species. Contrary to Trivedi & Soni (2006)'s speculation, the species has been reported from various parts of PWS and Dangs in past years and is a common resident of the landscape (Sullivan et al. 2009).

### Indian Yellow Tit Machlolophus aplonotus (Blyth, 1847)

Parus aplonotus was first described by Blyth (1847). Later, it was treated as a subspecies *Machlolophus xanthogenys aplonotus* (Baker 1922). After that, Ripley (1961) and Ali & Ripley (1983) kept it under the original genus *Parus*, under four subspecies of *Parus xanthogenys*, namely, *xanthogenys*, *aplonotus*, *travancoreensis*, & spilonotus and Grimmett et al. (1998) also called it as subspecies Parus xanthogenys aplonotus. Inskipp et al. (1996) and Kazmierczak & van Perlo (2000), however, treated it as Parus xanthogenys. Based on different vocalization, Rasmussen & Anderton (2005) treated it as a separate species Parus aplonotus from its conspecific Parus xanthogenys. Trivedi & Soni (2006) stated that Parus xanthogenys, which is now recognized as Parus aplonotus is locally extinct from the PWS, Dangs. The species was reported during the surveys in 2015–16, DBF (2016, 2017) and also from eBird records from 2014–19 (More 2014; Sahajrao 2019).

### AN UNUSUAL RECORD

#### Masked Shrike Lanius nubicus (Lichtenstein MHK, 1823)

A vagrant record of Masked Shrike was recorded from Govaldev forest area (close to PWS) by Hiren Bharti on 18 December 2016. The individual was sighted on multiple occasions, identified and confirmed from multiple photographs. The species was last seen from the locality on 8 January 2017 (Bharti 2017).

#### **NEEDS CONFIRMATION**

# Blue-bearded Bee-eater *Nyctyornis athertoni* (Jardine & Selby, 1828)

On 8 April 1946, during the survey in Gujarat, Salim Ali heard a distinctive guttural *korr-r-r* call from the foothills of the moist deciduous forest of Medha near Songadh (now Tapi District) (Ali 1954–55). Forest of Medha is continuous with northern forests of Dangs; however, no confirmatory sighting of the species has been reported till date. Further investigation is necessary.

## Stork-billed kingfisher *Pelargopsis capensis* (Linnaeus, 1766)

Ali (1954–55) had collected four specimens from three localities from Surat-Dangs; however, he also mentioned that the species is not common in forest streams. There is no record of this species then after and was considered extinct by Trivedi & Soni (2006). Tribes of Dangs forests used sustainable way of fishing earlier using bamboo nets; however, recently we have observed that they also use dynamite blastings for fishing. This change in fishing practice could be the possible reason for the species rarity in the Dangs forests; however, we suspect that the species might be vagrant and only visits during the monsoon. Ganpule (2016) mentioned that the species is rare resident and that the current status is unknown, also probably very rare now in the forests from north to south Gujarat and further study is required.

# White-bellied Treepie *Dendrocitta Leucogastra* Gould, 1833

White-bellied Treepie is endemic species, mainly found in WG (Grimmett et al. 2014). It has also been reported from the Surat Dangs and southern part of EG in Andhra Pradesh (Jathar & Rehmani 2006). There is a very old record from Chikalda, Gujarat (McMaster 1871) for this species. Ganpule (2016) mentioned the species as a vagrant. We did not find any recent sighting records. Further investigation is needed to confirm its presence from the landscape.

### **POSSIBLE OCCURRENCE**

## Sri Lanka Frogmouth Batrachostomus moniliger Blyth, 1849

Sri Lankan Frogmouth was reported from the southern Western Ghats (Ali 1935; Vijayan 1979; Sugathan 1981; Kannan 1994; Kumara & Singh 2006). Borges (1986) recorded it from Kanara, northern Karnataka and later Giri (2002) extended its northern range further up to Radhanagari WS. Kasambe (2012) extended its range up to Sanjay Gandhi National Park and also suspected that the species could be found up to Surat-Dangs. A sighting of Hodgson's Frogmouth Batrachostomus hodgsoni from Shoolpaneshwar was reported by Pilo et al. (1996). But Ganpule (2016) states that how it was separated from Sri Lanka Frogmouth was not reported in that paper and its inclusion is debatable, and this sighting is believed to be of Sri Lanka Frogmouth. But it is interesting to note here that the bird sighting in the debate was caught and examined by the authors (Desai 1996). Dangs forms a promising habitat for frogmouth and we recommend investigating for this species in Surat-Dangs, especially in southern part of the landscape. During our survey, we did not focus on this species and have not listed in this checklist.

### Important bird areas in Surat-Dangs landscape

Even though, rich in the avian diversity, small and isolated PAs (here in the landscape, 24km<sup>2</sup> VNP and 160km<sup>2</sup> PWS) are not viable as per the island biogeography concept (Saunders et al. 1991). Trivedi (2003) suggested increasing PAs to a total of around 500km<sup>2</sup> (addition of at least 200km<sup>2</sup> to PWS (Worah 1991) and a corridor between PWS and VNP as one unit) in the landscape. Worah (1991) also suggested identifying even small forest patches that can act as refugia for avian diversity that may help in their dispersal pattern (Raman 2001).

Most Important bird areas in the landscape today are the two designated PAs, PWS and VNP. These PAs are relatively safeguarded and well preserved compared to reserve forests and other parts of the landscape. Another area, a reserve forest, near Gadad Village in the eastern part of the Dangs District, is a vulture breeding site and should be immediately declared as a sanctuary. This area hosts the last stronghold and a breeding population of Long-billed Vulture in the entire district. Also, the area holds one of the last forest patches of wild mangoes. Distribution of the endangered Forest Owlet is not limited to the PAs but widely distributed in Dangs District (Figure 4). Probably, the second-largest population of the species in the country is highly vulnerable to hunting, habitat loss and anthropogenic pressures, but can act as a stronghold for long-term conservation. It is important to declare the areas, where the species is distributed, as PAs or IBA for future conservation measures.

All previous surveys largely focused in and around the PAs, except for the surveys conducted by Ali (1954-55) and Shull (1962). Worah (1991) also suggested that it is necessary to carry out intensive survey in unexplored forest patches in southern Dangs to determine which areas need to be included within the PA network. We have identified 19 localities based on species observed and species collected by Ali (1954-55) and Shull (1962) in Surat-Dangs and plotted them on a map (Figure 5). Here, we have used global position system (GPS) coordinates of the village as locality, as exact locations of the sightings and collection is not mentioned by Ali (1954-55) and Shull (1962). Based on their data, a locality is deemed species rich (SR) if more number of species were collected and/or observed from it. Surprisingly, many SR localities (Mheshkatri, Mahal, Sarwar, and Waghai) are today designated as PAs-PWS and VNP (Figure 5)-but other localities such as Pandva, Galkund, and Malegaon in the south and Medha in the north have almost similar diversity and abundance as the PAs today, but have not been explored in recent years. Based on this, we highly recommend future studies in the identified SR localities outside PAs to evaluate their conservation priority, based on the presence and abundance of endemic and threatened species.

### DISCUSSION

According to official records, the numbers of Bengal Tigers recorded from Dangs during different censuses were seven in 1979, nine in 1989, five in 1993, and one in 1997. Since 1997, there are no records of resident population from the landscape (Suchindra 2014). Over the last 75 years, similar to Bengal Tiger, Dangs has seen the local extirpation of many charismatic mammalian

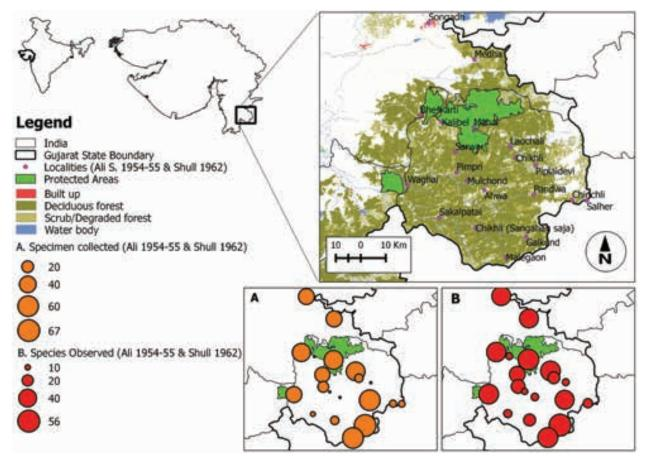


Figure 5. Localities, specimen collected, and species observed from Surat-Dangs by Ali (1954-55) and Shull (1962).

species too, which includes Sloth Bear, Dhole, Sambar Deer, Smooth-coated Otter, Gaur, Dangs Giant Squirrel (race endemic to Dang), and a reptilian species Marsh Crocodile (Worah 1991; Singh et al. 2000). The remaining large-bodied mammalian species, Four-horned Antelope, Barking Deer, and Chital, are highly sparse and in low densities (Suchindra 2014). Due to depletion of mammal population, birds became a prime choice of hunting for locals (Chowdhary 2016). Hunting birds and small mammals with rubber slingshot and traps is still common. Also, cattle grazing in the protected area, teak monoculture by the forest department and illegal trade of *Psittacula spp.* pose a considerable threat to the avifauna in the landscape.

Apart from the studies done by Ali (1954–55) and Shull (1962), other studies were focused on the two protected areas (PWS and VNP) of the district. Future studies need to be focused on SR localities identified in the landscape. Also, survey during monsoon season has been ignored and future surveys might lead to interesting sightings (e.g., rails, crakes). The landscape also holds promising premise for raptor ecology studies. Future studies are

needed to understand population dynamics of species that are threatened and endemic to the landscape. We suggest updating the checklist at least every two or three years, which will help add more species to the checklist and determine the exact status of the species in the landscape.

Re-report of the bird species from the landscape suggest that there must be special investigation for other species, including mammals which has been reported as locally extinct. They might be present in very low density, are sparce and highly elusive to have come across any researchers/naturalists to re-report them. Advanced methodology such as camera trap (for large bodied mammals), live trap (for small mammals) and genetic tools using non-invasive samples such as scat (Thatte et al. 2018) and shed hairs (Khan et al. 2020), which are reliable and affordable to generate data, can be used to identify species' presence. Recent report of Madras Tree Shrew Anathana ellioti (Patel et al. 2020) and new records of Blanford's Wood Rat Madromys blanfordi (Patel et al. 2018) from the landscape suggest that there could be higher diversity of small mammals than

previously reported and could be contributing to diet of 45 species of carnivorous birds (especially for Owls) in the landscape. Diversity of avifauna, small mammals and presence of large carnivores could help in identifying new potential PAs in more ecological sense.

Long-term and regular monitoring of diversity and population can help to improve the wildlife population. Furthermore, citizen science initiative such as DBF has proved to be a successful exercise to monitor avian diversity of the area and to spread awareness among Dangi people. It has also led to the alternative livelihood option for locals in the form of eco-tourism. Locals trained as bird guides will enhance the sense of ownership for supporting wildlife monitoring and its protection.

Surat-Dangs forests fulfills criteria A1, A2, & A3 of Birdlife International necessary for the declaration of Important Bird Area. Designation of IBA will be a very crucial and much-needed accolade to Surat-Dangs, which will pave the possible way for many future conservation endeavors.

#### REFERENCES

- Abdulali, H. (1953). The distribution of the Green-billed Malkoha (*Rhopodytes viridirostris* Jerdon). *Journal of the Bombay Natural History Society* 51(3): 737–738.
- Ali, S. & S.D. Ripley (1983). Handbook of the Birds of India and Pakistan. Compact ed. Oxford University Press, Bombay, 737pp.
- Ali, S. (1935). *The Birds of Travancore and Cochin*. Bombay Natural History Society, Bombay, 814–843pp.
- Ali, S. (1954–1955). The birds of Gujarat I and II. *Journal of the Bombay Natural History Society* 52: 374–458, 735–802.
- Ali, S. (1969). Birds of Kerala. Second Edition of the Birds of Travancore and Cochin. Oxford University Press, Delhi, 444pp.
- Andharia, K. (2019). eBird Checklist: https://ebird.org/checklist/ S59477382. eBird: An Online Database of Bird Distribution and Abundance [web application]. eBird, Ithaca, New York. Available: http://www.ebird.org. [Accessed: February 14, 2019]
- Anonymous (2001). Management Plan of Purna Wildlife Sanctuary (2002–2011): Vols. I–II. Ahmedabad: Forest Department, Gujarat State.
- Arviazhagan, C., R. Arumugam & K. Thiyagesan (2007). Food habits of Leopard (Panthera pardus fusca), Dhole (cuon alpinus) and Striped Hyena (hyaena hyaena) in a tropical dry thorn forest of southern India. Journal of the Bombay Natural History Society 104: 178–187.
- Bagda, G. (2017). eBird Checklist: https://ebird.org/checklist/ S41060536.eBird: An online database of bird distribution and abundance [web application]. eBird, Ithaca, New York. Available: http: //www.ebird.org. [Accessed: February 14, 2019]
- Bagda, G. (2019). eBird Checklist: https://ebird.org/checklist/ S52806027.eBird: An online database of bird distribution and abundance [web application]. eBird, Ithaca, New York. Available: http: //www.ebird.org. [Accessed: February 14, 2019]
- Baker, S. (1922). The Fauna of British India, Cylone and Burma (Second Edition). Birds Vol.1. Taylor & Francis, London, 92pp.
- Bharti, H. (2017). Masked Shrike near Vyara: an intriguing first record for India. *Flamingo* 15(2): 6.
- Bhatt, M. (2004). [Bird-watching in Vansda National Park.] Vihang 21: 9–10. (In Gujarati)

BirdLife International (2017a). Columba elphinstonii (amended version

of 2016 assessment). The IUCN Red List of Threatened Species 2017: e.T22690173A110095502. Downloaded on 17 February 2020. https:// doi.org/10.2305/IUCN.UK.2017 1.RLTS.T22690173A110095502.en

- BirdLife International. (2017b). Machlolophus nuchalis (amended version of 2016 assessment). The IUCN Red List of Threatened Species 2017: e.T22711924A110264998. Downloaded on 17 February 2020. https://doi.org/10.2305/IUCN.UK.2017-1.RLTS. T22711924A110264998.en
- BirdLife International. (2017c). Tephrodornis sylvicola (amended version of 2016 assessment). The IUCN Red List of Threatened Species 2017: e.T103703869A112334165. Downloaded on 17 February 2020. https://doi.org/10.2305/IUCN.UK.2017-1.RLTS. T103703869A112334165.en
- BirdLife International. (2018a). Heteroglaux blewitti. The IUCN Red List of Threatened Species 2018: e.T22689335A132251554. Downloaded on 17 February 2020. https://doi.org/10.2305/IUCN.UK.2018-2.RLTS. T22689335A132251554.en
- BirdLife International. (2018b). Pericrocotus roseus. The IUCN Red List of Threatened Species 2018: e.T22706728A130426419. Downloaded on 17 February 2020. https://doi.org/10.2305/IUCN.UK.2018-2.RLTS. T22706728A130426419.en
- BirdLife International (2020). Endemic Bird Areas factsheet: Western Ghats. Downloaded from http: //www.birdlife.org on 18/02/2020.
- Blyth, E.D. (1847). Notices and descriptions of various new or little known specis of birds. Journal of Asiatic Society of Bengal 16(1): 444.
- Borges, R. (1986). On the occurrence of Ceylon Frogmouth Batrachostomus moniliger in N. Kanara, Karnataka. Journal of the Bombay Natural History Society 83(1): 200.
- Castelletta, M., N.S. Sodhi & R. Subaraj (2000). Heavy extinctions of forest avifauna in Singapore: lessons for biodiversity conservation in Southeast Asia. *Conservation Biology* 14: 1870–1880.
- Champion, H.G. & S.K. Seth (1968). A Revised Survey of the Forest Types of India. Govt, of India, Delhi, 404 pp.
- Chan, S., M.J. Crosby, M.Z. Islam & A.W. Tordoff (2004). Important Bird Areas in Asia: Key Sites for Conservation. Birdlife Conservation Series – 13. BirdLife International, UK, 16pp.
- Chaudhari, H. (2014). eBird Checklist: https://ebird.org/ebird/view/ checklist/S24763923. eBird: An online database of bird distribution and abundance [web application]. eBird, Ithaca, New York. Available: http://www.ebird.org. [Accessed: 14 February 2019]
- Chowdhary, U. (2016). Illegal Avifauna Hunting In Purna Wildlife Sanctuary: Correlation with socio-economic status of local communities [master's dissertation]. Aligarh Muslim University, Aligarh, India.
- **Desai, I.V. (1996).** Studies on Avifauna and Avian Ecology of Shoolpaneshwar Wildlife Sanctuary. PhD Thesis submitted to The Maharaja Sayajirao University of Baroda, Vadodara.
- Desai, I.V., B. Suresh & B. Pilo (1993). Birds of Shoolpaneshwar Wildlife Sanctuary. Pavo 31: 55–72.
- Gaidhani, S. (2019). eBird Checklist: https://ebird.org/checklist/ S52581586. eBird: An online database of bird distribution and abundance [web application]. eBird, Ithaca, New York. Available: http: //www.ebird.org. [Accessed: 14 February 2019]
- Ganpule, P. (2013). Taiga Flycatcher Ficedula albicilla in the Saurashtra region of Gujarat: a range extension. Indian BIRDS 8(1): 20.
- Ganpule, P. (2014a). Taiga Flycatcher *Ficedula albicilla* in Gujarat: Status and distribution, with notes on its identification. *Indian BIRDS* 9(5 & 6): 152–154.
- Ganpule, P. (2014b). Snapshot sightings: Rusty-tailed Flycatcher from Morbi, Gujarat. *Indian BIRDS* 9(1): 28.
- Ganpule, P. (2016). The Birds of Gujarat: Status and Distribution. *Flamingo* 8-3(12-4): 2–40.
- Ganpule, P. (2017). First update to Gujarat checklist: December 2017. *Flamingo* 15(4): 19–20.
- Gazdar, R. (2019). eBird Checklist: https://ebird.org/checklist/ S53941087. eBird: An online database of bird distribution and abundance [web application]. eBird, Ithaca, New York. http://www. ebird.org. [Accessed: 14 February 2019]

Ghervada, D. (2019). eBird Checklist: https://ebird.org/ebird/view/

checklist/S52755310. eBird: An online database of bird distribution and abundance [web application]. eBird, Ithaca, New York. http:// www.ebird.org. [Accessed: 14 February 2019]

- Giri, V.B. (2002). Occurrence of the Ceylon Frogmouth Batrachostomus moniliger (Family Podorgidae) in Radhanagari Wildlife Sanctuary, Maharashtra. Journal of the Bombay Natural History Society 99(1): 116–117.
- Grimmett, R., C. Inskipp & T. Inskipp (1998). Birds of the Indian Subcontinent. Oxford University Press, Delhi. 888pp.
- Grimmett, R., C. Inskipp & T. Inskipp (2014). Birds of the Indian Subcontinent. Christopher Helm, London, 528pp.
- Inskipp, T., N. Lindsey & W. Duckworth (1996). An annotated Checklist of the Birds of the Oriental Region. Oriental BirdClub, UK, 294pp.
- Jain, S.K. (1963). The vegetation of Dangs District in Gujarat. Bulletin of the Botanical Survey of India 5: 351–361.
- Jamadar, R. (2019). eBird Checklist: https://ebird.org/ebird/view/ checklist/S62488295. eBird: An online database of bird distribution and abundance [web application]. eBird, Ithaca, New York. http:// www.ebird.org. (Accessed: 14 February 2019]
- Jambu, N. (2013). Status of avifauna of Purna Wildlife Sanctuary [master's dissertation]. The Maharaja University of Baroda, Vadodara (IN).
- Jat, M.U. (2015). A record of Oriental Dwaft Kingfisher Ceyx erithaca from Vansda National Park, Gujarat. Indian BIRDS 10(6): 159–160.
- Jathar, G.A. & A.R. Rehmani (2006). Endemic birds of India. ENVIS Newsletter: Avian Ecology and Inland Wetlands 11(2&3): 53.
- Johns, A.D. (1986). Effects of selective logging on the ecological organization of a peninsular Malaysian rainforest avifauna. *Forktail* 1: 65–79.
- Joshi, V. (2012). eBird Checklist: https://ebird.org/checklist/S20694735. eBird: An online database of bird distribution and abundance [web application]. eBird, Ithaca, New York. http://www.ebird.org. [Accessed: 14 February 2019]
- Joshi, V. (2014). eBird Checklist: https://ebird.org/checklist/S20697048. eBird: An online database of bird distribution and abundance [web application]. eBird, Ithaca, New York. http://www.ebird.org. [Accessed: 14 February 2019]
- Kamboj, R.D., K. Tatu & S.B. Munjapara (2016). Status of Vultures in Gujarat - 2016. Gujarat Ecological Education and Research (GEER) Foundation, Gandhinagar, 94pp.
- Kannan, R. (1994). Notes on the status and ecology of the Ceylon Frogmouth (*Batrachostomus moniliger* Blyth) from the Anaimalai hills of Tamil Nadu. *Journal of the Bombay Natural History Society* 91(3): 454–455.
- Kasambe, R. (2012). Range extension of Sri Lanka Frog-mouth (Batrachostomus moniliger) up to Mumbai. Newsletter for Birdwatchers 52(3): 37.
- Kasare, N. (2016). eBird Checklist: https://ebird.org/checklist/ S40313366.eBird: An online database of bird distribution and abundance [web application]. eBird, Ithaca, New York. http://www. ebird.org. [Accessed: 14 February 2019]
- Kazmierczak, K. & B. van Perlo (2000). A Field Guide to The Birds of India, Sri Lanka, Pakistan, Bhutan, Bangladesh and the Maldives. Pica Press, UK, 352pp.
- Khacher, L. (1996). The birds of Gujarat a Salim Ali centenary year overview. *Journal of the Bombay Natural History Society* 93(3): 331– 373.
- Khan, A., K. Patel, A. Chugani, S. Karthikeyan, V. Hosawad, S. Bhattacharjee, S., Sharma, T.K. Sahu & U. Ramakrishnan (2020). Are shed hair genomes the most effective non-invasive resource for estimating relationships in the wild? *Journal of Ecology and Evolution* 10(11): 4583–4594. https://doi.org/10.1002/ece3.6157
- Khan, Z. (2018). eBird Checklist: https://ebird.org/india/checklist/ S54397636.eBird: An online database of bird distribution and abundance [web application]. eBird, Ithaca, New York. http://www. ebird.org. [Accessed: 14 February 2019]
- Khanchandani, M.S. (1970). Working Plan for Dangs forests, Vols. I and II. Govt. Press, Baroda.

Kumar, N.J., R.N. Kumar, N. Patil & H. Soni (2007). Studies on plant

species used by tribal communities of Saputara and Purna forests,

Dangs District, Gujarat. Indian Journal of Traditional Knowledge 6(2): 368–374.

- Kumara, H.N. & M. Singh (2006). Ceylon Frogmouth Batrachostomus moniliger Blyth in the rainforests of the Western Ghats, Karnataka. Journal of the Bombay Natural History Society 103(1): 100–101.
- Maheria, P., A. Patel & P. Ganpule (2018). Sighting of Large billed warbler in Vansda National Park. *Flamingo* 16(3): 10–13.
- McMaster A.S. (1871). Notes on Birds observed in the neighbourhood of Nagpore and Kaptee, (Central Provinces), Chikalda and Akola in Berar. Journal of Asiatic Society Bengal 40(2): 207–215.
- Mehta, P., J. Kulkarni, D. Patil, P. Kolte & P. Khatavkar (2008). A Survey of Critically Endangered Forest Owlet (*Athene blewitti*) in Central India. *Birding ASIA* 10: 77–87.
- Mishra, V.V. & R. Singh (2010). Large-tailed Nightjar Caprimulgus macrurus sightings in Kachchh, Gujarat, India. Indian Birds 5(5): 148.
- Mistri, V., D.M. Rathod & M.U. Jat (2017). Does the Oriental Dwarf Kingfisher *Ceyx erithaca* breed in southern Gujarat? *Indian Birds* 13(3): 82.
- Monga, S.G. & R.K. Naoroji (1983). Birds of the Rajpipla forests South Gujarat. With notes on nests found and breeding recorded and some new observations. *Journal of the Bombay Natural History Society* 80(3): 575–612.
- More, K. (2014). eBird Checklist: https://ebird.org/checklist/S19474459. eBird: An online database of bird distribution and abundance [web application]. eBird, Ithaca, New York. http://www.ebird.org. [Accessed: 14 February 2019]
- Myers, N., R.A. Mittermeier, C.G. Mittermeier, G.A.B. da Fonseca & J. Kent (2000). Biodiversity hotspots for conservation priorities. *Nature* 403: 853–858.
- Pankaj, V. (2016). eBird Checklist: https://ebird.org/checklist/ S28852725.eBird: An online database of bird distribution and abundance [web application]. eBird, Ithaca, New York. http://www. ebird.org. [Accessed: 14 February 2019]
- Parasharya, B.M., C.K. Borad & D.N. Rank (2004). A Checklist of Birds of Gujarat. Bird Conservation Society, Gujarat, 26pp.
- Patel, A. (2017b). eBird CheckList: https://ebird.org/checklist/ S41489453.eBird: An online database of bird distribution and abundance [web application]. eBird, Ithaca, New York. http://www. ebird.org. [Accessed: 14 February 2019]
- Patel, C. (2016). eBird Checklist: https://ebird.org/ebird/view/checklist/ S29434517. eBird: An online database of bird distribution and abundance [web application]. eBird, Ithaca, New York. http://www. ebird.org. [Accessed: 14 February 2019]
- Patel, H. (2015). eBird Checklist: https://ebird.org/ebird/view/checklist/ S26455526. eBird: An online database of bird distribution and abundance [web application]. eBird, Ithaca, New York. http://www. ebird.org. [Accessed: 14 February 2019]
- Patel, J., B. Desai & K. Gamit (2017). Sightings of King Quail in the Dang forest. Flamingo 14(4): 20.
- Patel, J. (2016). eBird Checklist: https://ebird.org/india/checklist/ S44893162. eBird: An online database of bird distribution and abundance [web application]. eBird, Ithaca, New York. http://www. ebird.org. [Accessed: 14 February 2019]
- Patel, J. (2018a). eBird Checklist: https://ebird.org/checklist/S45444182. eBird: An online database of bird distribution and abundance [web application]. eBird, Ithaca, New York. http://www.ebird.org. [Accessed: 14 February 2019]
- Patel, J. (2018b). eBird Checklist: https://ebird.org/checklist/S45096043. eBird: An online database of bird distribution and abundance [web application]. eBird, Ithaca, New York. http://www.ebird.org. [Accessed: 14 February 2019]
- Patel, J.R., S.B. Patel, S.C. Rathor, J.A. Patel, P.B. Patel & A.G. Vasava (2015). New distribution record of the Forest Owlet *Heteroglaux blewitti* Hume 1873 (Aves: Strigiformes: Strigidae) in Purna Wildlife Sanctuary, Gujarat, India. *Journal of Threatened Taxa* 7(12): 7940– 7944. https://doi.org/10.11609/JoTT.o4237.7940-4
- Patel, K., A. Vyas, V. Naik & H. Patel (2020). On the Occurrence of Madras Tree Shrew Anathana ellioti (Waterhouse) (Scandentia: Tupaiidae)

**m**0/0

(in)

from Gujarat State, India. *Journal of Tropical Natural History* 20(1): 111–115.

- Patel, K., V. Naik & H. Patel (2018). Blanford's Rat: New distribution records of Blanford's Rat *Madromys blanfordi* (Thomas, 1881) from Gujarat State, Western India. *Zoos' Print* 33(2): 13–16.
- Patel, P.R. (2017a). Sighting of Rosy Minivet in Vansda National Park: An addition to the avifauna of Gujarat. *Flamingo* 15(1): 8.
- Patel, R.I. (1971). Forest flora of Gujarat State. Forest Dept, Baroda, 272pp.
- Pilo, B., B. Suresh & I. Desai (1996). Sight record of Hodgson's Frogmouth in Shoolpaneshwar Wildlife Sanctuary: a support to Satpura Hypothesis. *Pavo* 33(1 & 2): 155–156.
- Praveen, J., R. Jaypal & A. Pittie (2019). Threatened birds of India (v3.0). Website: http://www.inianbirds.in/Inia/ [Date of publication: 16 December 2019]
- Praveen, J., R. Jayapal & A. Pittie (2020). Checklist of the birds of India (v4.0). Website: http: //www.indianbirds.in/india/ [Date of publication: 07 July 2020].
- Prakash, V. (2017). eBird Checklist: https://ebird.org/checklist/ S36030351. eBird: An online database of bird distribution and abundance [web application]. eBird, Ithaca, New York. http://www. ebird.org. [Accessed: 14 February 2019]
- Rahmani, A.R., M.Z. Islam & R.M. Kasambe (2016). Important Bird and Biodiversity Areas in India: Priority Sites for Conservation (Revised and Updated). Bombay Natural History Society, Indian Bird Conservation Network, Royal Society for the Protection of Birds and BirdLife International (U.K.), 1992pp+xii.
- Raman, T.R.S. (2001). Community ecology and conservation of tropical rainforest birds in the southern Western Ghats, India. PhD Thesis, Indian Institute of Science, Bangalore, India.
- Rasmussen, P.C. & J.C. Anderton (2005). *Birds of South Asia. The Ripley Guide*: Field Guide. 1<sup>st</sup> ed. Vol. 1 and 2. Smithsonian Institution and Lynx Edicions, Washington, D.C. and Barcelona, 378pp.
- Ripley, S.D. (1961). A Synopsis of the Birds of India and Pakistantogether with those of Nepal, Bhutan, Bangladesh and Sri Lanka. Bombay Natural History Society. Oxford University Press. Bombay, 702pp.
- Sahajrao, R. (2019). eBird Checklist: https://ebird.org/checklist/ S62137040. eBird: An Online Database of Bird Distribution and Abundance [web application]. eBird, Ithaca, New York. http://www. ebird.org. [Accessed: 14 February 2019]
- Santharam, V. (1995). Ecology of Sympatric Woodpecker Species of Western Ghats, India. PhD Thesis, Pondicherry University, India.
- Santharam, V. (2003). Distribution, ecology and conservation of the White-bellied Woodpecker *Dryocopus javensis* in the Western Ghats, India. *Forktail* 19: 31–38.
- Saunders, D.A., R.J. Hobbs & C.R. Margules (1991). Biological consequences of ecosystem fragmentation: a review. *Conservation Biology* 5: 18–32.
- Shah, G.L. & S.S. Yadav (1979). A contribution to the flora of Dangs forest in Gujarat: floristic composition, floristic elements and biological spectrum. *Indian Journal of Forestry* 2(1): 13–19.
- Shah, K. (2017). eBird Checklist: https://ebird.org/checklist/S35972748. eBird: An online database of bird distribution and abundance [web application]. eBird, Ithaca, New York. http://www.ebird.org. [Accessed: 14 February 2019]
- Shull, E.M. (1962). Supplementary notes on "The birds of Gujarat" from birds collected in the Surat Dangs, *Journal of Bombay Natural History Society* 59 (2): 658–660.
- Singh, H.S., Raval, B.R., Patel, B.H., Tatu, K., Patel, D., R. Vyas & B.H. Patel (2000). Biodiversity study on Vansda National Park. A Comprehensive Ecological and Socio-Economic Study. GEER Foundation, Gandhinagar, India.
- Stattersfield, A.J., M.J. Crosby, A.J. Long & D.C. Wege (1998). Endemic Bird Areas of the World: Priorities for Biodiversity Conservation. Cambridge, U.K.: BirdLife International, 846pp.
- Suchindra, B. (2014). Management Plan of Purna Wildlife Sanctuary (2014–2024): Vols. I– II. Forest Department, Gujarat State, Ahmedabad.

- Sugathan, R. (1981). A survey of the Ceylon Frogmouth (Batrachostomus moniliger) habitat in the Western Ghats of India. Journal of the Bombay Natural History Society 78(2): 309–316.
- Sullivan, B.L., C.L. Wood, M.J. Iliff, R.E. Bonney, D. Fink & S. Kelling (2009). eBird: a citizen-based bird observation network in the biological sciences. *Biological Conservation* 142: 2282–2292.
- Tembhekar, H. (2015). eBird Checklist: https://ebird.org/ebird/view/ checklist/S21685542. eBird: An online database of bird distribution and abundance [web application]. eBird, Ithaca, New York. http:// www.ebird.org. [Accessed: 14 February 2019]
- Thatte, P., K. Patel & U. Ramakrishnan (2018). Rapid species identification of Sloth Bears from non-invasive samples: a PCR based assay. *Ursus* 29(1): 67–70.
- Theba, I. (2017a). eBird Checklist: https://ebird.org/checklist/ S38969577. eBird: An online database of bird distribution and abundance [web application]. eBird, Ithaca, New York. http://www. ebird.org. [Accessed: 14 February 2019]
- Theba, I. (2017b). eBird Checklist: https://ebird.org/india/checklist/ S35434568.eBird: An online database of bird distribution and abundance [web application]. eBird, Ithaca, New York. http://www. ebird.org. [Accessed: 14 February 2019]
- Trivedi, P. & V.C. Soni (2006). Significant bird records and local extinctions in Purna and Ratanmahal Wildlife Sanctuaries, Gujarat, India. *Forktail* 22: 39–48.
- Trivedi, P. (2003). Bird study of Purna Wildlife Sanctuary, Dangs under biodiversity study of Purna Wildlife Sanctuary. Unpublished final report. GEER Foundation, Gandhinagar, India.
- Trivedi, P. (2006). Ecology and Conservation of Avifauna of Some Forested Areas in Gujarat, India. PhD thesis, Saurashtra University, Rajkot, India.
- Vachhani, A. (2019). eBird Checklist: https://ebird.org/ebird/view/ checklist/S52627520. eBird: An online database of bird distribution and abundance [web application]. eBird, Ithaca, New York. http:// www.ebird.org. [Accessed: 14 February 2019]
- Vijayan, V.S. (1979). Parambikulam Wildlife Sanctuary and Adjacent areas. Journal of the Bombay Natural History Society 75(3): 888–900.
- Worah, S. (1991). The ecology and management of a fragmented forest in south Gujarat India: the Dangs. PhD Thesis, University of Poona, Pune, India.

Author details: NIKUNJ JAMBU is a Zoologist with more than a decade's work experience spanning avian, mammalian and herpetology field research. He holds a zoology master's degree from the Maharaja Sayajirao University of Baroda, with a specialisation in avian biology. Over the years, he has worked on various aspects of avifaunal research and wildlife species conservation in various protected areas spread across India. His special interests are breeding ecology of birds, GIS, and remote sensing in wildlife conservation. KAUSHAL PATEL is currently part of the carnivore and herbivore ecology and conservation team at Wildlife Conservation Society-India, and in the past has worked with National Centre for Biological Sciences, Bangalore. His research interests lie in diversity and distribution of mammalian and avian fauna and in landscape conservation.

Author contributions: Data collection and manuscript preparation done by NJ and KP. Maps are prepared by KP.

Acknowledgements: An initial big thanks to Dr. Suchindra Busi (IFS), without whom, none of these would have been possible. We are thankful to Shri Jamal Khan (IFS), then PCCF-Wildlife, Gujarat for providing necessary permissions (WLP/28/C/1085-86/2015-16 and WLP/28/C/118-20/2016-1) for our field work. We sincerely thank Shri. Anand Kumar (IFS), then DCF of North Dang Division, Ahwa-Dang, Gujarat for giving us the freedom to instate an event called "Dangs Bird festival" in 2016 and to Shri. Agnesshwar Vyas (IFS), DCF, North Dang Division, Ahwa-Dang, Gujarat for continuing this event as well as for providing us with logistic support during the field work. No field work is possible with the support of field staff. We are also thankful to the forest rangers, watchers, volunteers, and all the participants of Dangs Bird Festival (2016–2018) as well as in Dangs Vulture Census 2016. We like to extend our gratitude to Ms. Avana Viswanath for helping with language of the manuscipt. Also, thanks to Ms. Avani Kulkarni and Hareendra Baraiya for translating the abstract in Gujarati.



Identification of a unique barb from the dorsal body contour feathers of the Indian Pitta *Pitta brachyura* (Aves: Passeriformes: Pittidae)

-- Prateek Dey, Swapna Devi Ray, Sanjeev Kumaar Sharma, Padmanabhan Pramod, Ram Pratap Singh, Pp. 18781-18791

We regret to withdraw our manuscript entitled "Identification of a unique barb from the dorsal body contour feathers of the Indian Pitta *Pitta brachyura* (Aves: Passeriformes: Pittidae)" published in the Journal of Threatened Taxa [(Vol. 13 No. 7 (2021)] due to an inadvertent error in the Map of India.

Journal of Threatened Taxa | www.threatenedtaxa.org | 26 June 2021 | 13(7): 18792–18799 ISSN 0974-7907 (Online) | ISSN 0974-7893 (Print) https://doi.org/10.11609/jott.7195.13.7.18792-18799 #7195 | Received 15 February 2021 | Final received 30 March 2021 | Finally accepted 01 May 2021 2019

## Underestimated diversity of *Cnemaspis* Strauch, 1887 (Sauria: Gekkonidae) on karst landscapes in Sarawak, East Malaysia, Borneo

### Izneil Nashriq 1 💿 & Indraneil Das 2 💿

<sup>1,2</sup>Institute of Biodiversity and Environmental Conservation, Universiti Malaysia Sarawak, 94300 Kota Samarahan, Sarawak, Malaysia. <sup>1</sup>izneilnshrq@gmail.com, <sup>2</sup>idas@unimas.my (corresponding author)

Abstract: The paraphyletic group of Old World rock gecko genus *Cnemaspis*, currently comprises ~180 described species from Africa and Asia. The south-east Asian clade with 63 described species, is most diverse on the Thai-Malay Peninsula, with just five species known from Borneo, an island biodiversity hotspot. Karst regions are known as centres for species endemism, and vast areas of caves and karst exist across northern Borneo. Fieldwork from 2017 to 2020 recovered additional undescribed species of *Cnemaspis* from areas of karst forests in western and northern Sarawak. These discoveries emphasize the importance of preserving areas of limestone karst within rainforest areas for maintaining species diversity, as well as accelerating research on documenting the biota.

Keywords: Biodiversity, rock gecko, systematics.

Bahasa Malaysia: Kumpulan paraphyletic cicak batu genus *Cnemaspis* dari Dunia Lama, kini dianggarkan mempunyai ~180 spesis dikenal pasti dari Afrika dan Asia. Klad Asia tenggara dengan 63 spesis terhurai, dilihat lebih pelbagai di semenanjung Thai-Malay, dengan hanya lima spesis dikenal pasti dari Borneo, sebuah pulau kaya dengan kepelbagaian hidupan. Kawasan batu kapur diketahui sebagai kawasan tumpuan spesis endemik, dengan jumlah bilangan kawasan gua dan batu kapur yang besar di utara Borneo. Kerja lapangan daripada 2017 hingga 2020 telah menambahkan bilangan spesis Cnemaspis dari kawasan hutan batu kapur di barat dan utara Sarawak. Penemuan ini menekankan kepentingan memelihara kawasan batu kapur dalam hutan hujan tropika untuk menjaga kepelbagaian spesis, serta meningkatkan kajian dan dokumentasi biota.

Editor: Raju Vyas, Vadodara, Gujarat, India.

Date of publication: 26 June 2021 (online & print)

**OPEN ACCESS** 

0 0

Citation: Nashriq, I. & I. Das (2021). Underestimated diversity of *Cnemaspis* Strauch, 1887 (Sauria: Gekkonidae) on karst landscapes in Sarawak, East Malaysia, Borneo. *Journal of Threatened Taxa* 13(7): 18792–18799. https://doi.org/10.11609/jott.7195.13.7.18792-18799

**Copyright:** © Nashriq & Das 2021. Creative Commons Attribution 4.0 International License. JoTT allows unrestricted use, reproduction, and distribution of this article in any medium by providing adequate credit to the author(s) and the source of publication.

Funding: This research was supported by the Niche Research Grant Scheme of the Ministry of Higher Education, Government of Malaysia: NRGS/1087/2013(01); additional funding came from the Sarawak Oil Palm Berhad: IA010200-0706-0015.

Competing interests: The authors declare no competing interests.

Author details: IZNEIL NASHRIQ holds an MSc in Animal Systematics from the Institute of Biodiversity and Environmental Conservation, Universiti Malaysia Sarawak. His fields of interest include taxonomy, ecology and biogeography. Since 2016, he have been a member of the Herpetofaunal Biology Lab, assisting with project involving herpetofaunal conservation. INDRANEIL DAS has a DPhil in Animal Ecology from the University of Oxford, and was a Fulbright Fellow at the Museum of Comparative Zoology, Harvard University. He is currently Professor at the Institute of Biodiversity and Environmental Conservation, Universiti Malaysia Sarawak, where he pursues his research and teaching interests in ecology, systematics and conservation biology.

Author contributions: ID conceived, designed and obtained funding. ID and IN collected field data and wrote the manuscript.

Acknowledgements: We thank the Sarawak Forest Department for the issuance of collecting permits necessary for this study (147)JHS/NCCD/600-7/2/107/JId.2 and Park Permit N0.74/2019). The staff of the Sarawak Forestry Corporation allowed entrance to the national parks and other protected areas. We thank the Institute of Biodiversity and Environmental Conservation, Universiti Malaysia Sarawak, for supporting fieldwork and for lab assistance. We are grateful to Hayden Davis and his team at the Bauer lab, Villanova University for field assistance and Alan Resetar and Joshua Matta of the Field Museum Natural History, Chicago, for permission to reproduce the image of the holotype of *Cnemaspis dringi*. Aaron Bauer and Pui Yong Min provided comments on an earlier draft. This research was supported by the Niche Research Grant Scheme of the Ministry of Higher Education, Government of Malaysia: NRGS/1087/2013(01); additional funding came from the Sarawak Oil Palm Berhad: IA010200-0706-0015.



#### Diversity of Cnemaspis on karst landscapes in Sarawak

### INTRODUCTION

Sarawak State of East Malaysia, located on the northwestern region of the island Borneo, can be divided into two mineralization zones, corresponding to geological provinces, namely, West Sarawak that hosts important metalliferous mineral deposits, which geologically forms part of the Sunda Shield; and centralnorthern Sarawak, which is renowned for fossil fuels, such as oil, gas and coal deposits. Limestone outcrops cover 520km<sup>2</sup> (or 0.4%) of Sarawak, and are reported to be shallow marine deposits ranging from Upper Carboniferous to Miocene (Gendang et al. 2008). Older limestone deposits are located in western Sarawak, while the younger one are found in central and northern Sarawak. Karstic regions have been regarded as biodiversity reservoirs that can be used as stock for repopulating degraded environments during ecosystem reassembly (Schilthuizen 2004). Past research conducted on karst formations and adjacent limestone forests in the Sundas have resulted in improved knowledge of endemic species of flora and invertebrates, as well as better appreciation of their endemicity. Microendemic karst-dwelling species of squamate reptiles too have been identified and described from such landscapes (Ellis & Pauwels 2012; Grismer et al. 2015).

In Borneo, recent discoveries of lizard species have been made, especially in areas with forest cover, including species of Cnemaspis (Grismer & Chan 2009; Kurita et al. 2017), Cyrtodactylus (Hayden et al. 2019), and Lygosoma (Karin et al. 2018), highlighting the underestimated nature of the diversity. At the same time, the landscape of Borneo is experiencing rapid change through deforestation from activities such as large- to small-scale agriculture and colonization, unsustainable logging, fires, mining and construction of infrastructure (Bennet 2017), resulting in the degradation of the ecosystem. Cnemaspis Strauch, 1887 is a lizard genus allocated to the family Gekkonidae, comprising ~180 described species from tropical Africa and Asia (Uetz et al. 2021), making it one of the most speciose Old World gekkonid genera. As currently constituted, the genus has been shown to be polyphyletic (Gamble et al. 2012; Grismer et al. 2014). Members of the genus in Asia occupy habitats ranging from lowland dipterocarp forests to primary and old-growth forests, often within karst, granite or sandstone landscapes (Das & Bauer 1998; Iskandar et al. 2017).

The south-east Asian *Cnemaspis* group has been reported from areas of Myanmar, Thailand, Vietnam, Cambodia, Laos, Peninsular Malaysia, Singapore, Nashriq & Das

10 O

Sumatra, Borneo, and Java, in addition to numerous small and mid-sized islands off some of these landmasses. With its distribution extending from the subtropical eastern Himalaya and Indo-China, to tropical areas of Sundaland, the highest diversity is encountered on the Thai-Malay Peninsula (Kurita et al. 2017). Phylogenetic analyses of south-east Asian Cnemaspis have revealed two divergent lineages: the southern Vietnamese insular endemics and a lineage containing three major clades referred to as the Pattani, northern Sunda, and southern Sunda clades distributed sporadically along the northern, western and southern edges of the Sunda Shelf, extending from southern Vietnam, Cambodia and Thailand, southward through the Thai-Malay Peninsula, to Borneo (Grismer et al. 2014, 2015; Kurita et al. 2017; Wood et al. 2017). The Pattani clade, restricted to the southernmost portion of peninsular Thailand, is sister to the northern Sunda and southern Sunda sister clades. The northern Sunda clade extends from Vietnam to central Peninsular Malaysia, while the southern Sunda clade extends from southern Peninsular Malaysia and Singapore, eastward through the Seribuat, Anambas, and Natuna archipelagos to northwestern Borneo.

The first member of the genus Cnemaspis on Borneo was reported by Gray (1845), described as Heteronata kendallii, based on two specimens presented to the British Museum of Natural History by Captain Edward Belcher, with locality given simply as "Borneo". Smith (1925) described the second Bornean species, Gonatodes nigridius, from "Mt. Gading" (= Gunung Gading). Dring (1979) subsequently discovered that one of Gray's syntypes was a juvenile Cnemaspis nigridia (Smith, 1925), and designated the other as the lectotype of Cnemaspis kendallii. Das & Bauer (1998) described Cnemaspis dringi from Labang Camp, Bintulu, Sarawak and Grismer & Chan (2009) recorded the first karstendemic species on Borneo, Cnemaspis paripari from Gua Pari Pari (Fairy Cave) and Gua Angin (Wind Cave), in the Bau region of Sarawak. The most recent discovery was by Kurita et al. (2017), who described Cnemaspis leucura from Gunung Penrissen, Sarawak. These five species currently represent the known diversity of the genus on Borneo. Bornean Cnemaspis are represented by two major lineages (the nigridia group and the kendallii group); however, Kurita et al. (2017) recovered a basal polytomy of Cnemaspis dringi, the nigridia group, and the kendallii group, suggesting multiple origins of the Bornean Cnemaspis.

During recent fieldwork, we discovered additional populations of *Cnemaspis* in areas of limestone formations which, on the basis of morphological (T)

characters and phylogenetic divergence, we regard as new species. We here describe the distribution and habitats of these geckos.

### MATERIALS AND METHOD

Inventories were conducted between 2017 and 2020, and collections were made during both day and night at a number of localities in Sarawak. A hand-held Global Positioning System Garmin, GPSMap 76CS receiver (datum WGS 84) was used for georeferencing. We used Google Maps and Google Earth Pro to identify areas for sampling, prioritizing the presence of intact vegetation with a greater possibility of the occurrence of members of the genus. Sites inspected included national parks, nature reserves and other areas within karst formations, as well as non-karst areas. The visual encounter survey method was used to locate individuals, and macro- and micro-habitat features were identified. Specimens were photographed using a Nikon D600 DSLR camera and 105mm Micro-Nikkor f/2.8 D lens, illuminated by a speedlight flash unit (SB800), using a Lastolyte softbox. Temperature and humidity of the study sites were recorded using CENTER 315 humidity temperature meter. Specimens were collected manually, euthanized with the use of sodium pentobarbital, fixed in 10% buffered formalin prior to storage in 70% ethanol in the collection of the museum of the Institute of Biodiversity and Environmental Conservation, Universiti Malaysia Sarawak (UNIMAS). Tissue samples were taken and preserved in 95% ethanol for DNA analysis.

#### **STUDY SITES**

We obtained research permit for collection and permission to enter national parks and conduct studies from the Sarawak Forest Department for multiple localities. Habitat associations of members of the

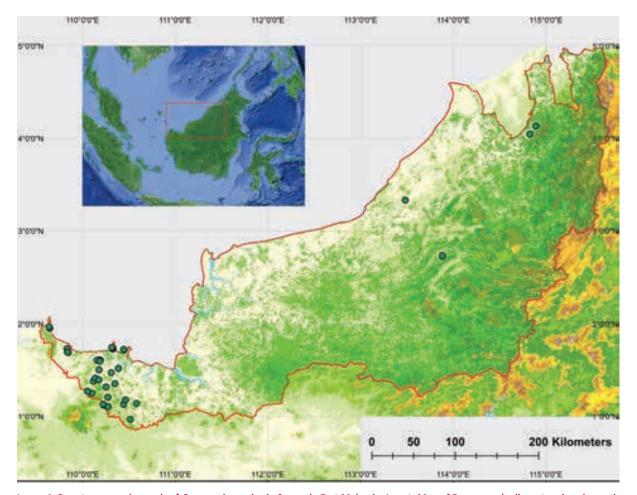


Image 1. Forest cover and records of *Cnemaspis* species in Sarawak, East Malaysia. Insert: Map of Borneo and adjacent regions in south-east Asia showing the enlarged area below. Vector tile of Sarawak Forest Cover 2019 by Sarvision. Updated as of October 2020. Developed for Heart of Borneo (HoB) initiative by WWF-Netherlands, WWF-Indonesia and WWF-Malaysia.

lineage and habitat assessments were conducted by day, while collections of specimens were conducted between 2000–2300 h. A total of 27 areas were surveyed during the present study (Table 1), including primary and secondary forests. Sites included the Kayan Plateau sandstone of Bako National Park; Kayan sandstone of Gunung Gading National Park, the Serapi Range, Kubah National Park, Santubong National Park, and on the Pedawan Formation of Gunung Penrissen. The Bau Limestone which includes karst towers and formations, such as Fairy Cave and Wind Cave Nature Reserve, and Dered Krian National Park; Kedadom and Pedawan limestone formations in Siburan and Serian District, consisting of multiple karst hills and caves, such as Gua Raya, Gua Rabus, Gua Silabur, Gua Simadang and Gua Sireh; the Belaga Formation of central Sarawak, Pelagus National Park; the Nyalau/Sibuti Formation of Niah National Park; and also the Melinau Limestone and Mulu Formation of the Gunung Mulu National Park, northern Sarawak.

Limestone hills are characteristically steep-sided, with subvertical to overhanging cliffs. The base of limestone hills exhibit deep horizontal notches or undercuts due to dissolution by streams, groundwater or swamp water, and the collapse of the limestone cliffs contributing to the reduction in size of limestone hills. Mazed with numerous caverns and cave systems, limestone hills range in height and size, and provide multiple microclimates.

#### RESULTS

In western Sarawak, habitats occupied by Cnemaspis are present both within the protected areas network (such as national parks) and in unprotected ones. Additional populations were recorded within the Siburan and Serian districts. The deposits of Kedadom and Pedawan formations are of Late Jurassic - Late Cretaceous age. The karst towers of these regions reach elevation of approximately 700m, and are dominated by mesophytic flora. Streams, often originate from these formations. Some of the karstic areas are bounded by human activities such as orchards and plantations, limestone mining and land development. Individuals were found usually on ground level spatially constrained to an area with multiple degree of surfaces. In northern Sarawak, the habitat of Cnemaspis is located within the Melinau Limestone formation, within the protected boundaries of Gunung Mulu National Park. Deposited in the Eocene to the Miocene, this geological formation

reaches a height of approximately 1,700m. Specimens were found at ground level, on stalactites and on walls of the cave entrance.

Substrate identified associated with *Cnemaspis* can be classified into granite, limestone, sandstone and vegetation. Cnemaspis kendallii is here considered the most generalized species, being observed on multiple substrates, and showing overlapping distribution (= syntopic) with C. nigridia, C. paripari, and C. leucura. C. kendallii may persist in disturbed areas such as the detached forest patch of Sama Jaya Nature Reserve, which serves as a rainforest park in an urban setting. Covering 38ha, the population is disconnected from the major forest region. Another example of persistency is observed in the population of *C. paripari* from the Fairy Cave Nature Reserve which occurs as an isolated karst hill measuring about 4ha, detached from the major Bau Limestone formation by 800 m of lowland. Members of the genus are often found syntopic with other gecko species, especially Bent toed geckos, Cyrtodactylus.

Rock crevices act as shelters into which geckos typically retreat when threatened. Furthermore, crevices also serve as a nursery for eggs. Egg-clutches were observed in pairs, embedded within depressions of mineral formations in such moisture-laden microhabitats. For the first two species, communal nesting, as evidenced from multiple egg-scars on rocks, was noticed. Habitat descriptions of Bornean *Cnemaspis* are summarised in Table 2.

## DISCUSSION

The discovery of undescribed *Cnemaspis* reveals the poorly-known nature of the herpetofauna of Borneo. Based on surveys and satellite imagery, sites of occurrence tend to be isolated and restricted to mineral formations and intact secondary to primary forests. Although environmental conversion can occur naturally, human activities have intensified the decline of many habitats. Major conservation concerns that can be identified from this study are major and minor agricultural practices, mining of limestone for industry and deforestation. These factors seriously influence the quality and extant of *Cnemaspis* habitats in Sarawak.

Populations of *Cnemaspis* geckos are fragmented by human intervention. The hills of the Bau Limestone stretching to the Pedawan formation and along with Kedadom and Sadong formations comprise karst outcrops of which some parts are mined for industrial uses such as cement production. Shifting agriculture and

Table 1. Study sites in Sarawak State, East Malaysia (Borneo), with reference to geological formations and general habitat descriptions. Asterix indicates locality where species of *Cnemaspis* have been recorded.

	Localities, Division	Coordinates	Geological Formation and General Habitat Type
1*	Bako National Park, Kuching	1.7179°N, 110.446°E	Plateau Sandstone Formation ~ 200m. Coastal forest, swamp forest, mixed dipterocarp forest
2*	Bengoh Range, Bau	1.252°N, 110.102°E	Kayan Sandstone Formation ~ 900m. Mixed dipterocarp forest, with agriculture and human settlements on foothills
3*	Borneo Highlands at Gunung Penrissen, Padawan	1.135°N, 110.221°E	Kayan Sandstone Formation $\sim$ 1,000m. Mixed dipterocarp forest, submontane forest
4*	Dered Krian National Park, Bau	1.3802°N, 110.163°E	Bau Limestone Formation ~ 400m. Karst formation, dominated by herbaceous plants and mid-sized trees; conversion to commercial plantation on foothills
5*	Gua Angin, Bau	1.416°N, 110.133°E	Bau Limestone Formation $\sim$ 50m. Cave systems, dominated by herbaceous plants and mid-sized trees
6*	Gua Pari Pari, Bau	1.381°N, 110.117°E	Bau Limestone Formation ~ 250m. Cave systems, dominated by herbaceous plants and mid-sized trees
7*	Gua Rabus, Temurang, Padawan	1.207°N, 110.273°E	Pedawan Formation ~ 500m. Cave system dominated by herbaceous plants and mid-sized tree; natural vegetation hemmed by horticulture
8	Gua Raya, Kampung Chupak, Serian	1.285°N, 110.429°E	Sadong Formation ~ 600m. Abandoned bird-nest harvesting operations in cave system, broken plank walks, dominated by herbaceous plants and mid-sized trees
9*	Gua Silabur, Lobang Batu, Tebakang, Serian	0.969°N, 110.516°E	Sadong Formation $\simeq$ 50m. Cave system dominated by herbaceous plants to mid-sized trees and bounded by local horticulture.
10*	Gua Simadang, Temurang, Padawan	1.207°N, 110.274°E	Pedawan Formation ~ 500m. Cave system dominated by herbaceous plants to mid-sized trees and bounded by local horticulture.
11*	Gua Sireh, Kampung Bantang, Serian	1.180°N, 110.463°E	Sadong Formation ~ 350m. Archaeological site. Cave system dominated by herbaceous plants and mid-sized trees, hemmed in by horticulture
12*	Gunung Gading National Park, Lundu	1.691°N, 109.845°E	Gading Formation ~ 850m. Mixed dipterocarp forest, with granite boulders and scree at foothills
13*	Kampung Mambong, Siburan	1.355°N, 110.351°E	Bau Limestone Formation ~ 100m. Weathered limestone hills, dominated by herbaceous plants and mid-sized trees, hemmed in by horticulture
14*	Kampung Puak, Bau	1.358°N, 110.141°E	Bau Limestone Formation ~ 400m. South of Dered Krian and Fairy Cave, its sharp limestone ridges dominated by herbaceous vegetation and mid-sized trees; small stream present
15*	Kampung Skio, Bau	1.396°N, 110.176°E	Bau Limestone Formation ~ 250m. Outcrops connected to Dered Krian formation; cave opening with small stream
16*	Kubah National Park, Kuching	1.612°N, 110.196°E	Kayan Sandstone Formation ~ 850m. Mixed dipterocarp forest; forest stream originate from upper elevation
17*	Lambir Hills National Park, Miri	4.198°N, 114.042°E	Lambir Formation ~ 450m. Mixed dipterocarp forest, with steep slope
18*	Limestone Hills of Jambusan- Samadang, Siburan	1.319°N, 110.255°E	Pedawan Formation ~ 300m. Karst formation, bounded by river and oil palm plantation
19*	Limestone hills, Serian-Tebedu, Serian	1.130°N, 110.444°E	Kedadom Formation ~ 300m. Karst formation, dominated by herbaceous vegetation; presence of small stream
20*	Gunung Mulu National Park, Miri	4.041°N, 114.812°E	Melinau Limestone Formation ~ 1,750 m; Mulu Formation ~2,376m. Massive karst formation, submetamorphic slates and hard sandstones, mixed dipterocarp forests at points of sampling; other vegetation types at higher elevations or other sites within the National Park
21	Nanga Pelagus, Belaga	2.169°N, 113.056°E	Pelagus Formation Low sandstone hills; small forest streams
22	Niah National Park, Miri	3.824°N, 113.761°E	Subis Limestone ~ 350m. Karst formation within lowland mixed dipeterocarp forest
23	Pelagus National Park, Belaga	2.188°N, 113.056°E	Pelagus Formation Mixed dipterocarp forest at edge of Rajang River
24*	Ranchan Pool Forest, Serian	1.143°N, 110.584°E	Sadong Formation ~ 800m. Sandstone hill with forest stream, frequented as recreational area
25*	Sama Jaya Nature Reserve, Kuching	1.522°N, 110.387°E	Alluvium flat ~ 0m. Forest reserve within city of Kuching, comprising Kerangas (Bornean heath) forests with blackwaters and mixed dipterocarp forest
26*	Gunung Santubong National Park, Kuching	1.743°N, 110.317°E	Kayan Sandstone Formation $\sim$ 800m. Mixed dipterocarp forest, with streams and waterfalls
27	Tinbarap Oil Palm Plantation, Miri	4.055°N, 114.238°E	High Value Conservation forest ~ 0m. Conserved forest patch; blackwater swamp forest

Table 2. Summary of Cnemaspis habitat use and activity on Borneo.

Encoine	A attive newind		Preferred	substrate	
Species	Active period	Granite	Limestone	Sandstone	Vegetation
kendallii	Diurnal	+	+	+	+
nigridia	Nocturnal	+	-	-	-
dringi	NA	NA	NA	NA	+
paripari	Nocturnal	-	+	-	-
leucura	Nocturnal	-	-	-	-
Species 1	Nocturnal	-	+	-	-
Species 2	Nocturnal	-	+	-	-
Species 3	Nocturnal	-	+	-	-



Image 2. Karsts habitat for *Cnemaspis* in Sarawak: Top and bottom left—limestone hills in Serian District | Top right—egg scars within crevices of limestone formation | Bottom right—*Cnemaspis* gecko on limestone substrate. © Izneil Nashriq

mining activities are both widespread and sometimes intense in Sarawak, which, if not mitigated or done sustainably, not only affect these geckos, but in a wider context, result in loss of biological diversity as a whole.

# CONCLUSION

The accretion of species of *Cnemaspis* on Borneo has been somewhat sluggish, starting with *C. kendallii* in 1845, *C. nigridia* in 1925, *C. dringi* in 1998, *C. paripari* in 2009, and most recently, *C. leucura* in 2017. The effort of locating specimens may be thwarted by their occupancy of relatively inaccessible areas and microhabitats,




Image 3. Bornean species of rock geckos. A—*Cnemaspis kendallii* | B—*Cnemaspis nigridia* | C—*Cnemaspis dringi* | D—*Cnemaspis paripari* | E—*Cnemaspis leucura* | F—*Cnemaspis* Sp. 1 | G—*Cnemaspis* Sp. 2 | H—*Cnemaspis* Sp. 3. © A, B, D, F, H—Indraneil Das; C—Joshua Matta; E—Pui Yong Min; G—Hayden Davis

besides the ecologically cryptic nature of these species. In addition to the described species, four from western Sarawak, and one in central Sarawak, morphological and genetical data reveal the existence of three additional species from western and northern Sarawak. Mineral formations of Sarawak are home to a disproportionate number of *Cnemaspis*, all except one showing rupicolous adaptations. Only *C. kendallii* inhabits forested areas, and is sylvicolous. On the other hand, *C. nigridia* is restricted to granite formations; *C. paripari* endemic to limestone formations; and *C. leucura* from sandstone formations. All three undescribed species reported in this study inhabit separate limestone formations. This brings the number of species to a total of eight occurring on the island of Borneo, an increase of 60% of the fauna.

The study was focused largely in western Sarawak. The formations in western Sarawak are relatively more accessible compared to those of central and northern Sarawak. Future efforts should be directed in finding species of *Cnemaspis* in these latter areas, especially along regions of limestone karst.

#### REFERENCES

- Bennett, L. (2017). Deforestation and Climate Change. The Climate Institute, Washington, D.C., 16pp.
- Das, I. & M.A. Bauer (1998). Systematics and biogeography of Bornean geckos of the genus *Cnemaspis* Strauch, 1887 (Sauria: Gekkonidae), with the description of a new species. *The Raffles Bulletin of Zoology* 46(1): 11–28.
- Dring, J.C.M. (1979). Amphibians and reptiles from northern Terengganu, Malaysia, with descriptions of two new geckos: *Cnemaspis* and *Cyrtodactylus*. Bulletin of the British Museum of Natural History (Zoology) 34: 181–241.
- Ellis, M. & O.S.G. Pauwels (2012). The bent-toed geckos (Cyrtodactylus) of the caves and karst of Thailand. *Cave and Karst Science* 39: 16–22.

070

- Gamble, T., E. Greenbaum, T.R. Jackman, A.P. Russel & A.M. Bauer (2012). Repeated origin and loss of adhesive toepads in geckos. *PLoS One* 7(6): 1–10.
- Gendang, R.A., A.S. Hasyim & D. Johari (2008). Geochemistry of the limestone resources in Sarawak. Minerals and Geoscience Department, Malaysia, 133–140pp.
- Gray, J. E. (1845). Catalogue of the Specimens of Lizards in the British Museum. British Museum (Natural History), London, xxviii+289pp.
- Grismer, L.L. & K.O. Chan (2009). A new species of karst dwelling *Cnemaspis* Strauch 1887 (Squamata: Gekkonidae) from Sarawak, Borneo. *Zootaxa* 2246: 21–31.
- Grismer, L.L., P.L.J. Wood, S. Anuar, A. Riyanto, N. Ahmad, M.A. Muin, M. Sumontha, J.L. Grismer, K.O. Chan, E.S.H. Quah & O.S.G. Pauwels (2014). Systematics and natural history of Southeast Asian rock geckos (genus *Cnemaspis* Strauch, 1887) with description of eight new species from Malaysia, Thailand and Indonesia. *Zootaxa* 3880: 1–147.
- Grismer, L.L., P.J.L. Wood, E.S.H. Quah, S. Anuar, E. Ngadi & N. Ahmad (2015). A new insular species of Rock Gecko (*Cnemaspis* Boulenger) from Pulau Langkawi, Kedah, Peninsular Malaysia. *Zootaxa* 3985(2): 203–218.
- **Iskandar, D.T., J.A. McGuire & T. Amarasinghe (2017).** Description of five new day geckos of *Cnemaspis kandiana* group (Sauria: Gekkonidae) from Sumatera and Mentawai Archipelago, Indonesia. *Journal of Herpetology* 51(1): 142–153.
- Karin, B.R., E.S. Freitas, S. Shonleben, L.L. Grismer, A.M. Bauer & I. Das (2018). Unrealized diversity in an urban rainforest: A new species of *Lygosoma* (Squamata: Scincidae) from western Sarawak, Malaysia (Borneo). *Zootaxa* 4370: 345–362. https://doi.org/10.11646/ zootaxa.4370.4.2
- Kurita, T., K. Nishikawa, M. Matsui & T. Hikida (2017). A new species of rock gecko genus *Cnemaspis* (Squamata: Gekkonidae) from western Sarawak. *Zootaxa* 4256(6): 525–538.
- Schilthuizen, M. (2004). Land snail conservation in Borneo: limestone outcrops act as arks. *Journal of Conchology* 3:149–155.
- Smith, M.A. (1925). Contributions to the herpetology of Borneo. Sarawak Museum Journal 3: 15–34.
- Uetz, P., P. Freed & J. Hošek (eds.) (2021). The Reptile Database, http://www.reptile-database.org, accessed 10 February 2021.
- Wood, J.P.L., L.L. Grismer, A. Aowphol, C.A. Anguilar, M. Cota, M.S. Grismer, M.L. Murdoch & J.J.W. Sites (2017). Three new karst-dwelling *Cnemaspis* Strauch, 1887 (Squamata: Gekkonidae) from Peninsular Thailand and the phylogenetic placement of *C. punctatonuchalis* and *C. vandeventeri*. *PeerJ* 5: e5884. https://doi. org/10.7717/peerj.2884



Journal of Threatened Taxa | www.threatenedtaxa.org | 26 June 2021 | 13(7): 18800–18808 ISSN 0974-7907 (Online) | ISSN 0974-7893 (Print) https://doi.org/10.11609/jott.5989.13.7.18800-18808 #5989 | Received 13 April 2020 | Final received 27 June 2020 | Finally accepted 10 June 2021



COMMUNICATION IN THE REPORT OF T

#### P. Nanda 1 💿 & L. Tamang 2 💿

<sup>1</sup>Department of Zoology, Dera Natung Govt College, Itanagar, Arunachal Pradesh 791113, India.
<sup>2</sup>Department of Zoology, Rajiv Gandhi University, Rono Hills, Doimukh, Itanagar, Arunachal Pradesh, 791112, India.
<sup>1</sup>nandapz71@gmail.com, <sup>2</sup>lakpatamang@rediffmail.com (corresponding author)

**Abstract:** A new species of nemachilid loach *Aborichthys barapensis*, is described based on two adult specimens (91 and 97 mm SL) from the Barap Stream (a tributary of the Brahmaputra River basin) in the southeastern most part of the state of Arunachal Pradesh bordering Myanmar. The new species is distinguished from its congeners in having a narrow black basicaudal bar without a black ocellus on the upper end (vs. present); and in having a very low dorsal and ventral adipose crests (vs. prominent; absent in *A. waikhomi*). The new species is further distinguished from its congeners by the following combination of characters: body with 24–26 oblique bars along the flank; interspace narrower than bars on body; moderately rounded caudal fin with five distinct black to brown cross bars; vent closer to the caudal-fin base (44.1–45.1 % standard length) than to snout tip.

Keywords: Barap Stream, northeastern India, upper Brahmaputra River basin.

ZooBank: urn:lsid:zoobank.org:pub:37F13A6D-EB10-4529-BF0C-A88A1F57D225

Editor: Anonymity requested.

#### Date of publication: 26 June 2021 (online & print)

Citation: Nanda, P. & L. Tamang (2021). Aborichthys barapensis, a new species of river loach (Cypriniformes: Nemacheilidae) from Arunachal Pradesh, the eastern Himalaya, India. Journal of Threatened Taxa 13(7): 18800–18808. https://doi.org/10.11609/jott.5989.13.7.18800-18808

Copyright: 
<sup>©</sup> Nanda & Tamang 2021. Creative Commons Attribution 4.0 International License. JoTT allows unrestricted use, reproduction, and distribution of this article in any medium by providing adequate credit to the author(s) and the source of publication.

Funding: The study was conducted without the support of funding agency.

Competing interests: The authors declare no competing interests.

Author details: PRASANTA NANDA is zoologist in Department of Zoology, Dera Natung Govt College, Itanagar. He is working in the area of fish biology of eastern Himalaya. LAKPA TAMANG is an amateur naturalist who is interested in freshwater fish taxonomy and working as fish museum attendant in the Department of Zoology, Rajiv Gandhi University Museum of Fishes (RGUMF) based at Ronohills, Doimukh, Itanagar, Arunachal Pradesh.

Author contributions: Both authors have equally contributed in designing, data recording and analysis, interpretation, drafting of manuscripts, critical review and revisions.

Acknowledgements: We are grateful to Dr. N.T. Rikam, Principal, DNGC, Itanagar for providing laboratory facilities. We are also thankful to Mr. Nali K. Rangsong inhabitant of Lazu Village in helping in collection of fish.





#### INTRODUCTION

Members of the genus Aborichthys belonging to family Nemacheilidae, is an elongate and slender bodied bottom dwelling freshwater loach, that inhabits fast flowing water of mountain rivers, streams, drainages of Ganga-Brahmaputra River, and is endemic to the eastern Himalaya. They are characterized by having vent situated close behind pectoral girdle, dorsal fin at vertical originated slightly behind pelvic fin-origin; narrow oblique bars on body; a black ocellus at upper extremity of caudal-fin base (but here absent), and rounded or truncate caudal fin marked with concentric rings or irregular black patches, and all fins considerably separated (Chaudhuri 1913; Kosygin 2019; Shangningam 2019). So far, nine species of Aborichthys are recognized as valid, whose diversity is mostly confined to Brahmaputra River basins in Arunachal Pradesh, northeastern India, and its distribution extends to Bhutan and Putao in Myanmar (Chaudhuri 1913, 1919; Hora 1925; Talwar & Jhingran 1991; Shangningam et al. 2019).

The first species Aborichthys boutanensis (Griffith & McClelland, 1842) previously named Cobitis boutanensis known from the neighboring country Bhutan, when the genus was not established. Later, Thoni & Hart (2015) considered it to be a member of *Aborichthys*. The genus was first erected by Chaudhuri (1913) assigning A. kempi as the type species collected by Mr. S.W. Kemp from Sirpo and Egar stream near Rottung and Renging village, Arunachal Pradesh in the east and has since remained monotypic until Hora (1921) described A. elongatus from the Riang River (Brahmaputra Basin), Darjeeling (West Bengal) in the west. Thereafter, Hora (1925) further contributed another species Aborichthys garoensis from Tura, Garo Hills, Assam (now Meghalaya) in the southwest, followed by Barman (1984) who added Aborichthys tikaderi from Namdapha Wildlife Sanctuary, Changlang District in the southeastern part of Arunachal Pradesh. Over the last one decade, six more sympatric species have been described from the upper Brahmaputra River basins in Arunachal Pradesh, viz., Aborichthys waikhomi (Kosygin, 2012) from Bulbulia Stream near Bulbulia, a tributary of Noa-Dihing River, Namdapha, Changlang District in the east; A. kailasi and A. pangensis (Shangningam et al., 2019) from Pange River, Ziro, Lower Subansiri District in the west; and A. iphipaniensis (Kosygin et al., 2019) from Iphipani River, Roing, Lower Dibang Valley District in the east.

While conducting an ichthyological survey in Barap River near Lazu Village in Tirap District, southeastern et b

most part of the Arunachal Pradesh bordering Myanmar, we came across two adult specimens of *Aborichthys*. Later, examination revealed that it belonged to an unnamed species of *Aborichthys*, which is described herein.

#### MATERIAL AND METHODS

Sampling of fishes was done by using caste net with (2 m diameter and 7 mm meshes) in a small and shallow stream (depth ca. 10-30 cm), locally known as 'Barap' (26.898 N & 95.560 E, 1,020 m). The collected specimens were freshly preserved in 10 % formaldehyde in the beginning to hold body coloration, and then transferred to 70 % ethanol after noting down its color. Measurement was made point to point with digital caliper nearest to 0.1 mm. Counts and measurements were made on the left side of specimens following Keskar et al. (2015) except self-explanatory characters, i.e., distances from: dorsal to caudal base, pectoral to pelvic, pectoral to anal, pectoral to vent, pelvic to anal, pelvic to vent, vent to anal, vent to caudal-fin base, anal to caudal base, anal-fin tip to caudal-fin base, vent to anal distance, vent to pelvic distance, mouth length, mouth width, length of medial, lateral and maxillary barbels, caudal peduncle length/caudal peduncle depth, and mouth length/mouth width. Mouth width was measured from posterior extremity of one corner to another and length medially from anterior margin of upper lip to level of posterior margin of lower lip.

Subunits of head are expressed as proportions of lateral head length. Fin rays, cephalic lateralis system, and lateral line pores were counted under a stereo-zoom transmitted light microscope (Magnus MS 24) following Kottelat (1990) except an additional: nasal pores (close to nare), antero-nasal pores (scattered pores in front of nares), pre-nasal pores (two pores situated each side between nare and outer rostral barbel base), supramaxillary pores (running along base of outer rostral barbel to posterior margin of cheek; Figure 1b). Lateral line sensory pores of three patterns - single, double (closely set), or triple (triangular and closely set), counted each pore as one (Figure 2). Three forms of oblique bars along flank (regular, bifurcated or fused). Bifurcated bars – those single bars bifurcate at the top along the dorso-lateral margin of the body, and counted as one; fused bars - those paired bars fused or joined at the top along dorso-lateral margin of the body, and counted as two. Asterisk mark (\*) after a value indicates holotype.

The holotype and paratype are deposited in Estuarine Biology Research Centre (EBRC), ZSI, Gopalpur, India and Dera Natung Government College (DNGC) Itanagar, respectively for future reference.

#### RESULTS

#### Aborichthys barapensis sp. nov.

(Images 1,3; Figures 1,2)

urn:lsid:zoobank.org:act:73848D57-812B-4DC9-BDF2-0F3D847A7DD6

#### Type material

Holotype: EBRC/ZSI/F-12608, 08.iii.2020, 97mm SL, from small diverted course of Barap Stream (Brahmaputra River basin) near Lazu Village, Arunachal Pradesh, 26.898758 N & 95.560656E, 1,020 m, coll. P. Nanda & Nali Kholia Rangsong.

Paratypes: DNGC F–02, 1 specimen, 91 mm SL, same information as in holotype.

### Diagnosis

The new species is diagnosed from its congeners in having a narrow black basicaudal bar without a black ocellus on the upper end (vs. present); and in having a very low dorsal and ventral adipose crests (vs. prominent; absent in *A. waikhomi*). The new species is further distinguished from its congeners by the following combination of characters: body with 24–26 oblique bars along the flank; interspace mostly narrower than bars on body; moderately rounded caudal fin with five distinct black to brown cross bars; vent closer to the caudal-fin base (44.1–45.1 % SL) than to snout tip.

#### Description

For general appearance see Image 1. Morphometric

data are presented in Table 1. Body elongate and slender, body between pectoral fin and posterior tip of dorsal fin cylindrical in cross section and thereafter compressed posteriorly. Body deepest at dorsal-fin origin, depth equal its width. Dorsal profile evenly rising from snout tip to occiput, then horizontal up to point at vertical through tip of anal fin, there after very gently radiating away, due to very low and short dorsal adipose crest, confluent with caudal fin. Ventral profile almost horizontal to anal-fin origin, then gently rising up to its posterior end, thereafter very gently radiating away due to ventral adipose crest, confluent with caudal fin, ventral adipose crest much lower than dorsal, adipose crests much lower in paratype (Image 1a, 2).

Head triangular when viewed dorsally and depressed, longer than caudal fin, width greater than height, length 5.1\*-5.2 times its standard length, but almost equal to pectoral and pelvic fin length, and depth almost equal to length of dorsal-fin base, lateral head length longer than dorsal, dorsal profile evenly slope, and ventral flattened. Snout obtusely pointed in dorsal view. Eyes moderate (11.2-12.4 % HL), dorsally situated, closer to tip of snout than to posterior extremity of opercle, not visible from ventral, 2.1\*-2.8 times smaller than inter-orbital space. Nostril closer to eye than to tip of snout, nares separated by triangular membrane flap dividing it into two parts; anterior nare tubular, attached with membrane flap, membrane flap raised up and slightly twisted posterolaterally, and posterior nare roughly triangular. Three pairs of barbels; one pair maxillary and two pairs of rostral, longer than eye, medial and maxillary barbel almost equal, lateral barbel slightly longer. Medial rostral barbel extending anterior margin of knob on lower lip in holotype, whereas reaching posterior margin of knob in paratype, adpressed lateral rostral barbel reaching or closer to maxillary barbel base, maxillary barbel at

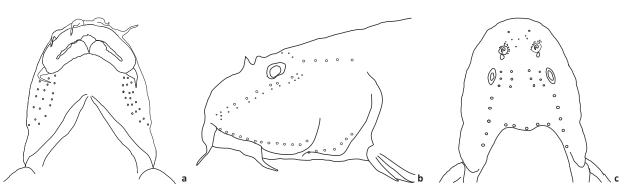


Figure 1. Sketch diagram of Aborichthys barapensis sp. nov., EBRC/ZSI/F-12608, holotype, 97.0mm SL, ventral, lateral and dorsal views, showing sensory pores on cephalic lateralis system: a—preoperculo-mandibular | b—infraorbital, suprapremaxillary, subopercular | c—prenasal, antero-nasal, nasal, supraorbital, temporal, and supratemporal.



Image 1. Aborichthys barapensis sp. nov., EBRC/ZSI/F-12608, holotype, 97.0mm SL, India, Arunachal Pradesh: a—lateral | b—dorsal | c— ventral views. © L. Tamang.



Image 2. Aborichthys barapensis sp. nov., DNGC/F- 02, paratype, 91.0mm SL, India, Arunachal Pradesh, lateral view; showing caudal fin with dark grayish-brown bars and somewhat irregular medial bars.. © L. Tamang.

vertical almost reaching to posterior margin of orbit. Mouth inferior and widely arched, 2.7–2.9\* times wider than long. Lips soft, thick, fleshy & pleated, continuous all around with a deep furrow behind, upper lip broader than lower, with a small incision in the middle. Lower lip with two large roughly triangular pads or knobs

#### Aborichthys barapensis sp. nov.

1

#### Table 1. Biometric data of Aborichthys barapensis sp. nov.

	Holotype	Paratype
Standard length (mm)	97	91
% Standard Length		
Head length	19.1	19.7
Head width	14.4	14.1
Dorsal head length	16.0	16.5
Head depth at nape	10.2	9.7
Body depth at dorsal-fin origin	13.4	12.7
Body width at dorsal-fin origin	12.2	11.6
Predorsal length	47.7	48.2
Pre-pectoral length	18.0	18.1
Pre-pelvic length	46.4	46.0
Pre-anal length	76.3	77.0
Pre-anus length	53.7	53.8
Pectoral-fin length	14.4	14.4
Pectoral-fin base length	5.2	4.4
Dorsal-fin length	13.5	15.4
Dorsal-fin base length	9.8	9.3
Pelvic-fin length	14.4	15.4
Pelvic-fin base length	3.6	3.4
Anal-fin length	13.6	13.3
Anal-fin base length	6.4	6.1
Caudal-fin length	17.0	17.7
Caudal peduncle length	18.0	17.5
Caudal peduncle depth	11.4	11.0
Distances from:		
Dorsal to caudal base	52.8	51.9
Pectoral to pelvic	30.4	28.9
Pectoral to anal	59.7	59.7
Pectoral to vent	40.7	38.7
Pelvic to anal	29.9	30.5
Pelvic to vent	10.4	9.9
Vent to anal	19.5	20.9
Vent to caudal-fin base	44.1	45.1
Anal to caudal base	25.8	24.5
Anal fin tip to caudal-fin base	11.3	10.8
% of Pelvic to anal fin origin	1110	2010
Vent to anal distance	65.2	68.3
vent to pelvic distance	34.8	32.6
% of head length	5.1.5	52.0
Head depth	44.7	53.5
Head width	71.5	75.7
Snout length	41.9	44.9
Eye diameter	11.2	12.4
Inter-orbital width	26.5	30.7
Mouth width	50.3	44.7
	17.3	16.8
Mouth length		
Inner rostral barbel length	17.8	21.8
Outer rostral barbel length	21.6	22.3
Maxillary barbel length	17.3	21.2
Ratio Caudal peduncle length/ caudal peduncle depth	1.6	1.6
асрат		

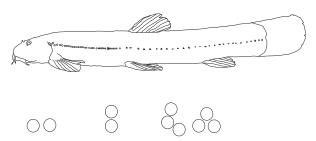


Figure 2. Sketch diagram of *Aborichthys barapensis* sp. nov., EBRC/ ZSI/F-12608, holotype, 97.0mm SL, lateral view, showing three patterns of lateral line sensory pores (single, double, and triple).

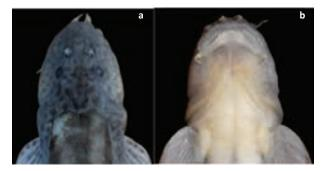


Image 3. Aborichthys barapensis sp. nov., EBRC/ZSI/F-12608, holotype, 97.0 mm SL: a—dorsum showing more graying dusky background and unclear spots, blotches or marks | b—ventral mottled with minute grayish-brown color. © L. Tamang.

separated by extremely narrow median interruption. Processus dentiformis prominent, situated in the middle on upper jaw, its anterior margin arched (Image 3b).

Dorsal fin with two simple and 7½ branched rays, situated at vertical almost in between pectoral-fin and anal-fin origins, at vertical slightly posterior to pelvicfin origin, slightly closer to snout tip than to caudal-fin base, tip of last ray at vertical exceed to anal-fin tip, anterior margins slightly arched towards tip and distal arched, second or third branched ray the longest, length of dorsal and anal fins almost equal. Pectoral fin broadly leaf-shaped, tip obtusely rounded, with one simple, 11 branched rays, fourth or fifth branched ray the longest, anterior margin slightly convex, distal obtusely rounded and tip extending to middle of pectoral- and pelvic-fin origins. Ventral surface of first and second branched ray plain padded. Pelvic fin shape similar to pectoral fin, with 1 simple and 6\* or 7 branched rays, surpassing considerably beyond vent, situated at vertical slightly anterior to dorsal-fin origin, inserted almost middle of pectoral- and anal-fin origins. A small prominent and fleshy axillary pelvic-fin lobe present. Anal-fin with 2\*-3 simple and 51/2 branched rays, anterior margin slightly convex and posterior straight. Caudal fin rounded and

#### Aborichthys barapensis sp. nov.

deepest at posterior end, with first one unbranched ray, 17 branched rays and last one unbranched ray, distal margin moderately arched. Caudal peduncle length 1.6 times its depth. Caudal peduncle equal prepectoral length. Vent situated very closer to pelvic-fin origin (32.6–34.8 % of pelvic to anal-fin origin) than anal-fin origin (65.2–68.3 % of pelvic to anal-fin origin).

Body embedded with minute cycloid scales, more deeply embedded along abdominal mid region that extend up to posterior half of pectoral fin bases. No scales on dorsal and ventral surface of head. Lateral line complete, with 92\*–95 pores, arranged in three patterns as single, double or triple (Figure 2). Pores aligned before pectoral fin origin slightly bulgy, prominent and closely set, causing distinct lateral line, pores beyond pectoralfin origin very small, not bulgy, distantly placed and indistinct, causing poor lateral line which mostly consist of double and triple pores. Cephalic lateralis system comprises of 7+6+6\* or 9+6+7 preoperculo-mandibular, 8\* or 9 subopercular, 13\*–14 suprapremaxillary, 10+12\* or 9+12 infraorbital, 3+3\* supraorbital, 5 temporal, 5 supratemporal, 11\* or 10 nasal, 5\* or 7 antero-nasal, and 2 pre-nasal (Figure 1).

#### Color in preservative

In live, body and head background dusky white with dark brown saddles, spots, irregular marks on body and head. Ventral and lateral region of head mottled with minute brown spots, over all seems brown patch. Cheek, isthmus, chest creamy and beyond up to level of anus dirty white. Dorsum of head darker than body in holotype (Image 3a). Three forms of oblique bars on flank- regular, bifurcate or fuse. Flanks with 24\*-26 (6 pairs fused, 11\*–13 regular, 1 bifurcate) dark brown oblique bars directed backwards, fused bars mostly appear on anterior part of body and one almost below middle of dorsal-fin base; regular and bifurcate bars mostly occur beyond dorsal fin; bars mostly broader than interspace. All fins background semi-transparent. Dorsal fin with 5\*-6 rows of brown spots existing on each radial and one dark brown ocellus at its origin. Pectoral fin with 4–5 rows of brown spots, distinctiveness decreasing posteriorly. Pelvic fin with 3 rows of indistinct brown spots, and anal fin with few brown spots on distal half. Holotype: Caudal fin intense pinkish with five prominent black cross bars, first bar, broadest and moderately arched, situated at subdistal margin, second and third bars widely stretched W-shaped and complete, former slightly broader than later, fourth and fifth bar incomplete extending up to middle, almost of equal width, some part visible on lower edge after interruption,

etb

size of interspaces between bars decreasing towards caudal base, interspace between first and second bars broadest which appears to be caterpillar like (Image 1a). Paratype: Caudal fin light pinkish with five dark brown cross bars, first two outer bars distinct and moderately arched but proximal three bars indistinct, feebly arched and irregular without W-shaped pattern (Image 2).

In 70 % ethanol, body and head background grayishdusky white. Bars, saddles, spots, irregular marks on body and head dark grayish-brown. All fins grayish and semi-transparent, proximal dorsal surface dusky. Caudal fin light pinkish (disappearing) with five dark grayish-brown cross bars in holotype, whereas pinkish color disappeared with five grayish-brown cross bars in paratype. Proximal region of caudal fin more grayish in paratype than holotype.

Remarks: Live holotype exhibits prominent black cross bars on caudal fin with deep pinkish background, whereas dark brown, light pink, and irregular proximal bars in paratype (may be former male and later female).

Comparison. Aborichthys barapensis is easily distinguished from all its congeners in lacking a black ocellus on the upper end of the basicaudal bar (vs. present). It can be further differentiated from A. kempi, A. tikaderi, A. elongatus, A. garoensis, A. iphipaniensis, A. kailashi, A. waikhomi and A. pangensis by the presence of five cross bars on caudal fin (vs. usually two concentric bars in A. kempi, A. tikaderi, A. elongatus, A. garoensis, A. iphipaniensis and A. kailashi; cluster of spots in A. pangensis; irregular black blotches in A. waikhomi). Moreover, distal margin of the caudal fin moderately rounded (vs. almost circularly rounded in A. elongatus and A. tikaderi; U-shaped in A. garoensis; truncate in A. waikhomi and A. pangensis; and obliquely rounded in A. kempi, A. iphipaniensis, and A. kailashi (compare Image 1a with Kosygin 2012; Figure 4a,b,c,e,f for A. elongatus, A. tikaderi, A. garoensis, A. waikhomi and A. kempi; Kosygin et al., 2019; Figure 1b for A. iphipaniensis; Shangningam et al., 2019; Figure 1 for A. kailashi). Further, from A. boutanensis, A. kempi, A. elongatus, A. garoensis, A. tikaderi, A. waikhomi, A. iphipaniensis, A. kailashi, and A. pangensis in having very low and short (vs. prominent) dorsal and ventral adipose crests, but absent in A. waikhomi.

The genus *Aborichthys* exhibits three different positions of vent (Hora 1925): (1) closer to snout tip than to caudal-fin base (Kosygin et al. 2019: *A. garoensis, A. tikaderi, A. iphipaniensis*), (2) closer to caudal-fin base than to tip of snout (Kosygin et al. 2019; Chaudhuri 1913; Shangningam et al. 2019: *A. boutanensis, A. elongatus, A.* waikhomi; *A. kempi, A. kailashi*, and *A.* 

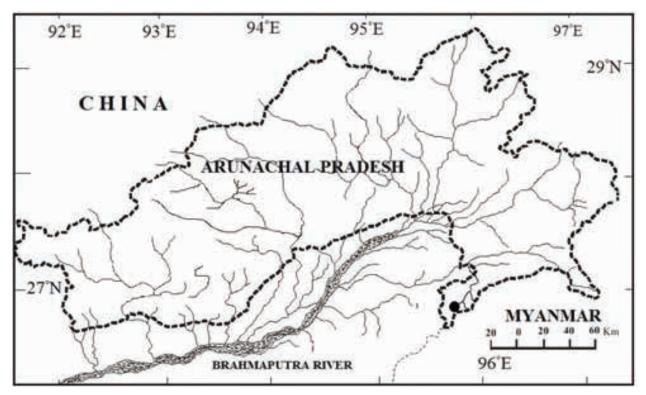


Figure 3. Map of Arunachal Pradesh, showing Barap Stream (filled circle), the type locality of Aborichthys barapensis sp. nov., India.

pangensis), (3) almost in the middle between snout tip and caudal-fin base, which is used as generic character to differentiate other nemacheilid genera and among species as well (Kottelat 1990). As per the recent study (Kosygin et al. 2019), the third condition is not fulfilled to any Aborichthys species. Aborichthys barapensis belongs to the above second condition and hence, can be further distinguished from A garoensis, A. tikaderi, A. iphipaniensis by having the vent closer to caudal-fin base than to snout tip (vs. closer to snout tip than to caudal-fin base); furthermore, it can be differentiated from A. garoensis, A. iphipaniensis, A. kailashi, and A. pangensis by having a fewer oblique bars on flank (24-26 vs. 28-29 in A. garoensis; 33-35 in A. iphipaniensis; 28-36 in A. kailashi, and 34-38 in A. pangensis) and from A. elongatus, A. kempi, A. tidakeri, and A. waikhomi by having more oblique bars on flank (24–26 vs. 17–22 in A. elongatus; 18–19 in A kempi; 16–20 in A. tikaderi; and 12–16 in *A. waikhomi*). It is further distinguished from *A.* iphipaniensis, A. garoensis, A. kempi, and A. waikhomi in having oblique bars mostly broader than interspace (vs. narrower) along body.

Aborichthys barapensis can be further differentiated from A. boutanensis in having shorter pre-anus length (53.7–53.8 % SL vs. 70.9), longer predorsal length (47.7– 48.2 % SL vs. 45.7), shallow caudal peduncle (11.0–11.4



Image 4. Type locality (Barap Stream) of *Aborichthys barapensis* sp. nov., near Lazu Village, Tirap District, Arunachal Pradesh.

% SL vs. 12.3) and shorter caudal peduncle (17.5-18.0 % SL vs. 19) and from *A. iphipaniensis* by having a higher body (12.7-13.4 % SL vs. 8.9-9.9); a longer predorsal (47.7-48.2 % SL vs. 42.4-44.4), prepelvic (46.0-46.4 % SL vs. 39.4-42.0), and pelvic fin (14.4-15.4 % SL vs. 10.3-12.7); and a shorter distance between vent and

anal-fin origin (19.5-20.9 % SL vs. 24.1-27.5).

#### **Distribution and habitat**

The new species were collected from the Barap Stream in shallow water (ca 10–30 cm depth) near Lazu Village in the southeastern part of Arunachal Pradesh (Figure 3). The substrate comprises mostly mediumsized boulders, and mixture of pebbles, cobbles, small stones and large boulders somewhere of light to dark grayish colors (Image 4). The water in the stream was cool, clear and moderately flowing due to considerable decrease in water volume in dry season. Riparian vegetation comprises grasses, shrubs and small to medium sized trees along the banks and larger trees uphill. The Barap Stream originates from the hills and deep forest near Raho Village, about 10 km from Lazu Village towards south and flows downward and forms Tirap River in the lower reach, further moves towards north and north-east through Changlang Town and meet with Noa-dihing River, which eventually confluences with Brahmaputra River in the state of Assam towards the west. Other associated fish collected belongs to genus Schizothorax richardsonii, Garra sp., Amblyceps sp., Psilorhynchus balitora, Devario aequipinnatus, and Exostoma labiatum.

#### Etymology

The specific name is derived from the name of the river Barap from where the present new species was obtained.

### DISCUSSION

The description of the new species based on two specimens, indeed is challenging in the field of taxonomy. The present new species, however, is set forth for description is based chiefly on an important generic character of Aborichthys, i.e., the absence of a black ocellus on the upper end of the basicaudal bar, whereas it's present in all congeners. Apart from this, following secondary additional significant external characters also support in being distinct from its congeners, i.e., the presence of very low dorsal and ventral adipose crests on caudal peduncle except A. waikhomi and considerably to some extent, head and body in preservative being more grayish dusky white causing respective bars, saddles, spots or irregular marks on the body and head indistinct, whereas usually exhibit creamy to yellowish light background that gives distinctiveness in rest of the congeners, the caudal fin moderately arched with a slight æ

oblique distal margin. Moreover, from the geographically point of view, the type locality of the new species is situated southeastern most part of the state, bordering Myanmar, where no any species of Aborichthys have so far been reported. As far as cephalic lateralis system is concerned, the presence of nasal, antero-nasal, prenasal, triple rows of preoperculo-mandibular, and three patterns of lateral line sensory pores (single, double and triple) deserve an additional information, may be used as an essential comparative characters in future course of study? Besides, the present study also exposed and well-defined the reason hidden behind the occurrence of distinct or indistinct lateral line. Close observation showed that little bit elevated and closely set sensory pores reflects distinct lateral line that can be seen by naked eye, restricted just before the pelvic-fin origin, whereas small and distantly placed pores fail to show lateral line up to the base of caudal fin.

A perusal of literature revealed that there are two more names *Aborichthys cataracta* and *A. verticauda* published in a predatory journal (Raghavan et al. 2014) which is against the policy of JoTT (Raghavan et al. 2015). Hence, these two species have not been taken into consideration.

#### **Comparative material**

Aborichthus waikhomi, V/APRC/ZSI/P-519, 05.xi.2009, paratypes, 3 specimens, 61.0–66.5 mm SL, a stream of Noa-Dihing River near Hornbill camp, Namdapha, Arunachal Pradesh, India, Coll. J.K. De & party.

*A. iphipaniensis*, ZSI/V/APRC/P-1659, 4.iv.2016, paratypes, 3 specimens, 107.5–120.8 mm SL, Iphipani River at Roing, Lower Dibang Valley, Brahmaputra River basin, Arunachal Pradesh, India, coll. S. Devi and party.

Data for A. boutanensis, A. kempi, A. elongatus, A. tikaderi, A. garoensis; A. kailashi and A. pangensis accessed from Chaudhuri 1913; Shangningam et al. 2019; Thoni & Hart 2015.

#### REFERENCES

- Barman, R.P. (1984). A new cobitid fish of the genus Aborichthys Chaudhuri (Pisces: Cobitidae) from India. Journal of the Bombay Natural History Society 81(3): 680–683.
- Chaudhuri, B.L. (1913). Zoological result of the Abor expedition, 1911– 1912. XVIII. Fish. *Records of the Indian Museum* 8: 243–258.
- Chaudhuri, B.L. (1919). Report on a small collection of fish from Putao (Hkamti Long) on the northern frontier of Burma. *Records of the Indian Museum* 16: 27–288.
- Hora, S.L. (1921). On some new or rare species of fish from the Eastern Himalayas. *Records of the Indian Museum* 22(5): 731–744.
- Hora, S.L. (1925). Notes on fishes in the Indian museum. VIII. On the

loaches of the genus *Aborichthys* Chaudhuri. *Records of the Indian Museum* 27(3): 23–236.

- Kosygin, L. (2012). Aborichthys waikhomi, a new species of fish (Teleostei: Nemacheilidae) from Arunachal Pradesh. Records of the Zoological Survey of India 112(1): 49–55.
- Kosygin, L., S.D. Gurumayum, P. Singh & B.R. Chowdhury (2019). Aborichthys iphipaniensis, a new species of loach (Cypriniformes: Nemacheilidae) from Arunachal Pradesh, India. Uttar Pradesh Journal of Zoology 39(2): 69–75.
- Kottelat, M. (1990). Indochinese nemacheilines: a revision of nemacheiline loaches (Pisces: Cypriniformes) of Thailand, Burma, Laos, Cambodia and southern Viet Nam. Pfeil, München, 262pp.
- Shangningam, B., L. Kosygin, B. Sinha & S.D. Gurumayum (2019). Aborichthys kailashi and A. pangensis (Cypriniformes: Nemacheilidae), two new species from Arunachal Pradesh, India.

*Ichthyological Exploration of Freshwaters* 1–10. https://doi. org/10.23788/IEF-1123

- Talwar, P.K. & A.G. Jhingran (1991). Inland Fishes of India and Adjacent Countries. Oxford and IBH Publishing Co. Pvt. Ltd., New Delhi, 2 volumes, 1,158pp.
- Thoni, R.J. & R. Hart (2015). Repatriating a lost name: notes on McClelland and Griffith's *Cobitis boutanensis* (Cypriniformes: Nemacheilidae). *Zootaxa* 3999(2): 291–294.
- Raghavan, R., N. Dahanukar, J. D. Marcus Knight, A. Bijukumar, U. Katwate, K. Krishnakumar, A. Ali & S. Philip (2014). Predatory journals and Indian ichthyology. *Current Science* 107(5): 740–742.
- Raghavan, R., N. Dahanukar & S. Molur (2015). Curbing academic predators: JoTT's policy regarding citation of publications from predatory journals. *Journal of Threatened Taxa* 7(10): 7609–7611. https://doi.org/10.11609/JoTT.o4388.7609-11



Journal of Threatened Taxa | www.threatenedtaxa.org | 26 June 2021 | 13(7): 18809–18816 ISSN 0974-7907 (Online) | ISSN 0974-7893 (Print) https://doi.org/10.11609/jott.6683.13.7.18809-18816 #6683 | Received 09 September 2020 | Final received 17 June 2021 | Finally accepted 18 June 2021

# A study on the community structure of damselflies (Insecta: Odonata: Zygoptera) in Paschim Medinipur, West Bengal, India

#### Pathik Kumar Jana 10, Priyanka Halder Mallick 20 & Tanmay Bhattacharya 30

<sup>1-3</sup> Department of Zoology, Vidyasagar University, Midnapore, Paschim Medinipur, West Bengal 721102, India. <sup>1</sup> pathikjana@gmail.com, <sup>2</sup> priyanka@mail.vidyasagar.ac.in (corresponding author), <sup>3</sup> prof.t.bhattacharya@gmail.com

Abstract: For gauging suitability of zygopteran odonates as bioindicators of ecosystems, an attempt was made to record the seasonal diversity of damselflies from seven different types of habitats in Paschim Medinipur District, West Bengal covering 14 land use sites. The study revealed existence of 19 species of damselflies belonging to 10 genera under two families. While the riparian zone had maximum number of species (15), paddy field had the lowest number (six). Ceriagrion coromandelianum and Agriocnemis pygmaea were the most common species. C. coromandelianum was eudominant in grassland and wetland-forest interface, whereas A. pygmaea was eudominant in fish pond and paddy field. Six species, viz., Paracercion calamorum, P. malayanum, Pseudagrion australasiae, P. decorum, P. spencei, and P. microcephalum were confined only to the riparian zone. Maximum abundance of damselflies was found in the riparian zone and minimum in the paddy field. Damselflies exhibited a distinct peak in March-April and a lesser peak in September-October. Most of the land use patterns exhibited similar zygopteran faunal composition. Species diversity index was moderate (1.4-2.5) and evenness index was on the higher side (0.76–0.94). Dominance Index ranged from 26.2 to 64.6. Riparian zone appeared to be the least stressed and most equitable habitat with highest diversity and evenness index and lowest dominance index. Paddy field seemed to be the harshest habitat for damselflies with least diversity and highest dominance index. The present study suggests that community analysis of damselflies can be guite useful in the assessment of the guality of any ecosystem.

Keywords: Bioindicator, damselfly, dominance index, evenness index, land use type, species diversity index, Zygoptera.

Editor: Raymond J. Andrew, Hislop College, Nagpur, India.

#### Date of publication: 26 June 2021 (online & print)

Citation: Jana, P.K., P.H. Mallick & T. Bhattacharya (2021). A study on the community structure of damselflies (Insecta: Odonata: Zygoptera) in Paschim Medinipur, West Bengal, India. Journal of Threatened Taxa 13(7): 18809–18816. https://doi.org/10.11609/jott.6683.13.7.18809-18816

Copyright: © Jana et al. 2021. Creative Commons Attribution 4.0 International License. JoTT allows unrestricted use, reproduction, and distribution of this article in any medium by providing adequate credit to the author(s) and the source of publication.

Funding: Self-funded.

Competing interests: The authors declare no competing interests.

Author details: PATHIK KUMAR JANA is working as a research scholar, Centre for Life Sciences, Vidyasagar University, after completing his MPhil from this University. DR. PRIYANKA HALDER MALLICK, presently in the position of Associate Professor in Zoology, Vidyasagar University, is a PhD from Vidyasagar University. She is an active ecologist with research specializations in freshwater and forest ecology, environment and biodiversity conservation. Dr. TANMAY BHATTACHARYA, retired Professor of Zoology, Vidyasagar University is PhD from University of Calcutta. He acted as a coordinator of Environmental Studies, Directorate of Distance Education, Vidyasagar University and former member of the Pollution Control Board of Tripura and Wildlife Advisory Board of Tripura.

Author contributions: PKJ conducted field work with regular data collection, identification and documentation along with interpretation of results and preparation of initial manuscript. PHM has designed and supervised the study with contribution in editing and reviewing the draft article and maintaining communications. TB has provided inputs in data analysis and interpretation, revision and write-up of final manuscript.

Acknowledgements: The first two authors are thankful to Mr. Proseniit Dawn for his valuable tips related to field studies on odonates. The mapping support provided by Mr. Utpal Ghosh is acknowledged. Authors also express their gratitude to Vidyasagar University for providing laboratory and library facilities.



# INTRODUCTION

Sensitivity of damselflies to structural habitat features and their amphibious habit makes them well suited as bioindicators of environmental changes (Subramanian et al. 2008; Dolný et al. 2011). In general, odonates have been popular for monitoring health of wetlands all over the world (Chovanec & Waringer 2001). The species assemblages of damselflies are influenced by the aquatic and terrestrial vegetation which act as one of the main cues for their habitat choice. Although considerable work has been done on the ecology and diversity of odonates in many parts of India, some of the latest ones are those of Baba et al. (2019), D'Souza & Pai (2019), Payra et al. (2020), Bedjanič et al. (2020), and Pavithran et al. (2020).

In West Bengal, Odonata fauna has been explored in recent years by Payra & Tiple (2019) & Pahari et al. (2019) from Purba Medinipur and Nayak (2020) from Asansol– Durgapur industrial area. Despite efforts of Jana et al. (2009), large parts of Paschim Medinipur have remained unexplored with respect to odonate distribution and ecology. In the aforementioned context, the present study was undertaken across different habitat structures and land use patterns comprising aquatic and semi– aquatic water bodies of Paschim Medinipur District.

### **METHODS**

#### Study area

The present study was carried out in five blocks of Paschim Medinipur District of West Bengal, India namely Pingla, Debra, Kharagpur I, Kharagpur II and Midnapore, predominantly encompassing freshwater lentic wetlands (Figure 1). On the basis of the habitat heterogeneity, seven land use types, viz., fish pond (FP), eutrophic pond (EP), unmanaged wetland (UW), grassland (GL), paddy field (PF), wetland-forest interface (WFI), and riparian zone (RZ) were selected (Image 1a–g). The fish pond was a semi-natural water body used only for commercial fish culture and with little littoral and floating macrophytes. The man-made eutrophic pond, having high nutrient content, was severely infested with Pistia sp. (90 %), with smaller proportions of Alternanthera philoxeroides (8%) and other hydrophytes (2%). Unmanaged wetland was a natural water body with profuse macrophytes of varieties. The macrophytes were inventoried with reference to Mallick & Chakraborty (2014). Grassland included open fallow lands having stretches of herbaceous plants dominated by grasses. Paddy fields were lands under paddy cultivation. Wetland-forest interface were the confluence of homestead vegetation and water bodies. Riparian zone comprised of riverbank along Kangsabati River.

#### Sampling

Field sampling of adult zygopterans was done from March 2018 to February 2019. The sampling and quantitative measurements of adult damselfly species were carried out at each study site between 0800 h and 1400 h using line transect method. Transect routes, distances walked, and durations were kept constant across study sites throughout the survey. All sites were surveyed once per month preferably under reasonable weather conditions, barring a few instances. The prominent features of the study sites were also noted on the spot. Adult damselfly species were identified and photographed in the field; doubtful specimens were captured using an aerial insect net. Later they were identified by examining the morphological characteristics through a hand lens and were released after recording. For identification purpose, few damselflies were sacrificed by gently pressing their thorax and kept dry in paper envelope or in 70 % ethanol and were brought to the laboratory. The observed and collected species were identified to the lowest possible rank using taxonomic literature and field identification keys provided by Subramanian (2009), Mitra & Babu (2010), and by photographic guides from 'Odonata of India' website (Anonymous 2020). Updated species names were taken following the Subramanian & Babu (2017).

#### Data analysis

Important community parameters like abundance, relative abundance, Shannon–Wiener diversity index (H') (Shannon & Wiener 1963), evenness index of Pielou (EI) (Pielou 1975), McNaughton & Wolf's dominance index (DI) (McNaughton & Wolf 1970), and Sørensen's similarity index (Sørensen 1948) were calculated using MS Excel.

#### RESULTS

During the course of study, 19 zygopteran species belonging to 10 genera under two families were recorded from the study sites. The family Coenagrionidae contained 17 species and family Platycnemididae contained two species.

Species richness exhibited spatial and temporal changes (Table 1). RZ had maximum numbers of species

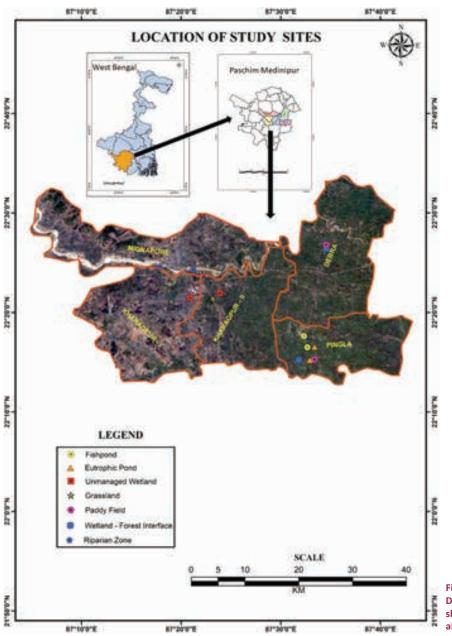


Figure 1. Map of Paschim Medinipur District within the state of West Bengal, showing locations and land use types of all study sites.

(15). This was followed by UW (13), FP (12), GL (10), EP (8), WFI (7) and PF (6).

Maximum number of individuals was recorded at RZ and minimum at PF. Like species richness, number of individuals also varied spatially and temporally (Table 1; Figure 2). Damselfly exhibited a more or less bimodal pattern of population fluctuation with two peaks, first one in the pre-monsoon period (March–April) and the second one in the post-monsoon period (September– October) which was not quite distinct in the WFI (Figure 2). From paddy fields no damselfly species were recorded in the month of June. WFI has highest abundance only in pre-monsoon period and there was little increase in number of individuals in post-monsoon period as compared to other land use types.

Dominance status of each species in a particular habitat was ascertained on the basis of its relative abundance according to scale of Engelmann (1973). Table 1 reveals that *Agriocnemis pygmaea* was eudominant species in FP and PF and dominant in remaining five habitats. Likewise, *Ceriagrion coromandelianum* was eudominant in GL and WFI and dominant species in the remaining habitats. No species was eudominant in EP, UW, and RZ. Other dominant species were *Ceriagrion cerinorubellum* & *Copera marginipes* in EP and WFI, *Agriocnemis lacteola* & *Ischnura rubilio* in PF, *Ischnura* 

	Landuse Types $ ightarrow$		FP			EP			ΝN			GL			PF		>	WFI			RZ
	Scientific Names $\downarrow$	z	RA	DS	z	RA	DS	z	RA I	DS		RA									
L L	Family Coenagrionidae																				
Ţ	<i>Agriocnemis kalinga</i> Nair & Subramanian, 2015	1	0.2	SR			,	32	5.4	SD	4	1.2	Я							62 (	6.1
5	Agriocnemis lacteola Selys, 1877							28	4.7	SD	33	9.8	SD	23	11.8	D					
ŝ	<i>Agriocnemis pygmaea</i> (Rambur, 1842)	200	34.0	ED	98	21.4	D	159	26.9	D	98	29.2	D	75	38.5	ED	43 1.	15.9	D	123 1	12.1
4	Amphiallagma parvum (Selys, 1876)	25	4.2	SD				39	6.6	SD										66	9.7
ß	<i>Ceriagrion cerinorubellum</i> (Brauer, 1865)	16	2.7	R	77	16.8	D	48	8.1	SD	24	7.1	SD	4	2.1	Я	32 1	11.8	D	34	3.3
9	Ceriagrion coromandelianum (Fabricius, 1798)	68	11.5	D	102	22.3	D	67	11.3	D	115	34.2	ED	38	19.5	D	105 38.	7	ED	124 1	12.2
~	lschnura rubilio Selys, 1876	39	9.9	SD	9	1.3	ж	13	2.2	Я	15	4.5	SD	51	26.2	D				38	3.7
~~~~	Ischnura senegalensis (Rambur, 1842)	77	13.1	D			,	42	7.1	SD	13	3.9	SD	4	2.1	R				123 1	12.1
6	Mortonagrion aborense (Laidlaw, 1914)	22	3.7	SD	26	5.7	SD	30	5.1	SD							33 12.	2.2	0	,	
10	Onychargia atrocyana (Selys, 1865)	4	0.7	SR	45	9.8	SD	36	6.1	SD	8	2.4	Я	,			12 4	4.4	SD		
11	Paracercion calamorum (Ris, 1916)		ı	,	'	'		,	,	,	,	,		,	,		,			26 2	2.6
12	Paracercion malayanum (Selys, 1876)		I.	1		,		,		ı	,	,					,			43 4	4.2
13	Pseudagrion australasiae Selys, 1876	-	I	ı	ı		ı	1	1	ı	,	ı		,	1		1			26 2	2.6
14	Pseudagrion decorum (Rambur, 1842)	-	I	1			,							,						142 1	14.0
15	Pseudagrion microcephalum (Rambur, 1842)	-	I	ı	1	'	ı	1	1	ı	,	,	1	,	,	,	1		1	51 5	5.0
16	Pseudagrion rubriceps Selys, 1876	46	7.8	SD	,	,		16	2.7	ж	,	,		,	,	,	,			64 6	6.3
17	Pseudagrion spencei Fraser, 1922			,	,	,		,	,	,	,	,	1	,	,	,	,		,	27 2	2.7
F	Family Platycnemididae																				
18	Copera marginipes (Rambur, 1842)	39	6.6	SD	72	15.7	D	52	8.8	SD	13	3.9	SD		-	,	41 15.	5.1	D		
19	Pseudocopera ciliata (Selys, 1863)	52	8.8	SD	32	7.0	SD	29	4.9	SD	13	3.9	SD	,	,		5	1.8	ж	35	3.4
	Total number of Species (S)		12			80			13			10			9			7			15
	Total number of Individuals (N)		589			458			591			336			195		2	271		F	1017

Table 1. Species richness (S), number (N), relative abundance (RA in %), and dominance status (DS) of zygopteran species in different land use types.

Community structure of damselflies

I 👘 T T

Jana et al.

#### Community structure of damselflies

Table 2. Sørensen's index of similarity between land use types.

	EP	uw	GL	PF	WFI	RZ
FP	0.80	0.96	0.82	0.56	0.74	0.67
EP		0.76	0.78	0.57	0.93	0.43
uw			0.78	0.63	0.70	0.57
GL				0.75	0.71	0.56
PF					0.46	0.48
WFI						0.36

[0.5–0.6= slightly similar; 0.6–0.7= moderately similar; >0.7= strongly similar; 0.5–0.4= slightly dissimilar; 0.4–0.3= moderately dissimilar; <0.3= strongly dissimilar.]

Table 3. Shannon-Wiener diversity index, evenness index, and dominance index of different land use types.

Land use types	S-W Diversity index (H')	Evenness index (EI)	Dominance index (DI)
FP	2.1	0.83	47.0
EP	1.9	0.91	43.7
UW	2.3	0.91	38.2
GL	1.7	0.76	63.4
PF	1.4	0.81	64.6
WFI	1.7	0.86	54.6
RZ	2.5	0.94	26.2

senegalensis & Pseudagrion decorum in RZ, and Mortonagrion aborense in WFI. Rest of the species were either subdominant or recedent. Three species, viz., Paracercion calamorum, Pseudagrion australasiae, and Pseudagrion spencei were recedent in the riparian zone. In FP, two species (Agriocnemis kalinga and Onychargia atrocyana) were subrecedent.

Interestingly, no representative of family Platycnemididae was found in PF during the entire period of investigation. Turning to the analysis of species composition based on Sorensen's index (Table 2), it is seen that WFI was moderately dissimilar in zygopteran faunal composition with RZ and slightly dissimilar with PF. Likewise, RZ was slightly dissimilar with PF and EP. All other habitats were similar in species composition. Maximum similarity was seen between FP and UW.

Analysis of diversity and evenness indices (Table 3) revealed that species diversity indices were relatively low ranging from 1.4 in the PF to 2.5 in the RZ. Evenness index, on the contrary, was on the higher side ranging between 0.76 in the GL to 0.94 in the RZ. Simultaneously, dominance Index ranged from 26.2 (RZ) to 64.6 (PF).

#### DISCUSSION

Spatial heterogeneity is often regarded as a key factor that shapes diversity (Tews et al. 2004). Structurally complex habitats provide more niches and diverse ways of exploiting the environmental resources thereby increasing species diversity (Bazzaz 1975). In the present study, 19 species of Zygoptera were recorded which is comparable to the findings of Pahari et al. (2019) who found 20 species from Purba Medinipur District. Lower species richness recorded by them in all probability is because of urbanization. Most of the study sites in the present investigation exhibited similar species composition which might be attributed to the spatial proximity of sites but differences in land use types made some habitats dissimilar in species composition.

Increased richness and abundance of damselflies during pre-monsoon period, as observed in the present study, is in accordance with the findings of Corbet (2004) and Hassall & Thompson (2008), who observed higher richness and abundance during pre-monsoon period which they assigned to increased temperature and precipitation. Documentation of zygopteran diversity is important for the assessment of the health of agroecosystem. The odonate diversity in the present study was reported to be lower in agricultural landscapes than in other ecosystems, which corroborates with the findings of Kulkarni & Subramanian (2013) and it has been suggested that the lower diversity was due to the water quality, insecticide usage and vegetation structure in the paddy fields which significantly affects the zygopteran community (Baba et al. 2019; Giuliano & Bogliani 2019).

Ceriagrion coromandelianum and Agriocnemis pygmaea were the most common species encountered during the present study being eudominant and dominant species, respectively, wherever these were distributed. Relatively low species diversity index is suggestive of a relatively harsh, stressed and disturbed habitat. According to Wilhm & Dorris (1968) general diversity index ranging 1-3, suggests a moderate disturbance or stress operating in the habitat. Of the seven land use types, the riparian zone appears to be relatively less stressed whereas paddy field appears to be the most stressed. These human-altered ecosystems can be essential in serving as alternative habitats for biodiversity, especially water reliant species such as odonates. Species diversity and evenness indices in the present study are comparable with those of a study by Pahari et al. (2019) in Purba Medinipur District. Higher evenness indices (>0.8) in majority of the habitat types

dib.

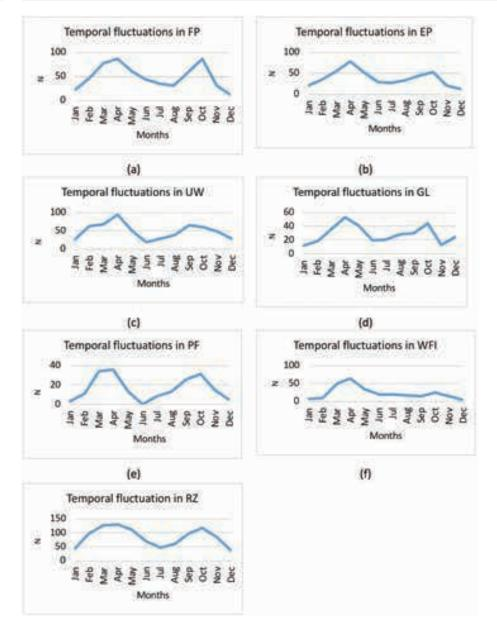


Figure 2. Temporal fluctuation in Number of Individuals (N) of damselflies during 2018–2019 across land use types. [FP= fish pond, EP= eutrophic pond, UW= unmanaged wetland, GL= grassland, PF= paddy field, WFI= wetland-forest interface, RZ= riparian zone].

indicate a structural heterogeneity of the habitats. Grassland with the least evenness index appears to be the most homogeneous habitat.

Findings pertaining to the dominance index also substantiate the relation between species diversity and habitat structure and quality. McNaughton & Wolf (1970) asserted that the dominance index can be correlated with the harshness of the environment, which increases with the increase in harshness and decreases with the equitability of the habitat. Karr (1971) and Ghosh & Bhattacharya (2018) though found that dominance index for avifauna declined with vegetational development. Pahari et al. (2019) opined that dominance index of odonates is an indicator of the quality of environment. Harsh environment favours dominance of one or two species making them eudominant or dominant by eliminating some other species. In the present study, dominance index was high in paddy field and grassland which are structurally simple with little vegetational diversity subjected to greater anthropogenic interferences, experience more fluctuation of climatic and edaphic factors and as such are less equitable and harsh as compared to other habitats. On the contrary, riparian zone and unmanaged Community structure of damselflies







(a) FP



(c) UW



(e) PF



(d) GL



(f) WFI



# (g) RZ

Image 1. Study sites in selected blocks: a-fish pond in Pingla | b-eutrophic pond in Pingla | c-unmanaged wetland in Kharagpur II | d-grassland in Kharagpur I | e-paddy field in Debra | f-wetland-forest interface in Pingla | g-riparian zone in Midnapore. © Pathik Kumar Jana. EP-eutrophic pond | FP-fish pond | GL-grassland | PF-paddy field | RZ-riparian zone | UW-unmanaged wetland | WFI-wetland-forest interface.

ette -

wetland had low dominance index and hence may offer better and equitable habitat resulting into relatively high zygopteran species diversity as compared to other land use types. It may thus be concluded that the damselflies have potentiality to be used as good indicators of the condition and health of land use types and habitat quality.

#### REFERENCES

- Anonymous (2020). Zygoptera. In: Joshi, S., P. Dawn, P. Roy & K. Kunte (eds.). Odonata of India, v. 1.48. Indian Foundation for Butterflies. http://www.indianodonata.org/tx/5-Zygoptera
- Baba, Y.G., Y. Kusumoto & K. Tanaka (2019). Positive effect of environmentally friendly farming on paddy field odonate assemblages at a small landscape scale. *Journal of Insect Conservation* 23(3): 467–474. https://doi.org/10.1007/s10841-019-00132-2
- Bazzaz, F.A. (1975). Plant species diversity in old-field successional ecosystems in Southern Illinois. *Ecology* 56(2): 485–488. https://doi. org/10.2307/1934981
- Bedjanič, M., V.J. Kalkman & K.A. Subramanian (2020). A new species of Orthetrum Newman, 1833 (Odonata: Libellulidae) from the Andaman Islands, India. Zootaxa 4779(1): 91–100. https://doi. org/10.11646/zootaxa.4779.1.6
- Chovanec, A. & J. Waringer (2001). Ecological integrity of riverfloodplain systems—assessment by dragonfly surveys (Insecta: Odonata). Regulated Rivers: Research & Management 17(4–5): 493–507. https://doi.org/10.1002/rrr.664
- Corbet, P.S. (2004). Dragonflies: behaviour and ecology of Odonata. Harley Books, Colchester, UK, pp.xxxii+829.
- D'Souza, A.R.M. & I.K. Pai (2019). A comparative study on dragonfly diversity on a plateau and an agro-ecosystem in Goa, India. *Journal* of Threatened Taxa 11(8): 14010–14021. https://doi.org/10.11609/ jott.3667.11.8.14010-14021
- Dolný, A., D. Bárta, S. Lhota, S., Rusdianto & P. Drozd (2011). Dragonflies (Odonata) in the Bornean rain forest as indicators of changes in biodiversity resulting from forest modification and destruction. *Tropical Zoology* 24(1): 63–86.
- Engelmann, H.D. (1973). Untersuchungen zur Erfassung predozoogener komponenten im definierten. Okosystem. Forschungsergebnisse Staatliche Museum Naturkunde, Gorlitz. Journal of Acta Hydrobiologica 23(4): 349–361.
- Ghosh, S. & T. Bhattacharya (2018). A short-term survey report on the post-winter avian diversity in Corbett National Park and associated areas, Uttarakhand, India. *Journal of Threatened Taxa* 10(1): 11185– 11191. https://doi.org/10.11609/jott.3220.10.1.11185-11191
- Giuliano, D. & G. Bogliani (2019). Odonata in rice agroecosystems: Testing good practices for their conservation. Agriculture, Ecosystems and Environment 275: 65–72. https://doi.org/10.1016/j. agee.2019.01.009
- Hassall, C. & D.J. Thompson (2008). The effects of environmental warming on Odonata: a review. *International Journal of Odonatology* 11(2): 131–153. https://doi.org/10.1080/13887890.2008.9748319
- Jana, S., P.R. Pahari, T.K. Dutta & T. Bhattacharya (2009). Diversity and community structure of aquatic insects in a pond in Midnapore Town, West Bengal, India. *Journal of Environmental Biology* 30(2): 283–287.
- Karr, J.R. (1971). Structure of avian communities in selected Panama

Jana et al.

and Illinois habitats. *Ecological Monographs* 41(3): 207–233. https://doi.org/10.2307/1942366

- Kulkarni, A.S. & K.A. Subramanian (2013). Habitat and seasonal distribution of Odonata (Insecta) of Mula and Mutha river basins, Maharashtra, India. *Journal of Threatened Taxa* 5(7): 4084–4095. https://doi.org/10.11609/jott.o3253.4084-95
- Mallick, P.H. & S.K. Chakraborty (2014). Biotic interactions of freshwater zooplankton community vis-a-vis climate change, pp. 214–229. In: Khan A.B. (ed.). Proceedings of the International Conference on Green India: Strategic knowledge for combating climate change– Prospects and challenges. Pondicherry University, Excel India Publishers, India, 985pp.
- McNaughton, S.J. & L.L. Wolf (1970). Dominance and the niche in ecological systems. *Science* 167(3915): 131–139. https://doi. org/10.1126/science.167.3915.131
- Mitra, T.R. & R. Babu (2010). Revision of Indian Species of the Families Platycnemididae and Coenagrionidae (Insecta: Odonata: Zygoptera): Taxonomy and Zoogeography. *Records of Zoological Survey of India*, Occasional Paper No. 315: 1–104.
- Nayak, A.K. (2020). Additions to the Odonata (Insecta) fauna of Asansol-Durgapur industrial area, West Bengal, India. *Journal of Threatened Taxa* 12(3): 15391–15394. https://doi.org/10.11609/ jott.5138.12.3.15391-15394
- Pahari, P.R., S.S. Mandal, S. Maiti & T. Bhattacharya (2019). Diversity and community structure of Odonata (Insecta) in two land use types in Purba Medinipur District, West Bengal, India. *Journal of Threatened Taxa* 11(6): 13748–13755. https://doi.org/10.11609/ jott.4139.11.6.13748-13755
- Pavithran, S., N. Chitra & R. Arulprakash (2020). Checklist of Odonata in the rice fields of India. *Indian Journal of Entomology* 82(1): 99– 109. https://doi.org/10.5958/0974-8172.2020.00024.3
- Payra, A. & A.D. Tiple (2019). Odonata fauna in adjoining coastal areas of Purba Medinipur district, West Bengal, India. *Munis Entomology* & Zoology 14(2): 358–367.
- Payra, A., K.A. Subramanian, K. Chandra & B. Tripathy (2020). A first record of *Camacinia harterti* Karsch, 1890 (Odonata: Libellulidae) from Arunachal Pradesh, India. *Journal of Threatened Taxa* 12(8): 15922–15926. https://doi.org/10.11609/jott.4653.12.8.15922-15926
- Pielou, E.C. (1975). Ecological Diversity. Wiley Inter Science, New York, 165pp.
- Shannon, C.E. & W. Wiener (1963). The Mathematical Theory of Communication. University of Illinois Press, Urbana.
- Sørensen, T.A. (1948). A method of establishing groups of equal amplitude in plant sociology based on similarity of species content and its application to analyses of the vegetation on Danish commons. Det Kongelige Danske Videnskabernes Selskabs, Biolgiske Skrifter 5: 2–16.
- Subramanian, K.A. & R. Babu (2017). Checklist of Odonata (Insecta) of India. Version 3.0. www.zsi.gov.in.
- Subramanian, K.A. (2009). Damselflies and dragonflies of Peninsular India - a field guide. Vigyan Prasar, Department of Science and Technology, India, 118pp.
- Subramanian, K.A., S. Ali & T.V. Ramachandra (2008). Odonata as indicators of riparian ecosystem health: a case study from southwestern Karnataka, India. *Fraseria (N.S.)* 7: 83–95.
- Tews, J., U. Brose, V. Grimm, K. Tielbörger, M.C. Wichmann, M. Schwager & F. Jeltsch (2004). Animal species diversity driven by habitat heterogeneity/diversity: the importance of keystone structures. *Journal of Biogeography* 31(1): 79–92. https://doi. org/10.1046/j.0305-0270.2003.00994.x
- Wilhm, J.L. & T.C. Dorris (1968). Biological Parameters for Water Quality Criteria. *BioScience* 18(6): 477–481. https://doi. org/10.2307/1294272



Journal of Threatened Taxa | www.threatenedtaxa.org | 26 June 2021 | 13(7): 18817–18826 ISSN 0974-7907 (Online) | ISSN 0974-7893 (Print) https://doi.org/10.11609/jott.6481.13.7.18817-18826 #6481 | Received 28 July 2020 | Final received 07 March 2021 | Finally accepted 09 June 2021

# New distribution and range extension records of geometrid moths (Lepidoptera: Geometridae) from two western Himalayan protected areas

#### Pritha Dey<sup>1</sup> & Axel Hausmann<sup>2</sup>

<sup>1</sup>Present address: Centre for Ecological Sciences, Indian Institute of Science, CV Raman Road, Bengaluru, Karnataka 560012, India.
<sup>1</sup> Wildlife Institute of India, Chandrabani, Dehradun, Uttarakhand 248001, India
<sup>2</sup> SNSB-Zoologische Staatssammlung München, Münchhausenstr, 21, 81247, Germany.

<sup>1</sup> dey.pritha126@gmail.com (corresponding author), <sup>2</sup> hausmann.a@snsb.de

**Abstract:** This article presents new distribution and range extension records (including new records from the state of Uttarakhand) of 12 species of the Geometridae family along with their taxonomic records. The records are based on field collections, where sampling was done along elevation and vegetation gradients in the buffer zones of Nanda Devi Biosphere Reserve and Kedarnath Wildlife Sanctuary, two prominent protected areas in the western Himalayan Indian state of Uttarakhand. DNA barcoding was performed for some of the species for confirmation of identification in addition to the morphological identifications. Voucher specimens are deposited in a public repository for future reference.

Keywords: DNA barcoding, Ennominae, Kedarnath Wildlife Sanctuary, Larentiinae, Nanda Devi Biosphere Reserve, Uttarakhand.

Editor: Roger C. Kendrick, C&R Wildlife, New Territories, Hong Kong S.A.R., China.

Date of publication: 26 June 2021 (online & print)

**OPEN ACCESS** 

 $\odot$ 

Citation: Dey, P. & A. Hausmann (2021). New distribution and range extension records of geometrid moths (Lepidoptera: Geometridae) from two western Himalayan protected areas. *Journal of Threatened Taxa* 13(7): 18817–18826. https://doi.org/10.11609/jott.6481.13.7.18817-18826

**Copyright:** © Dey & Hausmann 2021. Creative Commons Attribution 4.0 International License. JoTT allows unrestricted use, reproduction, and distribution of this article in any medium by providing adequate credit to the author(s) and the source of publication.

Funding: The study was funded by the Department of Science and Technology, Govt. of India, the German Academic Exchange Service (DAAD), and The Rufford Foundation, UK

Competing interests: The authors declare no competing interests.

Author details: PRITHA DEY is currently a post-doc at the Centre for Ecological Sciences, Indian Institute of Science, Bangalore. Her research interests include taxonomy, diversity - distribution patterns and evolutionary ecology of moths. AXEL HAUSMANN currently leads the Department of Entomology, Zoologische Staatssammlung München and is curator of the Lepidoptera collection. He does research in Entomology, Zoology, Linnaean Taxonomy and DNA Barcoding.

Author contributions: PD secured funding, conceived the study and did the data collection; AH verified the taxonomic details; PD and AH wrote the manuscript.

Acknowledgements: We would like to thank the director and the dean of Wildlife Institute of India, Dr Virendra Prasad Uniyal for supervising this study in India. We are grateful to the Uttarakhand Forest Department for granting permission for the collection of specimens and the Divisional Forest Officer, Joshimath and his staff for providing logistic help and support. We are thankful to Deep Singh Chauhan (Dipu) and Prabhat Singh Bisht for their valuable assistance during fieldwork and sharing their knowledge about the landscape. We would also wish to extend our gratitude to the National Biodiversity Authority (India) for giving necessary permission to bring out moth samples on loan to ZSM, Germany to fulfil the study. The authors are grateful to Canadian Centre for DNA Barcoding, University of Guelph for their help in sequencing the specimens. We would also like to thank Dr Shannon Currie for proof-reading our manuscript for English competency.



1881

# INTRODUCTION

Geometridae are the second-largest family of moths, globally distributed, known to include approximately 24,000 species worldwide (Scoble & Hausmann 2007; VanNieukerken et al. 2011), whereas 2,041 species are recorded from India (Kirti et al. 2019). Most species are slenderly built, generally with weak flying ability, and nocturnal or crepuscular. At rest, the fasciae of the wing pattern are continuous. Geometrids are recognised by the presence of paired tympanal organ at the base of the abdomen in adults and the reduced prolegs in the larvae (Minet & Scoble 1999). This group has also been the subject of a number of recent large-scale taxonomic and phylogenetic works (e.g., Sihvonen & Siljander 2005; Sihvonen et al. 2011, 2020; Brehm et al. 2019; Murillo-Ramos et al. 2019). Although the taxonomy of this family is well established for the temperate regions, tropical areas still need large-scale revisions.

Geometrid moths have been established as a model group for biodiversity studies, community analyses, and ecological research in temperate and tropical regions (Axmacher et al. 2004, 2009; Brehm et al. 2013, 2018; Beck et al. 2017). They are sensitive to climate change (Cheng et al. 2018) and environmental conditions, making them an ideal indicator group to monitor forest recovery and habitat disturbance (New 2004; Beck et al. 2017).

The distribution records of this crucial group of moths with vast diversity, however, still remain scattered from India. The comprehensive work on moths of different regions of the biodiverse rough terrains of western Himalaya, a Biodiversity hotspot within the Indian territory, was mostly carried out by Hampson (1892, 1894, 1895, 1896) in his 'Fauna of British India' series and Cotes & Swinhoe (1887) in 'A Catalogue of Moths of India'. Some studies later on focussed on the diversity and taxonomy of geometrid moths from this region, which include: Pajni & Walia (1984a,b), Walia & Pajni (1987), Rose (1986), Walia (1988, 2005), Smetacek (2004), Walia & Anju (2005), Kirti et al. (2007, 2008a,b, 2009, 2011, 2014), and Stüning & Walia (2009).

From the western Himalayan state of Uttarakhand, where our study was conducted, some prominent work on moth diversity include: Arora (1997), Smetacek (1994, 2008), Sanyal et al. (2011, 2013, 2017), Dey et al. (2015, 2017), Sanyal (2015), Sondhi & Sondhi (2016) and Dey (2019). Sanyal et al. (2011, 2013) and Dey et al. (2015, 2017) looked into the diversity and distribution of moth assemblages. Dey et al. (2019) present a DNA barcode reference library of geometrid species from

western Himalaya. Recently, Chandra et al. (2019) included moth diversity in two Protected Areas from Uttarakhand. There is a lot of area still to be studied in this mountainous state to understand the diversity and the underlying patterns in a more comprehensive way.

Our current study was conducted in two western Himalayan protected areas: a) Nanda Devi National Park area which is a part of the Nanda Devi Biosphere Reserve (NDBR). It covers an area of 6,407.03km<sup>2</sup> (core area: 712.12km<sup>2</sup>, buffer zone: 5148.57km<sup>2</sup>, and transition zone: 546.34km<sup>2</sup>), with an altitudinal range of 1,800m-7,816m; and b) The Kedarnath Wildlife Sanctuary (KWS) (30.416-30.683 N, 78.916-79.366 E). The altitude ranges 1,160–7,068 m covering an area of 975 km<sup>2</sup>. Both these protected areas are located in the Chamoli-Rudraprayag District in the state of Uttarakhand and are the prominent protected areas in the western Himalaya. The habitats range from mixed oak forests to the lush alpine meadows (Image 1). The combination of human pressure, pristine forest areas and a large altitudinal range make them ideal sites for exploring trends in moth diversity.

Here we present new geographic distribution and range extension records of 12 geometrid species from the state of Uttarakhand which will add to the distribution data of this family from a threatened and fragmented landscape of the western Himalaya.

### METHODS

#### Sampling methodology

Specimens were collected from the buffer regions of two protected areas in the western Himalayan state of Uttarakhand, Nanda Devi Biosphere Reserve (NDBR) and Kedarnath Wildlife Sanctuary (KWS) (Image 2). The study areas were stratified on the basis of elevation and vegetation types to explore the moth diversity along these gradients. Sampling was done at every 200 m along the elevation from 1,500 m to 3,500 m (details of the collection sites in Table 1). Two light-traps with 12W solar lamps were operated for the first 3–4 hours from dusk as this is the time of maximum activity of most geometrid species. Late night sampling was not possible due to logistic constraints. In KWS, we used lepiLED (Brehm 2017) to set up the light-trap.

#### **DNA** barcoding

Specimens of some species were DNA barcoded (COI 5' gene aiming at recovering the 658 bp barcode fragment). To do this, one dry leg was removed from




Image 1. Some of forest types where sampling was done within the two protected areas: a—Oak-Maple forest | b—Moru Oak *Quercus floribunda* forest | c—Alpine Rhododendron Forest | d—Kharsu Oak *Quercus semecarpifolia* forest | e—Western mix coniferous forest. © Pritha Dey.

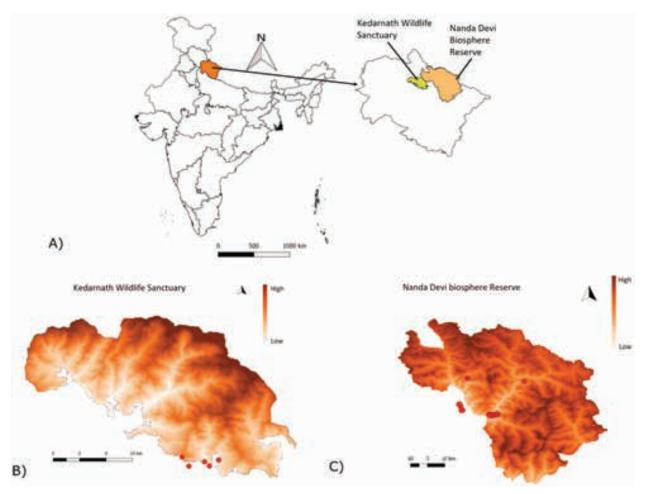


Image 2. Map showing: A—The boundaries of the two protected areas in the west Himalayan state of Uttarakhand | the collection sites (marked in red circles) in B—Kedarnath Wildlife Sanctuary and C—Nanda Devi Biosphere Reserve

#### Range extension records of geometrid moths

each specimen with sterile forceps and transferred to a 96-well microplate preloaded with one drop of 95% 9ethanol in each well. DNA extraction and sequencing were performed at the Canadian Centre for DNA barcoding, University of Guelph, with standardized high- (1

throughput protocols for DNA barcode amplification and sequencing (Ivanova et al. 2006; deWaard et al. 2008).

# Species identification

Identifications of the species in this paper were done with the help of the literature mentioned in the respective species account and also by comparing with the Geometridae collections of the Zoologische Staatssammlung München, Germany, including the famous collection of Claude Herbulot. Voucher specimens are deposited at the Insect collection section of the Wildlife Institute of India, Dehradun. In some cases, DNA barcodes provided additional information on species identity. DNA barcode data are accessible in the public dataset DS-HIMALGEO on BOLD database (https:// doi.org/10.5883/DS-HIMALGEO) (Ratnasingham & Hebert 2007, 2013).

#### Species Account

#### Subfamily: Ennominae

 Arichanna tramesata Moore, 1868 (Image 3:1) Arichanna tramesata Moore, 1868, Proc. zool. Soc. Lond. 1867:658, pl.33, fig.2 [India: Bengal]

Arichanna tramesata: Hampson (1895), Fauna of British India (Moths) 3: 290

Arichanna tramesata: Wehrli (1939), in Seitz Macrolep. World Suppl. IV: 255

Arichanna tramesata: Sato (1993), Moths of Nepal. Part 2. TINEA. Vol. 13 (Supplement 3). The Japan Heterocerists' Society, Tokyo. Pl. 34/11.

Distribution in India: Bengal, Sikkim, Khasis (Meghalaya); new record from the western Himalaya

#### 2. Arichanna sparsa (Butler, 1890) (Image 3:2)

Icterodes sparsa Butler, 1890, Entomologist 23:316 [India: Kangra, Dharmsala]

Arichanna sparsa: Prout (1915) in Seitz Macrolep. World IV: 304, pl. 14 b

Arichanna sparsa: Hampson (1895), Fauna of British India (Moths) 3: 294

*Arichanna sparsa*: Sato (1993), Moths of Nepal. Part 2. TINEA. Vol. 13 (Supplement 3). The Japan Heterocerists' Society, Tokyo. Pl. 34/2.

Distribution in India: Darjeeling (West Bengal), Dharmsala (Himachal Pradesh); new record from the state of Uttarakhand Genetic data: BIN: BOLD: AAJ8159 (BC ZSM Lep 94382, 94384).

# 3. *Blepharoctenucha virescens* (Butler, 1880) (Image 4:3)

Hemerophila virescens Butler, 1880, Ann. Mag. Nat. Hist. (5) vi. P.126 [India: Darjeeling]

*Boarmia virescens*: Hampson (1895), Fauna of British India (Moths) 3: 295

Blepharoctenucha virescens: Yazaki (1992), Moths of Nepal. Part 1. TINEA. Vol. 13 (Supplement 2). The Japan Heterocerists' Society, Tokyo. Pl. 10/10.

Distribution in India: Sikkim, Darjeeling (West Bengal), Arunachal Pradesh; new record from western Himalaya

Remarks: The distal parts of the wings show a paler coloration than in the Nepalese specimen figured in Yazaki (1992).

#### Subfamily: Larentiinae

4. *Costicoma exangulata* (Warren, 1909) (Image 3:3)

Perizoma exangulata Warren, 1909, Novit. Zool. xvi: 127 [Kashmir: Srinagar]

*Thera exangulata*: Prout (1914), in Seitz Macrolep. World Suppl. IV: 217, pl. 8 row l, (113)

*Costicoma exangulata*: Choi (2000), American Museum Novitates, no.3295: 19

Distribution in India: Kashmir: Srinagar; new record from the state of Uttarakhand (Choi 2000 mentions that the species is found in the "northern part of India", but no other record is found from other Northern Indian states)

Genetic data: BIN: BOLD: ADF3000 (BC ZSM Lep 94548, 94549).

# Dysstroma planifasciata (Prout, 1914) (Image 3:4)

*Cidaria planifasciata* Prout, 1914, in Seitz Macrolep. World IV: 220; pl.13 e [d]; Vol. XII: pl. 32 i [Kashmir: Koksar]

*Dysstroma planifasciata*: Yazaki (2000), Moths of Nepal. Part 6. TINEA. Vol. 16 (Supplement 1). The Japan Heterocerists' Society, Tokyo: 10; Pl. 162/8.

Distribution in India: Kashmir: Koksar (now in Himachal Pradesh); new record from the state of Uttarakhand

Genetic data: BIN: BOLD:ADF3836 (BC ZSM Lep 94515, 94516).

Remarks: Further research is required to clarify distribution and species delimitation of the species

#### Range extension records of geometrid moths

**6** 7.7

## Table 1. List of species with details of the collection location and the type of forest.

Subfamily	Genus	Species	Author	Location	Lat.	Long.	Elevation (in m)	Forest type
Ennominae	Arichanna	tramesata	Moore, 1868	NDBR (Lata vill.), KWS (Kanchula, Jatholi	30.492	79.714	2399	мо
Ennominae	Arichanna	sparsa	Butler, 1890	NDBR (Lata)	30.494	79.713	2320	WMC
					30.494	79.713	2339	WMC
					30.495	79.721	2544	WMC
Ennominae	Blepharoctenuc- ha	virescens	Butler, 1880	KWS (Anasuya, Jatholi, Kanchula, Mandal)	30.472	79.288	1766	МО
					30.460	79.230	2636	ОМ
					30.460	79.270	1617	мо
Larentiinae	Costicoma	exangulata	Warren, 1909	NDBR (Lata gradient)	30.495	79.721	2526	WMC
					30.495	79.727	2913	WMC
					30.496	79.738	2905	WMC
				-	30.499	79.743	3310	WHBF
Larentiinae	Dysstroma	planifasciata	Prout, 1914	NDBR (Joshimath, Lata)	30.554	79.547	2107	LLBP
					30.546	79.554	2414	WMC
					30.520	79.559	3141	КО
					30.521	79.559	3152	КО
					30.495	79.727	2913	WMC
					30.496	79.738	2905	WMC
					30.499	79.743	3310	WHBF
					30.499	79.743	3327	WHBF
Larentiinae	Cidaria	basharica	Bang-Haas, 1927	NDBR (Malari village)	30.684	79.889	3042	Inside village
Larentiinae	Trichoplites	lateritata	Moore, 1888	NDBR (Lata gradient)	30.495	79.722	2553	WMC
					30.495	79.721	2544	WMC
Larentiinae	Rheumaptera	melanoplagia	Hampson, 1902	NDBR, KWS	30.522	79.564	2977	WHUOF
					30.520	79.559	3141	ко
Larentiinae	Photoscotosia	dejuncta		NDBR (Lata, Ghangariya)	30.494	79.728	2766	WMC
					30.500	79.744	3373	WHBF
					30.497	79.749	3775	WHBF
					30.497	79.749	3768	WHBF
					30.699	79.592	3213	Inside village
Larentiinae	Perizoma	conjuncta	Warren, 1893	NDBR (Joshima-th, Lata)	30.555	79.547	2108	LLBP
					30.495	79.705	2126	LLBP
					30.494	79.705	2152	LLBP
					30.494	79.705	2164	LLBP
					30.495	79.705	2143	LLBP
					30.495	79.727	2913	WMC
					30.496	79.738	2905	WMC
					30.499	79.743	3310	WHBF
Larentiinae	Perizoma	plumbeata	Moore, 1888	KWS (Gondi)	30.468	79.261	1638	МО
Larentiinae	Perizoma	hockingii	Butler, 1889	KWS (Shokharak)	30.478	79.216	3067	AR
					30.545	79.554	2433	WMC

NDBR—Nanda Devi Biosphere Reserve | KWS—Kedarnath Wildlife Sanctuary | MO—Mixed Oak | WMC—Western Mix Coniferous | OM—Oak-Maple | WHBF— Western Himalayan Birch-Fir | LLBP—Low level blue Pine | WHUOF—Western Himalayan upper oak-fir | AR—Alpine rhododendron. pair *Dysstroma planifasciata* and *D. dentifera* (Warren, 1896), the latter described from India/Darjeeling.

 Cidaria basharica Bang-Haas, 1927 (Image 3:5) Cidaria basharica Bang-Haas, 1927, Horae.
 Macrolep.1: 93, pl. XI: 20 [India: Poo-Bashahr State, Schipki-la]

*Cidaria basharica*: Prout (1914), in Seitz, Macrolep. World IV. Suppl (110), pl. 11 b

*Cidaria basharica*: Yazaki (2000), Moths of Nepal. Part 6. TINEA. Vol. 16 (Supplement 1). The Japan Heterocerists' Society, Tokyo. Pl. 162/16.

Distribution in India: Himachal Pradesh; new record from the state of Uttarakhand

Remarks: Further research is required to clarify distribution and species delimitation of the species pair *Cidaria basharica* and *C. antauges* Prout, 1938, the latter described from Kashmir/Kokser. Wing pattern of our record from Uttarakhand is well matching the figure for a Nepalese specimen in Yazaki (2000), whilst the type of *C. basharica* shows a much narrower medial area. It is not excluded that the populations of Uttarakhand and Nepal belong to *C. antauges*.

# Trichoplites lateritiata (Moore, 1888) (Image 3:6)

Anticlea lateritiata Moore, 1888, in Hewitson & Moore, Descr. new Indian lepid. Insects Colln late Mr Atkinson: 273. [India: Darjeeling]

*Trichoplites lateritiata*: Yazaki (1993). Moths of Nepal. Part 2. TINEA. Vol. 13 (Supplement 3). The Japan Heterocerists' Society, Tokyo. Pl. 60/2.

**Distribution in India:** Darjeeling (West Bengal), new record from western Himalaya

8. Rheumaptera melanoplagia (Hampson, 1902) (Image 3:7)

Scotosia melanoplagia Hampson, 1902, J. Bombay Nat. Hist. Society 14: 512 [Tibet: Yatong; Sikkim]

*Calocalpe melanoplagia*: Prout (1941), in Seitz, Macrolep. World XII, pl. 33 h

Calocalpe melanoplagia: Fletcher (1961), Veröff. Zool. Staatssamml. München 6: 171.

*Rheumaptera melanoplagia*: Yazaki (1995), Moths of Nepal. Part 4. TINEA. Vol. 14 (Supplement 2). The Japan Heterocerists' Society, Tokyo. Pl. 97/20.

*Triphosa melanoplagia*: Scoble (ed., 1999). Geometrid Moths of the World, a Catalogue.

Distribution in India: Sikkim (Dudgeon); new record from western Himalaya

Genetic data: BIN: BOLD:ADF3132 (BC ZSM Lep

94404)

Remarks: Sanyal et al. 2017 mentions this record by PD. A long series of this species from Western Nepal province shows a broader forewing costal spot in almost all of the >200 specimens.

# 9. Photoscotosia dejuncta Prout, 1937 (Image 3: 8)

*Photoscotosia dejuncta* Prout, 1937: in Seitz, Macrolep. World IV, Suppl.: 103, pl. 10 d [Kashmir: Gulmarg]

Distribution: Kashmir, Himachal Pradesh, Spiti Valley (Herbulot Collection, ZSM), new record from the state of Uttarakhand

Genetic data: BIN: BOLD:AAE6530 (BC ZSM Lep 94391), BIN-sharing with nominotypical *P. dejuncta*, but slightly diverging.

Remarks: Identified in the collection Herbulot in Zoologische Staatssammlung Munich, Germany, as "Photoscotosia dejuncta occidens Herbulot" which apparently is an unpublished manuscript name intended for the populations from Himachal Pradesh which differ from nominotypical *P. dejuncta* by a more greyish coloration and the missing pale costal spot near the forewing apex. This name was used in Dey et al. (2019) without description (nomen nudum). Yazaki (1995) described *Photoscotosia pallidimacula* based on specimens from central Nepal, showing paler forewings and a broadly white hindwing costa. More research is needed to clarify the taxonomy and species delimitation in this group.

 Perizoma conjuncta Warren, 1893 (Image 3:9) Perizoma conjuncta Warren, 1893: Proc. Zool. Soc. Lond.: 381. [Burma: E Pegu]

*Larentia conjuncta*: Hampson (1895), Fauna of British India (Moths) 3: 374.

*Perizoma conjuncta*: Prout (1939), in Seitz, Macrolep. World XII: 279

*Perizoma conjuncta*: Inoue (2000), Moths of Nepal. Part 6. TINEA. Vol. 16 (Supplement 1). The Japan Heterocerists' Society, Tokyo. Pl. 166/20.

**Distribution in India**: Khasis (Meghalaya), new record from western Himalaya

Genetic data: BIN: BOLD:ADF4467 (BC ZSM Lep 94466, 94484).

11. Perizoma plumbeata (Moore, 1888) (Image 4:1)

Anticlea plumbeata Moore, 1888, Descr. new Indian lepid. Insects Colln. Late Mr. W.S. Atkinson (3): 273.

Range extension records of geometrid moths




Image 3. Moth species recorded and collected from Nanda Devi Biosphere Reserve: 1—Arichanna tramesata | 2—Arichanna sparsa | 3— Costicoma exangulata | 4—Dysstroma planifasciata | 5—Cidaria basharica | 6—Trichoplites lateritata | 7—Rheumaptera melanoplagia | 8—Photoscotosia dejuncta | 9—Perizoma conjuncta. © Pritha Dey



Image 4. Moth species recorded from Kedarnath Wildlife Sanctuary. 1—Perizoma plumbeata | 2—Perizoma hockingii | 3—Blepharoctencha virescens. © Pritha Dey

#### [India: Darjeeling]

Larentia plumbeata: Hampson (1895), Fauna of British India (Moths) 3: 376

*Perizoma plumbeata*: Inoue (2000), Moths of Nepal. Part 6. TINEA. Vol. 16 (Supplement 1). The Japan Heterocerists' Society, Tokyo. Pl. 166/23.

Distribution in India: Himachal Pradesh, Bengal, Sikkim, Arunachal Pradesh; new record from the state of Uttarakhand  Perizoma hockingii (Butler, 1889) (Image 4: 2) Eupithecia hockingii Butler, 1889: Illust. typical lepid. Heterocera Colln Br. Mus. 7: 115, pl. 137: 12. [India: Kangra, Dharmsala]

Larentia hockingii: Hampson (1895), Fauna of British India (Moths) 3: 376

*Perizoma hockingii*: Inoue (2000), Moths of Nepal. Part 6. TINEA. Vol. 16 (Supplement 1). The Japan Heterocerists' Society, Tokyo. Pl. 166/28.

Distribution in India: Sikkim, Dharmsala (Himachal Pradesh); new record from the state of Uttarakhand.

# DISCUSSION

Our study clearly highlights the gaps in the existing distributional data for moths, especially in western Himalaya and reiterates the effectiveness of an integrative biodiversity assessment in a hyper-diverse taxon. So far, the moth diversity of the western Himalayan state of Uttarakhand has just been investigated sporadically. Roonwal et al. (1963), a report of the entomological collections of the Forest Research Institute, Dehradun was among the first publications recording moths from this state. Later on, several other publications, as mentioned in the introduction have contributed to the understanding of the diversity and distribution of moths from this western Himalayan state. Sanyal (2015), Sanyal et al. (2017), Dey (2019), and Dey et al. (2019) have focussed on the diversity and distributions of geometrid moths specifically; however, serious gaps still remain as these studies could not cover the entire elevational/habitat range, which would provide a more comprehensive understanding of the diversity and the ecological processes governing their distributions. Recently, global insect decline has been in the spotlight (Hallmann et al. 2017; Lister & Garcia 2018) and it is time that concerted efforts towards documenting and monitoring insect populations are set in place, specifically in the global biodiversity hotspots. Rapid deforestation and urbanization magnify the problem, whereby we might lose critical habitats for the survival of specialised species. Such declines are a sober warning of wider environmental changes, and new distribution records will increase the biological knowledge required to understand the wider impact of such changes. Also, it will work towards fostering increased interest towards moths, which is critical in this endeavour. Some new records reported in this paper from the surroundings of Kedarnath Wildlife sanctuary were a part of a moth-survey project (https://www.rufford.org/ projects/pritha-dey/high-altitude-moth-lepidopteraheterocera-assemblages-assessing-the-diversity-andpotential-bio-indicator-species-in-kedarnath-wildlifesanctuary-india/) which simultaneously allowed us (a) to document moths from a hitherto unexplored area and (b) to conduct citizen-science workshops to spread awareness on moths. Our findings highlight the need for more such surveys to document the moth diversity across the wide elevation and habitat gradients in the western Himalayan region, where the Oriental and Palearctic biogeographic elements overlap, and which is home to unique biodiversity (Meinertzhagen 1928). Future endeavours of such kind will not only add to the

current database, but will help in bringing the spotlight on the need for moth conservation in a fragmented, threatened landscape, in the largest mountain system in the world.

#### REFERENCES

- Arora, G.S. (1997). Insecta: Lepidoptera. Fauna of Conservation Area 9: Fauna of Nanda Devi Biosphere Reserve, Zoological Survey of India: 7–88.
- Axmacher, J.C. & K. Fiedler (2009). Habitat type modifies geometry of elevational diversity gradients in geometrid moths (Lepidoptera Geometridae) on Mt Kilimanjaro, Tanzania. *Tropical Zoology* 21(2): 243–251.
- Axmacher, J.C., G. Holtmann, L. Scheuermann, G. Brehm, K. Müller-Hohenstein & K. Fiedler (2004). Diversity of geometrid moths (Lepidoptera: Geometridae) along an Afrotropical elevational rainforest transect. *Diversity and Distributions* 10: 293–302.
- Beck, J., C.M. McCain, J.C. Axmacher, L.A. Ashton, F. Bärtschi, G. Brehm, S.W. Choi, O. Cizek, R.K. Colwell, K. Fiedler, C.L.Francois, S. Highland, J.D.Holloway, J. Intachat, T. Kadlec, R.L. Kitching, S.C. Maunsell, T. Merckx, A. Nakamura, E. Odell, W. Sang, P.S. Toko, J. Zamecnik, Y. Zoi & V. Novotny (2017). Elevational species richness gradients in a hyperdiverse insect taxon: a global meta-study on geometrid moths. *Global Ecology and Biogeography* 26(4): 1–13. https://doi.org/10.1111/geb.12548
- Brehm, G. (2017). A new LED lamp for the collection of nocturnal Lepidoptera and a spectral comparison of light-trapping lamps. *Nota Lepidopterologica* 40(1): 87–108. https://doi.org/10.3897/ nl.40.11887
- Brehm, G., P. Strutzenberger & K. Fiedler (2013). Phylogenetic diversity of geometrid moths decreases with elevation in the tropical Andes. *Ecography* 36: 1247–1253. https://doi.org/10.1111/ i.1600-0587.2013.00030.x
- Brehm, G., D. Zeuss & R.K. Colwell (2018). Moth body size increases with elevation along a complete tropical elevational gradient for two hyperdiverse clades. *Ecography* 42(4): 632–642. https://doi. org/10.1111/ecog.03917
- Brehm, G., L. Murillo-Ramos, P. Sihvonen, A. Hausmann, B.C. Schmidt, E. Õunap, A. Moser, R. Mörtter, D. Bolt, F. Bodner, A. Lindt, L.E. Parra & N.Wahlberg (2019). New World geometrid moths (Lepidoptera: Geometridae): Molecular phylogeny, biogeography, taxonomic updates and description of 11 new tribes. Arthropod Systematics & Phylogeny 77(3): 457–486.
- Chandra, K., V. Kumar, N. Singh, A. Raha & A.K. Sanyal (2019). Assemblages of Lepidoptera in Indian Himalaya through Long Term Monitoring Plots. Zoological Survey of India, 457pp.
- Cheng, W., R.C. Kendrick, F. Guo, S. Xing, M.W. Tingley & T.C. Bonebrake (2019). Complex elevational shifts in a tropical lowland moth community following a decade of climate change. *Diversity* and Distributions 25(4): 514–523. https://doi.org/10.1111/ ddi.12864
- Cotes, E.C. & C. Swinhoe (1886). A catalogue of Moths of India. Order of Trustees of the Indian Museum, 801pp.
- deWaard, J.R., N.V. Ivanova, M. Hajibabaei & P.D.N. Hebert (2008). Assembling DNA barcodes: analytical protocols. In Martin C. (ed.). *Methods in molecular biology: environmental genetics. Totowa: Humana Press*: 275–293. https://doi.org/10.1007/978-1-59745-548-0 15
- Dey, P., V.P. Uniyal & A.K. Sanyal (2015). Moth assemblages (Lepidoptera: Heterocera) as a potential conservation tool for biodiversity monitoring–study in western Himalayan protected areas. *Indian Forester* 141(9): 985–992.
- Dey, P., V.P. Uniyal & K. Chandra (2017). A Prefatory Estimation of Diversity and Distribution of Moths in Nanda Devi Biosphere

#### Range extension records of geometrid moths

Reserve, Western Himalaya, India. *National Academy Science Letters* 40(3): 199–203. https://doi.org/10.1007/S40009-016-0534-1

- **Dey, P., A. Hausmann & V.P. Uniyal (2019).** Towards creating a DNA barcode reference library of geometrid moths from western Himalaya, India. *Spixiana* 42(1): 47–59.
- Dey, P. (2019). Diversity assessment and molecular characterization of the Geometridae moths (Lepidoptera: Heterocera) in Nanda Devi Biosphere Reserve, Uttarakhand. PhD Thesis, Saurashtra University, 291pp.
- Hallmann, C.A., M. Sorg, E. Jongejans, H. Siepel, N. Hofland, H. Schwan, W. Stenmans, A. Müller, Hubert Sumser, T. Hörren, D. Goulson & H. de Kroon (2017). More than 75 percent decline over 27 years in total flying insect biomass in protected areas. *PLoS ONE* 12(10): e0185809. https://doi.org/10.1371/journal.pone.0185809
- Hampson, G.F. (1892). Fauna of British India Moths 1. Taylor & Francis, London, 527pp.
- Hampson, G.F. (1894). Fauna of British India Moths 2. Taylor & Francis, London, 528pp.
- Hampson, G.F. (1895). Fauna of British India Moths 3. Taylor & Francis, London, 517pp.
- Hampson, G.F. (1896). Fauna of British India Moths 4. Taylor & Francis, London, 595pp.
- Inoue, H. (2000). *Perizoma* Hübner (Larentiinae, Geometridae) from Nepal. *Moths of Nepal* Part 6, Tinea 16 (Suppl.1): 45–62
- Ivanova, N.V., J.R. deWaard & P.D.N. Hebert (2006). An inexpensive, automation friendly protocol for recovering high-quality DNA. *Molecular Ecology Resources* 6(4): 998–1002. https://doi. org/10.1111/j.1471-8286.2006.01428.x
- Kirti, J.S., T. Goyal & M. Kaur (2009). Morphology of the external male genitalia of five Indian geometrid species (Lepidoptera). *Journal* of Threatened Taxa 1(9): 484–487. https://doi.org/10.11609/JoTT. 01814.484-7
- Kirti, J.S., T. Goyal & M. Kaur (2007). A preliminary report on the Geometrid moths of District Solan (Himachal Pradesh). *Bionotes* 9(3): 91.
- Kirti, J.S., M. Kaur & T. Goyal (2008a). Economic importance of the Geometrid Ennominae moths in Himachal Pradesh. *Bionotes* 10(2): 56–57.
- Kirti, J.S., M. Kaur & T. Goyal (2008b). Studies on genitalic structures of six commonly known Geometrid species (Lepidoptera) from Himachal Pradesh. Journal of Entomology Research 32(2): 161–169.
- Kirti, J.S., M. Kaur & T. Goyal (2011). Studies on Internal genitalic Structures of Two Indian Species of Genus Agathia Guenee (Lepidoptera: Geometridae: Geometrinae). Indian Journal of Entomology 73(4): 298–302.
- Kirti, J.S., N. Singh & A. Saxena (2014). Seven New Records of Geometrid Moths (Lepidoptera: Geometridae) From India. *Journal* of Applied Bioscience 40(2): 113–116.
- Kirti, J.S., K. Chandra, A. Saxena & N. Singh (2019). Geometrid moths of India. Nature Books India, 296pp.
- Lister, B.C. & A. Garcia (2018). Climate-driven declines in arthropod abundance restructure a rainforest food web. *Proceedings of the National Academy of Sciences* 115(44): E10397-E10406. https://doi. org/10.1073/pnas.1722477115
- Minet J. & M.J. Scoble (1999). The Drepanoid/Geometroid assemblage, pp. 301–320. In: Kristensen N.P. (ed.). Handbook of Zoology, part 35, Lepidoptera, Moths and Butterfies, vol. 1, Evolution, Systematics, and Biogeography. De Gruyter, Berlin.
- Meinertzhagen, C.R. (1928). Some biological problems connected with the Himalaya. *Ibis* 70: 480–502. https://doi.org/10.1111/j.1474-919X.1928.tb08733.x
- Murillo-Ramos, L., G. Brehm, P. Sihvonen, A. Hausmann, S. Holm, H. Ghanavi, E. Õunap, A. Truuverk, H.S. Staude, E. Friedrich, T. Tammaru & N. Wahlberg (2019). A comprehensive molecular phylogeny of Geometridae (Lepidoptera) with a focus on enigmatic small subfamilies. *PeerJ* 7: e7386. https://doi.org/10.7717/ peerj.7386
- New, T.R. (2004). Moths (Insecta: Lepidoptera) and conservation: background and perspective. Journal of Insect Conservation 8: 79–

94. https://doi.org/10.1007/s10841-004-1329-0

- Pajni, H.R. & V.K. Walia (1984a). On a new species of genus Chloeres Turner with comments on Indian species. Geobios New Reports 3: 139–141.
- Pajni, H.R. & V.K. Walia (1984b). Taxonomic studies on Indian Geometridae I. Genus *Chlorissa* Stephens (Subfamily: Geometrinae). *Entomon* 9(1): 39–46.
- Ratnasingham, S. & P.D.N. Hebert (2007). BOLD: The Barcode of Life Data System (http://www.barcodinglife.org). *Molecular Ecology Resources* 7(3): 355–364. https://doi.org/10.1111%2Fj.1471-8286.2007.01678.x
- Ratnasingham, S. & P.D.N. Hebert (2013). A DNA-based registry for all animal species: The Barcode Index Number (BIN) system. *PloS ONE* 8(7): p.e66213. https://doi.org/10.1371/journal.pone.0066213
- Roonwal, M.L., R.N. Mathur, G.D. Bhasin, P.N. Chatterjee, P.K. Sen-Sarma, B. Singh, A. Chandra, R.S. Thapa & K. Kumar (1963). A systematic catalogue of the main identified entomological collection at the Forest Research Institute, Dehra Dun. *Indian Forest Leaflet* 121(4) Entomology, Part 31 (Lepidoptera): 1295–1395
- Rose, H.S. (1986). A new species of the genus Chlorissa Stephens from north India (Geometridae: Lepidoptera). Journal of the Bombay Natural History Society 82(3): 614–616.
- Sanyal, A.K. (2015). Diversity and distribution of moth assemblages along altitudinal gradient in Gangotri landscape. PhD Thesis. Saurashtra University, 418pp.
- Sanyal, A.K., P. Dey, V.P. Uniyal, K. Chandra & A. Raha (2017). Geometridae Stephens, 1829 from different altitudes in Western Himalayan Protected Areas of Uttarakhand, India. (Lepidoptera: Geometridae). SHILAP Revista de Lepidopterología 45(177): 143– 163.
- Sanyal, A.K., V.P. Uniyal, K. Chandra & M. Bhardwaj (2011). Diversity and indicator species of moth (Lepidoptera: Heterocera) assemblages in different vegetation zones in Gangotri Landscape, Western Himalaya, India. ENVIS Bulletin: Arthropods and their Conservation (Insects & Spiders) 14(1): 116–132.
- Sanyal, A.K., V.P. Uniyal, K. Chandra & M. Bhardwaj (2013). Diversity, distribution pattern and seasonal variation in moth assemblages along altitudinal gradient in Gangotri landscape area, western Himalaya, Uttarakhand, India. *Journal of Threatened Taxa* 5(2): 3646–3653. https://doi.org/10.11609/JoTT.o2597.3646-53
- Sato, R. (1993). Geometridae: Ennominae, pp.5–30. *Moths of Nepal* Part 2, Tinea 13 (Suppl.3), The Japan Heterocerists' Society, Tokyo, 207pp.
- Scoble, M.J. & A. Hausmann (2007): Online list of valid and nomenclaturally available names of the Geometridae of the World. Accessed on: 10th June, 2020 http://www.herbulot.de/ globalspecieslist.htm
- Sihvonen, P. & M. Siljander (2005). Species diversity and geographical distribution of Scopulini moths (Lepidoptera: Geometridae, Sterrhinae) on a world–wide scale. *Biodiversity & Conservation* 14(3): 703–721. https://doi.org/10.1007/s10531-004-3921-8
- Sihvonen, P., M. Mutanen, L. Kaila, G. Brehm, A. Hausmann & H.S. Staude (2011). Comprehensive molecular sampling yields a robust phylogeny for geometrid moths (Lepidoptera: Geometridae). *PLoS ONE* 6(6): e20356. https://doi.org/10.1371/journal.pone.0020356
- Sihvonen, P., L. Murillo-Ramos, G. Brehm, H. Staude & N. Wahlberg (2020). Molecular phylogeny of Sterrhinae moths (Lepidoptera: Geometridae): towards a global classification. Systematic Entomology 45(3): 606–634. https://doi.org/10.1111/syen.12418
- Smetacek, P. (1994). The hawkmoths (Lepidoptera: Sphingidae) of Kumaon, N. India: A probable cause of faunal drift. *Records of the Zoological Survey of India, Calcutta Occasional papers* 156: 1–55.
- Smetacek, P. (2004). Corymica Walker, Lepidoptera: Geometridae, in the Kumaon Himalaya, with the description of a new form of C. deducata caustolomaria Moore. Journal of the Bombay Natural History Society 101(1): 173–176.
- Smetacek, P. (2008). Moths recorded from different elevations in Nainital district, Kumaon Himalaya, India. Bionotes 10(1): 5–15.
- Sondhi, Y. & S. Sondhi (2016). A partial checklist of moths (Lepidoptera)

0.0

(in)

of Dehradun, Mussoorie and Devalsari in Garhwal, Uttarakhand, India. *Journal of Threatened Taxa* 8(5): 8756–8776. https://doi. org/10.11609/iott.2814.8.5.8756-8776

- Stüning, D. & V.K. Walia (2009). The genus Astygisa Walker, 1864 in India, with description of a new species from Western Himalaya (Lepidoptera: Geometridae: Ennominae). *Tinea* 21(1): 9–22
- Van Nieukerken, E.J., L. Kaila, I.J. Kitching, N.P. Kristensen, D.C. Lees, J. Minet, C. Mitter, Mutanen, M, J.C. Regier, T.J. Simonsen, N. Wahlberg, S. Yen, R. Zahiri, D. Adamski, J. Baixeras, D. Bartsch, B.Å. Bengtsson, J.W. Brown, S.R. Bucheli, D.R. Davis, J. dePrins, W. De Prins, M.E. Epstein, P. Gentili-Poole, C. Gielis, P. Hättenschwiler, A. Hausmann, J.D. Holloway, A. Kallies, O. Karsholt, A.Y. Kawahara, J. Koster, M. Kozlov, J.D. Lafontaine, G. Lamas, J. Landry, S. Lee, M. Nuss, K. Park, C. Penz, J. Rota, A. Schintlmeister, B.C. Schmidt, J. Sohn, M.A. Solis, G.M. Tarmann, A.D. Warren, S. Weller, R.V. Yakovlev, V.V. Zolotuhin & A. Zwick (2011). Order Lepidoptera Linnaeus, 1758. In: Zhang, Z.-Q. (ed.), Animal biodiversity: an outline of higher-level classification and survey of taxonomic richness. *Zootaxa* 3148: 212–221.
- Walia, V.K., Anju (2005). A new species of *Chlororithra* Butler from Himachal Pradesh in India, with comments on its taxonomic status (Lepidoptera:Geometridae: Geometrinae). *Polish Journal of Entomology* 74(1): 73–80.
- Walia, V.K. & H.R. Pajni (1987). Studies on the Geometridae (Lepidoptera) of North West India - Subfamily Scopulinae. *Research Bulletin of the Panjab University, Science* 38(3–4): 9–14.
- Walia, V.K. (1988). Studies on the Geometridae (Lepidoptera) of North-West India -Subfamily Geometrinae. *Research Bulletin of the Panjab University, Science* 39(1/2): 101–107.
- Walia, V.K. (2005). Insecta: Lepidoptera: Geometridae (Moths). Zoological Survey of India, Fauna of Western Himalaya 2: 181–190.
- Yazaki, K. (1993). Geometridae, pp. 103–121. In: *Moths of Nepal* Part 2, Tinea 13 (Suppl.3), Japan Heterocerists' Society, Tokyo, 207pp.
- Yazaki, K. (1995). Geometridae, pp.2–20. In: *Moths of Nepal* Part 4, Tinea 14 (Suppl. 2), Japan Heterocerists' Society, Tokyo, 207pp.
- Yazaki, K. (2000). Geometridae, pp. 9–14. In: *Moths of Nepal* Part 6, Tinea 16 (Suppl.1), Japan Heterocerists' Society, Tokyo, 186pp.



Journal of Threatened Taxa | www.threatenedtaxa.org | 26 June 2021 | 13(7): 18827-18845

ISSN 0974-7907 (Online) | ISSN 0974-7893 (Print)

https://doi.org/10.11609/jott.6635.13.7.18827-18845

#6635 | Received 29 August 2020 | Final received 03 January 2021 | Finally accepted 31 May 2021

# Butterfly diversity of Putalibazar Municipality, Syangja District, Gandaki Province, Nepal

#### Kismat Neupane 1 💿 & Mahamad Sayab Miya 2 💿

<sup>1</sup>Tribhuvan University, Nepal Adarsha Campus, Waling, Syangja, 33801, Nepal. <sup>2</sup> Tribhuvan University, Institute of Forestry, Hariyo kharka, Pokhara 15, Kaski, 33700, Nepal. <sup>1</sup> neupanekismat7714@gmail.com, <sup>2</sup> sayabmiya13@gmail.com (corresponding author)

Abstract: A study was carried out to find the butterfly species diversity and abundance in Putalibazar Municipality, Syangja, Gandaki, Nepal, from June 2019 to July 2020. Pollard walk method was used for data collection in three different habitat types; forest, agricultural land, and settlement area. The study was performed in all seasons: pre-monsoon, monsoon, post monsoon and winter. A total of 180 butterfly species from 108 genera and six families were recorded. The overall Shannon-Wiener diversity index (H) was 4.48. The highest diversity was represented by the Nymphalidae with 67 species (H= 3.79). Butterfly diversity and species abundance was highest in the forest area (147 species, 1199 individuals; H= 4.47). The highest species richness (109 species) was observed in the monsoon season.

Keywords: Abundance, dominance, Pollard walk method, richness

Nepali abstract: पुतलीबजार नगरपालकिा, स्याइजा, गणडकी, नेपालमा पुतली प्रजातकी बबिधिता र प्रचुरता थाहा पाठनका लाग जिन २०१९ देख जिलाई २०२० सम्म यो अध्ययन सन्चालन गरपिको थयोि। पोलार्ड वाक बधि प्रयोग गरतिति फरक बासस्थान (वन, कृषजिमनि र बासस्थान क्षेत्र) बाट तथ्यांक सङ्कलन गरपिको थयो। यो अध्ययन चार वटै मौसममा (पर-िमंनसुन, मनसुन, पोषट-मनसुन र वनिटर) सन्चालन गरण्कि थयि। कुल १८० प्रजातकि पुतलीहरू रेकरुड गरण्कि थयि जुन १०८ जेनेरा र ६ फेमलिीमा सम्बन्धति छेन्। कुलॅ स्यानॉन-वनिर डाइभर्रसटि इन्डेक्स (ॻे) ४.४८ थयि।। सबैभन्दां बढ विविधिता (६७ प्रजॉत, ॻे=३.७९) नमि्फालॉडी फेमलिबिाट पाइएको थयि।। त्यसैगर, वन क्षेत्रबाट सबैभनुदा बढी वविधिता र प्रेचुरता (१४४ प्रजात, १,१९९ सङ्ख्या र 🛛 = ४.४७) पाइएको थयि। साथै मनसुनमा सबैभन्दा बढ विविधिता (१०९ प्रजाती) पाइएको थयिो। यो अध्ययनले उक्त क्षेत्रमाँ पुतलीको थप अनुसन्धान र संरक्षण गर्न मद्दत गर्नेछ।

Editor: B.A. Daniel, Zoo Outreach Organisation, Coimbatore, India.

Date of publication: 26 June 2021 (online & print)

Citation: Neupane, K. & M.S. Miya (2021). Butterfly diversity of Putalibazar Municipality, Syangja District, Gandaki Province, Nepal. Journal of Threatened Taxa 13(7): 18827-18845. https://doi.org/10.11609/jott.6635.13.7.18827-18845

Copyright: © Neupane & Miya 2021. Creative Commons Attribution 4.0 International License. JoTT allows unrestricted use. reproduction, and distribution of this article in any medium by providing adequate credit to the author(s) and the source of publication.

Funding: None.

Competing interests: The authors declare no competing interests.

Author details: KISMAT NEUPANE is BBS student in Nepal Adarsha Campus and currently exploring butterflies on other parts of Syangja District. MAHAMAD SAYAB MIYA is BSc forestry student and currently working as President of Self Help Environment Awareness Camp, Pokhara.

Author contributions: KN: conceptualization, research design, field work, data collection, species identification, draft review and revision. MSM: research design, field work, data collection, species identification, data analysis and interpretation, manuscript drafting, editing, critical review and revisions

Acknowledgements: The authors would like to thank Bandana Subedi, Sajan K.C., and Shristee Panthee for helping on the identification of butterfly species; Amit Adhikari, Bijaya Dhami, and Sachin Timilsina for helping at different stages of the study.





(0)

#### Neupane & Miya

# INTRODUCTION

do.

Butterflies play crucial roles in pollination and food chains, and they serve as bio-indicators in terrestrial ecosystems (Tiple 2007) of vegetative structure, habitat quality (Sawchik et al. 2005) and climate change (Permesan et al. 1999). India is home to over 1,500 species of butterfly (Tiple 2011), and Nepal of more than 660 species (Smith 2011). The main sources of butterfly research in different parts of Nepal are Smith (1994, 2006, 2011), Khanal (2006, 2008), Bhusal & Khanal (2008), and Acharya & Vijyan (2015). No previous studies have been carried out on butterflies in the Syangja District, hence this study examined species diversity and abundance in Putalibazar municipality, Gandaki, Nepal.

### MATERIALS AND METHODS

#### Study area

The study was carried out in Putalibazar municipality (28.100°N and 83.871°E) from June 2019 to July 2020 covering an area of 146.21km<sup>2</sup>. It is surrounded by

Kaski District and Tanahu District in the east, Adhikhola rural-municipality, Arjun chaupari rural-municipality, and Bhirkot municipality in the west, Kaski District and Phedikhola rural-municipality in the north, and Biruwa rural-municipality and Bhirkot municipality in the south. The study was carried out in an altitude range of 760 to 835 m, in three habitat types; forest, agriculture land and settlement area. The forest is dominated by *Schima wallichii* and *Castonopsis indica*. Major agriculture crops planted in the study area are maize, rice, millet, and the settlement is near the forest area and agriculture land. The study area map is shown in Figure 1.

### **Butterfly survey**

Pollard walk method was used for the butterfly survey (Pollard 1977). Transects of 300–500 m, two in each habitat type were set up. Butterflies were observed within a 5-m width; 2.5 m to each side of the transect. Butterflies were recorded in all the four seasons: pre-Monsoon (March–May), monsoon (June– September), post-monsoon (October–November), and winter (December–February). Field visits were made twice a month, from 0900 h to 1600 h. Sunny days were

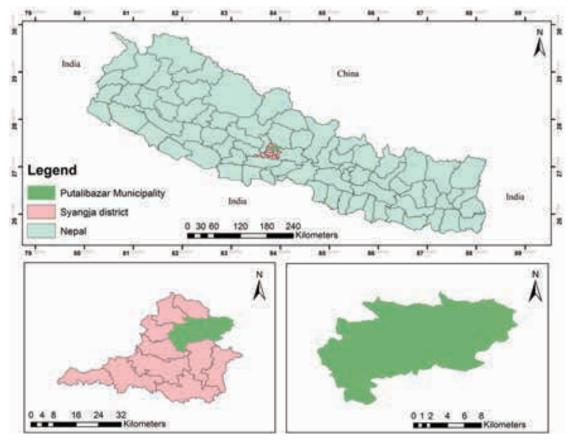


Figure 1. Study area map showing Putalibazar municipalitity.

#### Butterfly diversity of Putalibazar Municipality, Nepal

preferred to ensure maximum detection of butterflies during the survey. Direct field observations followed by photography were used to record species. Field guides by Smith (2011) and Smith et al. (2016) were used to identify butterflies in the field. Photographs were taken by Smartphone (Samsung Galaxy J7 Nxt and Samsung Galaxy J7 Prime 2). Species that were difficult to identify in the field were later identified through internet (https://www.ifoundbutterflies.org/), references (https://www.projectnoah.org/), and consulting with experts. Butterflies are classified based on (Kehimkar 2016). Local status of the butterfly is determined based on (Tiple et al. 2005) as: very common (>100 sightings), common (50-100 sightings), fairly common (15–50 sightings), rare (2–15 sightings), and very rare (<2 sightings). National status (Nepal) is based on Smith (2011) and Smith et al. (2016).

### Data analysis

Species richness of butterflies was determined based on the total number of species recorded. Diversity was calculated using the Shannon-Wiener diversity index, and species evenness was calculated using Shannon equitability:

Shannon-Wiener diversity index (H) =  $-\sum_{i=1}^{n} Pi * \ln Pi$ 

Shannon equitability (E)= 
$$\frac{H}{Hmax}$$
, here, Hmax= ln(S)

Where, Pi= Proportion of individuals belonging to the i<sup>th</sup> species, n= total number of individuals, S= number of species. Data were analyzed with MS excel software.

#### **RESULTS AND DISCUSSION**

A total of 180 butterfly species under 108 genera and six families were recorded during the survey (Table 1, Images 1–179). The overall Shannon-Wiener diversity index was 4.48. Species richness, abundance, evenness and diversity indices are given in Table 2 and Table 3.

A total of 147 species of butterflies were found in the forest, 100 in agricultural land, and 39 in the settlement area; 25 species were found in all three habitat types, and 77 species were found only in the forest. Species composition in different habitat types is shown in Table 1 and Figure 2. Of the six recorded butterfly families, Nymphalidae represented the maximum species richness with 67 species, followed by Lycaenidae (42 species), Hesperiidae (26 species), Pieridae (23 species), Papilionidae (16 species), and Riodinidae (6 species). The family-wise composition of butterfly species and genera is given in (Figure 3). The highest species richness was observed in monsoon season comprising 109 species, followed by pre-monsoon (76 species), post-monsoon (63 species), and winter (22 species). Season-wise species richness is mentioned in Figure 4.

The diversity of butterfly species is higher (H= 4.48) in this small study area. Among 660 species of butterflies in Nepal (Smith 2011), butterfly species recorded in the study area which is about 27% of the total butterfly species in Nepal. Among the recorded species during the survey, a total of 13 species (7%) (Tree Yellow Gandaca harina, Blue Imperial Ticherra acte, Chocolate Royal Remelena jangala, Green Oakblue Arhopala eumolphus, Indian Purple Sapphire Heliophorus indicus, Tailed Judy Abisara neophron, Autumn Leaf Doleschallia bisaltide,

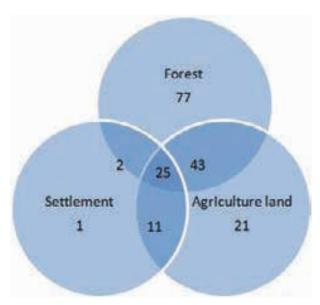


Figure 2. Butterfly species composition in different habitat types

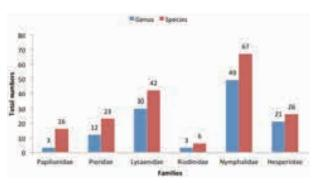


Figure 3. Family-wise composition of butterfly genera and species.

# Joint Description Butterfly diversity of Putalibazar Municipality, Nepal

# Table 1. List of butterflies recorded from Putalibazar Municipality, Syangja.

	Scientific names	Common names	Habitat types	Local status	Status (Nepal)
Papilio	nidae (16)				
1.	Graphium agamemnon Linnaeus, 1758	Tailed Jay	A & S	R	С
2.	Graphium cloanthus (Westwood, 1841)	Glassy Bluebottle	F	R	FC
3.	Graphium doson Felder & Felder, 1864	Common Jay	A & F	FC	FC
4.	Graphium sarpedon (Linnaeus, 1758)	Common Bluebottle	A & S	FC	С
5.	Papilio arcturus (Westwood, 1842)	Blue Peacock	A & S	R	С
6.	Papilio bianor Cramer, 1777	Common Peacock	F & S	R	С
7.	Papilio clytia dissimilis Linnaeus, 1758	Common Mime	F	R	FC
8.	Papilio demoleus (Linnaeus, 1758)	Lime Swallowtail	A, F & S	FC	VC
9.	Papilio helenus (Linnaeus, 1758)	Red Helen	F	R	С
10.	Papilio machaon (Linnaeus, 1758)	Common Yellow Swallowtail	A	R	С
11.	Papilio memnon Linnaeus, 1758	Great Mormon	A & F	FC	С
12.	Papilio nephelus Boisduval, 1836	Yellow Helen	F	R	FC
13.	Papilio paris Linnaeus, 1758	Paris Peacock	A & F	FC	с
14.	Papilio polytes Linnaeus, 1758	Common Mormon	A, F & S	FC	VC
15.	Papilio protenor Cramer, 1775	Spangle	A & F	FC	С
16.	Triodes aeacus (Felder & Felder, 1860)	Common Birdwing	F	R	NE
Pierida	e (23)			· .	
17.	Appias lalage lalage (Doubleday, 1842)	Himalayan Spot Puffin	F	VR	NE
18.	Appias lyncida (Cramer, 1779)	Chocolate Albatross	A & S	FC	FC
19.	Catopsilia pomona crocale Fabricius, 1775	Common Emigrant	A, F & S	FC	VC
20.	Catopsilia pomona pomona (Fabricius, 1775)	Lemon Emigrant	A, F & S	FC	VC
21.	Catopsilia pyranthe Linnaeus, 1758	Mottled Emigrant	A & F	FC	VC
22.	Cepora nadina (Lucas, 1852)	Lesser Gull	A & F	R	FC
23.	Cepora nerissa Fabricius, 1775	Common Gull	A & F	FC	С
24.	Colias fieldii (Menetries, 1855)	Dark Clouded Yellow	A & S	R	С
25.	Delias acalis (Godart, 1819)	Red-breast Jezebel	A & F	R	FC
26.	Delias descombesi (Boisduval, 1836)	Red-spot Jezebel	F	R	LC
27.	Delias eucharis (Drury, 1773)	Common Jezebel	F & S	R	FC
28.	Delias hyparete (Linnaeus, 1758)	Painted Jezebel	A & S	R	VC
29.	Delias posithoe (Linnaeus, 1767)	Red-base Jezebel	A & F	R	VC
30.	Eurema blanda (Boisduval, 1836)	Three-spot Grass Yellow	A, F & S	С	VC
31.	Eurema brigitta (Stoll, 1780)	Small Grass Yellow	A, F & S	С	С
32.	Eurema hecabe (Linnaeus, 1758)	Common Grass Yellow	A, F & S	VC	VC
33.	Eurema laeta (Boisduval, 1836)	Spotless Grass Yellow	A & S	FC	С
34.	Gandaca harina (Horsfield, 1829)	Tree Yellow	F	R	R
35.	Genopteryx rhamni (Linnaeus, 1758)	Common Brimstone	F	R	С
36.	Hebomoia glaucippe (Linnaeus, 1758)	Great Orange Tip	A & F	FC	FC
37.	Ixias pyrene (Linnaeus, 1764)	Yellow Orange Tip	A & F	FC	С
38.	Pieris canidia (Linnaeus,1768)	Indian Cabbage White	A, F & S	VC	VC
39.	Pontia daplidice (Linnaeus, 1758)	Bath White	A & F	FC	С
Lycaeni	dae (42)				
40.	Acytolepis puspa (Horsfield, 1828)	Common Hedge Blue	А	R	VC
41.	Arhopala centaurus (Fabricius, 1775)	Centaur Oakblue	F	FC	VC
42.	Arhopala eumolphus Cramer, 1780	Green Oakblue	F	R	R
43.	Arhopala oenea (Hewitson, 1869)	Hewitson's Dull Oakblue	F	R	FC

Neupane & Miya

	Scientific names	Common names	Habitat types	Local status	Status (Nepal)
44.	Arhopala paramuta (D. Niceville, 1884)	Hooked Oakblue	F	R	VC
45.	Castalius rosimon Fabricius, 1775	Common Pierrot	A & F	FC	VC
46.	Catapaecilma major (Druce, 1895)	Common Tinsel	F	R	FC
47.	Catochrysops strabo (Fabricius, 1793)	Forget-me-not Blue	A	FC	VC
48.	Celastrina lavenduralis (Moore, 1877)	Plain Hedge Blue	A	R	NE
49.	Chliaria othona (Hewitson, 1865)	Orchid Tit	F	R	С
50.	Curetis acuta Moore, 1877	Angled Sunbeam	F	R	NE
51.	Curetis bulis (Westwood, 1851)	Bright Sunbeam	F	R	С
52.	Euchrysops cnejus (Fabricius, 1798)	Gram Blue	A	FC	с
53.	Everes lacturnus (Godart, 1824)	Indian Cupid	A & F	FC	VC
54.	Heliophorus epicles (Godart, 1824)	Purple Sapphire	A & F	FC	VC
55.	Heliophorus indicus (Fruhstorfer, 1908)	Indian Purple Sapphire	F	R	R
56.	Heliophorus sena (Kollar, 1844)	Sorrel Sapphire	F	R	LC
57.	Iraota timoleon (Stoll, 1790)	Silverstreak Blue	F	R	FC
58.	Jamides bochus (Stoll, 1782)	Dark Cerulean	A	R	c
59.	Jamides celeno (Cramer, 1775)	Common Cerulean	A, F & S	FC	VC
60.	Lampides boeticus (Linnaeus, 1767)	Pea Blue	A&S	FC	VC
61.	Lestranicus transpectus (Moore, 1879)	White-banded Hedge Blue	A	R	c
62.	Loxura atymnus Stoll, 1780	Yamfly	A	R	FC
63.	Megisba malaya (Horsfield, 1828)	Malayan	A	R	FC
64.		Common Gem	F	R	NE
	Poritia hewitsoni (Moore, 1866)		F		
65.	Prosotas dubiosa (Semper, 1879)	Tailless Line Blue		R	C
66.	Prosotas nora (Felder, 1860)	Common Line blue	F	FC	VC
67.	Pseudozizeeria maha (Kollar, 1844)	Pale Grass Blue	A, F & S	VC	VC
68.	Rapala manea (Hewitson, 1863)	Slate Flash	F	R	VC
69.	Rapala nissa (Kollar, 1844)	Common Flash	F	FC	VC
70.	Rapala pheretima (Hewitson, 1863)	Copper Flash	F	R	С
71.	Rapala rectivitta (Moore, 1879)	Shot Flash	F	R	FC
72.	Remelena jangala (Horsfield, 1829)	Chocolate Royal	F	VR	R
73.	Spindasis lohita (Horsfield, 1829)	Long-banded Silverline	F	R	С
74.	Spindasis syama Horsfield, 1829	Club Silverlines	F	R	С
75.	Surendra quercetorum (Moore, 1858)	Common Acacia Blue	F	VR	С
76.	Taraka hamada (Druce, 1875)	Forest Pierrot	F	R	NE
77.	Ticherra acte (Moore, 1858)	Blue Imperial	F	VR	R
78.	Udara dilectus (Moore, 1879)	Pale Hedge Blue	A & F	FC	VC
79.	Zeltus amasa (Hewitson, 1865)	Fluffy Tit	F	R	FC
80.	Zizeeria karsandra (Moore, 1865)	Dark Grass Blue	A & F	FC	NE
81.	Zizina otis (Fabricius, 1787)	Lesser Grass Blue	A & F	FC	С
Riodinic	lae (6)				
82.	Abisara bifasciata Moore, 1877	Plum Judy	F	R	FC
83.	Abisara fylla (Westwood, 1851)	Dark Judy	A	R	VC
84.	Abisara neophron (Hewitson, 1861)	Tailed Judy	F	R	R
85.	Dodona egeon (Westwood, 1851)	Orange Punch	F	R	С
86.	Dodona eugenes Bates, 1868	Tailed Punch	F	R	С
87.	Zemeros flegyas Cramer, 1780	Punchinello	A & F	FC	VC
Nympha	alidae (67)				
88.	Abrota ganga Moore, 1858	Sergeant Major	F	R	FC
89.	Acraea terpsicore Linnaeus, 1758	Tawny Coster	F	R	FC

# Neupane & Miya

	Scientific names	Common names	Habitat types	Local status	Status (Nepal)
90.	Aglais cashmirensis (Kollar, 1844)	Indian Tortoiseshell	A, F & S	FC	VC
91.	Argynnis childreni (Gray, 1831)	Large Silverstripe	F	R	С
92.	Argynnis hyperbius (Linnaeus, 1763)	Indian Fritillary	А	R	VC
93.	Athyma nefte Cramer, 1780	Color Sergeant	F	R	С
94.	Athyma perius Linnaeus, 1758	Common Sergeant	A & F	FC	VC
95.	Athyma ranga Moore, 1858	Blackvein Sergeant	F	R	R
96.	Athyma selenophora (Kollar, 1844)	Staff Sergeant	A & F	FC	С
97.	Cethosia biblis (Drury, 1773)	Red Lacewing	F	R	FC
98.	Cethosia cyane (Drury, 1773)	Leopard Lacewing	F	R	R
99.	Charaxes bernardus (Fabricius, 1793)	Tawny Rajah	F	VR	LC
100.	Chersonesia risa (Doubleday, 1848)	Common Maplet	A & F	FC	FC
101.	Cupha erymanthis Drury, 1773	Rustic	F	R	С
102.	Cyrestis thyodamas Boisduval, 1836	Common Map	A & F	FC	VC
103.	Danaus chrysippus Linnaeus, 1758	Plain Tiger	A, F & S	FC	VC
104.	Danaus genutia (Cramer, 1779)	Common Tiger	A, F & S	FC	VC
105.	Discophora sondaica Boisduval, 1836	Common Duffer	F	R	FC
106.	Doleschallia bisaltide Cramer, 1777	Autumn Leaf	F	VR	R
107.	Elymnias malelas (Hewitson, 1863)	Spotted Palmfly	A, F & S	R	С
108.	Euploea core (Cramer, 1780)	Common Indian Crow	A, F & S	FC	VC
109.	Euploea mulciber (Cramer, 1777)	Striped Blue Crow	A & F	FC	VC
110.	Euthalia aconthea (Cramer, 1777)	Common Baron	A & F	FC	С
111.	Euthalia lubentina (Cramer, 1777)	Gaudy Baron	F	R	R
112.	Hestinalis nama (Doubleday, 1844)	Circe	A & F	R	С
113.	Hypolimnas bolina Linnaeus, 1758	Great Eggfly	A & F	R	С
114.	Hypolimnas misippus (Linnaeus, 1764)	Danaid Eggfly	F	VR	R
115.	Junonia almana Linnaeus, 1758	Peacock Pansy	A & S	FC	VC
116.	Junonia altites (Linnaeus, 1763)	Grey Pansy	A, F & S	FC	С
117.	Junonia iphita (Cramer, 1779)	Chocolate Pansy	A & F	FC	VC
118.	Junonia lemonias Linnaeus, 1758	Lemon Pansy	A, F & S	FC	VC
119.	Junonia orithya (Linnaeus, 1758)	Blue Pansy	A & F	R	VC
120.	Kallima inachus (Doyere, 1840)	Orange Oakleaf	F	FC	с
121.	Kaniska canace (Linnaeus, 1763)	Blue Admiral	F	R	С
122.	Lethe europa Fabricius, 1787	Bamboo Treebrown	A & F	FC	с
123.	Lethe confusa Aurivillius, 1897	Banded Treebrown	A & F	FC	VC
124.	Lethe mekera (Moore, 1858)	Common Red Forester	F	FC	NE
125.	Melanitis leda (Linnaeus, 1758)	Common Evening Brown	A, F & S	FC	VC
126.	Melanitis phedima (Cramer, 1780)	Dark Evening Brown	A, F & S	FC	с
127.	Mycalesis francisca Stoll, 1780	Lilacine Bushbrown	F	FC	с
128.	Mycalesis malsara (Moore, 1858)	White-line Bushbrown	A & F	R	с
129.	Mycalesis perseus Fabricius, 1775	Common Bushbrown	A, F & S	FC	VC
130.	Mycalesis visala Moore, 1858	Long-brand Bushbrown	A & F	FC	с
131.	Nemetis chandica Moore, 1858	Angled Red Forester	F	FC	FC
132.	Neptis cartica Moore, 1872	Plain Sailer	F	R	с
133.	Neptis hylas Linnaeus, 1758	Common Sailer	A, F & S	FC	VC
134.	Neptis soma Moore, 1858	Creamy Sailer	F	R	C
135.	Orsotriaena medus (Fabricius, 1775)	Jungle Brown	A & F	FC	VC
136.	Pantoporia hordonia (Stoll, 1790)	Common Lascar	A&F	FC	VC
130.	Parantica aglea (Stoll, 1782)	Glassy Tiger	A, F & S	FC	VC

Neupane & Miya

	Scientific names	Common names	Habitat types	Local status	Status (Nepal)
138.	Phalanta phalanta Drury, 1773	Common Leopard	A & S	R	С
139.	Polyura athamas Drury, 1773	Common Nawab	F	R	VC
140.	Sephisa Chandra (Moore, 1858)	Eastern Courtier	F	R	FC
141.	Stibochiona nicea (Gray, 1846)	Popinjay	F	R	FC
142.	Symbrenthia hypselis (Godart, 1824)	Spotted Jester	А	R	С
143.	Symbrenthia lilaea (Hewitson, 1864)	Common Jester	A & F	FC	VC
144.	Symbrenthia niphanda Moore, 1872	Blue-tail Jester	F	R	FC
145.	Tanaecia julii Lesson, 1837	Common Earl	F	FC	С
146.	Tanaecia lepidea (Butler, 1868)	Grey Count	A & F	FC	VC
147.	Tirumala limniace (Cramer, 1775)	Blue Glassy Tiger	A & F	R	С
148.	Tirumala septentrionis (Butler, 1874)	Dark Blue Tiger	А	R	С
149.	Vagrans egista (Cramer, 1780)	Vagrant	F	R	С
150.	Vanessa cardui (Linnaeus, 1758)	Painted Lady	A	R	VC
151.	Vanessa indica (Herbst, 1794)	Indian Red Admiral	A, F & S	FC	VC
152.	Ypthima baldus Fabricius, 1775	Common Five-ring	A, F & S	VC	VC
153.	Ypthima huebneri Kirby, 1871	Common Four-ring	A, F & S	С	VC
154.	Ypthima newara Moore, 1875	Newari Three-ring	A & F	FC	С
Hesperii	idae (26)	1.	I		
155.	Aeromachus pygmaeus (Fabricius, 1775)	Pygmy Scrub Hopper	F	R	R
156.	Ancistroides nigrita (Latreille, 1824)	Chocolate Demon	A	VR	NE
157.	Borbo bevani (Moore, 1878)	Bevan's Swift	A & S	R	VC
158.	Borbo cinnara (Wallace, 1866)	Rice Swift	A	R	с
159.	Burara harisa (Moore, 1866)	Orange Awlet	S	R	NE
160.	Burara jaina (Moore, 1866)	Orange Awl	F & S	R	NE
161.	Caltoris tulsi D. Niceville, 1884	Purple Swift	F	R	FC
162.	Celaenorrhinus munda (Moore, 1884)	Himalayan Spotted Flat	F	VR	FC
163.	Erionota torus Evans, 1941	Sikkim Palm Red-eye	F	VR	FC
164.	Halpe homolea (Hewitson, 1868)	Common Ace	F	R	FC
165.	Hasora badra (Moore, 1858)	Common Awl	F	R	R
166.	lambrix salsala (Moore, 1866)	Chestnut Bob	A & F	R	с
167.	Matapa aria (Moore, 1865)	Common Red-eye	A	VR	FC
168.	Notocrypta curvifascia (C. & R. Felder, 1862)	Restricted Demon	A & F	R	VC
169.	Parnara guttata (Bremer & Grey, 1852)	Straight Swift	A & F	R	VC
170.	Potanthus pseudomaesa (Moore, 1881)	Indian Dart	F	R	VC
171.	Potanthus trachala tytleri Evans, 1914	Detached Dart	A	R	NE
172.	Pseudocoladenia dan (Fabricius, 1787)	Fulvous Pied Flat	F	R	С
173.	Sarangesa dasahara (Moore, 1866)	Common Small Flat	A & F	FC	c
174.	Sebastonyma dolopia (Hewitson, 1868)	Tufted Ace	F	R	FC
175.	Spialia galba (Fabricius, 1793)	Indian Skipper	A	FC	C
176.	Tagiades litigiosa Moschler, 1878	Water Snow Flat	F	R	c c
170.	Tagiades menaka (Moore, 1866)	Spotted Snow Flat	F	R	c
177.	Telicota bambusae Moore, 1878	Dark Palm Dart	A	R	c c
178.	Telicota colon Fabricius, 1775	Pale Palm Dart	F	R	FC
1/3.				n n	

VC—Very Common | FC—Fairly Common | LC—Locally Common | C—Common | R—Rare | VR—Very Rare | NE—Not Evaluated | F—Forest | A—Agriculture land | S—Settlement area

do.

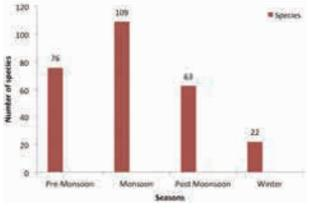
Habitat types	Species richness	Species abundance	Species evenness	Shannon-Wiener diversity index
Forest	147	1,199	0.89	4.47
Agriculture land	100	849	0.90	4.16
Settlement	39	274	0.89	3.28

#### Table 3. Species richness, abundance, evenness, and diversity indices for each butterfly family.

	Family name	Species richness	Species abundance	Species evenness	Shannon-Wiener Diversity index
1.	Papilionidae	16	237	0.89	2.48
2.	Pieridae	23	587	0.76	2.37
3.	Lycaenidae	42	405	0.74	2.77
4.	Roidinidae	6	25	0.73	1.32
5.	Nymphalidae	67	911	0.90	3.79
6.	Hesperiidae	25	157	0.90	2.93
Total		180	2,322	0.86	4.48

Blackvein Sergeant *Athyma ranga*, Danaid Eggfly *Hypolimnas misippus*, Gaudy Baron *Euthalia lubentina*, Leopard Lacewing *Cethosia cyane*, Common Awl *Hasora badra*, and Pygmy Scrub Hopper *Aeromachus pygmaeus* are rare for Nepal (Smith 2011; Smith et al. 2016). Also, 62 species (34 %) are common, 57 species (32 %) are very common, 33 species (18 %) are fairly common, three species (3 %) are locally common for Nepal, and 12 species (6 %) are not evaluated (Smith 2011; Smith et al. 2016) (Table 1; Figure 5). On behalf of the local status of recorded butterflies, 12 species (7 %) were found to be very rare, followed by rare 96 species (53 %), fairly common 65 species (36 %), common 3 species (2 %), and very common four species (2 %) in the study area (Table 1; Figure 6).

Nymphalidae represented the highest Shannon-Wiener diversity index (H= 3.79, 67 species) which means high species diversity, followed by Hesperiidae (H= 2.93), Lycaenidae (H= 2.77), Papilionidae (H= 2.48), Pieridae (H= 2.37), and Riodinidae (H= 1.32). The highest species abundance was shown by Pieridae (587 individulals), followed by Satyridae (466 individuals), Nymphalidae (911 individuals), Lycaenidae (405 individuals), Papilionidae (237 individuals), Hesperiidae (157 individuals), and Riodinidae (25 individuals). Single individuals of Common Birdwing *Troides Helena*, Himalayan Spot Puffin *Appias lalage lalage*, Blue Emperial *Ticherra acte*, Chocolate Royal *Remelena jangala*, Common Acacia Blue *Surendra quercetrum*, Autumn Leaf *Doleschallia bisaltide*, Danaid Eggfly





*Hypolimnas misippus,* Chocolate Demon *Ancistroides nigrita,* Common Red-eye *Matapa aria,* Himalayan Spotted Flat *Celaenorrhinus munda,* Sikkim Palm Redeye *Erionota torus,* and Tawny Rajah *Charaxes bernardus* were recorded in forest habitat.

The Shannon-Wiener diversity index for forest was 4.47, which represented the high species diversity, may be due to high plant diversity (Bair & Launar 1997; Paddhye et al. 2006). The highest species richness was observed in monsoon season, which might be due to high rainfall and humidity that results in high plant diversity (Bhusal & Khanal 2008; Acharya & Vijayan 2015).

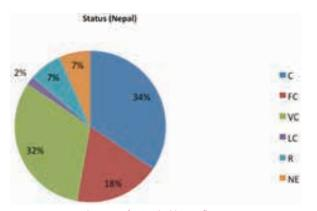


Figure 5. National status of recorded butterflies.

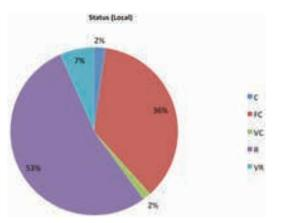


Figure 6. Local status of recorded butterflies.

### CONCLUSION

The present study provided a species diversity assessment of butterflies in the study area. Regular monitoring and study would be needed to update the butterfly species checklist in this area. No butterfly conservation activities were performed in the study area. Hence, effective conservation policies and activities should be employed by local government to preserve this high butterfly diversity.

### REFERENCES

- Acharya, B.K. & L. Vijayan (2015). Butterfly diversity along the elevation gradient of eastern Himalaya, India. *Ecological Research* 30(5): 909–919. https://doi.org/10.1007/s11284-015-1292-0
- Bhusal, D.R. & B. Khanal (2008). Seasonal and altitudinal diversity of butterflies in eastern Siwalik of Nepal. *Journal of Natural History Museum* 23: 82–87. https://doi.org/10.3126/jnhm.v23i0.1843
- Blair, R.B. & A.E. Launer (1997). Butterfly diversity and human land use: Species assemblages along an urban grandient. *Biological Conservation* 80(1): 113–125. https://doi.org/10.1016/S0006-3207(96)00056-0
- Khanal, B. (2006). The Late Season Butterflies of Koshi Tappu Wildlife Reserve, eastern Nepal. Our Nature 4(1): 42–47. https://doi. org/10.3126/on.v4i1.501
- Khanal, B. (2008). Diversity and status of butterflies in lowland districts of west Nepal. *Journal of Natural History Museum* 23: 92–97. https://doi.org/10.3126/jnhm.v23i0.1846
- Kehimkar, I. (2016). Butterflies of India. Bombay Natural History Society, Mumbai, 516pp.
- Padhye, A.D., N. Dahanukar, M. Paingankar, M. Deshpande & D. Deshpandev (2006). Season and landscape wise distribution of butterflies in Tamhini, northern Western Ghats, India. *Zoos' Print Journal* 21(3): 2175–2181. https://doi.org/10.11609/JoTT. ZPJ.1142.2175-81
- Parmesan, C., N. Ryrholm, C. Stefanescu, J.K. Hill, C.D. Thomas, H. Descimon & W.J. Tennent (1999). Poleward shifts in geographical ranges of butterfly species associated with regional warming. *Nature* 399(6736): 579–583. https://doi.org/10.1038/21181
- Pollard, E. (1977). A method for assessing changes in the abundance of butterflies. *Biological Conservation* 12(2): 115–134. https://doi. org/10.1016/0006-3207(77)90065-9
- Sawchik, J., M. Dufrene & P. Lebrun (2005). Distribution patterns and indicator species of butterfly assemblages of wet meadows in southern Belgium. *Belgian Journal of Zoology* 135(1): 43–52.
- Smith, C. (Eds.) (1994). Butterflies of Nepal (Central Himalaya). Tecpress Service LP, Bangkok, 367pp.
- Smith, C. (2006). Illustrated Checklist of Nepal's Butterflies. Craftsman Press, Bangkok, 129pp.
- Smith, C. (2011). Butterflies of Nepal in Natural Environment. Himalayan Map House (P.) Ltd. Basantapur, Kathmandu, Nepal, 144pp.
- Smith C., L. Sherpa & N. Shristi (2016). Butterflies of Begnas and Rupa Watershed Area, Pokhara, Nepal. LI-BIRD, 174pp.
- Tiple, A.D. (2011). Butterflies of Vidarbha region, Maharashtra State, central India. *Journal of Threatened Taxa* 3(1): 1469–1477. https:// doi.org/10.11609/JoTT.o2397.1469-77
- Tiple, A.D., A.M. Khurad & R.L. Dennis (2007). Butterfly diversity in relation to a human-impact gradient on an Indian university campus. Nota Lepidopterologica 30(1): 179.
- Tiple, A.D., V.P. Deshmukh & R.L. Dennis (2005). Factors influencing nectar plant resource visits by butterflies on a university campus: implications for conservation. *Nota Lepidopterologica* 28(3/4): 213–224.

100

10




Image 1–17. 1—Common Emigrant © K Neupane | 2—Common Bluebottle © K Neupane | 3—Common Peacock © K Neupane | 4—Spangle © MS Miya | 5—Common Yellow Swallowtail © K Neupane | 6— Common Mormon © MS Miya | 7—Mottled Emigrant © MS Miya | 8—Common Gull © K Neupane | 9—Common Brimstone © K Neupane | 10—Yellow Helen © K Neupane | 11—Common Mime © MS Miya | 12—Tailed Jay © K Neupane | 13—Lime Swallowtail © MS Miya | 14—Blue Peacock © K Neupane | 15—Bath White © MS Miya | 16—Red Helen © K Neupane | 17—Great Orange Tip © K Neupane.



Image 18–33. 18—Red-spot Jezebel © K Neupane | 19—Birdwing © K Neupane | 20—Paris Peacock © K Neupane | 21—Great Mormon © K Neupane | 22—Common Grass Yellow © K Neupane | 23— Lemon Emigrant © MS Miya | 24—Tree Yellow © MS Miya | 25—Himalayan Spot Puffin © K Neupane | 26—Red-base Jezebel | 27—Painted Jezebel © K Neupane | 28—Small Grass Yellow © MS Miya | 29—Red-breast Jezebel © K Neupane | 30—Spotless Grass Yellow © MS Miya | 31—Three-spot Grass Yellow © MS Miya | 32—Yellow Orange Tip © MS Miya | 33—Dark Clouded Yellow © MS Miya.



Image 34–51. 34—Angled Sunbeam © K Neupane | 35—Indian Cabbage White © K Neupane | 36—Blue Imperial © K Neupane | 37—Lesser Gull © MS Miya | 38—Chocolate Albatross © K Neupane | 39— Centaur Oakblue © MS Miya | 40—Bright Sunbeam © MS Miya | 41—Common Acacia Blue © K Neupane | 42—Chocolate Royal © K Neupane | 43—Common Cerulean © MS Miya | 44—Common Line Blue © MS Miya | 45—Common Hedge Blue © K Neupane | 46—Common Gem © K Neupane | 47—Club Silverline © MS Miya | 48—Common Flash © K Neupane | 49—Common Tinsel © K Neupane | 50—Copper Flash © K Neupane | 51—Common Pierrot © K Neupane.

107.7



Image 52–71. 52—Forest Pierrot © K Neupane | 53—Dark Cerulean © MS Miya | 54—Fluffy Tit © K Neupane | 55—Forget-me-not Blue © K Neupane | 56—Gram Blue © K Neupane | 57—Green Oakblue © K Neupane | 58—Hewitson's Oakblue © K Neupane | 59—Hooked Oakblue © K Neupane | 60—Indian Cupid © K Neupane | 61—Dark Grass Blue © MS Miya | 62—Indian Purple Sapphire © K Neupane | 63—Pale Grass Blue © MS Miya | 64—Pea Blue © K Neupane | 65—Long-banded Silverline © K Neupane | 66—Orchid Tit © K Neupane | 67—Malayan © K Neupane | 68—Lesser Grass Blue © K Neupane | 69—Pale Hedge Blue © K Neupane | 70—Purple Sapphire © K Neupane | 71—Plain Hedge Blue © K Neupane.

(Ö)



Image 72–90. 72—Sorrel Sapphire © K Neupane | 73—Shot Flash © K Neupane | 74—Slate Flash © K Neupane | 75—Tailless Line Blue © K Neupane | 76—White-banded Hedge Blue © K Neupane | 77—Yamfly © MS Miya | 78—Punchinello © K Neupane | 79—Silverstreak Blue © K Neupane | 80—Plum Judy © K Neupane | 81—Blue Admiral © K Neupane | 82—Autumn Leaf © K Neupane | 83—Tailed Judy © K Neupane | 84—Blackvein Sergeant © K Neupane | 85—Blue Glassy Tiger © MS Miya | 86—Orange Punch © K Neupane | 87—Tailed Punch © K Neupane | 88—Dark Judy © K Neupane | 89—Blue-tail Jester © K Neupane | 90—Circe © MS Miya.

**0**79



Image 91–109. 91—Common Nawab © K Neupane | 92—Grey Count © K Neupane | 93—Striped Blue Crow © K Neupane | 94—Blue Pansy © K Neupane | 95—Color Sergeant © K Neupane | 96—Common Sailer © MS Miya | 97—Common Sergeant © MS Miya | 98—Common Earl © K Neupane | 99—Common Baron © MS Miya | 100—Common Duffer © K Neupane | 101—Common Lascar © K Neupane | 102—Common Tiger © K Neupane | 103—Common Maplet © K Neupane | 104—Chocolate Pansy © K Neupane | 105—Common Map © K Neupane | 106—Creamy Sailer © K Neupane | 107—Spotted Jester © K Neupane | 108—Common Indian Crow © K Neupane | 109—Common Leopard © MS Miya.

I 👘 T T

Neupane & Miya



Image 110–127. 110—Great Eggfly © K Neupane | 111—Danaid Eggfly © K Neupane | 112—Eastern Courtier © K Neupane | 113—Indian Fritillary © MS Miya | 114—Tawny Rajah © K Neupane | 115—Leopard Lacewing © K Neupane | 116—Dark Blue Tiger © K Neupane | 117— Glassy Tiger © K Neupane | 118—Red Lacewing © K Neupane | 119—Lemon Pansy © K Neupane | 120—Large Silverstripe © K Neupane | 121—Peacock Pansy © MS Miya | 122—Gaudy Baron © K Neupane | 123—Orange Oakleaf © MS Miya | 124—Plain Tiger © K Neupane | 125—Indian Red Admiral © MS Miya | 126—Common Jester © MS Miya | 127—Indian Tortoiseshell © K Neupane.



Image 128–146. 128—Spotted Palmfly © MS Miya | 129—Popinjay © MS Miya | 130—Plain Sailer © K Neupane | 131—Grey Pansy © K Neupane | 132—Painted Lady © MS Miya | 133—Vagrant © K Neupane | 134— Sergeant Major © K Neupane | 135—Tawny Coster © K Neupane | 136—Staff Sergeant © K Neupane | 137—Rustic © K Neupane | 138—Common Five-ring © MS Miya | 139—Common Red Forester © K Neupane | 140— Common Bushbrown © K Neupane | 141—Dark Evening Brown © K Neupane | 142—Angled Red Forester © K Neupane | 143—Bamboo Treebrown © K Neupane | 144—Jungle Brown © MS Miya | 145— Common Evening Brown © K Neupane | 146—Banded Treebrown © K Neupane.

0



Image 147–164. 147–Common Four-ring © K Neupane | 148–Lilacine Bushbrown © MS Miya | 149– White-line Bushbrown © MS Miya | 150–Newari Three-ring © K Neupane | 151– Longbrand Bushbrown © K Neupane | 152–Sikkim Palm Red-eye © K Neupane | 153– Common Awl © K Neupane | 154–Common Ace © K Neupane | 155–Chocolate Demon © K Neupane | 156–Orange Awlet © K Neupane | 157–Orange Awlet © K Neupane | 158–Chestnut Bob © K Neupane | 159–Fulvous Pied Flat © K Neupane | 160–Bevan's Swift © K Neupane | 161–Detached Dart © K Neupane | 162–Grass Demon © K Neupane | 163– Himalayan Spotted Flat © K Neupane | 164–Common Red-eye © K Neupane.

18844

Neupane & Miya



Journal of Threatened Taxa | www.threatenedtaxa.org | 26 June 2021 | 13(7): 18846–18852 ISSN 0974-7907 (Online) | ISSN 0974-7893 (Print) https://doi.org/10.11609/jott.6438.13.7.18846-18852

#6438 | Received 18 July 2020 | Final received 24 January 2021 | Finally accepted 15 June 2021

# New records and distribution extension of *Nassarius persicus* (Martens, 1874) and *N. tadjallii* Moolenbeek, 2007 (Mollusca: Gastropoda: Nassariidae) to India

### Sayali Nerurkar<sup>1</sup> 8 Deepak Apte<sup>2</sup>

<sup>1</sup>Bombay Natural History Society, Hornbill House, Opp. Lion Gate, Dr. Sálim Ali Chowk, Shaheed Bhagat Singh Road, Mumbai, Maharashtra 400001, India.

<sup>2</sup> Srushti Conservation Foundation, Flat no 104, Hissa 8, Soba Garden Saffron, C Pune Cit Mahatma Society Pune, Maharashtra 411038, India. <sup>1</sup> sayali.mavalankar@gmail.com (corresponding author), <sup>2</sup> spiderconch@gmail.com

**Abstract:** We report new findings of live specimens of *Nassarius persicus* (Martens, 1874) and *N. tadjallii* Moolenbeek, 2007, extending their range to the Gulf of Kachchh, Gujarat, India. The known distribution of both species was limited: *N. persicus* was distributed in the Persian Gulf, Gulf of Oman, and Karachi in Pakistan; *N. tadjallii* was reported from the Persian Gulf and the Gulf of Oman. We also provide comprehensive taxonomic descriptions of both species, along with additional morphological and ecological information.

Keywords: Intertidal mudflats, new records, Gujarat, Gulf of Kachchh Marine Sanctuary

Abbreviations: BNHS—Bombay Natural History Society, Mumbai, India | MNHN—Muséum national d'Histoire naturelle, Paris, France | WoRMS—World Register of Marine Species.

Editor: A. Biju Kumar, University of Kerala, Thiruvananthapuram, India.

Date of publication: 26 June 2021 (online & print)

**OPEN ACCESS** 

O.

Citation: Nerurkar, S. & D. Apte (2021). New records and distribution extension of *Nassarius persicus* (Martens, 1874) and *N. tadjallii* Moolenbeek, 2007 (Mollusca: Gastropoda: Nassariidae) to India. *Journal of Threatened Taxa* 13(7): 18846–18852. https://doi.org/10.11609/jott.6438.13.7.18846-18852

**Copyright:** © Nerurkar & Apte 2021. Creative Commons Attribution 4.0 International License. JoTT allows unrestricted use, reproduction, and distribution of this article in any medium by providing adequate credit to the author(s) and the source of publication.

Funding: Bombay Natural History Society, Mumbai.

Competing interests: The authors declare no competing interests.

Author details: SAYALI NERURKAR is pursuing her doctoral work on taxonomy and phylogeny of family Nassariidae from India in Bombay Natural History Society, Mumbai. DR. DEEPAK APTE is the Executive Director, Srushti Conservation Foundation and is specialized in molluscan taxonomy, biodiversity and Marine Ecology.

Author contributions: DA and SN carried out field work in Gulf of Kutchch, Gujarat. SN identified the species and prepared the manuscript. DA assisted in the preparation of the manuscript and provided photographs of live animals.

Acknowledgements: We are grateful to Mr. Shinde, Technical Expert, Physics Department, Savitribai Phule University, Pune for his assistance in Scanning Electron Micrography of radula of both the species. We thank support through All India Co-ordinated Project on Taxonomy, Ministry of Environment, Forest and Climate Change, Government of India for the work. Special thanks to Dr. J.R. Bhatt, Advisor, Ministry of Environment, Forest and Climate Change, Government of India. We also thank Gujarat State Biodiversity Board, Government of Gujarat for granting necessary permissions.



### INTRODUCTION

Nassarius Duméril, 1805 (Gastropoda: Nassariidae) is the most diverse genus within the subfamily Nassariinae and limited to the Indo-West Pacific (Galindo et al. 2016; Dekker et al. 2016). Information on the members of this genus from the Indian subcontinent, a major ecoregion of the Western Indo-Pacific, however, is scarce (Nerurkar et al. 2020). In this paper, for the first time, we report the occurrence of many living specimens of *Nassarius persicus* (Martens, 1874) and *Nassarius tadjallii* Moolenbeek, 2007 from the intertidal reef associated mud-flats of the Gulf of Kachchh, Gujarat, India. We also provide a complete taxonomic description for both species, along with additional information about morphological characters which are previously unknown (radula and operculum) for further reference.

Nassarius persicus was earlier reported from the Persian Gulf and the Gulf of Oman, a single record from Aden, Yemen, should be confirmed as it is out of the expected range for this species. This species is also found in Karachi, Pakistan (Cernohorsky 1984). This species is a conspicuous member of the intertidal reef community within the Gulf of Kachchh, Gujarat; however, it was misidentified as *N. arcularia plicatus* (Röding, 1798) (Ghosh 2008: pl. 1, figs. 5–6) and *N. olivaceus* (Bruguière, 1789) (Dave & Mankodi 2008: fig. 1) previously. 000

*Nassarius tadjallii* is currently known only from the Persian Gulf and the Gulf of Oman. This species is very similar to *N. marmoreus* (A. Adams, 1852), *N. javanus* (Schepman, 1891), and *N. thachorum* Dekker et al., 2016.

### MATERIALS AND METHODS

**Taxon sampling:** Specimens of both species were found and handpicked at low tide during the present study, intertidally, up to 1 m depth, at different localities in the district Devbhumi Dwarka, Gujarat, India. Live animals were photographed in the field before collection (IMAGE 1). Animals were preserved in 96–98% ethanol and voucher specimens are housed in the museum of Bombay Natural History Society (BNHS).

**Morphological analyses for primary identification:** A stereomicroscope (Carl Zeiss ZEISS Stemi 2000C, Germany) was used to observe shell and operculum morphology for each specimen included in the study. A digital vernier (accurate to 0.1 mm) was used for shell measurements. Shells were photographed using SX520 HS Canon digital single-lens reflex camera. For SEM imaging, radulae were mounted on carbon conducting tape and sputter coated with Au-Pd. The scanning electron microscope (SEM) images of radulae were

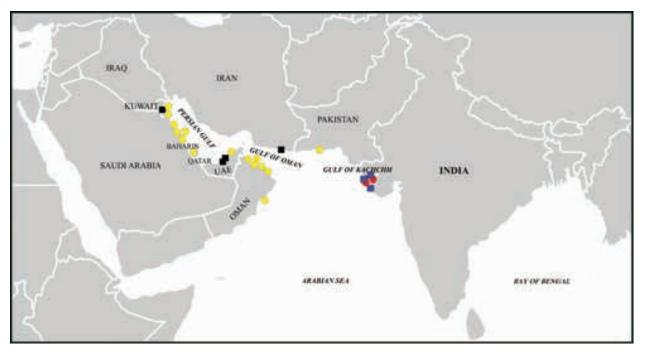


Figure 1. Geographical distribution of *Nassarius persicus* and *Nassarius tadjallii*. Symbols indicate following: Change the colour Yellow (•), known localities of *Nassarius persicus*; Red dot (•), its new localities from India. Black squares (¾), known localities of *Nassarius tadjallii*; blue squares (¾), its new localities from India.

**0**99

obtained on JEOL JSM 6360A (JEOL, Japan) operating at 10 kV. The materials were confirmed following descriptions provided by Cernohorsky (1984), Bosch et al. (1995), & Moolenbeek (2007) and species names are updated from the (WoRMS) website (Molluscabase Eds. 2021).

## RESULTS

### **Systematics**

# Family Nassariidae Iredale, 1916 (1835) Subfamily Nassariinae Iredale, 1916 (1835) Genus *Nassarius* Duméril, 1805

Type species: *Buccinum arcularia* Linnaeus, 1758 (by subsequent monotypy; Froriep, 1806).

# Nassarius persicus (Martens, 1874) (Images: 1A; 2A–B, E–G & I) Vernacular name: Persian Nassa. Type locality: Persian Gulf.

1874.	Nassa persica v. Martens, Novit. Conch. Suppl. 5: 94, pl. 5, fig. 47.
1984.	Nassarius (Plicarcularia) persicus (v. Martens, 1874) — Cernohorsky, Bull. Auckland. Inst. Mus. 14: p. 71, pl. 5, figs. 3–6.
2008.	Nassarius arcularia plicatus (Röding, 1798) —Ghosh: pl. 1, figs 5–6.
2008.	Nassarius olivaceus (Bruguière, 1789) — Dave & Mankodi: fig. 1.

**Examined material:** Holotype: Catalogue number 69524 (specimen in Zoological Museum, Humboldt University, Berlin) (image examined from Cernohorsky, 1984: pl. 5, Image 2).

Other material: BNHS NASSA 303, 1 ex., adult, 1.iv.2014, Poshitra, Devbhumi Dwarka, Gujarat, India, 22.403N, 69.201E, coll. Deepak Apte, shell length 21.0 mm, shell width 13.1 mm. BNHS NASSA 304 (Figs. 2A-B), 1 ex., adult, 1.iv.2014, Poshitra, Devbhumi Dwarka, Gujarat, India, 22.403N, 69.201E, coll. Deepak Apte, shell height 21.6 mm, shell width 13.5 mm. BNHS NASSA 305, 1 ex., adult, 1.iv.2014, Poshitra, Devbhumi Dwarka, Gujarat, India, 22°24'12.9"N, 69°12'05.8"E, coll. Deepak Apte, shell height 23.0 mm, shell width 14.4 mm. BNHS NASSA 325, 1 ex., adult, 15.i.2015, Narara, Devbhumi Dwarka, Gujarat, India, 22.469N, 69.722E, coll. Sayali Nerurkar, shell height 22.3 mm, shell width 13.3 mm. BNHS NASSA 326, 1 ex., adult, 15.i.2015, Narara, Devbhumi Dwarka, Gujarat, India, 22.469N, 69.722E, coll. Sayali Nerurkar, shell height 22.2 mm, shell width 14.3 mm. BNHS NASSA 304 was used for dissecting radula and studying other morphological characters.

### Diagnosis

Shell: Shell up to 23 mm in length (20.8 mm in holotype), elongate-ovate, with high, conical spire (Figs. 2A-B); very thin periostracum clearly visible in the live animal. Protoconch of three glassy-white whorls (Figs. 2E-F). Teleoconch of 6.5-7.25 weakly convex whorls, sculptured with strong axial ribs. Axial ribs are angulate and weakly constricted by a sharp, subsutural spiral line, to form weak nodes at the suture (same as that of holotype); ribs numbering from 12-14 on the penultimate and 12-19 on the body whorl, ribs becoming moderately obsolete in the center of the body whorl; only body whorl sculptured with very weak spiral striae, 3-4 basal spiral threads more prominent, siphonal fasciole with cords. Colour of shell is yellowish to olive green in live animals while dry shells look strawyellow or pale grey. A creamy, pale colored spiral band is clearly visible on the shell with a nebulous darker band in the background of dorsal side of body whorl. The body whorl ends with four to five shallow axial ribs followed by a strong varix. Colour of varix is same as that of the shell. Aperture white, ovate, narrow, with 3 brown bands interiorly; outer lip thickened, edge slightly turned backwards; interior of outer lip with 7-8 lirate denticles (same as that of holotype). Columella heavily calloused, white, columellar shield large and extending up to body whorl suture; columella plicate with one strong plication at the base and 5-8 small folds. Anterior or siphonal canal short, distinct, wide and marked with 4-5 oblique basal cords. Posterior or anal canal distinct, deep, "U" shaped and marked by an intense posterior columellar ridge.

**Operculum (Image 2G):** Operculum corneous, yellowish to light brown in colour, serrate at the margins. Roughly trapezoidal in shape with curved bases, simple, flattened with terminal basal nucleus which is slightly turned to left. Information on operculum of holotype is not available.

**Radula (Image 2K):** Approximately, 62–70 rows of teeth, rachidian teeth with concave crescentic base, cutting edge is fringed with 11 or 12 sharp pointed, conical denticles with symmetrical arrangement. Corners of rachidian plate wide and smooth. Accessory intermediate lateral plates present in between each rachidian tooth and left lateral and right lateral tooth, respectively. Lateral teeth with two arched, narrow, elongated and pointed hook-like cusps, basal cusp is shorter than the upper cusp; the inner cutting edge of the basal cusp (between the two cusps) is finely serrate. The outer edge of the basal cusp (below the basal spur) is serrate with small five to six sharp, pointed denticles.

#### Nerurkar & Apte



Image 1. A—Dorsal view of living animal of Nassarius persicus (Martens, 1874) from Poshitra, Gujarat, India, BNHS NASSA 304 | B—Dorsal view of living animal of N. tadjallii Moolenbeek, 2007 from Shivrajpur, Gujarat, India, BNHS NASSA 340. © Deepak Apte.

Basal spur is somewhat flat with a small bump.

Distribution (Figure 1): Saudi Arabia, Persian Gulf: Al Khobar; Ain-as-saih near Al Khobar; Ras Mishab; Tarut Bay; Saihat; Dammam. Bahrain: Al Manamah; Zallag, Sheiks beach. KUWAIT: Failakah I.; Injifa shore; Kuwait Bay. United Arab Emirates: Trucial Coast, Sharjah. Oman: Mina al Fahal; Masirah I.; 18 km south-east of Muscat (mangrove/muddy flats); Marsis, Masirah I.; 2 km north of Sur Masirah, Masirah I.; Sur Masirah beach, Masirah I.; Dawwah beach, Masirah I.; southeastern end of Bar Al Hikman Peninsula; Al Sawadi Resort, Muscat; Muscat; As Seeb, 3 miles offshore (40 m depth); Bandar Jissah. Pakistan: Karachi. (GBIF Occurrences https://www.gbif. org/species/10492859; Cernohorsky 1984; Bosch et al. 1995; DuPont & Al-Tamimi 2002; Feulner & Hornby 2006; Al-Yamani et al. 2012; Asgari et al. 2012; El-Sorogy 2016; Grizzle et al. 2018; Al-Kandari et al. 2020; Yekta & Dekker 2021).

### Localities within India: Previously none.

**New localities within India (Figure 1):** Narara and Poshitra, both localities in the Gulf of Kachchh, district Devbhumi Dwarka, Gujarat.

**Habitat:** Intertidal, up to 1 m depth, within degraded reef-flat with coral sand and silt.

**Remarks:** *Nassarius persicus* occur abundantly in its habitat and observed to be a dominant member of the intertidal fauna in intertidal reef-flats of Poshitra, Gujarat. It is a new record for India and a valuable addition to the fauna of Gulf of Kachchh Marine Sanctuary, Gujarat. Formerly, this species was misidentified (Ghosh 2008; Dave & Mankodi 2008), but a thorough investigation of its morphological characters clarifies its correct identity. The shell of *N. persicus* is similar to the western Indian Ocean species *N. arcularia plicatus* (Röding, 1798) in having large shield like columellar callous extending up to the penultimate whorl, creamy-yellow to pale grey colour of shells, a narrow brown band or dark brown

spots or a nebulous darker band between sutural coronations of shells of both the species. But *N. persicus* can be easily distinguished from *N. arcularia plicatus* in having a slender shell with high spire, *N. arcularia plicatus* has a globous shell with moderate spire and spiral sculpture. Misidentification of *N. persicus* as *N. olivaceus* could be only due to the 'olive green' colour of the shell in live condition, else not any morphological similarity exists between these two species.

# Nassarius tadjallii Moolenbeek, 2007 (Images 1B; 2C–D, H–J & L) Vernacular name: Tadjalli's Nassa.

2007. Nassarius tadjallii Moolenbeek: 94, pl. 5, fig. 47.

**Type locality:** Ras al Batin, Abu Dhabi, United Arab Emirates.

**Examined material:** Holotype: ZMA.MOLL.139465, adult, i.1997, Ras al Batin, Abu Dhabi, United Arab Emirates, in breakwaters, 3m, coll. P. Micali (images examined from Moolenbeek, 2007: p. 58, figs. 1, 2) (specimen in Naturalis Biodiversity Center, Leiden, Netherlands). NMR56145, 1 ex., adult, Al Bide, Kuwait, in sand at low tide, 14.iv.1982, coll. J.G.B. Nieuwenhuis (image examined from https://www.nmrpics.nl/Nassariidae\_new/album/slides/Nassarius%20 marmoreus.html (specimen in the Natural History Museum, Rotterdam).

**Other material:** BNHS NASSA 323, 1 ex., adult, 15.i.2015, Narara, Devbhumi Dwarka, Gujarat, India, 22.469N, 69.722E, coll. Sayali Nerurkar, shell length 24.4 mm, shell width 12.2 mm. BNHS NASSA 324 (Figs. 2C–D), 1 ex., adult, 15.i.2015, Narara, Devbhumi Dwarka, Gujarat, India, 22.469N, 69.722E, coll. Sayali Nerurkar, shell length 24.0 mm, shell width 13.0 mm. BNHS NASSA 340 (Image 1B), 1 ex., adult, 17.i.2015, Shivrajpur, Devbhumi Dwarka, Gujarat, India, 22.345N, 68.949E,

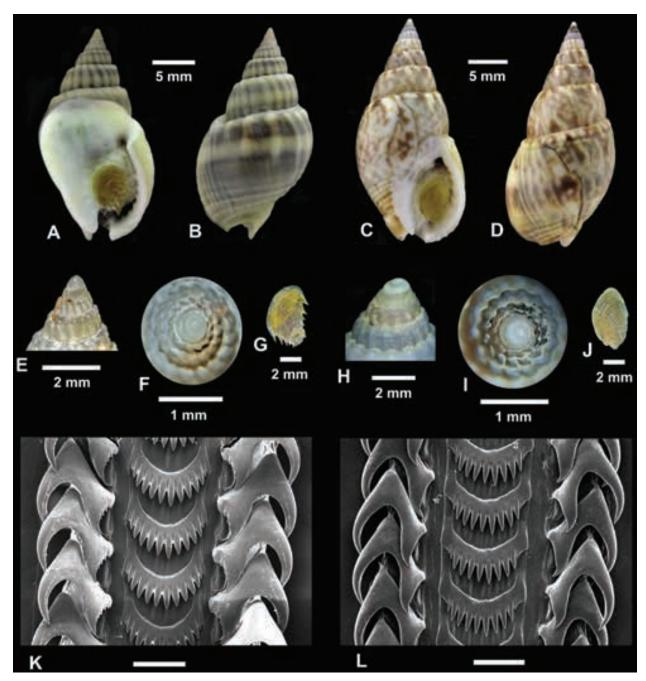


Image 2. *Nassarius persicus* (Martens, 1874), BNHS NASSA 304. A–B—Shell, height 21.6mm, width 13.5mm | E–F–apex | G–operculum | K–radula (scale= 100µm). *Nassarius tadjallii* Moolenbeek, 2007, BNHS NASSA 324: A-B–Shell | C-D–Shell, height 24.0mm, width 13.0mm | H-I–apex | J–operculum | L–radula (scale= 100µm). © Sayali Nerurkar.

coll. Deepak Apte, shell height 26.4 mm, shell width 13.9 mm. BNHS NASSA 348, 1 ex., adult, 18.i.2015, Poshitra, Devbhumi Dwarka, Gujarat, India, 22.403N, 69.201E, coll. Deepak Apte, shell height 28.4 mm, shell width 14.2 mm. BNHS NASSA 324 was used for dissecting the radula and studying other morphological characters.

### Diagnosis

**Shell:** Shell up to 28.4 mm in length (25.4 mm in holotype), elongate-ovate, conical with high spire and less convex whorls (Figs. 2C–D); periostracum was thin, fibrous, brownish (thin, fibrous, brownish periostracum present in holotype). Protoconch of 2.5 white whorls approximately (Figs. 2H–I). Teleoconch of 6.25 to 6.50 whorls, of which first three axially ribbed and with 4–6

#### New records and distribution extension of two Nassarius species

spiral grooves gradually disappearing; remaining whorls smooth with only one, rather strong sub-sutural groove. Suture prominently channeled. Between the suture and the sub-sutural groove, the area is slightly nodulose and consists of alternate creamy white and dark brown dots. Shell colour is white or cream in the background with light and dark brown patterned patches. These patches are arranged in two light and three dark alternate bands, visible on the body whorl (shell colour in holotype is light brown, with darker brown patches). This banding pattern is not mentioned in the original description. The body whorl ends with three to four minor axial ridges followed by a strong varix. Varix is creamy white in colour and bears three distinct brown patches as extensions of the three dark patterned bands of the body whorl (Varix orange brown in holotype. This brownish hue caused by its intact periostracum). Aperture whitish, ovate, moderately wide, interior of outer lip with about nine lirate denticles. Columella plicate with two or three fine folds. Columellar callus thin, smooth, white, spreading slightly on body whorl and extending outwards at siphonal canal forming anterior ridge. Anterior or siphonal canal short, distinct, wide and marked with five spiral grooves or basal cords which ends as five denticles on outer lip. Posterior or anal canal distinct, moderately deep and marked by a strong posterior columellar ridge and a strong denticle on the top of the outer lip. Parietal denticle also prominent. Shell of BNHS NASSA 324 has three to four prominent repair scars on penultimate and body whorls.

**Operculum (Image 2J):** Operculum of BNHS NASSA 324 is corneous, yellowish brown in colour. Trapezoidal, elongate, simple, flattened with smooth inner margin, crenate outer margin and terminal nucleus. Information on operculum of holotype is not available.

**Radula (Image 2L):** Radula consists of 62–68 rows of teeth; rachidian teeth with concave crescentic base and cutting edge fringed with 9–11 sharp, pointed, conical denticles in symmetrical arrangement; corners of rachidian plate wide and smooth; accessory intermediate lateral plates present in between each rachidian tooth and left lateral and right lateral tooth, respectively. Lateral teeth with two arched, narrow, elongated and pointed hook-like cusps, the basal cusp being shorter than the upper cusp; the inner cutting edge of the lateral teeth (between the two cusps) is smooth. The outer edge of the basal cusp (below the basal spur) is also smooth. Basal spur is prominent. Information on radula of holotype is not available.

**Distribution (Figure 1):** United Arab Emirates: Ras al Batin, Abu Dhabi; Al Imarat, Abu Dhabi; Dubai. Kuwait:

Al Bide; Bede Circle; Kuwait Towers; Kuwait Bay. Iran: Chahbahar. Oman: not any specific locality given (GBIF Occurrences https://www.gbif.org/species/6502821; Moolenbeek 2007; Al-Yamani et al. 2012; Al-Kandari et al. 2020; Yekta & Dekker 2021).

Localities within India: Previously none.

New localities within India (Figure 1): All three localities namely, Narara, Poshitra from Gulf of Kachchh and Shivrajpur (Arabian Sea), falls under district Devbhumi Dwarka, Gujarat, on northwestern coast of India.

**Habitat:** Intertidal, up to 1 m depth, within degraded reef-flat with coral sand and silt.

**Remarks:** Nassarius tadjallii Moolenbeek, 2007 is a new record for India which extends the distribution eastwards and is an addition to the marine fauna of Gujarat. This species shows morphological similarities and can be confused with *N. marmoreus* (A. Adams, 1852), *N. javanus* (Schepman, 1891) and *N. thachorum* Dekker et al., 2016. *N. marmoreus* from Oman is smaller and much darker in colour compared to *N. tadjallii*. *N. javanus*, which can be found in India (Tamil Nadu), is smaller and has a much more globose body whorl. *N. thachorum* from Vietnam differs from *N. tadjallii* in having a much weaker or lacking subsutural groove, the presence of a ridge consisting of small denticles on the columella, and has a darker colour of the shell (Dekker et al. 2016).

### DISCUSSION

Prior to this work, *Nassarius persicus* and *N. tadjalli* had not been reported from India (Nerurkar et al. 2020) and thus, the present records extend the known range of these species from the Arabian Peninsula to Gujarat, India. Both these species of *Nassarius* currently are found only at Narara, Poshitra (Gulf of Katchchh) and Shivrajpur (Arabian Sea but close to Gulf of Katchchh) and not seen along the rest of the Indian coasts.

Marine fauna changes considerably in the northern part of the Gujarat State, especially in the Gulf of Katchchh. In the north, the fauna is influenced by the Arabian Sea upwelling which appears to have significant influence on the faunal change from Gulf of Katchchh across Mekran and into the Arabian Gulf. But we know little about it as faunal barrier. Williams et al. (2011) while discussing continental ark idea, observed a similar pattern in the case of dispersal of *Lunella coronata* (Gmelin, 1791) morph B along the continental coastline, from Arabian Peninsula to Porbunder, Gujarat, India. Likewise, Tripathy et al. (2013) listed *Congetia chesneyi* (Oliver & Chesneyi, 1994) from Adatara from the Gulf of Katchchh , Gujarat, India which otherwise in is known only from Kuwait area.

### REFERENCES

- Al-Kandari, M., P.G. Oliver, W. Chen, V. Skryabin, M. Raghu, A. Yousif, S. Al-Jazzaf, A. Taqi & A. Alhamad (2020). Diversity and distribution of the intertidal Mollusca of the State of Kuwait, Arabian Gulf. *Regional Studies in Marine Science* 33(100905): 1–19.
- Al-Yamani, F.Y., V. Skryabin, N. Boltachova, N. Revkov, M. Makarov, V. Grintsov & E. Kolesnikova (2012). Illustrated Atlas on the Zoobenthos of Kuwait. Kuwait Institute for Scientific Research, Safat, 401pp.
- Asgari, M., F. Amini-Yekta & S. Izadi (2012). Dominant intertidal crustacean and gastropod species in Qeshm Island, Iran, northern Persian Gulf. *Marine Biodiversity Records* 5: e87.
- Bosch, D., S.P. Dance, R.G. Moolenbeek & P.G. Oliver (1995). Seashells of Eastern Arabia. Motivate Publishing, Dubai, 296pp.
- Cernohorsky, W.O. (1984). Systematics of the family Nassariidae (Mollusca: Gastropoda). Bulletin of Auckland Institute and Museum 14: 1–356.
- Dave, C.S. & P.C. Mankodi (2008). Species specific association of sea anemones. *Current Science* 97(11): 1522.
- Dekker, H., H.H. Kool & L.J. van Gemert (2016). A new species of Nassarius from Vietnam. Basteria 80(4–6): 153–155.
- **Dupont, C. & A.G. Al-Tamimi (2002)**. *Shells of the Qatari Shores*. DuPont & Al-Tamimi, Doha, 176pp.
- El-Sorogy, A., M. Youssef, K. Al-Kahtany & N. Al-Otaiby (2016) Distribution of intertidal molluscs along Tarut Island Coast, Arabian Gulf, Saudi Arabia. *Pakistan Journal of Zoology* 48(3): 611–621.
- Feulner, G.R. & R.J. Hornby (2006). Intertidal molluscs in UAE lagoons. Tribulus 16(2): 17–23.

- Galindo, L.A., N. Puillandre, J. Utge, P. Lozouet & P. Bouchet (2016). The phylogeny and systematics of the Nassariidae revisited (Gastropoda, Buccinoidea). *Molecular Phylogenetics and Evolution* 99: 337–353.
- Ghosh, A. (2008). Studies on Indian Nassariids (Mollusca: Gastropoda) with special reference to the ecology of two species distributed in coastal West Bengal. PhD Thesis. University of Calcutta, ii+213pp.
- Grizzle, R.E., V.M. Bricelj, R.M. Alshihi, K.M. Ward & D.M. Anderson (2018) Marine molluscs in nearshore habitats of the United Arab Emirates: Decadal changes and species of public health significance. *Journal of Coastal Research* 34(5): 1157–1175.
- Martens, E. von (1874). Ueber vorderasiatische Conchylien nach den Sammlungen des Prof. Hausknecht. In: L. Pfeiffer (ed.). Novitates Conchologicae, Series 1, Supplement 5: i–vi, 7-127, pls 1–9. Cassel (Theodor Fischer).
- Molluscabase (ED.) (2021). Molluscabase. *Nassarius* duméril, 1805. accessed through: world register of marine species at: http://www. marinespecies.org/aphia.php?p=taxdetails&id=138235 on 2021. vi.10
- Moolenbeek, R.G. (2007). Nassarius tadjallii, a new nassariid from the Persian Gulf and the Gulf of Oman (Gastropoda: Nassariidae). *Miscellanea Malacologica* 2(4): 57–59.
- Nerurkar, S., L.A. Galindo & D. Apte (2020). Current status of taxonomic knowledge on family Nassariidae Iredale, 1916 (1835) (Mollusca, Gastropoda, Buccinoidea) from India. *Journal of the Bombay Natural History Society* 117: 3–38. https://doi.org/10.17087/jbnhs/2020/ v117/143923
- Tripathy, B., A. Ghosh, P. Paul & K. Mukhopadhyay (2013). Three new records of Bivalvia Nucula consentanea Melvill & Standen, 1907, Congetia chesneyi (Oliver & Chesneyi, 1994) and Periglypta albocancellata (Huber, 2010) from the west coast of India. Records of the Zoological Survey of India 113(2): 137–139.
- Williams, S., D. Apte, T. Ozawa, F. Kaligis & T. Nakano (2011). Speciation and dispersal along continental coastlines and island arcs in the Indo-West Pacific turbinid gastropod genus *Lunella*. *Evolution* 65: 1752–1771. https://doi.org/10.1111/j.1558-5646.2011.01255.x
- Yekta, F.A. & H. Dekker (2021). An updated checklist of marine gastropods of the Persian Gulf and Gulf of Oman. *Zootaxa* 4957(1): 001–071.



Journal of Threatened Taxa | www.threatenedtaxa.org | 26 June 2021 | 13(7): 18853–18867

ISSN 0974-7907 (Online) | ISSN 0974-7893 (Print)

https://doi.org/10.11609/jott.4761.13.7.18853-18867

#4761 | Received 21 November 2019 | Final received 22 March 2021 | Finally accepted 08 April 2021

# Flowering plants of Agumbe region, central Western Ghats, Karnataka, India

# G.S. Adithya Rao<sup>1</sup> & Y.L. Krishnamurthy<sup>2</sup>

<sup>1</sup>Department of Applied Botany, Kuvempu University, Jnanasahyadri, Shankaragatta, Shivamogga, Karnataka 577451, India. <sup>1</sup>adithyaraosri@gmail.com, <sup>2</sup>murthy\_ylk@yahoo.co.in (corresponding author)

Abstract: Agumbe, the Cherrapunji of southern India, is a bastion of rich endemic flora. In the present study of random sampling, a total of 570 species of flowering plants were collected belonging to 370 genera and 105 families, including a few endemic and Red Listed medicinal plants such as *Garcinia gummi-gutta* (L.) Roxb., *Dipterocarpus indicus* Bedd., *Dysoxylum malabaricum* Bedd. ex C.DC., *Elaeocarpus tuberculatus* Roxb., *Hopea canarensis* Hole, *Calophyllum apetalum* Willd., *Adenia hondala* (Gaertn.) W.J.de Wilde, and *Myristica dactyloides* Gaertn. Family Leguminosae contributes the maximum number of species (47 species) followed by Rubiaceae (32 species) and Asteraceae (27 species) and Genera *Ficus* (9 species), *Diospyros* (8 species) and *Syzygium* (7 species) are the dominant genera. Trees (185 species) are the dominant species followed by herbs (162 species), climbers (117 species), shrubs (62 species), grasses and sedges (19 species), epiphytes (15 species) and parasites (10 species).

Keywords: Dipterocarpus, endemic, Red Listed medicinal plants.

#### Editor: Anonymity requested.

Date of publication: 26 June 2021 (online & print)

**OPEN ACCESS** 

.

Citation: G.S.A. Rao & Y.L. Krishnamurthy (2021). Flowering plants of Agumbe region, central Western Ghats, Karnataka, India. *Journal of Threatened Taxa* 13(7): 18853–18867. https://doi.org/10.11609/jott.4761.13.7.18853-18867

**Copyright:** © Rao & Krishnamurthy 2021. Creative Commons Attribution 4.0 International License. JoTT allows unrestricted use, reproduction, and distribution of this article in any medium by providing adequate credit to the author(s) and the source of publication.

Funding: Self-funded.

Competing interests: The authors declare no competing interests.

Author details: G.S. ADITHYA RAO is very much Interested in Plant taxonomy and diversity assessment. Presently working in Karnataka Forest Department as Deputy Range Forest Officer cum Surveyor and working for compiling the Flora of Shivamogga District. Y.L. KRISHNAMURTHY is Professor in Applied Botany and he has expert in Plant Biodiversity - survey, documentation and conservation and fungal endophytes - Enhancement of plant growth by incorporation of beneficial fungi and fungal metabolite profiling, Exploration and characterization of lichens.

Author contributions: GSA - carried out the field work, data collection, identification, photography, data interpretation, manuscript writing. YLK - carried out the field work, guided for data interpretation and manuscript writing.

Acknowledgements: The authors are thankful to Prof. K. Gopalakrishna Bhat, Taxonomic research Centre, Poorna Prajna College, Udupi for their help in the ID conformation. The gratitude extended to Karnataka Forest Department for giving the entry to the study site. Also thankful to Mr. H.U. Abhijit, Mr. H.U. Vishwajith and Mr. Praveena Hosagadde for their support during the research work.



### Rao & Krishnamurthy

# INTRODUCTION

(T)

Taxonomic studies and floristic explorations can provide efficient and convenient information regarding the nomenclature, distribution and ecology, utility of various plants species, and about an ecosystem. It is estimated that the tropical forests harbor about 70% of living organisms of the whole world, of which roughly 20% of the total are confined as exclusively endemic throughout the tropical forests (Myers 1988).

India is one among 18 mega biodiversity nations harboring about 4,381endemic species of flowering plants (Nayar, 1996; Shigwan et al. 2000; Singh et al. 2015). Among 35 global biodiversity hot spots (Mittermeier et al. 2011) identified, India has four; including the Western Ghats, which is the second largest endemic centers in India with 1,273 species (Nayar et al. 2014 a,b).

The Western Ghats is one of the two high diversity humid tropical forest tracks in India. The most outstanding feature of the Western Ghats is the formation of tropical rain forests along the windward side facing the Arabian Sea. The tropical climate complimented by heavy precipitation from the south-west monsoon and favorable edaphic factors create an ideal condition for the luxuriant growth of plant life, which can be seen only in a few parts of the world (Gadgil 1996). The tropical forests have received much attention in recent years because of their species richness, high standing biomass, and greater productivity (Denslow 1987). A rainforest is a dense, wet, and tropical evergreen ecosystem, high in its level of biodiversity. One among the tropical rainforests of the Western Ghats is found in the Agumbe region.

According to the Karnataka State Natural Disaster Monitoring Centre (KSNDMC), Hulikal (442m), located more than 244m below Agumbe (686m) area, has received heavy rainfall (more than 125mm) on an average of 4.6 times a year compared to twice a year in Agumbe during the past decade. The reason for the variation of rainfall in Hulikal is the construction of a reservoir, which has created an anthropogenic impact on the environment and the weather system and that has led to heavy rainfall. There has been a change in the temperature, humidity and soil moisture in Hulikal after the construction of the dam (Prabhu 2011).

Agumbe, the Cherrapunji of the south is famous for its endemic flora and medicinal plants (Sundararaghavan 1970). Hence, the present study was conducted with the intention to report the present status of the flowering plant diversity of this region, as there is no updated account available for this ecologically unique and important region.

### MATERIALS AND METHODS

### Study area

The study area is 568ha of tropical low-land evergreen forest of Agumbe (13.5087°N 75.0959°E) in Shivamogga district of Karnataka, India. Agumbe tropical rain forests are the heart of central Western Ghats with a wide range of species composition and floral distribution. These forests are classified as tropical wet evergreen forests of the Dipterocarpus indicus-Humboldtia brunonis-Poeciloneuron indicum type (Pascal 1988). The mean annual rainfall is 7,620mm (300 inches) and the average temperatures vary between 22.2°C and 23.6°C with an annual average temperature of 23.5°C. Agumbe lies in a hilly, wet region of the Western Ghats with an elevation of 643m (2,250ft), canopy cover of 80-85% and lies in a UNESCO World Heritage Site (UNESCO 2011). According to Champion & Seth's (1968) classification, Agumbe is an area of "southern tropical wet evergreen forests". The Agumbe Medicinal Plants Conservation Area (MPCA) was established in 1999 to protect the important medicinal plants of the region (Figure 1).

### Methods

This study was carried out in all the climatic seasons covering Agumbe and Kundadri MPCA, Agumbe Reserve Forest and a few parts of Someshwara Wildlife Sanctuary between 2016 and 2018. The survey was conducted using random sampling methods (Cochran 1977). Plant specimens were collected and identified by using available regional floras (Saldanha & Nicolson 1976; Yoganarasimhan et al. 1981; Saldanha 1984; Gamble 1998; Ramaswamy et al. 2001; Punekar & Lakshminarasimhan 2011; Bhat 2014). Names and families of the plants were updated using The Plant List (www.theplantlist.org) and Herbarium JCB (Rao et al. 2012 (http://florakarnataka.ces.iisc.ac.in/hjcb2)). The herbarium specimens were deposited in the Herbarium, Department of Applied Botany, Kuvempu University, Shivamogga, Karnataka.

### RESULTS

A total of 570 species of flowering plants belonging to 370 genera and 105 families occur in the present study area. Among all the flowering plants, trees (185

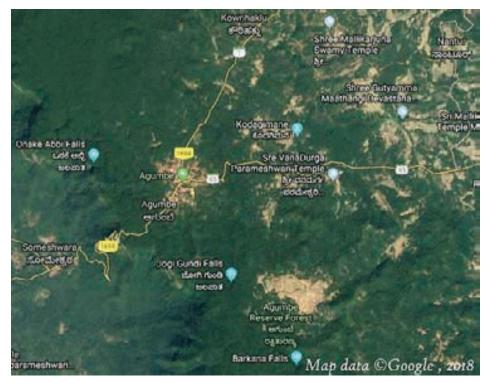


Figure 1. Agumbe region, central Western Ghats.

species) contribute the maximum number followed by herbs (162 species), climbers (117 species), shrubs (62 species), grasses & sedges (19 species), epiphytes (15 species), and parasites (10 species) (Figure 2, Image 1–24). Family Leguminosae (47 species) contributes the maximum number of species followed by Rubiaceae (32 species), Asteraceae (27 species), Acanthaceae (28 species), Apocynaceae (22 species) and so on.

Genus Ficus L., contributing 9 species followed by Diospyros L. with eight species, Syzygium R.Br. ex Gaertn. with seven species, Impatiens L., Solanum L. with six species each. Acacia Mart., Blumea DC., Dendrobium Sw., Garcinia L., Phyllanthus L. Terminalia L. and Senna Mill., with five species each (Figure 3).

Agumbe is the home for numerous endemic plants to the Western Ghats such as *Acronychia pedunculata* (L.) Miq, *Calophyllum apetalum* Willd., *Dipterocarpus indicus* Bedd., *Dysoxylum malabaricum* Bedd. ex C.DC., *Embelia ribes* Burm.f., *Hopea canarensis* Hole, *Garcinia gummi-gutta* (L.) Roxb., *Myristica dactyloides* Gaertn., *Persea macrantha* (Nees) Kosterm., *Syzygium gardneri* Thwaites, and many were conserved in the reserve forests (RF), Someshwara Wildlife Sanctuary (SWS), and MPCAs.

Among 185 trees, Leguminosae (45 species), Moraceae (11 species), and Lauraceae (10 species) members were dominant. Distribution wise the members of Dipterocarpaceae, Leguminosae, Ebenaceae and Moraceae were frequent and wide spread and Arenga wightii, Elaeocarpus tuberculatus, Garcinia gummi-gutta, Knema attenuata, Myristica malabarica, Persea macrantha, Poeciloneuron indicum, and Syzygium gardneri were commonly found in the Agumbe rainforests.

The study revealed the presence of 162 herbaceous species, in which 160 were ground flora. Among them Asteraceae emerged as the dominant family with 27 species followed by Acanthaceae (19 species), Poaceae (17 species), Lamiaceae (11 species), and Leguminosae (11 species). Many of the herbs were used for various medicinal and edible purposes. Some rarely seen plants like *Epipogium roseum*, a saprophytic land orchid, shows its emergence for only 15 days in a year with beautiful flowers, but vegetative phases are not seen on the ground.

Due to the dense canopy, only a few numbers of shrubs were observed during the present study. A total of 62 shrubs belonging to 25 families and 52 genera were observed. Among them, Rubiaceae and Acanthaceae emerged as dominant families with 10 and seven individuals, respectively. Species like Ardisia solanacea, Atalantia monophylla (respiratory disorders), Gnidia glauca (mumps), Ixora coccinea (fever), Memecylon malabaricum (herpes), Pavetta

Rao & Krishnamurthy

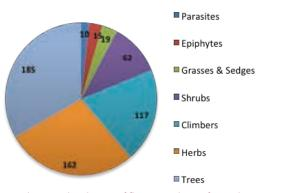


Figure 2. Habit-wise distribution of flowering plants of Agumbe region

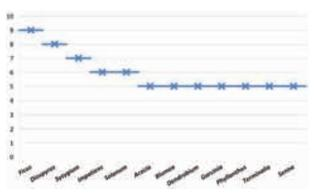


Figure 3. Graph showing dominant genera of the study area

*crassicaulis* (wounds), and *Thottea siliquosa* (dysentry) have medicinal importance (Udaya 2003). Evergreen forests are also rich in diversity of climbers and the study revealed the presence of a greater diversity of climbers with 117 species belonging to 42 families. Among these Apocynaceae (14), Leguminosae (13), and Convolulaceae (09) were dominant. Most of the climbers occurred in the study area having medicinal value and *Marsdenia raziana, Adenia hondala*, and *Salacia malabarica* are listed under Red Listed plants (IUCN 2017). Only 15 species of epiphytes were found in the study area. The majority of the epiphytes belong to Orchidaceae (12), followed by Apocynaceae, Gentianaceae, Gesneriaceae, and Moraceae with one species each,

A total of 10 angiospermic parasites were observed and they were seen on varied host plants such as *Terminalia paniculata, Terminalia tomentosa, Olea dioica,* and *Artocarpus hirsutus.* Family Loranthaceae with eight species emerged as the dominant family, followed by Convolvulaceae and Santalaceae with one species each (Annexure 1).

Among 570 flowering plants, 58 were considered threatened. Some species which are endangered need to be conserved for the future. These threatened

species fall under 34 families, where Leguminosae and Dipterocarpaceae have five species each, followed by Lauraceae with four species and are the dominant families (https://www.iucnredlist.org) (Annexure 2).

### DISCUSSION

A comparative analysis of tree diversity in the tropical lowland evergreen forests of Agumbe in three one hectare plots displayed the presence of 3,202 live stems representing 125 species of trees in 92 genera and 42 families (Srinivas & Parthasarathy 2000), whereas in the current study, 195 species of trees belonging to 54 families and 137 genera were observed in all the areas of the rain forests of Agumbe.

Species diversity and density of all woody climbers (lianas) inventoried in three one-hectare plots in the tropical lowland evergreen forest of Agumbe yielded a total of 1,138 lianas belonging to 40 species (Padaki & Parthasarathy 2000). In the current study, a total of 117 species of climbers were found to occur, of which 59 species were lianas.

A floristic survey carried out in Agumbe MPCA by the FRLHT botanical team reported 371 plant species of which 182 are medicinal. Adenia hondala, Celastrus paniculatus, Garcinia gummi-gutta, Myristica dactyloides, Persia macrantha, and Vateria indica are a few threatened species recorded from this area (Nayar & Sastry 1990). The study also revealed the Agumbe MPCA is a genuine storehouse of floristic diversity. The presence of pure stands of *Poeciloneuron indicum* is a significant character of this forest (Udayan 2003). But, in the current study the whole area of Agumbe rainforest was enumerated and yielded more momentous results than the other studies.

Bhat (2014) explored the floristic wealth of Dakshina Kannada district, observed 1,888 species of flowering plants belonging to 928 genera and 166 families and classified plants according to Angiosperm Phylogeny Group (APG) III. Among 1,273 species of flowering plants endemic to the Western Ghats (Nayar et al. 2014a,b), 195 species and five infra-specific categories occur in the surrounding areas of Dakshina Kannada and Udupi districts. Whereas in our study, we observed 570 flowering plants belonging to 370 genera and 105 families and we classified plants according to APG IV system of classification. The present study revealed the presence of 84 endemic species and 58 threatened plants distributed in the Agumbe region.

Major threats that are intimidating the diversity

and distribution of flowering plants in Agumbe are the illegal collection of non-timber forest products (NTFP) such as: fruits of *Garcinia gummi-gutta, G. indica, G. xanthochymus, Elaeocarpus tuberculatus, Diospyros* spp., *Phyllanthus emblica, Myristica dactyloides, M. malabarica, Syzygium* spp., *Ficus racemosa,* and *Strychnos nux-vomica*; leaves and bark of *Cinnamomum verum, Alstonia scholaris, Saraca asoca* and many other species for their therapeutic and marketing value. Even though the forest department is undertaking many conservation efforts, many threatened and endemic plants need more specific conservation plans.

Very few pockets in the Western Ghats have a combination of high rainfall and luxuriant evergreen forests as do the Ghats forests of Agumbe. Some rarely seen plants like *Epipogium roseum*, a saprophytic land orchid and *Marsdenia raziana*, *Adenia hondala*, and *Salacia malabarica* which are listed as threatened were seen in the present study. Many of the herbs, shrubs, climbers, and trees are used for various medicinal and edible purposes. Medicinal plants and other endemic plants available in the Agumbe region are conserved in the Agumbe and Kundadri MPCAs, Agumbe Reserve Forest and some parts of the Someshwara Wildlife Sanctuary. All these rare plants should be given top priority for their conservation.


## REFERENCES

- Bhat, K.G. (2014). Flora of South Kanara (Dakshina Kannada and Udupi Districts of Karnataka). Taxonomy Research Centre, Department of Botany, Poorna Prajna College, Udupi.
- Champion, H.G. & S.K. Seth (1968). A Revised Survey of the Forest Types of India. Government of India Press, New Delhi.
- Cochran, W. (1977). Sampling Techniques, 3<sup>rd</sup> Edition. Wiley, New York. Denslow, J.S. (1987). Tropical rainforest gaps and tree species diversity. Annual Review of Ecology and Systematics 18: 431.
- Gadgil, M. (1996). Western Ghats: a lifescape. Journal of the Indian Institute of Sciences. 76: 495–504.
- Gamble. J.S. (1998). Flora of the Presidency of Madras. The Authority of the Secretary of State for India in Council. Vol. 1, 2 and 3.
- IUCN (2017). The IUCN Red List of Threatened Species. Version 2017.1. International Union for Conservation of Nature. accessed at http:// www.iucnredlist.org.
- Mittermeier, R.A., W.R. Turner, F.W. Larsen, T.M. Brooks & C. Gascon (2011). Global biodiversity conservation: the critical role of hot spots. In: Zachos, F.E. & J.C. Habel (eds.). *Biodiversity Hot Spots: Distribution and Protection of Conservation Priority Areas.* Springer, Heidelberg.
- Myers, N., R.A. Mittermeier, C.G. Mittermeier, G.A.B. Fonseca & J. Kent (2000). Biodiversity hotspots for conservation priorities. *Nature* 403: 853–858.

**6**070

- Nayar, M.P. (1980). Endesim and patterns of distribution of endemic genera. *Journal of Economic and Taxonomic Botany* 1: 99–110.
- Nayar, M.P. & A.R.K. Sastry (1990). Red Data Book of Indian Plants. Vol. 1-3. Botanical Survey of India, Calcutta.
- Nayar, M.P. (1996). Hot Spots of Endemic Plants of India, Nepal and Bhutan. TBGRI, Thiruvananthapuram, 252pp.
- Nayar, T.S., A.R. Beegam & M. Sibi (2014a). Flowering Plants of the Western Ghats, India - Volume 1 Dicots. Jawaharlal Nehru Tropical Botanic Garden and Research Institute, Thiruvananthapuram, 934pp.
- Nayar, T.S., A.R. Beegam & M. Sibi (2014b). Flowering Plants of the Western Ghats, India - Volume 2 Monocots. Jawaharlal Nehru Tropical Botanic Garden and Research Institute, Thiruvananthapuram, 935– 1683pp.
- Padaki, A. & N. Parthasarathy (2000). Abundance and distribution of lianas in tropical lowland evergreen forest of Agumbe, central Western Ghats, India. *Tropical Ecology* 41(2): 143–154.
- Pascal, J. (1988). Wet Evergreen forests of the Western Ghats of India-Ecology, Structure, Floristic composition, and Succession. Sri Aurobindo Ashram press. Pondicherry, 345pp.
- Prabh, N. (2011). Hulikal in Shimoga district is wettest in State. The Hindu, November 08, 2011.
- Punekar, A.S. & P. Lakshminarasimhan (2011). Flora of Anshi National Park, Western Ghats – Karnataka. Biospheres Publication, Lakshmi Nagar, Parvati, Pune, Maharashtra, India, 772pp.
- Ramaswam, S.N. Rao & G.D. Arekal (2001). Flora of Shimoga District. Prasaranga, University of Mysore, Mysore, 719pp.
- Rao, K.S., A.N. Sringeswara, D. Kumar, S. Pulla & R. Sukumar (2012). Digital herbarium for flora of Karnataka. *Current Science* 102(9): 1268–1271.
- Saldanha, C.J. & D. Nicholson (1976). Flora of Hassan District, Karnataka, India. Oxford and IBH Publishing Co., New Delhi.
- Saldanha, C.J. (1984). Flora of Karnataka, Vol. 1 & 2. Oxford and IBH, New Delhi.
- Shetty, B.V., K.M. Kaveriappa & K.G. Bhat (2002). Plant Resources of Western Ghats and Lowlands of Dakshina Kannada and Udupi Districts. Pilikula Nisarga Dhama Society, Moodushedde, Mangalore.
- Shigwan, B. K., Kulkarni, A., Vijayan, S., Choudhary, R. K., & M. N. Datar (2020). An assessment of the local endemism of flowering plants in the northern Western Ghats and Konkan regions of India: checklist, habitat characteristics, distribution, and conservation. *Phytotaxa* 440(1): 25–54.
- Singh, P., Karthigeyan, K., Lakshminarasimhan, P. & S.S. Dash (2015). Endemic vascular plants of India. Botanical Survey of India, Kolkata, 399pp.
- Srinivas, V. & N. Parthasarathy (2000). Comparative Analysis of Tree diversity and Dispersion in the Tropical Lowland Evergreen forest of Agumbe, Central Western Ghats. *Tropical Biodiversity* 7(1): 45–60.
- Sundararaghavan, R. (1970). The Flora of Agumbe and Tirthahalli areas in Shimoga District, Mysore State (Doctoral dissertation, PhD Thesis. Madras University, Madras. (Unpublished)
- Sundararaghavan, R. (1981). "Notes on Vegetation and Flora of Agumbe." Nelumbo 23.(1-2): 82–89.
- The Plant List. (2013). Version 1.1. (http://www.theplantlist.org/)
- Udaya, P. S. (2003). Floristic Inventory in the Seven Medicinal Plants Conservation Areas (MPCAs) of Karnataka, India. Ph.D Thesis, Bharathiar University, Coimbatore, Tamil Nadu.
- **UNESCO (2011).** Decisions adopted by the world heritage committee at its 35th session. 7 July 2011.
- Yoganarasimhan, S.N., K. Subramanyan & B.A. Razi (1982). Flora of Chikmagalore District, Karnataka, India. International Book Distributors, Dehradun.

### Rao & Krishnamurthy



 $\label{eq:linear_linear_linear_linear_linear_linear_linear_linear_linear_linear_linear_linear_linear_linear_linear_linear_linear_linear_linear_linear_linear_linear_linear_linear_linear_linear_linear_linear_linear_linear_linear_linear_linear_linear_linear_linear_linear_linear_linear_linear_linear_linear_linear_linear_linear_linear_linear_linear_linear_linear_linear_linear_linear_linear_linear_linear_linear_linear_linear_linear_linear_linear_linear_linear_linear_linear_linear_linear_linear_linear_linear_linear_linear_linear_linear_linear_linear_linear_linear_linear_linear_linear_linear_linear_linear_linear_linear_linear_linear_linear_linear_linear_linear_linear_linear_linear_linear_linear_linear_linear_linear_linear_linear_linear_linear_linear_linear_linear_linear_linear_linear_linear_linear_linear_linear_linear_linear_linear_linear_linear_linear_linear_linear_linear_linear_linear_linear_linear_linear_linear_linear_linear_linear_linear_linear_linear_linear_linear_linear_linear_linear_linear_linear_linear_linear_linear_linear_linear_linear_linear_linear_linear_linear_linear_linear_linear_linear_linear_linear_linear_linear_linear_linear_linear_linear_linear_linear_linear_linear_linear_linear_linear_linear_linear_linear_linear_linear_linear_linear_linear_linear_linear_linear_linear_linear_linear_linear_linear_linear_linear_linear_linear_linear_linear_linear_linear_linear_linear_linear_linear_linear_linear_linear_linear_linear_linear_linear_linear_linear_linear_linear_linear_linear_linear_linear_linear_linear_linear_linear_linear_linear_linear_linear_linear_linear_linear_linear_linear_linear_linear_linear_linear_linear_linear_linear_linear_linear_linear_linear_linear_linear_linear_linear_linear_linear_linear_linear_linear_linear_linear_linear_linear_linear_linear_linear_linear_linear_linear_linear_linear_linear_linear_linear_linear_linear_linear_linear_linear_linear_linear_linear_linear_linear_linear_linear_linear_linear_linear_linear_linear_linear_linear_linear_linear_linear_linear_linear_linear_linear_linear_line$ 

Rao & Krishnamurthy



Image 13–24. 13—Hemidesmus indicus | 14—Garcinia morella | 15—Adenia hondala | 16—Antidesma montanum | 17—Ardisia solanacea | 18—Bauhinia phoenica | 19—Dendrobium barbatulum | 20—Casearia tomentosa | 21—Erycibe paniculata | 22—Flemingia strobilifera | 23—Salacia malabarica | 24—Hoya wightii. © G.S. Adithya Rao.

# Annexure 1. Flowering plants enumerated in Agumbe region of central Western Ghats, Karnataka.

	Botanical name	Family	Habit
1	Acacia auriculiformis Benth. *	Leguminosae	т
2	Acacia caesia (L.) Willd.	Leguminosae	С
3	Acacia mangium Willd. *	Leguminosae	т
4	Acacia pennata (L.) Willd.	Leguminosae	С
5	Acacia sinuata (Lour.) Merr.	Leguminosae	С
6	Acilepis ornata (Talbot) H.Rob. & Skvarla	Asteraceae	н
7	Acmella oleracea (L.) R.K.Jansen *	Asteraceae	н
8	Acmella radicans (Jacq.) R.K.Jansen	Asteraceae	н
9	Acmella uliginosa (Sw.) Cass.	Asteraceae	н
10	Acronychia pedunculata (L.) Miq.	Rutaceae	Т
11	Actinodaphne hookeri Meisn.	Lauraceae	т
12	Actinodaphne wightiana (Kuntze) Noltie	Lauraceae	т
13	<i>Adenia hondala</i> (Gaertn.) W.J.de Wilde	Passifloraceae	с
14	Adenostemma lavenia (L.) Kuntze	Asteraceae	н
15	Aeginetia indica L.	Orobancaceae	н
16	Aerides maculosa Lindl.	Orchidaceae	E
17	Aeschynanthus perrottetii A. DC.	Gesneriaceae	E
18	Ageratum conyzoides (L.) L.	Asteraceae	н
19	Aglaia anamallayana (Bedd.) Kosterm.	Meliaceae	т
20	<i>Aglaia elaeagnoidea</i> (A.Juss.) Benth.	Meliaceae	т
21	Aglaia lawii (Wight) C.J.Saldanha	Meliaceae	Т
22	Agrostistachys indica Dalzell	Euphorbiaceae	S
23	Ailanthus triphysa (Dennst.) Alston	Simaroubaceae	т
24	Albizia chinensis (Osbeck) Merr. *	Leguminosae	Т
25	Albizia lebbeck (L.) Benth.	Leguminosae	т
26	Albizia odoratissima (L.f.) Benth.	Leguminosae	т
27	Albizia saman (Jacq.) Merr. *	Leguminosae	т
28	Allamanda cathartica L .	Apocynaceae	С
29	Allophylus cobbe (L.) Raeusch.	Sapindaceae	С
30	Alocasia macrorrhizos (L.) G.Don	Araceae	н
31	Alpinia galanga (L.) Willd.	Zingiberaceae	н
32	Alpinia malaccensis (Burm.f.) Roscoe	Zingiberaceae	н
33	Alstonia scholaris (L.) R. Br.	Apocynaceae	т
34	Alternanthera ficoidea (L.) Sm.	Amaranthaceae	н
35	Alternanthera sessilis (L.) R.Br. ex DC.	Amaranthaceae	н
36	Amorphophallus paeoniifolius (Dennst.) Nicolson	Araceae	н
37	Ampelocissus indica (L.) Planch.	Vitaceae	с
38	Anacardium occidentale L. *	Anacardiaceae	т
39	Ancistrocladus heyneanus Wall. ex J.Graham	Ancistrocladaceae	с
40	Anisomeles indica (L.) Kuntze	Lamiaceae	н
41	Anodendron paniculatum A.DC.	Apocynaceae	с

	Botanical name	Family	Habit
42	Anogeissus latifolia (Roxb. ex DC.) Wall. ex Bedd.	Combretaceae	т
43	Antidesma montanum Blume	Phyllanthaceae	Т
44	Antigonon leptopus Hook. & Arn.	Polygonaceae	С
45	Aporosa cardiosperma (Gaertn.) Merr.	Phyllanthaceae	т
46	Archidendron bigeminum (L.) I.C.Nielsen	Leguminosae	т
47	Ardisia paniculata Roxb.	Primulaceae	S
48	Ardisia solanacea (Poir.) Roxb.	Primulaceae	S
49	Arenga wightii Griff.	Arecaceae	т
50	Argyreia elliptica Arn. ex Choisy	Convolvulaceae	С
51	Argyreia nervosa (Burm. f.) Bojer	Convolvulaceae	С
52	Argyreia pilosa Wight & Arn.	Convolvulaceae	С
53	Argyreia populifolia Choisy	Convolvulaceae	С
54	Aristolochia ringens Vahl	Aristolochiaceae	С
55	Aristolochia tagala Cham.	Aristolochiaceae	С
56	Artabotrys zeylanicus Hook.f. & Thomson	Annonaceae	с
57	Artocarpus heterophyllus Lam.	Moraceae	т
58	Artocarpus hirsutus Lam.	Moraceae	т
59	Arundinella pumila (Hochst.) Steud.	Poaceae	G
60	Arundinella purpurea Hochst. ex Steud.	Роасеае	G
61	Asparagus gonoclados Baker	Asparagaceae	С
62	Asparagus racemosus Willd.	Asparagaceae	С
63	Atalantia monophylla DC.	Rutaceae	S
64	Bambusa bambos (L.) Voss	Poaceae	G
65	Bambusa vulgaris Schrad. *	Poaceae	G
66	Barringtonia racemosa (L.) Spreng. *	Lecythidaceae	т
67	Bauhinia phoenicea Wight & Arn.	Leguminosae	С
68	Bauhinia purpurea L.	Leguminosae	Т
69	Begonia crenata Dryand.	Begoniaceae	н
70	Begonia malabarica Lam.	Begoniaceae	н
71	<i>Beilschmiedia dalzellii</i> (Meisn.) Kosterm.	Lauraceae	т
72	Biophytum sensitivum (L.) DC.	Oxalidaceae	н
73	Blachia andamanica subsp. denudata (Benth.) N.P.Balakr. & Chakrab.	Euphorbiaceae	т
74	Blumea axillaris (Lam.) DC.	Asteraceae	н
75	Blumea lacera (Burm.f.) DC.	Asteraceae	н
76	Blumea lanceolaria (Roxb.) Druce	Asteraceae	н
77	Blumea oxyodonta DC.	Asteraceae	н
78	Blumea virens DC.	Asteraceae	н
79	Boehmeria glomerulifera Miq.	Urticaceae	S
80	Bombax ceiba L.	Malvaceae	т
81	Breynia retusa (Dennst.) Alston	Phyllanthaceae	S
82	Breynia vitis-idaea (Burm.f.)	Phyllanthaceae	s

	Botanical name	Family	Habit
83	Bridelia stipularis (L.) Blume	Phyllanthaceae	с
84	Brugmansia suaveolens (Humb. & Bonpl. ex Willd.) Bercht. & J.Presl	Solanaceae	S
85	Bryophyllum pinnatum (Lam.) Oken	Crassulaceae	н
86	Buchanania cochinchinensis (Lour.) M.R.Almeida	Anacardiaceae	т
87	Bulbophyllum sterile (Lam.) Suresh	Orchidaceae	E
88	Butea monosperma (Lam.) Taub.	Leguminosae	т
89	Caesalpinia cucullata Roxb.	Leguminosae	С
90	Cajanus lineatus (Wight & Arn.) Maesen	Leguminosae	S
91	Calacanthus grandiflorus (Dalzell) Radlk.	Acanthaceae	S
92	Calamus dransfieldii Renuka	Arecaceae	С
93	Calamus thwaitesii Becc.	Arecaceae	С
94	Callicarpa tomentosa (L.) L.	Lamiaceae	т
95	Calophyllum apetalum Willd.	Clusiaceae	т
96	Calyptocarpus vialis Less.	Asteraceae	н
97	Canscora diffusa (Vahl) R.Br. ex Roem. & Schult.	Gentianaceae	н
98	Canscora perfoliata Lam.	Gentianaceae	н
99	Canthium rheedei DC.	Rubiaceae	С
100	Capillipedium huegelii (Hack.) A.Camus	Poaceae	G
101	Capparis baducca L.	Capparaceae	S
102	Capparis moonii Wight	Capparaceae	С
103	Carallia brachiata (Lour.) Merr.	Rhizophoraceae	Т
104	Cardiospermum halicacabum L.	Sapindaceae	С
105	Careya arborea Roxb.	Lecythidaceae	Т
106	Carissa spinarum L.	Apocynaceae	С
107	Cascabela thevetia (L.) Lippold	Apocynaceae	S
108	Casearia rubescens Dalzell	Salicaceae	т
109	Casearia tomentosa Roxb.	Salicaceae	Т
110	Cassia fistula L.	Leguminosae	Т
111	Cassine glauca (Rottb.) Kuntze	Celastraceae	Т
112	Catharanthus roseus (L.) G.Don	Apocynaceae	н
113	Catunaregam spinosa (Thunb.) Tirveng.	Rubiaceae	т
114	Cayratia mollissima (Planch.) Gagnep.	Vitaceae	С
115	Cayratia trifolia (L.) Domin	Vitaceae	с
116	Celastrus paniculatus Willd.	Celastraceae	С
117	Celtis timorensis Span.	Cannabaceae	Т
118	Centella asiatica (L.) Urb.	Apiaceae	н
119	Centipeda minima (L.) A.Braun & Asch.	Asteraceae	н
120	Centotheca lappacea (L.) Desv.	Poaceae	н
121	Chassalia curviflora (Wall.) Thwaites	Rubiaceae	S
122	Chionanthus mala-elengi (Dennst.) P.S.Green	Oleaceae	т
123	Chonemorpha fragrans (Moon) Alston	Apocynaceae	с

	Botanical name	Family	Habit
124	Chrysophyllum flexuosum Mart.	Sapotaceae	т
125	Chrysopogon aciculatus (Retz.) Trin.	Poaceae	G
126	Cinnamomum cassia (L.) J.Presl	Lauraceae	т
127	Cinnamomum malabatrum (Burm.f.) J.Presl	Lauraceae	т
128	Cinnamomum verum J.Presl	Lauraceae	т
129	Cissus glyptocarpa Thwaites	Vitaceae	с
130	Cissus javana DC.	Vitaceae	с
131	Clausena dentata (Willd.) Roem.	Rutaceae	т
132	Clematis gouriana Roxb. ex DC.	Ranunculaceae	С
133	Clerodendron infortunatum Gearth	Lamiaceae	s
134	Clerodendrum paniculatum L.	Lamiaceae	S
135	Clitoria ternatea L.	Leguminosae	С
136	Coelogyne breviscapa Lindl.	Orchidaceae	E
137	Colebrookea oppositifolia Sm.	Lamiaceae	S
138	Colocasia esculenta (L.) Schott	Araceae	н
139	Combretum indicum (L.) DeFilipps *	Combretaceae	С
140	Combretum latifolium Blume	Combretaceae	С
141	Commelina benghalensis L.	Commelinaceae	н
142	Connarus wightii Hook.f.	Connaraceae	с
143	Crassocephalum crepidioides (Benth.) S.Moore	Asteraceae	н
144	Crateva religiosa G.Forst.	Capparaceae	т
145	Crotalaria filipes Benth.	Leguminosae	н
146	Crotalaria pallida Aiton	Leguminosae	н
147	Crotalaria retusa L.	Leguminosae	н
148	Croton caudatus Geiseler	Euphorbiaceae	С
149	Croton gibsonianus Nimmo	Euphorbiaceae	S
150	Cryptocarya lawsonii Gamble	Lauraceae	Т
151	Curculigo orchioides Gaertn.	Hypoxidaceae	н
152	Curcuma oligantha Trimen	Zingiberaceae	н
153	Cuscuta reflexa Roxb.	Convolvulaceae	Р
154	Cyanthillium cinereum (L.) H.Rob.	Asteraceae	н
155	<i>Cyathocline purpurea</i> (Buch Ham. ex D.Don) Kuntze	Asteraceae	н
156	Cyathula prostrata (L.) Blume	Amaranthaceae	н
157	Cyclea peltata (Lam.) Hook.f. & Thomson	Menispermaceae	с
158	Cynarospermum asperrimum (Nees) Vollesen	Acanthaceae	н
159	Cynodon dactylon (L.) Pers.	Poaceae	G
160	Cynodon radiatus Roth	Poaceae	G
161	Cynoglossum zeylanicum (Vahl) Brand	Boraginaceae	н
162	Cynometra iripa Kostel.	Leguminosae	т
163	Cyperus difformis L.	Cyperaceae	н
164	<i>Dalbergia horrida</i> (Dennst.) Mabb.	Leguminosae	с
165	Dalbergia latifolia Roxb.	Leguminosae	т
166	Dalbergia rubiginosa Roxb.	Leguminosae	С

Rao & Krishnamu	irthy	
-----------------	-------	--

	Botanical name	Family	Habit
167	Dalbergia volubilis Roxb.	Leguminosae	С
168	Datura stramonium L.	Solanaceae	н
169	Debregeasia longifolia (Burm.f.) Wedd.	Urticaceae	S
170	Dendrobium barbatulum Lindl.	Orchidaceae	E
171	Dendrobium herbaceum Lindl.	Orchidaceae	E
172	Dendrobium heyneanum Lindl.	Orchidaceae	E
173	Dendrobium macrostachyum Lindl.	Orchidaceae	E
174	Dendrobium ovatum (L.) Kraenzl.	Orchidaceae	E
175	Dendrocalamus strictus (Roxb.) Nees	Poaceae	G
176	Dendrolobium triangulare (Retz.) Schindl.	Leguminosae	S
177	Dendrophthoe coccinea (Jack) G.Don	Loranthaceae	Р
178	Dendrophthoe falcata (L.f.) Ettingsh.	Loranthaceae	Р
179	Derris benthamii (Thwaites) Thwaites	Leguminosae	С
180	Desmodium triflorum (L.) DC.	Leguminosae	н
181	Desmos chinensis Lour.	Annonaceae	С
182	Dichapetalum gelonioides (Roxb.) Engl.	Dichapetalaceae	S
183	Dichrocephala integrifolia (L.f.) Kuntze	Asteraceae	н
184	Dicliptera chinensis (L.) Juss.	Acanthaceae	н
185	Dillenia pentagyna Roxb.	Dilleniaceae	Т
186	Dimocarpus longan Lour.	Sapindaceae	Т
187	Dioscorea bulbifera L.	Dioscoreaceae	С
188	Dioscorea oppositifolia L.	Dioscoreaceae	С
189	Dioscorea pentaphylla L.	Dioscoreaceae	С
190	Diospyros buxifolia (Blume) Hiern	Ebenaceae	т
191	Diospyros candolleana Wight	Ebenaceae	т
192	Diospyros ebenum J.Koenig ex Retz.	Ebenaceae	т
193	Diospyros melanoxylon Roxb.	Ebenaceae	т
194	Diospyros montana Roxb.	Ebenaceae	т
195	Diospyros oocarpa Thwaites	Ebenaceae	т
196	Diospyros paniculata Dalzell	Ebenaceae	т
197	Diospyros saldanhae Kosterm.	Ebenaceae	т
198	Diploclisia glaucescens (Blume) Diels	Menispermaceae	с
199	Dipteracanthus prostratus (Poir.) Nees	Acanthaceae	н
200	Dipterocarpus indicus Bedd.	Dipterocarpaceae	т
201	Dombeya wallichii (Lindl.) K.Schum. *	Malvaceae	т
202	Drosera burmanni Vahl	Droseraceae	н
203	Drosera indica L.	Droseraceae	н
204	Duabanga grandiflora (DC.) Walp. *	Lythraceae	т
205	Duranta erecta L.	Verbenaceae	S
206	Dysoxylum malabaricum Bedd. ex C.DC.	Meliaceae	т

	Botanical name	Family	Habit
207	<i>Ecbolium ligustrinum</i> (Vahl) Vollesen	Acanthaceae	н
208	Eclipta prostrata (L.) L.	Asteraceae	н
209	Elaeagnus conferta Roxb.	Elaeagnaceae	С
210	Elaeocarpus serratus L.	Elaeocarpaceae	Т
211	Elaeocarpus tuberculatus Roxb.	Elaeocarpaceae	Т
212	Elatostema lineolatum Wight	Urticaceae	н
213	Elephantopus scaber L.	Asteraceae	н
214	Elytranthe parasitica (L.) Danser	Loranthaceae	Р
215	Embelia ribes Burm.f.	Primulaceae	С
216	Embelia tsjeriam-cottam (Roem. & Schult.) A.DC.	Primulaceae	С
217	Epipogium roseum (D.Don) Lindl	Orchidaceae	н
218	Eranthemum capense L.	Acanthaceae	S
219	Eriocaulon cinereum R.Br.	Eriocaulaceae	н
220	Eriocaulon heterolepis Steud.	Eriocaulaceae	н
221	Erycibe paniculata Roxb.	Convolvulaceae	С
222	Eryngium foetidum L.	Apiaceae	н
223	Erythrina suberosa Roxb.	Leguminosae	Т
224	Erythrina variegata L. *	Leguminosae	Т
225	Erythropalum scandens Blume	Olacaceae	С
226	Eugenia phillyraeoides Trimen	Myrtaceae	S
227	Eugenia roxburghii DC.	Myrtaceae	Т
228	<i>Euonymus indicus</i> B.Heyne ex Wall.	Celastraceae	т
229	Euphorbia hirta L.	Euphorbiaceae	н
230	<i>Euphorbia pulcherrima</i> Willd. ex Klotzsch	Euphorbiaceae	S
231	Euphorbia thymifolia L.	Euphorbiaceae	н
232	Eurya nitida Korth.	Pentaphylacaceae	Т
233	Fagraea ceilanica Thunb.	Gentianaceae	E
234	Falconeria insignis Royle	Euphorbiaceae	Т
235	Ficus bengalensis L.	Moraceae	Т
236	Ficus benjamina L.	Moraceae	т
237	Ficus drupacea Thunb.	Moraceae	т
238	Ficus microcarpa L.f.	Moraceae	т
239	Ficus nervosa B.Heyne ex Roth	Moraceae	т
240	Ficus racemosa L.	Moraceae	т
241	Ficus religiosa L.	Moraceae	т
242	Ficus tsjahela Burm. f.	Moraceae	т
243	Ficus virens Aiton	Moraceae	Т
244	Flacourtia montana J.Graham	Salicaceae	т
245	Flemingia strobilifera (L.) W.T.Aiton	Leguminosae	S
246	Galinsoga parviflora Cav.	Asteraceae	н
247	Garcinia gummi-gutta (L.) Roxb.	Clusiaceae	Т
248	<i>Garcinia indica</i> (Thouars) Choisy *	Clusiaceae	т
249	Garcinia morella (Gaertn.) Desr.	Clusiaceae	т
250	<i>Garcinia talbotii</i> Raizada ex Santapau	Clusiaceae	т

	Botanical name	Family	Habit
251	<i>Garcinia xanthochymus</i> Hook.f. ex T.Anderson	Clusiaceae	т
252	Geissaspis cristata Wight & Arn.	Leguminosae	н
253	<i>Genianthus laurifolius</i> (Roxb.) Hook.f.	Apocynaceae	С
254	Girardinia diversifolia (Link) Friis	Urticaceae	н
255	Gliricidia sepium (Jacq.) Walp. *	Leguminosae	Т
256	Glochidion ellipticum Wight	Phyllanthaceae	Т
257	Glochidion zeylanicum (Gaertn.) A.Juss.	Phyllanthaceae	т
258	Glycosmis pentaphylla (Retz.) DC.	Rutaceae	S
259	Gmelina arborea Roxb.	Lamiaceae	Т
260	Gnidia glauca (Fresen.) Gilg	Thymelaeaceae	S
261	Gonostegia pentandra (Roxb.) Miq.	Urticaceae	S
262	Gordonia obtusa Wall. ex Wight	Theaceae	т
263	Gouania microcarpa DC.	Rhamnaceae	С
264	Grewia heterotricha Mast.	Malvaceae	С
265	<i>Grewia tiliifolia</i> Vahl	Malvaceae	Т
266	Grewia umbellifera Bedd.	Malvaceae	С
267	<i>Gymnema sylvestre</i> (Retz.) R.Br. ex Sm.	Apocynaceae	С
268	<i>Gymnostachyum latifolium</i> T.Anderson	Acanthaceae	н
269	Gymnostachyum polyanthum Wight	Acanthaceae	н
270	Haldina cordifolia (Roxb.) Ridsdale	Rubiaceae	Т
271	Harpullia arborea (Blanco) Radlk.	Sapindaceae	Т
272	Helicanthes elastica (Desr.) Danser	Loranthaceae	Р
273	Helicia nilagirica Bedd.	Proteaceae	Т
274	Helicteres isora L.	Malvaceae	S
275	Helixanthera wallichiana Danser	Loranthaceae	Р
276	Hemidesmus indicus (L.) R. Br. ex Schult.	Apocynaceae	С
277	Hemigraphis latebrosa (Roth) Nees	Acanthaceae	н
278	Heynea trijuga Roxb. ex Sims	Meliaceae	Т
279	Hibiscus hispidissimus Griff.	Malvaceae	С
280	Hibiscus rosa-sinensis L. *	Malvaceae	S
281	Hibiscus rostellatus Guill. & Perr.	Malvaceae	С
282	Hippeastrum puniceum (Lam.) Voss	Amaryllidaceae	н
283	Holarrhena pubescens Wall. ex G.Don	Apocynaceae	т
284	Holigarna arnottiana Hook.f.	Anacardiaceae	Т
285	Holigarna grahamii (Wight) Kurz	Anacardiaceae	Т
286	Homalium ceylanicum (Gardner) Benth.	Salicaceae	т
287	Homonoia riparia Lour.	Euphorbiaceae	S
288	Hopea canarensis Hole	Dipterocarpaceae	т
289	Hopea parviflora Bedd.	Dipterocarpaceae	т
290	Hopea ponga (Dennst.) Mabb.	Dipterocarpaceae	Т
291	Hoya wightii Hook.f.	Apocynaceae	E

	Botanical name	Family	Habit
292	Hubbardia heptaneuron Bor	Poaceae	G
293	Hugonia mystax L.	Linaceae	С
294	Humboldtia brunonis Wall.	Leguminosae	Т
295	Hydnocarpus pentandrus (Buch Ham.) Oken	Achariaceae	т
296	Hydrocotyle javanica Thunb.	Araliaceae	н
297	Hygrophila auriculata (Schumach.) Heine	Acanthaceae	н
298	Hymenodictyon obovatum Wall.	Rubiaceae	Т
299	Hyptis suaveolens (L.) Poit.	Lamiaceae	S
300	Ichnocarpus frutescens (L.) W.T.Aiton	Apocynaceae	с
301	Impatiens acaulis Arn.	Balsaminaceae	н
302	Impatiens balsamina L.	Balsaminaceae	н
303	Impatiens barberi Hook.f.	Balsaminaceae	н
304	Impatiens minor (DC.) S.M. Almeida	Balsaminaceae	н
305	Impatiens oppositifolia L.	Balsaminaceae	н
306	Impatiens scapiflora B.Heyne ex Roxb.	Balsaminaceae	н
307	Ipomoea hederifolia L.	Convolvulaceae	С
308	Ipomoea obscura (L.) Ker Gawl.	Convolvulaceae	с
309	<i>Ipomoea staphylina</i> Roem. & Schult.	Convolvulaceae	с
310	Isodon lophanthoides (Buch Ham. ex D.Don) H.Hara	Lamiaceae	н
311	Ixora brachiata Roxb.	Rubiaceae	т
312	Ixora coccinea L. Rubiaceae		S
313	<i>Ixora nigricans</i> R.Br. ex Wight & Arn.	Rubiaceae	s
314	Jasminum coarctatum Roxb.	Oleaceae	С
315	Jasminum flexile Vahl	Oleaceae	С
316	Jasminum malabaricum Wight	Oleaceae	С
317	Jasminum multiflorum (Burm.f.) Andrews *	Oleaceae	S
318	<i>Justicia japonica</i> Thunb.	Acanthaceae	н
319	Justicia procumbens Blume	Acanthaceae	н
320	Justicia wynaadensis B.Heyne	Acanthaceae	н
321	Kamettia caryophyllata (Roxb.) Nicolson & Suresh	Apocynaceae	с
322	Knema attenuata Warb.	Myristicaceae	Т
323	Kunstleria keralensis C.N.Mohanan & N.C.Nair	Leguminosae	с
324	Kydia calycina Roxb.	Malvaceae	Т
325	Lagenandra toxicaria Dalzell	Araceae	н
326	Lagerstroemia lanceolata Wall.	Lythraceae	Т
327	Lagerstroemia speciosa (L.) Pers.	Lythraceae	т
328	Lannea coromandelica (Houtt.) Merr.	Anacardiaceae	т
329	Lantana camara L.	Verbenaceae	S
330	Laportea interrupta (L.) Chew	Urticaceae	н
331	<i>Leea asiatica</i> (L.) Ridsdale	Vitaceae	т
332	Leea indica (Burm. f.) Merr.	Vitaceae	Т
333	Lepidagathis cuspidata Nees	Acanthaceae	н

### Rao & Krishnamurthy

	Botanical name	Family	Habit
334	<i>Lepidagathis incurva</i> BuchHam. ex D. Don	Acanthaceae	н
335	Leucas aspera (Willd.) Link	Lamiaceae	н
336	Leucas biflora (Vahl) Sm.	Lamiaceae	н
337	Leucas marrubioides Desf.	Lamiaceae	н
338	Leucas stelligera Wall. ex Benth.	Lamiaceae	н
339	Ligustrum perrottetii A.DC.	Oleaceae	S
340	Limnophila indica (L.) Druce	Plantaginaceae	н
341	<i>Limnophila repens</i> (Benth.) Benth.	Plantaginaceae	н
342	Lindernia ciliata (Colsm.) Pennell	Linderniaceae	н
343	Lindernia crustacea (L.) F.Muell.	Linderniaceae	н
344	Lindernia pusilla (Willd.) Bold.	Linderniaceae	н
345	Litsea floribunda Gamble	Lauraceae	т
346	Litsea ghatica Saldanha	Lauraceae	S
347	Litsea laevigata Gamble	Lauraceae	Т
348	Lobelia alsinoides Lam.	Companulaceae	н
349	<i>Loeseneriella ovata</i> (Lam.) M.R.Almeida	Celastraceae	с
350	Lophopetalum wightianum Arn.	Celastraceae	т
351	Loranthus globosus Roxb.	Loranthaceae	Р
352	<i>Ludwigia hyssopifolia</i> (G.Don) Exell	Onagraceae	н
353	Luvunga sarmentosa Kurz	Rutaceae	С
354	Lycianthes laevis (Dunal) Bitter	Solanaceae	S
355	Macaranga peltata (Roxb.) Müll. Arg.	Euphorbiaceae	т
356	Mackenziea integrifolia (Dalzell) Bremek.	Acanthaceae	S
357	Madhuca neriifolia (Moon) H.J.Lam	Sapotaceae	т
358	Maesa indica (Roxb.) A. DC.	Primulaceae	S
359	Magnolia champaca (L.) Baill. ex Pierre	Magnoliaceae	т
360	Mallotus nudiflorus (L.) Kulju & Welzen	Euphorbiaceae	т
361	Mallotus philippensis (Lam.) Müll.Arg.	Euphorbiaceae	т
362	Mallotus tetracoccus (Roxb.) Kurz	Euphorbiaceae	Т
363	Mangifera indica L.	Anacardiaceae	Т
364	Margaritaria indica (Dalzell) Airy Shaw	Phyllanthaceae	т
365	Marsdenia raziana Yogan. & Subr.	Apocynaceae	с
366	Mastixia arborea (Wight) C.B.Clarke	Cornaceae	т
367	Maytenus rothiana (Walp.) Lobreau-Callen Mecardonia procumbens (Mill.)	Celastraceae	S
368	Small Memecylon malabaricum	Plantaginaceae	н
369	(C.B.Clarke) Cogn.	Melastomataceae	S T
370	Memecylon talbotianum Brandis	Melastomataceae	Т
371	Memecylon terminale Dalzell	Melastomataceae	S
372	Memecylon umbellatum Burm. f.	Melastomataceae	Т

# Rao & Krishnamurthy

	Botanical name	Family	Habit
374	Mesua ferrea L.	Calophyllaceae	т
375	<i>Mikania micrantha</i> Kunth	Asteraceae	С
376	Mimosa pudica L.	Leguminosae	н
377	Mimusops elengi L.	Sapotaceae	т
378	Mirabilis jalapa L. *	Nyctaginaceae	н
379	<i>Mitragyna parvifolia</i> (Roxb.) Korth.	Rubiaceae	т
380	<i>Moullava spicata</i> (Dalzell) Nicolson	Leguminosae	С
381	Mucuna monosperma Wight	Leguminosae	С
382	<i>Mukia maderaspatana</i> (L.) M.Roem.	Cucurbitaceae	С
383	<i>Munronia pinnata</i> (Wall.) W.Theob.	Meliaceae	н
384	Murdannia simplex (Vahl) Brenan	Commelinaceae	н
385	<i>Mussaenda glabrata</i> (Hook.f.) Hutch. ex Gamble	Rubiaceae	С
386	<i>Mussaenda laxa</i> (Hook.f.) Hutch. ex Gamble	Rubiaceae	с
387	Myristica dactyloides Gaertn.	Myristicaceae	т
388	Myristica malabarica Lam	Myristicaceae	т
389	Naravelia zeylanica (L.) DC.	Menispermaceae	С
390	Naregamia alata Wight & Arn.	Meliaceae	н
391	Neolamarckia cadamba (Roxb.) Bosser *	Rubiaceae	т
392	Nilgirianthus ciliatus (Nees) Bremek.	Acanthaceae	S
393	<i>Nilgirianthus heyneanus</i> (Nees) Bremek.	Acanthaceae	н
394	<i>Nilgirianthus lupulinus</i> (Nees) Bremek.	Acanthaceae	s
395	Nothapodytes nimmoniana (J.Graham) Mabb.	Icacinaceae	т
396	Nothopegia beddomei Gamble	Anacardiaceae	Т
397	Nothopegia racemosa (Dalzell) Ramamoorthy	Anacardiaceae	т
398	Oberonia brunoniana Wight	Orchidaceae	E
399	Oberonia falconeri Hook.f.	Orchidaceae	E
400	Ochlandra scriptoria (Dennst.) C.E.C.Fisch.	Poaceae	G
401	Ocimum basilicum L.	Lamiaceae	н
402	Oldenlandia auricularia (L.) K.Schum.	Rubiaceae	н
403	Oldenlandia corymbosa L.	Rubiaceae	н
404	Oldenlandia diffusa (Willd.) Roxb.	Rubiaceae	н
405	Oldenlandia herbacea (L.) Roxb.	Rubiaceae	н
406	Olea dioica Roxb.	Oleaceae	т
407	Ophiorrhiza mungos L.	Rubiaceae	н
408	Oplismenus compositus (L.) P.Beauv.	Роасеае	G
409	<i>Osbeckia cupularis</i> D. Don ex Wight & Arn.	Melastomataceae	s
410	Osbeckia parvifolia Arn.	Melastomataceae	н
411	<i>Osyris lanceolata</i> Hochst. & Steud.	Santalaceae	s
412	Oxalis corniculata L.	Oxalidaceae	н

	Botanical name	Family	Habit
413	Oxyceros rugulosus (Thwaites) Tirveng.	Rubiaceae	С
414	Pajanelia longifolia (Willd.) K.Schum.	Bignoniaceae	т
415	Pandanus furcatus Roxb.	Pandanaceae	S
416	Paracroton pendulus subsp. zeylanicus (Thwaites) N.P.Balakr. & Chakrab.	Euphorbiaceae	т
417	Paramignya monophylla Wight	Rutaceae	С
418	Parsonsia alboflavescens (Dennst.) Mabb.	Apocynaceae	С
419	Pavetta crassicaulis Bremek.	Rubiaceae	S
420	Pavetta hispidula Wight & Arn.	Rubiaceae	S
421	Pavetta indica L.	Rubiaceae	S
422	Pavonia odorata Willd.	Malvaceae	н
423	<i>Persea macrantha</i> (Nees) Kosterm.	Lauraceae	т
424	Persicaria chinensis (L.) H. Gross	Polygonaceae	н
425	Persicaria glabra (Willd.) M.Gómez	Polygonaceae	н
426	Phaulopsis imbricata (Forssk.) Sweet	Acanthaceae	н
427	Philodendron hederaceum (Jacq.) Schott	Araceae	С
428	Phyllanthus amarus Schumach. & Thonn.	Phyllanthaceae	н
429	Phyllanthus emblica L.	Phyllanthaceae	Т
430	Phyllanthus reticulatus Poir.	Phyllanthaceae	S
431	Phyllanthus urinaria L.	Phyllanthaceae	н
432	Phyllocephalum scabridum (DC.) K.Kirkman	Asteraceae	н
433	Physalis minima L.	Solanaceae	н
434	Pilea microphylla (L.) Liebm.	Urticaceae	н
435	Pimpinella heyneana (DC.) Benth.	Apiaceae	н
436	Pinanga dicksonii (Roxb.) Blume	Arecaceae	S
437	Piper hookeri Miq.	Piperaceae	С
438	Piper hymenophyllum (Miq.) Wight	Piperaceae	С
439	Piper umbellatum L.	Piperaceae	н
440	Pittosporum dasycaulon Miq.	Pittosporaceae	Т
441	Plectranthus mollis (Aiton) Spreng.	Lamiaceae	н
442	Plumbago zeylanica L.	Plumbaginaceae	н
443	Poeciloneuron indicum Bedd.	Calophyllaceae	Т
444	Pogostemon benghalensis (Burm.f.) Kuntze	Lamiaceae	н
445	Pogostemon deccanensis (Panigrahi) Press	Lamiaceae	н
446	Pogostemon paniculatus (Willd.) Benth.	Lamiaceae	н
447	Polyalthia fragrans (Dalzell) Benth. & Hook. f.	Annonaceae	т
448	Polytrias indica (Houtt.) Veldkamp	Poaceae	G
449	Premna coriacea C.B.Clarke	Lamiaceae	С
450	Prunus ceylanica (Wight) Miq.	Rosaceae	т
451	Pseuderanthemum malabaricum Gamble	Acanthaceae	s

	Rao & Kris	nnamurthy	J 👘 TT
Family		Habit	

	Botanical name	Family	Habit
452	Psychotria dalzellii Hook.f.	Rubiaceae	S
453	Psychotria flavida Talbot	Rubiaceae	S
454	Psychotria nigra (Gaertn.) Alston	Rubiaceae	S
455	Psydrax dicoccos Gaertn.	Rubiaceae	Т
456	Pterocarpus marsupium Roxb.	Leguminosae	Т
457	Pterospermum diversifolium Blume	Sterculiaceae	т
458	<i>Rapanea wightiana</i> (Wall. ex A. DC.) Mez	Primulaceae	s
459	Rhynchospora wightiana (Nees) Steud.	Cyperaceae	н
460	Rhynchostylis retusa (L.) Blume	Orchidaceae	E
461	Rotala rotundifolia (BuchHam. ex Roxb.) Koehne	Lythraceae	н
462	Rubus fockei Gandhi	Rosaceae	С
463	Rungia pectinata (L.) Nees	Acanthaceae	н
464	Sacciolepis indica (L.) Chase	Poaceae	G
465	Salacia malabarica Gamble	Celastraceae	С
466	Salacia oblonga Wall.	Celastraceae	С
467	Santalum album L.	Santalaceae	Т
468	Sapindus trifoliatus L.	Sapindaceae	Т
469	Saprosma glomeratum (Gardner) Bedd.	Rubiaceae	s
470	Saraca asoca (Roxb.) Willd.	Leguminosae	Т
471	Sarcostigma kleinii Wight & Arn.	Icacinaceae	С
472	<i>Schefflera actinophylla</i> (Endl.) Harms	Araliaceae	с
473	Schefflera venulosa (Wight & Arn.) Harms	Araliaceae	с
474	Schefflera wallichiana (Wight & Arn.) Harms	Araliaceae	с
475	Schleichera oleosa (Lour.) Merr.	Sapindaceae	Т
476	Senecio bombayensis N.P.Balakr.	Asteraceae	н
477	Senna alata (L.) Roxb. *	Leguminosae	т
478	Senna hirsuta (L.) H.S.Irwin & Barneby	Leguminosae	н
479	Senna occidentalis (L.) Link	Leguminosae	н
480	Senna sophera (L.) Roxb.	Leguminosae	н
481	Senna tora (L.) Roxb.	Leguminosae	н
482	Sida rhombifolia L.	Malvaceae	н
483	Smilax zeylanica L.	Smilacaceae	С
484	Smythea bombaiensis (Dalzell) S.P.Banerjee & P.K.Mukh	Rhamnaceae	С
485	Solanum americanum Mill.	Solanaceae	н
486	Solanum lasiocarpum Dunal	Solanaceae	S
487	Solanum torvum Sw.	Solanaceae	н
488	Solanum viarum Dunal	Solanaceae	н
489	Solanum violaceum Ortega	Solanaceae	н
490	Solanum virginianum L.	Solanaceae	н
491	Sonchus oleraceus (L.) L.	Asteraceae	н
492	Sonerila rheedei Wall.	Melastomataceae	н
493	Spathodea campanulata P.Beauv. *	Bignoniaceae	т

Journal of Threatened Taxa | www.threatenedtaxa.org | 26 June 2021 | 13(7): 18853–18867

	Botanical name	Family	Habit
494	Spermacoce articularis L.f.	Rubiaceae	н
495	Spermacoce exilis (L.O.Williams) C.D.Adams ex W.C.Burger & C.M.Taylor	Rubiaceae	н
496	Spermacoce hispida L.	Rubiaceae	н
497	Spermacoce ocymoides Burm.f.	Rubiaceae	н
498	Sphaeranthus indicus L.	Asteraceae	н
499	<i>Sphagneticola trilobata</i> (L.) Pruski	Asteraceae	н
500	Stachytarpheta indica (L.) Vahl	Verbenaceae	н
501	Staurogyne zeylanica Kuntze	Acanthaceae	н
502	Stephania japonica (Thunb.) Miers	Menispermaceae	с
503	Sterculia guttata Roxb. ex G.Don	Malvaceae	т
504	Stereospermum tetragonum DC.	Bignoniaceae	Т
505	Streblus asper Lour.	Moraceae	Т
506	Strychnos colubrina L.	Loganiaceae	С
507	Strychnos nux-vomica L.	Loganiaceae	Т
508	Symplocos cochinchinensis (Lour.) S. Moore	Symplocaceae	т
509	Symplocos racemosa Roxb.	Symplocaceae	Т
510	Syzygium caryophyllatum (L.) Alston	Myrtaceae	т
511	Syzygium cumini (L.) Skeels	Myrtaceae	т
512	Syzygium gardneri Thwaites	Myrtaceae	т
513	Syzygium hemisphericum (Wight) Alston	Myrtaceae	т
514	Syzygium jambos (L.) Alston *	Myrtaceae	т
515	<i>Syzygium laetum</i> (BuchHam.) Gandhi	Myrtaceae	т
516	Syzygium zeylanicum (L.) DC.	Myrtaceae	Т
517	Tabernaemontana alternifolia L.	Apocynaceae	Т
518	Tabernaemontana divaricata (L.) R.Br. ex Roem. & Schult.	Apocynaceae	S
519	Tadehagi triquetrum (L.) H.Ohashi	Leguminosae	н
520	Tamilnadia uliginosa (Retz.) Tirveng. & Sastre	Rubiaceae	т
521	Taxillus ferrugineus (Jack) Bân	Loranthaceae	Р
522	Tectona grandis L.f. *	Verbenaceae	Т
523	Terminalia bellirica (Gaertn.) Roxb.	Combretaceae	т
524	Terminalia catappa L. *	Combretaceae	Т
525	Terminalia chebula Retz.	Combretaceae	Т
526	Terminalia paniculata Roth	Combretaceae	Т
527	Terminalia tomentosa Wight & Arn.	Combretaceae	т
528	Tetrastigma gamblei B.V.Shetty & P.Singh	Vitaceae	с
529	Tetrastigma sulcatum (P. Lawson) Gamble	Vitaceae	С
530	Thelepaepale ixiocephala (Benth.) Bremek.	Acanthaceae	S
531	<i>Themeda tremula</i> (Nees ex Steud.) Hack.	Poaceae	G

### Rao & Krishnamurthy

	Botanical name	Family	Habit
532	Themeda triandra Forssk.	Poaceae	G
533	Thespesia lampas (Cav.) Dalzell	Malvaceae	н
534	Thottea siliquosa (Lam.) Ding Hou	Aristolochiaceae	S
535	Thunbergia alata Bojer ex Sims	Acanthaceae	н
536	Thunbergia fragrans Roxb.	Acanthaceae	н
537	<i>Thunbergia grandiflora</i> (Roxb. ex Rottl.) Roxb. *	Acanthaceae	С
538	<i>Thunbergia mysorensis</i> (Wight) T.Anderson	Acanthaceae	С
539	<i>Tinospora malabarica</i> (Lam.) Hook. f. & Thomson	Menispermaceae	С
540	Tinospora sinensis (Lour.) Merr.	Menispermaceae	С
541	Tolypanthus lageniferus Tiegh.	Loranthaceae	Р
542	Tragia hispida Willd.	Euphorbiaceae	С
543	Trema orientalis (L.) Blume	Cannabaceae	Т
544	Trias stocksii Benth. ex Hook.f.	Orchidaceae	E
545	Trichosanthes tricuspidata Lour.	Cucurbitaceae	С
546	Tridax procumbens (L.) L.	Asteraceae	н
547	Triumfetta rhomboidea Jacq.	Malvaceae	н
548	Turpinia cochinchinensis (Lour.) Staphyleac		т
549	Turraea pubescens Hell.	Meliaceae	С
550	<i>Tylophora asthmatica</i> (L. f.) Wight & Arn.	Apocynaceae	С
551	Urena lobata L.	Malvaceae	н
552	Utricularia caerulea L.	Lentibulariaceae	н
553	Utricularia reticulata Sm.	Lentibulariaceae	н
554	Utricularia striatula Sm.	Lentibulariaceae	н
555	Vallaris solanacea (Roth) Kuntze	Apocynaceae	С
556	Vateria indica L.	Dipterocarpaceae	т
557	Ventilago denticulata Willd.	Rhamnaceae	С
558	<i>Ventilago maderaspatana</i> Gaertn.	Rhamnaceae	с
559	Vepris bilocularis Engl.	Rutaceae	т
560	Vincetoxicum pauciflorum (Wight & Arn.) Kuntze	Apocynaceae	с
561	Viscum angulatum B.Heyne ex DC.	Santalaceae	Р
562	Vitex leucoxylon L.f.	Lamiaceae	т
563	<i>Wendlandia thyrsoidea</i> (Roth) Steud.	Rubiaceae	т
564	Withania somnifera (L.) Dunal *	Solanaceae	н
565	Wrightia tinctoria R.Br.	Apocynaceae	т
566	Xylia xylocarpa (Roxb.) Taub.	Leguminosae	т
567	Xyris pauciflora Willd.	Xyridaceae	н
568	Zingiber cernuum Dalzell	Zingiberaceae	н
569	Ziziphus oenopolia (L.) Mill.	Rhamnaceae	с
570	Ziziphus rugosa Lam.	Rhamnaceae	т

T—Trees | H—Herb | S—Shrub | E—Epiphyte | C—Climber | P—Parasite | G—Grass | \*—introduced to the Agumbe region

# Flowering plants of Agumbe region, Western Ghats

Rao & Krishnamurthy

# Annexure 2. Threatened plants of Agumbe region of central Western Ghats, Karnataka (IUCN 2017).

	Botanical Name	Family	Habit	RET status
1	Actinodaphne wightiana (Kuntze) Noltie	Lauraceae	т	NT
2	<i>Adenia hondala</i> (Gaertn.) W.J.de Wilde	Passifloraceae	С	EN
3	<i>Aglaia lawii</i> (Wight) C.J.Saldanha	Meliaceae	т	R
4	<i>Ampelocissus indica</i> (L.) Planch.	Vitaceae	С	VU
5	Arenga wightii Griff.	Arecaceae	Т	VU
6	Aristolochia tagala Cham.	Aristolochiaceae	С	NT
7	Artocarpus hirsutus Lam.	Moraceae	Т	VU
8	Beilschmiedia dalzellii (Meisn.) Kosterm.	Lauraceae	т	NT
9	Casearia rubescens Dalzell	Salicaceae	т	NE
10	Celastrus paniculatus Willd.	Celastraceae	С	NT
11	Chonemorpha fragrans (Moon) Alston	Apocynaceae	С	NE
12	Cinnamomum malabatrum (Burm.f.) J.Presl	Lauraceae	т	NE
13	Dalbergia horrida (Dennst.) Mabb.	Leguminosae	с	NE
14	Dalbergia latifolia Roxb.	Leguminosae	Т	VU
15	<i>Derris benthamii</i> (Thwaites) Thwaites	Leguminosae	С	NT
16	Diospyros candolleana Wight	Ebenaceae	т	VU
17	Diospyros paniculata Dalzell	Ebenaceae	т	NT
18	Diospyros saldanhae Kosterm.	Ebenaceae	т	NE
19	<i>Dipterocarpus indicus</i> Bedd.	Dipterocarpaceae	т	EN
20	Drosera indica L.	Droseraceae	Н	LC
21	Embelia tsjeriam-cottam (Roem. & Schult.) A.DC.	Primulaceae	с	VU
22	Epipogium roseum (D.Don) Lindl	Orchidaceae	н	NE
23	<i>Garcinia gummi-gutta</i> (L.) Roxb.	Clusiaceae	т	NT
24	<i>Garcinia indica</i> (Thouars) Choisy	Clusiaceae	т	NE
25	<i>Garcinia morella</i> (Gaertn.) Desr.	Clusiaceae	т	NE
26	Glochidion zeylanicum (Gaertn.) A.Juss.	Phyllanthaceae	т	NE
27	Grewia heterotricha Mast.	Malvaceae	С	NE
28	Holigarna grahamii (Wight) Kurz	Anacardiaceae	т	NE

dls, Nd	111ataka (10CN 2017).			
29	Hopea canarensis Hole	Dipterocarpaceae	т	EN
30	Hopea parviflora Bedd.	Dipterocarpaceae	Т	EN
31	<i>Hopea ponga</i> (Dennst.) Mabb.	Dipterocarpaceae	т	EN
32	Hydnocarpus pentandrus (BuchHam.) Oken	Achariaceae	т	LC
33	Impatiens acaulis Arn.	Balsaminaceae	н	LC
34	Knema attenuata Warb.	Myristicaceae	т	LC
35	Kunstleria keralensis C.N.Mohanan & N.C.Nair	Leguminosae	с	EN
36	<i>Madhuca neriifolia</i> (Moon) H.J.Lam	Sapotaceae	т	EN
37	<i>Marsdenia raziana</i> Yogan. & Subr.	Apocynaceae	с	R
38	Memecylon malabaricum (C.B.Clarke) Cogn.	Melastomataceae	S	R
39	Mesua ferrea L.	Calophyllaceae	т	NT
40	Mimusops elengi L.	Sapotaceae	Т	NT
41	<i>Myristica dactyloides</i> Gaertn.	Myristicaceae	т	NT
42	Myristica malabarica Lam. Myristicaceae		т	VU
43	Nilgirianthus ciliatus (Nees) Bremek	Acanthaceae	S	NE
44	<i>Nothopegia beddomei</i> Gamble	Anacardiaceae	т	NT
45	<i>Persea macrantha</i> (Nees) Kosterm.	Lauraceae	т	VU
46	<i>Pittosporum dasycaulon</i> Miq.	Pittosporaceae	т	NT
47	Salacia malabarica Gamble	Celastraceae	С	EN
48	Salacia oblonga Wall.	Celastraceae	С	VU
49	Santalum album L.	Santalaceae	т	VU
50	Saraca asoca (Roxb.) Willd.	Leguminosae	Т	VU
51	Smilax zeylanica L.	Smilacaceae	С	LC
52	Symplocos cochinchinensis (Lour.) S. Moore	Symplocaceae	т	NT
53	Tabernaemontana alternifolia L.	Apocynaceae	т	NE
54	<i>Thottea siliquosa</i> (Lam.) Ding Hou	Aristolochiaceae	S	NT
55	<i>Tinospora sinensis</i> (Lour.) Merr.	Menispermaceae	с	NE
56	Vateria indica L.	Dipterocarpaceae	т	CR
57	Vepris bilocularis Engl.	Rutaceae	т	NT
58	Vitex leucoxylon L.f.	Lamiaceae	т	R

CR—Critically Endangered | EN—Endangered | VU—Vulnareble; |NT—Near Threatened | R—Rare | LC—Least concern | NE—Not Evaluated.



Journal of Threatened Taxa | www.threatenedtaxa.org | 26 June 2021 | 13(7): 18868–18877 ISSN 0974-7907 (Online) | ISSN 0974-7893 (Print) https://doi.org/10.11609/jott.5603.13.7.18868-18877 #5603 | Received 07 December 2019 | Final received 01 September 2020 | Finally accepted 31 May 2021

# Population assessment and habitat distribution modelling of the threatened medicinal plant *Picrorhiza kurroa* Royle ex Benth. in the Kumaun Himalaya, India

Naveen Chandra 10, Gajendra Singh 20, Shashank Lingwal 30, M.P.S. Bisht 40 & Lalit Mohan Tewari 50

<sup>1–4</sup> Uttarakhand Space Application Centre, Upper Aamwala, Nalapani, Uttarakhand 248008, India.

<sup>5</sup> Department of Botany, D.S.B Campus, Kumaun University, Nainital, Uttarakhand 263001, India.

<sup>1</sup>bhattnaveen857@gmail.com (corresponding author), <sup>2</sup>gajendrawat@yahoo.com, <sup>3</sup>shashank.lingwal@yahoo.in, <sup>4</sup>mpbisht@gmail.com,

<sup>5</sup> I\_tewari@rediffmail.com

**Abstract:** Kumaun Himalaya is a home to various threatened medicinal and aromatic plants. *Picrorhiza kurroa* is a threatened medicinal plant useful in curing many diseases in Indian Himalayan region. Due to overharvesting from the wild its population is decreasing at an alarming rate. The present study attempted to assess its availability and predict highly suitable areas for in situ conservation in the alpine region of Kumaun. Availability of *P. kurroa* across various meadows was evaluated through rapid mapping exercise. MaxEnt model was used to predict the geographical distribution of the species using various environmental and physiographic parameters, and 29 primary distribution points. The results reveal that potential habitat of *P. kurroa* is located near forest fringes. Of the 3,828km<sup>2</sup> area (vegetated) of the alpine region of Kumaun, about 202km<sup>2</sup> is recorded highly suitable, 489km<sup>2</sup> less suitable and the rest not suitable for the species. It is also revealed that Napalchu nala, Panchachuli base, Chhipla Kedar, Rongkong, Ralam, Milam, Dwali, and Pindari areas are highly suitable areas for distribution of *P. kurroa*.

Keywords: Distribution, Kumaun Himalaya, medicinal plant, population.

#### Editor: Anonymity requested.

Date of publication: 26 June 2021 (online & print)

**OPEN ACCESS** 

(D)

Citation: Chandra, N., G. Singh, S. Lingwal, M.P.S. Bisht & L.M. Tiwari (2021). Population assessment and habitat distribution modelling of the threatened medicinal plant *Picrorhiza kurroa* Royle ex Benth. in the Kumaun Himalaya, India. *Journal of Threatened Taxa* 13(7): 18868–18877. https://doi.org/10.11609/jott.5603.13.7.18868-18877

**Copyright:** © Chandra et al. 2021. Creative Commons Attribution 4.0 International License. JoTT allows unrestricted use, reproduction, and distribution of this article in any medium by providing adequate credit to the author(s) and the source of publication.

Funding: This research work was supported by the funding received from GB Pant National Institute of Himalayan Environment and Sustainable Development (GBPNIHESD) under the National Mission on Himalayan Studies (NMHS) program (NMHS/SG-2016/009) Ministry of Forests and Climate Change (MoEF&CC), Government of India.

Competing interests: The authors declare no competing interests.

Author details: MR. NAVEEN CHANDRA is PhD scholar. His research interest focuses on plant ecology, taxonomy and geospatial monitoring of threatened plants. DR. GALENDRA SINGH is a Scientist in Uttrakhand Space Application Centre (USAC) at Forestry and Climate change division. His research interest include plant taxonomy, forest ecology, spatial environment monitoring, natural resource management and biodiversity conservation. MR. SHASHANK LINGWAL is Scientist in USAC. He is working on the areas of geospatial modelling, computer graphics and application. PROF. M.P.S. BISHT is Director of USAC. His research interest include environment geology and natural resource management. PROF. L.M. TEWARI is professor in department of botany, KU, Nainital. Medicinal plants, plant taxonomy, ethnobotany, vegetation ecology and biodivesity conservation are his major research interest.

Author contributions: NC contributed for site selection, field survey, data collection, analysis and finalization of the manuscript. GS has help in the field work, data evaluation, continuous review and finalization of manuscript. SL has participated in field work and compilation of data. MPS has constantly guided the work and provide all the necessary technical support and preparation of manuscript. LM assisted in the field work and analysis of data.

Acknowledgements: We thank the director, Uttarakhand Space Application Centre (USAC), Dehradun for providing the required facilities. Thanks, is also due to the chairman and member secretary, Uttarakhand State Biodiversity Board (UKSBB), Dehradun for guidance and support. The financial support from the GB Pant National Institute of Himalayan Environment and Sustainable Development (GBPNIHESD) under the National Mission on Himalayan Studies (NMHS) program (NMHS/SG-2016/009) of Ministry of Forests and Climate Change (MoEF&CC), Government of India is duly acknowledged.



Utarakhand Space Application Centre Department of Information & Science Technology Government of Utlarakhand

# Population assessment and habitat distribution modelling of Picrorhiza kurroa

# INTRODUCTION

Picrorhiza kurroa (Scrophulariaceae; vernacular name Kutki) (Image 1) is a perennial herb confined to alpine region of the Himalaya. The species is native to India, Nepal, Bhutan, China, Tibet, and Pakistan. In India, P. kurroa is naturally distributed from Kashmir to Sikkim in the subalpine to alpine region between 3,000-5,300 m (Chettri et al. 2005). It prefers rocky crevices and grows on moist, rocky slopes in organic rich soil. It is used either as an adulterant or as a substitute for the Indian Gentian Gentiana kurroo. Odour of the stem is slight and unpleasant, taste is very bitter and long lasting, and it has a high demand in the herbal market (Dutt 1928; Ved & Goraya 2008). A drug named picroliv (iridoid glycoside fraction of roots and rhizomes) containing at least 60% of 1:1.5 mixture of picroside-I and kutkoside) has been developed for the treatment of acute and chronic hepatitis, and healthy carriers (Dhawan 1993). In addition, it is used in liver and stomach medicines and prescribed for treatment of respiratory and allergic diseases (Sarin 2008). Consequently, P. kurroa is among the top 15 traded plant species in India in terms of economic value (Ved & Goraya 2008).

In recent times exploitation of P. kurroa has become a flourishing business for illegal collectors. Uncontrolled exploitation, along with other factors including habitat destruction, overgrazing and increasing tourism activities in habitats, are responsible for the dwindling of wild populations, which provide over 90% of the market demand of P. kurroa. Obtaining 1kg of dry weight P. kurroa requires uprooting 300 to 400 individual plants (Unival et al. 2009). Indiscriminate, unscientific harvesting and lack of organized cultivation of the plant has threatened its status in the wild, and it is listed as an endangered species by IUCN (Nayar & Shastri 1990). The conservation assessment and management prioritization (CAMP 2003) workshop on medicinal plants of northwestern Himalayan states held in Shimla also declared P. kurroa as endangered in Jammu & Kashmir and Himachal Pradesh, while its status in Uttarakhand was declared as critically endangered. In the recent past, the consumption of P. kurroa in different sectors in India was estimated at 415 metric ton/year (Ved & Goraya 2008). In 1980, 1.47 metric tons of P. kurroa were extracted from Himachal Pradesh, and this figure was 10 times higher in 1990 (Sharma 1995). A similar pattern was reported from the Gori Valley, Uttarakhand, where about 5 metric tons of P. kurroa was extracted by 12 villages in 2001 (Virdi 2004)

The species is being collected from almost all the alpine

Image 1. Picrorhiza kurroa

meadows of the state for personal and commercial use; however, information concerning species distribution and availability across meadows is limited. Identification of suitable habitats for the reintroduction of species is the next logical step in conservation efforts. Thus the present study was designed to address i) the status of P. kurroa natural populations and ii) the distribution of this species in the Kumaun Himalaya.

# **MATERIAL AND METHODS**

#### Study area

This study was undertaken in the alpine region of the Kumaun Himalaya, part of the central Indian Himalayan region (IHR), a major habitat of glacial and non-glacial herbs above 3,000m. The area lies between 29.716-30.816N latitude and 79.716-81.083E longitude, and



18869

Chandra et al. 670

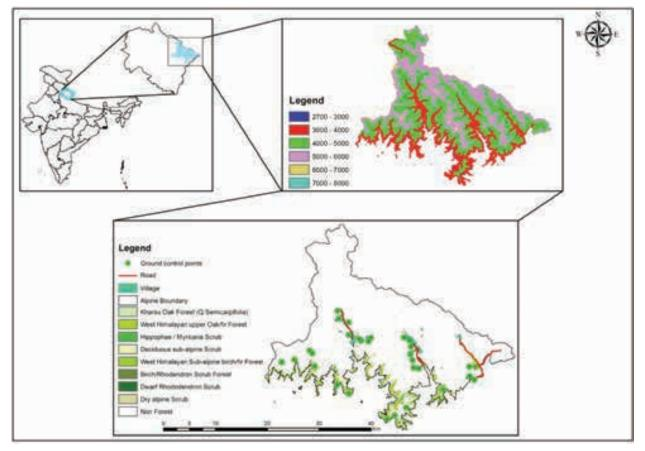


Figure 1. Study area geographical characteristic.

forms an interior most region. It is bounded by Chamoli district on the west, Tibet on the north, Nepal on the east, and Almora on the south. The total area covered between 3,000 to 5,300 m altitude is 4,617km<sup>2</sup>. For the present study about 30 alpine meadows were surveyed. Major vegetation, road, village, altitude, and sample points are illustrated in Figure 1. These sites are under heavy snow cover for 4 to 6 months during winter, and maximum daytime air temperature reaches 25°C during the summer, followed by nearly freezing temperatures at night. Six major vegetation formations occur in the alpine region of Uttarakhand: tall forbs, short forbs or mixed herbaceous formations, matted shrubs/shrubberies, Danthonia grasslands, Kobresia sedge meadow, and cushioned vegetation (Rawat 2005). The maximum area is represented by Danthonia grassland (252.3km<sup>2</sup>), followed by herbaceous meadows (159.3km<sup>2</sup>) (Padalia et al. 2018). The region has nearly 40 small and large glaciers and many high-altitude lakes. Pindari, Gori, Kali, Dhauli, and Ramganga are rivers of glacial origin of this region, which harbours flora that are quite different from the flora of other areas.

#### **METHODS**

Fieldwork in the alpine region is conducted from June to September, when most of the area is snow-free and plant blooming allows for easy identification. Intensive field surveys were conducted in 30 alpine meadows during 2016–19. Representative populations were found in 15 meadows, and where sizes were estimated using the rapid mapping exercise (RME) technique. Transects 500m long having 10 plots (5m circle) at every 50m interval were laid to assess major habitat types. Within each 5m circular plot, four quadrats of 1×1 m in north, east, west, and south (NEWS) directions were laid to assess the population of *P. kurroa* (Figure 2). About 30 to 40 plots were laid in each site where *P. kurroa* has been recorded.

# Occurrence data and environmental variables

About (29) well distributed primary and secondary occurrence records of *Picrorhiza kurroa* were collected through field surveys and literature surveys (viz., herbarium survey of Forest Research Institute (DD) Dehradun, Botanical Survey of India (BSD), Kumaun Population assessment and habitat distribution modelling of Picrorhiza kurroa

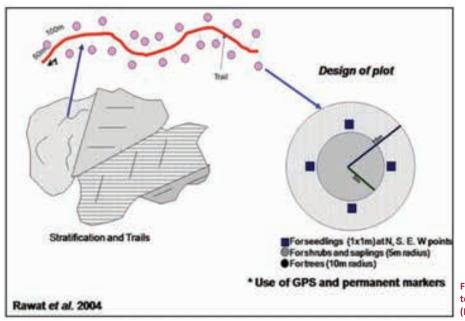


Figure 2. Rapid mapping exercise technique for estimation of MAPs (Rawat et al. 2004).

University Nainital (KU), Wildlife Institute of India (WII), and Regional Ayurvedic Research Institute (RARI) Thapla, Ranikhet), and from published literature.

The environmental variables used in this study were 25 predictors, 19 of them (bio layers) downloaded from the WorldClim v1.4 dataset at resolution of 2.5 arc-minutes (http://www. worldclim.org/bioclim). To find out the habitat suitability of the species, we used variables that included digital elevation model (DEM), slope, aspect, Euclidean distance from drainage, forest type and degradation (camping site), along with bioclimatic variables. Layers were rescaled at 1km spatial resolution (30 arc-second).

### Species distribution modelling

We used a maximum entropy model (MaxEnt version 3.3.3; Phillips et al. 2006) and pixel dimension of 250×250 m grid cell, as it performs better with small sample sizes relative to other methods (Elith et al. 2006; Pearson et al. 2007). MaxEnt (Phillips et al. 2006) uses presence only data to predict the distribution of a species based on the theory of maximum entropy. The program attempts to estimate a probability distribution of species occurrence that is closest to uniform while still subject to environmental constraints (Elith et al. 2011). The maximum number of background points was 10,000. Linear or quadratic or product, categorical threshold and hinge features were used with the values 0.050, 0.250, 1.000, and 0.500, respectively. To reduce model overfitting and over-prediction, regularization

multiplier value was set to 0.1 (Phillips et al. 2004) with 5,000 iterations and the rest of the values were kept as default (Yang et al. 2013). We selected 75% data for model training and 25% for model testing, keeping other values as default. Jackknife analyses were performed to determine variables that reduce the model reliability when omitted. Area under the receiving operator curve (AUC) were used to evaluate model performance, where AUC value ranges between 0 and 1, of which 1 indicates the ideal model (i.e., AUC value near to 1 indicate good predictive power of model). The model with the highest AUC value was considered the best performer (Swets 1988). To validate the model robustness, we executed 20 replicated model runs for the species with a threshold rule of 10 percentile training presence. In the replicated runs, we employed a cross-validation technique where samples were divided into replicate folds and each fold was used for test data. Other parameters were set to default as the program is already calibrated on a wide range of species datasets (Phillips & Dudík 2008).

# **RESULT AND DISCUSSION**

#### Distribution of P. kurroa

Among 30 surveyed meadows of the Kumaun region, about 25 showed presence of *Picrorhiza kurroa* and 15 meadows had representative population sizes. Of the 15 populations assessed, seven were present in grassy slopes, five in *Rhododendron* forest margins, two in

Chandra et al.

Sites	Lattitude	Longitude	Altitude (m)	Slope (°)	Aspect	Habitat
Kuti	30.298636	80.751549	3000–3600	25–30	SE	Grassy slopes
Ralam	30.302094	80.263975	3200–3700	30–34	NW	Rhododendron forest margin
Milam	30.428777	80.167999	3000–3300	30–35	SW	Grassy slopes
Martoli	30.355871	80.213086	3400–3600	30–35	SE	Grassy slopes
Burfa	30.374958	80.189717	3100–3400	25–35	SE	Grassy slopes
Gunji	30.185613	80.863236	3200–3800	20–30	NW	Betula-Taxus forest
Panchachuli	30.218561	80.504378	3100-3300	30–38	SE	Grassy slopes
Napalchu Nala	30.175536	80.839672	3000–3200	30–40	NW	Grassy slopes
Laspa	30.291611	80.202882	3100-3200	25–40	SW	Rhododendron forest margin
Bilju	30.403455	80.173656	3150-3360	25–30	SW	Juniperus mixed forest
Dwali	30.180867	80.007178	3000–3150	25–35	SW	Juniperus mixed forest
Phurkia	30.214633	80.001388	3100–3200	25–30	NW	Rhododendron forest margin
Pindari	30.248124	80.000129	3200–3400	30–40	SE	Grassy slopes
Sunderdunga	30.191111	79.911033	3200–3800	25–30	NW	Rhododendron forest margin
Devikund	30.193395	79.890615	3900–4400	30–40	NW	Rhododendron forest margin

Table 1. Site characteristics of the selected populations of P. kurroa.

Juniperus mixed forest, and one in *Betula-Taxus* forest. Maximum populations were found in the northwestern aspect (6), followed by south-east (5) and south-west (4) between 3,000–3,900 m (Table 1).

# Population structure and habitat preference of *P. kurroa*

In general, Picrorhiza kurroa mostly prefers matted/ mixed shrub, herbaceous meadows and Danthonia grassy slope habitats. Population status across different meadows ranged 0.6-3.8 individuals/m<sup>2</sup> (Table 2). Of the 15 representative meadows, 13 had more than 1.0 individuals/m<sup>2</sup>. The low density and frequency across the meadows showed low availability of this species. During the present investigation, P. kurroa was distributed in Laspa, Gunji, Bilju, Martoli, Ganghar, Milam, Kutti, Ralam, Johar, Panchachuli, & Napalchunala in Pithoragarh District and Devikund, Sunderdunga, Dwali, Phurkia, & Pindari in Bageshwar District. Phytosociological analysis revealed that P. kurroa grows gregariously in moist, rocky slopes as well as in organic rich soil. Past studies reported that moist rocky slopes and under scrub habitats of >3,600m altitudes showed highest density (Unival et al. 2002; Semwal et al. 2007). The maximum density was 3.8 individuals/ m<sup>2</sup> in Panchachuli and 3.2 individuals/m<sup>2</sup> in Laspa, while

minimum density was observed in Phurkia and Johar (0.64 individuals/m<sup>2</sup>) areas. Low frequency and density shows that this species is rare and adapted to specific microhabitats.

Some habitat-based studies assert that *P. kurroa* has restricted and localized distribution in its native range. In alpine region of Gori Valley, its mean density was reported 3.89 individuals/m<sup>2</sup> having highest in moist rocky slopes (12.92 individuals/m<sup>2</sup>) and least in grassy slopes (0.085 individuals/m<sup>2</sup>). It is completely absent in the undulating and marsh meadows (Uniyal et al 2002). Degree of constancy (measure of omnipresence of a species in a given community) for *P. kurroa* was measured as 'often' in three sites 'mostly' in two sides and 'seldom' in 10 pockets having poor occurrence.

# Habitat suitability

Habitat variables including slope, aspect, temperature, precipitation, drainage, altitude, and forest type were used along with bioclimatic variables to predict suitable sites for *P. kurroa*. Of the total geographical area of the Kumaun Himalaya, MaxEnt predicted 202km<sup>2</sup> as highly suitable and about 489km<sup>2</sup> as less suitable, and the rest not suitable (Figure 3). The threshold value training (0.91) and test (0.86) was close to 1, thereby showing the high accuracy of the model

# Population assessment and habitat distribution modelling of *Picrorhiza kurroa*

	Location	Density (individuals/ m²)	Frequency (%)	Abundance	A/F ratio	Degree of constancy
1.	Kutti	1.3	60	7.1	0.11	seldom
2.	Ralam	1.5	50	3.0	0.06	seldom
3.	Milam	0.6	40	1.5	0.03	seldom
4.	Martoli	2.4	50	4.8	0.09	often
5.	Burfa	1.8	30	6	0.2	often
6.	Gunji	1.8	60	3.0	0.05	seldom
7.	Panchachuli	3.8	50	7.6	0.15	mostly
8.	Napalchu Nala	1.2	50	2.4	0.04	mostly
9.	Laspa	3.2	40	9.7	0.24	often
10.	Bilju	2.4	60	4.0	0.06	seldom
11.	Dwali	1.4	60	2.3	0.03	seldom
12.	Phurkia	0.6	30	2.0	0.06	seldom
13.	Pindari	1.9	40	2.5	0.06	seldom
14.	Sunderdunga	1.8	50	3.6	0.07	seldom
15	Devikund	1.6	50	3.2	0.06	seldom

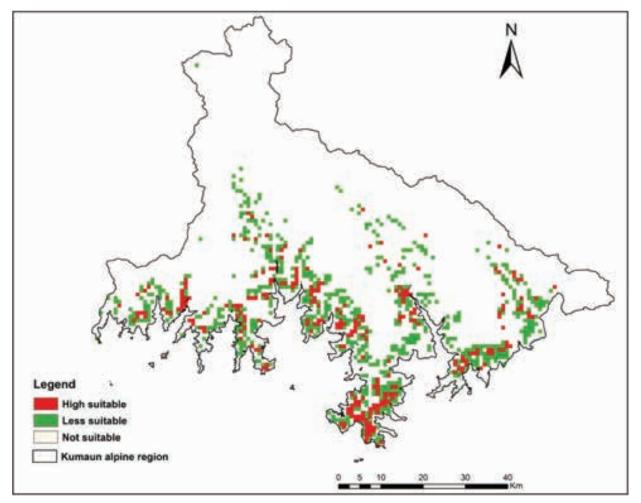


Figure 3. Habitat suitability of Picrorhiza kurroa

Chandra et al.

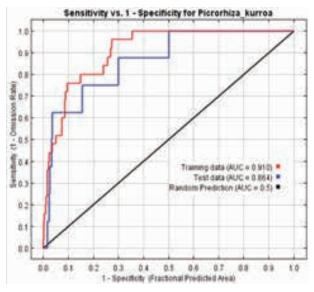


Figure 4. Receiver operating characteristic curve with area under curve (AUC).

(Figure 4).

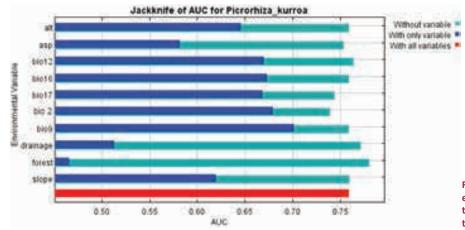
The observed and predicted *P. kurroa* sites were mostly in forest fringes (42%) followed by grassy (30%) and rocky slopes (23%), with slopes between 15° and 30° in south-west and north-west aspects being highly preferred. Among the various environmental variables used for the prediction of distribution, mean diurnal range (Bio2 59.3%) and precipitation of driest quarter (bio17 10.9%) showed the maximum contribution, followed by aspect, forest and annual precipitation (bio12), which contributed 10.7%, 8.3%, and 4.4%, respectively. The Jackknife test showed that Bio2 (mean temperature of driest quarter) and bio17 (precipitation of driest quarter (bio 17) were the two most important predictors of *P. kurroa* when used independently (Figure 5).

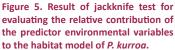
#### Variables response to habitat suitability

Response curves show the quantitative relationship between environmental variables and the logistic probability of presence (also known as habitat suitability), and they deepen the understanding of the ecological niche of the species. The responses of 10 variables to the habitat suitability of P. kurroa are illustrated in Figure 6. According to the response curves, the suitable elevation range is 2,700-4,000m, which records that P. kurroa mainly grows at altitudes within this range on grassy slopes and Rhodododendron campanulatum scrub margins. Altitude usually is a key eco-factor for local plant distribution. The slopes of all sample points were lower than 38°, with P. kurroa preferring 30-38° slope. The probability of presence was close to zero when altitude, slope, mean diurnal range (bio 2), precipitation of wettest quarter (bio 16), precipitation of driest quarter (bio 17) and mean temperature of driest guarter (bio 9) were less than 2,400m, 15°, 17°c, 320mm, 53mm, and -15°c, respectively. According to the suitability grade, the suitable distribution area (probability 0.8) for P. kurroa requires mean diurnal range, precipitation of wettest quarter, precipitation of driest quarter, mean temperature of driest quarter to be 6-7 °C, 850-900 mm, 132-138 mm, and 30-38 °C, respectively. It was also found that forest fringe, moist rocks and Danthonia grassy slopes were the prefered habitats for *P. kurroa*.

# DISCUSSION

In the Indian Himalayan region, a large number of studies have been carried out on ecology, systematics, and inventorisation of phytodiversity (Dhar et al. 1997; Samant et al. 2002; Joshi & Samant 2004); however, a few studies are available on population ecology and





#### Population assessment and habitat distribution modelling of Picrorhiza kurroa

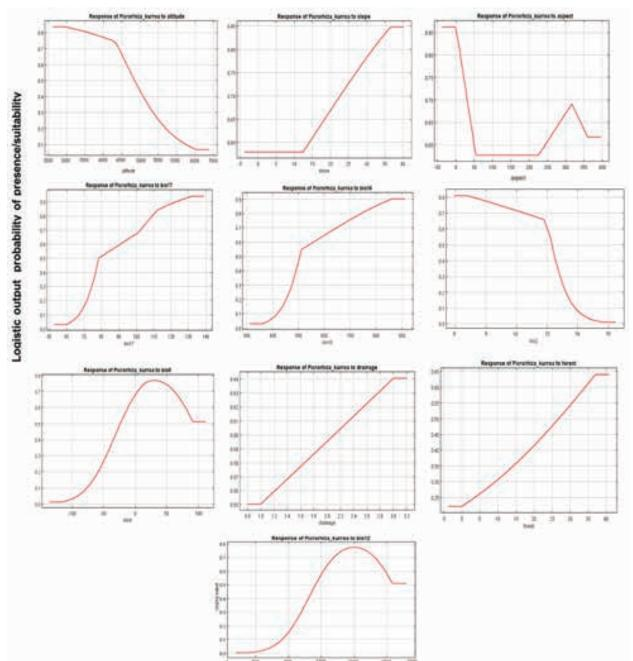


Figure 6. Response curves for environmental predictors in the species distribution model for P. kurroa.

ecological niche modelling (ENM) (Ray et al. 2011; Adhikari et al. 2012; Barik & Adhikari 2012; Yang et al. 2013; Samant & Lal 2015) in the region. Of the total vegetated area (3,828km<sup>2</sup>) between 3,000–5,300 m, 202km<sup>2</sup> are highly suitable for *P. kurroa*. Habitats most suitable to this species are in the northwestern part of the Kumaun region, endowed with high rainfall during the rainy season. Habitat modelling illustrated that Napalchunala, Panchachuli base, Chhipla Kedar, Rongkong, Ralam, Milam, Dwali, and Pindari have prime habitats for *P. kurroa*. These areas would act as an in situ conservation area for the species and could be used for natural assisted regeneration sites. Field based surveys reveal that *P. kurroa* have more suitable habitats near the treeline of Himalayan Birch *Betula utilis* forests, *Rhododendron campanulatum*, and *Danthonia* grassy slopes. The species was mostly present in shrub canopy (40%) followed by *Danthonia* grassy slopes (35%) and

Chandra et al.

rocky slopes (25%). The species was more frequent in areas having >20° slopes and south-west and north-west. Superimposing the predicted map on high-resolution satellite images (LISS-IV and Cartosat-2 merge product) revealed that mosaic of habitats are more suitable for this species.

The abundance of the *P. kurroa* across the meadows is low. Only four meadows, viz., Panchachuli, Laspa, Bilju, and Martoli had a density over 2.0 individuals/ m<sup>2</sup>. Overall, the highest density was recorded on moist *Danthonia* grassy slopes. Low population density may be due to overexploitation for medicinal purposes, poor regeneration, low seed germination, habitat loss, and anthropogenic pressure. The maximum numbers of populations (7) were represented by grassy slopes habitat indicating that such habitats form the best platform for the overall development of the species. The high density of species in grassy slopes and *Rhododendron* forest margin habitats indicated that such habitat is suitable for the germination of seeds and development of seedlings.

It is also observed that population of P. kurroa was low in sites close to shepherds' camps and high in areas where collection was negligible. Threat assessment indicates this species is being diminished day by day. Owing to various anthropogenic activities and their intensity, the species is locally common hence designated as locally common heavy pressure (LCHP). Among the habitat suitability classes, three classes, i.e., high, moderate and less suitability classes can be considered for the reintroduction (conservation) of the species. The model output result predicted that ecological niche coincides with the literature and field geographical distribution. Better population status of the species in areas of higher model thresholds such as Panchachuli, Laspa, Bilju, and Martoli revealed that these areas have suitable conditions for the persistence of species. For the in situ and ex situ conservation, mass multiplication of species through seeds and awareness and active participation of local people, communitybased organizations, non-government organizations, and forest department are essentially required.

#### CONCLUSION

The study provides comprehensive information on population and habitat distribution of *P. kurroa*. Meagre information exists on the ecology, distribution, and population status of *P. kurroa* in the wild, and its populations and habitats are diminishing at alarming rate. P. kurroa has been listed among top 20 species prioritized for conservation and development keeping in view the status in the wild, sensitivity to anthropogenic impacts and its increasing demand in the market. Of the total vegetated area above 3,000m in the Kumaun, only 5.27% is highly suitable for the species; however, another 12.8% (489km<sup>2</sup>) is less suitable, which includes meadows with excessive anthropogenic pressure and degradation. The observations on population, habitat distribution and threat status of P. kurroa illustrate that although suitable habitats were present in different locations, this species is restricted to very few sites with comparatively low population. Highly suitable sites less are accessible due to excessive livestock grazing and trampling and uprooting plants for medicinal purpose or marketing by local inhabitants. If immediate steps for management and regulation in collection are not taken, this species will be extinct from many localities in the near future.

Although P. kurroa is categorised as critically endangered, there is no management plan for conservation due to lack of related information and exploitation of species continues from the wild through unscientific manner. In nature, the species preferred moist, rocky slopes, and organic rich soil for rich populations. Therefore, for the domestication of the species, moist sites preferably north-west facing slopes would be more appropriate. Besides this, long term monitoring of P. kurroa is needed having specific conservation plots in the wild across meadows. Similarly, areas already reported to be rich in population of P. kurroa should be marked as control sites for future monitoring and repeated sampling. The strengthening of medicinal plant conservations areas established in the region would not only conserve and multiply medicinal and aromatic plants, but also will protect soil erosion and original habitats of the plants.

### REFERENCES

- Adhikari, D., S.K. Barik & K. Upadhaya (2012). Habitat distribution modelling for reintroduction of *Ilex khasiana* Purk., a critically endangered tree species of northeastern India. *Ecological Engineering* 40: 37–43.
- Barik, S.K. & D. Adhikari (2012). Predicting the geographical distribution of an invasive species (*Chromolaena odorata* L. (King) & HE Robins) in the Indian subcontinent underclimate change scenarios. Invasive alien plants: an ecological appraisal for the Indian subcontinent, 77–88pp.
- Chauhan, N.S. (1998). Endangered ayurvedic pharmacopoeial plant resources of Himachal Pradesh. In: Kaushik, P. (ed.). Indigenous Medicinal Plant including Microbes and Fungi. Today and Tomorrows Printers, New Delhi, 350pp.

#### Population assessment and habitat distribution modelling of Picrorhiza kurroa

- Chettri, N., E. Sharma & S.D. Lama (2005). Non-timber forest produces utilization, distribution and status in a trekking corridor of Sikkim, India. Lyonia 8: 89–101.
- **CAMP (2003).** Threat assessment and management prioritization of selected medicinal plants of Western Himalayan states, India. Conservation Assessment of Medicinal Plants Workshop, Shimla. Organized by FRLHT, May 22–26, Bangalore, India.
- Dhar, U., R.S. Rawal & J. Upreti (2000). Setting priorities for conservation of medicinal plants-A case study in the Indian Himalaya. *Biological Conservation* 95: 57–65.
- Dhar, U., R.S. Rawal & S.S. Samant (1997). Structural diversity and representativeness of forest vegetation in a protected area of Kumaun Himalaya, India. *Implications for Biodiversity Conservation* 6: 1045–1062.
- Dhawan, B.N. (1993). Plant Based Pharmaceuticals in Developing Countries", Current R & D High Lights, Central Drug Research Institute, Lucknow.
- Dutt, N.P. (1928). Commercial Drugs of India. Thacker Spink, Calcutta, India.
- Elith, J., C.H. Graham, R.P. Anderson, M. Dudik, S. Ferrier, A, Guisan, R.J. Hijmans, F. Huettmann, J.R. Leathwick & A. Lehmann (2006). Novel methodsimprove prediction of species' distributions from occurrence data. *Ecography* 29: 129–151.
- Elith, J., S.J. Phillips, T. Hastie, M. Dudík, Y. Chee, C.J. Yates (2011). A statistical explanation of maxent for ecologists. *Diversity and Distribution* 17: 43–57.
- Fielding, A.H & J.F. Bell (1997). A review of methods for the measurement of prediction errors in conservation presence/ absence models. *Environment Conservation* 24: 38–49.
- Joshi, H.C. & S.S. Samant (2004). Assessment of forest vegetationand prioritization of communities for conservation in apart of Nanda Devi Biosphere Reserve, West Himalaya, India. *International Journal* of Sustainable Development World 11: 326–336.
- Kaul, M.K. & K. Kaul (1996). Studies on medico-ethnobotany, diversity, domestication and utilization of *Picrorhiza kurrooa*, pp. 333–348.
   In: Handa, S.S. & M.K. Kaul (eds.). Supplement to cultivation and utilization of medicinal plants, Jammu. CSIR.
- Nayar, M.P. & A.R.K. Sastry (1997). Red Data Book of Indian Plants (Vol. I-III). Botanical Survey of India, Calcutta, India.
- Padalia, H., A. Bushra, G. Singh, S. Nandy, I.D. Rai & G.S. Rawat (2018). Spatial patterns of plant functional types and environmental proxies of plant richness in alpine region of Western Himalaya, India. *Biodiversity and Conservation* 28: 2221–2244. https://doi. org/10.1007/s10531-018-1664-1
- Pearson, R.G., C.J. Raxworthy, M. Nakamura & A.T. Peterson (2007). Predicting species distributions from small numbers of occurrence records: atest case using cryptic geckos in Madagascar. *Journal of Biogeography* 34: 102–117.
- Phillips, S.J., R.P. Anderson & R.E. Schapire (2006). Maximum entropy modelling of species geographic distributions. *Ecological Modelling* 190: 231–259.

- Rawat, G.S., B.S. Adhikari & S. Chandola (2004). A Manual for rapid inventory and mapping of Medicinal and Aromatic plants in Uttaranchal. Medicinal and Aromatic Plants Board, Govt. of Uttaranchal.
- Rawat, G.S. (2005). Alpine Meadows of Uttarakhand. Bishen Singh Mahendra Pal Singh, Dehradun
- Sarin, Y.K. (2008). Principal Crude Herbal Drugs of India. An Illustrated Guide to Important Largely Used and Traded Medicinal Raw Materials of Plant Origin. Bishen Singh Mahendra Pal Singh, Dehradun, India.
- Samant, S.S. & M. Lal (2015). Diversity, distribution, Ecological Niche Modeling and economic importance of Bamboo species in North Western and Western Himalaya, pp. 1–20. In: Tewari, V.P., R.K. Verma & G.S. Goraya (eds.). *HillBamboos: An important resource for improving rural livelihoods*. Himalayan Forest Research Institute, Shimla.
- Semwal, D.P., P.P. Saradhi, B.P. Nautiyal & A.B. Bhatt (2007). Current status, distribution and conservation of rare and endangered medicinal plants of Kedarnath Wildlife Sanctuary, Central Himalayas, India. *Current Science* 92(12): 1733–1738.
- Shah, N.C. (1975). Prospects of botanical drugs from hill districts of Uttar Pradesh, India. Drugs 12: 17–20.
- Subrat, N. (2002). Ayurvedic and herbal products industry: An overview. Paper presented at the Workshop on Wise Practices and Experimental Learning in the Conservation and Management of Himalayan Medicinal Plants. Kathmandu, Nepal, 15–20 December 2002. Available from corresponding author of this article.
- Swets, J.A. (1988). Measuring the accuracy of diagnostic systems. *Science* 240: 1285–1293.
- Uniyal, A., S.K. Uniyal & G.S. Rawat (2009). Status and extraction patterns of *P.kurroa* Royle ex Benth. in alpine meadows of western Himalaya. *Indian Journal of Forestry* 32(4): 569–574.
- Uniyal, A., S.K. Uniyal & G.S. Rawat (2011). Commercial extraction of *Picrorhiza kurroa* Royle ex Benth. in the western Himalaya. *Mountain Research and Development* 31: 201–208.
- Uniyal, S.K., A. Awasthi & G.S. Rawat (2002). Current status and distribution of commercially exploited medicinal and aromatic plants in upper Gori valley, Kumaon Himalaya, Uttaranchal. *Current Science* 82(10): 1246–1252.
- Virdi, M. (2004). Wild plants as resource: New opportunities or last resort? Some dimensions of the collection, cultivation and trade of medicinal plants in the Gori Basin, pp. 41–54. In: Alam, G. & J. Belt (eds.). Searching Synergy Stakeholder Views on Developing a Sustainable Medicinal Plant Chain in Uttaranchal, India. Royal Tropical Institute Bulletin No. 359. Royal Tropical Institute, Amsterdam, The Netherlands.
- Ved, D.K. & G.S. Goraya (2008). Demand and Supply of Medicinal Plants in India. BSMPS, D. Dun, and FRLHT, Bangalore, India.
- Yang, X.Q., S.P.S. Kushwaha, S. Saran, J. Xu & P.S. Roy (2013). Maxent modeling for predicting the potential distribution of medicinal plant, *Justicia adhatoda* L. in Lesser Himalayan foothills. *Ecological Engineering* 51: 83–87.



0.0

Journal of Threatened Taxa | www.threatenedtaxa.org | 26 June 2021 | 13(7): 18878–18887

ISSN 0974-7907 (Online) | ISSN 0974-7893 (Print)

https://doi.org/10.11609/jott.6978.13.7.18878-18887

#6978 | Received 11 December 2020 | Final received 12 February 2021 | Finally accepted 09 June 2021

# Occurrence of gilled fungi in Puducherry, India

Vadivelu Kumaresan <sup>1</sup>, Chakravarthy Sariha <sup>2</sup>, Thokur Sreepathy Murali <sup>3</sup> & Gunasekaran Senthilarasu <sup>4</sup>

<sup>1,2</sup> Department of Botany, Kanchi Mamunivar Government Institute for Postgraduate Studies and Research, Puducherry 605008, India.
<sup>3</sup> Department of Biotechnology, Manipal School of Life Sciences, Manipal Academy of Higher Education, Manipal, Karnataka 576104, India.
<sup>4</sup> Weikfield Foods Private Ltd., Jamadar Hills Road, Bakori, Pune, Maharashtra 412207, India.

<sup>1</sup>vkumaresan36@gmail.com (corresponding author), <sup>2</sup>sariha.cm@gmail.com, <sup>3</sup>murali.ts@manipal.edu, <sup>4</sup>senthilarasug28@gmail.com

Abstract: Thirty-three species of gilled fungi belonging to 23 genera and 14 families were recorded from Puducherry, southern India. *Agaricaceae* were represented by eight species, followed by *Psathyrellaceae* (5), *Lyophyllaceae* & *Marasmiaceae* (3 each), *Hymenogastraceae*, *Pleurotaceae*, *Pluteaceae*, & *Polyporaceae* (2 each), and *Biannulariaceae*, *Bolbitiaceae*, *Omphalotaceae*, *Schizophyllaceae*, *Strophariaceae*, & *Tricholomataceae* (1 each). Fourteen species of agarics are new reports from Puducherry. *Chlorophyllum rhacodes*, *Lactocollybia epia*, *Leucoagaricus meleagris*, and *Schizophyllum commune* were widely distributed. Phylogenetic relationships of the abundant species *C*. *rhacodes*, *L. epia*, and *L. meleagris* were inferred by maximum likelihood method.

Keywords: Agarics, Agaricaceae, mushrooms, phylogeny, southern India, taxonomy.

Editor: Anonymity requested.

Date of publication: 26 June 2021 (online & print)

**OPEN ACCESS** 

0 0

Citation: Kumaresan, V., C. Sariha, T.S. Murali & G. Senthilarasu (2021). Occurrence of gilled fungi in Puducherry, India. *Journal of Threatened Taxa* 13(7): 18878–18887. https://doi.org/10.11609/jott.6978.13.7.18878-18887

**Copyright:** <sup>©</sup> Kumaresan et al. 2021. Creative Commons Attribution 4.0 International License. JoTT allows unrestricted use, reproduction, and distribution of this article in any medium by providing adequate credit to the author(s) and the source of publication.

Funding: VK thanks UGC SERO (MRP-2192/06; MRP-6365/16) for financial assistance.

Competing interests: The authors declare no competing interests.

Author details: DR. VADIVELU KUMARESAN is an Assistant Professor of Botany at Kanchi Mamunivar Govt. Institute for Postgraduate Studies and Research (Autonomous), Puducherry. He has been working on the diversity of macrofungi in Puducherry and other parts of southern India and fungal endophytes of various groups of plants. MS. SARIHA CHARKRAVARTHY is a Research Scholar pursuing Ph.D. in Botany with interest in macrofungal diversity and heavy metal detoxification by plants. DR. THOKUR SREEPATHY MURALI is working as an Associate Professor in Manipal School of Life Sciences, Manipal Academy of Higher Education. His research interests include understanding the diversity of micro and macrofungi, infectious microbes and fungal secondary metabolites. DR. GUNASEKARAN SENTHILARASU is an expert in gilled fungal identification who has worked extensively in southern as well as western parts of India including forests of Western and Eastern Ghats. Presently he is working on cultivation of white button mushrooms.

Author contributions: VK—carried out field trips to various places in Puducherry to record gilled fungi. He did the major part of morphological and microscopic characterization of gilled fungi and wrote the manuscript. SC—Ph.D. scholar carrying out research work under the supervision of Dr. Vadivelu Kumaresan helped in sampling gilled fungi and carrying out part of microscopic analysis. TSM—sequenced the ITS region of three gilled fungi and carried out phylogenetic analysis. SG—assisted in identifying and describing some of the species of agarics mentioned in the present study.

Acknowledgements: VK thanks Dr. M. Sangararadje, Director, Dr. B.K. Nayak, Head of the Department of Botany, KMGIPSR, Puducherry for facilities and encouragement, and UGC SERO (MRP-2192/06; MRP-6365/16) for financial assistance.



## INTRODUCTION

Gilled fungi belonging to Agaricales Underw. constitute ~10% of fungal species described so far (Kirk et al. 2008). It has been assumed that India hosts onethird of the global fungal taxa (Manoharachary et al. 2005) and hence there is an urgent need to document fungi in the unexplored parts of this country covering all possible habitats and seasonal variations. This will help in maintaining the germplasm of these important fungi, as well as to screen these macrofungi for their unique and versatile metabolic potential.

Gilled fungi in Puducherry have not been extensively studied. Studies on the diversity of macrofungi in adjacent areas are by Mani & Kumaresan (2009a,b). Thirty species of white-spored agarics have been reported from Puducherry (Kumaresan et al. 2011), although their identity was not confirmed by phylogenetic inferences. With the rapid deterioration of natural habitats due to human activity, it has become imperative to record these fungi before they become extinct. The study becomes even more interesting considering the fact that these basidiomata are ephemeral, especially the gilled fungi. Moreover, scientists have taken recourse to molecular techniques for identification of these poorlystudied organisms. Many Indian species are called after their North American or European lookalikes (Cannon & Kirk 2007). Sequencing the internal transcribed spacer region for as many fungi as possible from different regions will help immensely in creating or adding to the existing sequence database, to resolve the identities of species complexes and uncover new taxa.

# MATERIALS AND METHODS

Basidiomata were sampled during the rainy season of 2007–2009 and 2016–2019 from different places in Puducherry, located 160 km south of Chennai on the southeastern coast of India. The area has a tropical climate and receives a mean annual rainfall of around 126 cm during the north-east monsoon in the months of October–December. During collection, photographs of fresh specimens were taken and morphological characters of fresh basidiomata such as colour (Kornerup & Wanscher 1978), size, and gill attachment were recorded in the field (Senthilarasu & Kumaresan 2018). Dried basidiomata were sealed in zip lock polythene covers after labeling for further microscopic studies. Samples are maintained in the mushroom herbarium collection in the Department of Botany, Kanchi Mamunivar Government Institute for Postgraduate Studies and Research, Puducherry, India.

#### **Microscopic examination**

Thin hand-made sections of the pileus and gills were taken and revived in 5–10 % KOH and stained with phloxine (1 %). Microscopic features were recorded following Largent (1977). Approximately, 30 basidiospores sections were measured, excluding the apiculus. The spore quotient (Q) was obtained by dividing the mean length by the mean width in profile view.

# **DNA extraction and PCR amplification**

Few nuclear ribosomal internal transcribed spacer sequences are available for a majority of the species observed here, thus we isolated whole genomic DNA and amplified the ITS sequence to compare it with available sequences in the NCBI database.

The pure fungal culture of *Leucoagaricus meleagris* was inoculated onto potato dextrose agar and grown for 10 days at 26 °C, and the mycelia were processed for genomic DNA isolation (Paranetharan et al. 2018). Dried basidiomata of *Chlorophyllum rhacodes* and *Lactocollybia epia* were processed for genomic DNA isolation following the method of Gardes & Bruns (1993). Using the fungal specific primers ITS1F (CTTGGTCATTTAGAGGAAGTAA) and ITS4B (CAGGAGACTTGTACACGGTCCAG) (Gardes & Bruns 1993), a PCR reaction was performed to amplify the internal transcribed spacer (ITS) region. The PCR mix consisted of PCR buffer, forward and reverse primers (10  $\mu$ M each), dNTPs (4 mM), Taq Polymerase (1 U), DMSO (1 %), MgCl, (25 mM) and genomic DNA (10–25 ng).

The PCR amplification was performed as follows: 95 °C for 10 min, 30 cycles of 95 °C for 30 s, 55 °C for 30 s and 72 °C for 60 s; and 72 °C for 10 min. The PCR products were purified and sequenced using ABI 3130 genetic analyzer using primers ITS1F and ITS4B.

### **Phylogenetic analyses**

Sequences were compared using NCBI Blast. Sequences with significant matches were selected and aligned using ClustalW (Thompson et al. 1994), checked visually and edited as required, and evolutionary trees were inferred using the maximum likelihood approach (Kimura 1980) using MEGA v6.06 (Tamura et al. 2013). Bootstrap analysis (1,000 replicates) was performed to calculate the branch support (Felsenstein 1985).

# RESULTS

A total of 33 species of gilled fungi from 23 genera in 14 families were recorded from Puducherry. Of these, eight species from four genera belonged to *Agaricaceae*, constituting the dominant family among the 14 agaric families. *Psathyrellaceae* was represented by five species from three genera, *Lyophyllaceae* by three species from one genus and *Marasmiaceae* by three species from three genera, and *Hymenogastraceae*, *Pleurotaceae*, *Pluteaceae*, and *Polyporaceae* by two species each (Table 1, Images 1–3).

#### TAXONOMY

*Agaricus endoxanthus* Berk. & Broome, J. Linn. Soc., Bot. 11(no. 56): 548 (1871).

Pileus 40–90 mm diam., convex to plano-convex with broad umbo, dark brown (6E8) to henna brown (7E8) at disc, fading towards margin, pileus easily peeling off, surface dry, appressed fibrillose, margin decurved, entire. Lamellae free, crowded, reddish-brown (8D6), edge smooth. Stipe 45–100 × 5–13 mm, central, terete, broadened towards base, white, greyish-brown (5D3) near base, fleshy fibrous, hollow, surface smooth. Annulus superior, membranous, large. Basidiospores 4.5–6.0 × 3–4.5  $\mu$ m, Q= 1.46, ovoid to ellipsoid, brown, thick-walled.

On ground, in groups. (PY096).

Agaricus trisulphuratus Berk., Ann. Mag. nat. Hist., Ser. 5 15: 386 (1885).

Pileus 20–30 mm diam., globoso-campanulate to convex, surface with cadmium orange (5A8) to salmon orange (6C4) with thick pulverulent veil, later fading away, margin appendiculate. Lamellae free, dark henna brown (7E8), crowded. Stipe 25–45 × 2–4 mm, terete, equal, surface below the annulus concolorous with the pileus and covered by pulverulent veil. Annulus superior, fugacious. Basidiospores  $4.5-6.5 \times 3-4 \mu m$ , Q= 1.53, ovoid to ellipsoid, brown, thick-walled.

On ground, solitary. (PY109).

Agrocybe manihotis Pegler, Kew Bull. 21(3): 508 (1968).

Pileus 30 mm diam., convex, greyish–orange (5B3), smooth, margin decurved, entire. Lamellae adnexed, brownish grey (5C2), crowded. Stipe 45 × 5 mm, central, concolorous with the pileus, cartilagenous, smooth. Spore-print brown. Basidiospores  $10.5-12 \times 6.5-7.5$  $\mu$ m, Q= 1.61, ellipsoid, thick-walled with truncated germ pore, brown. Pleurocystidia pyriform,  $32-45 \times 16-20$  Table 1. Gilled fungal species recorded from Puducherry, India.

Family	Genus	Species
Agaricaceae	Agaricus	Agaricus endoxanthus Berk. & Broome
		Agaricus trisulphuratus Berk.
	Chlorophyllum	Chlorophyllum molybdites (G. Mey.) Massee*
		Chlorophyllum rhacodes (Vittad.) Vellinga*
	Leucoagaricus	Leucoagaricus meleagris (Gray)
		Singer Leucoagaricus serenus (Fr.) Bon & Boiffard*
	Leucocoprinus	Leucocoprinus birnbaumii (Corda) Singer*
		Leucocoprinus cepistipes (Sowerby) Pat.*
Biannulariaceae	Macrocybe	Macrocybe lobayensis (R. Heim) Pegler & Lodge
Bolbitiaceae	Panaeolus	Panaeolus cyanescens Sacc.*
Hymenogastraceae	Gymnopilus	Gymnopilus subtropicus Hesler
	Naucoria	Naucoria conicopapillata (Henn.) Sacc.*
Lyophyllaceae	Termitomyces	Termitomyces clypeatus R. Heim
		Termitomyces microcarpus (Berk. & Broome)
		R. Heim* <i>Termitomyces striatus</i> (Beeli) R. Heim*
Marasmiaceae	Crinipellis	Crinipellis megalospora Singer*
	Lactocollybia	Lactocollybia epia (Berk. & Broome) Pegler*#
	Tetrapyrgos	Tetrapyrgos nigripes (Fr.) E. Horak*
Omphalotaceae	Marasmiellus	Marasmiellus confluens (Pers.) J.S. Oliveira
Pleurotaceae	Hohenbuehelia	Hohenbuehelia atrocoerulea (Fr.) Singer*
	Pleurotus	Pleurotus ostreatus (Jacq.) P. Kumm.*
Pluteaceae	Volvariella	Volvariella hypopithys (Fr.) Shaffer*
		Volvariella volvacea (Bull.) Singer*
Polyporaceae	Lentinus	Lentinus cladopus Lév.*
		Lentinus squarrosulus Mont.*
Psathyrellaceae	Coprinopsis	Coprinopsis lagopus (Fr.) Redhead, Vilgalys & Moncalvo
	Parasola	Parasola plicatilis (Curtis) Redhead, Vilgalys & Hopple
	Psathyrella	Psathyrella candolleana (Fr.) Maire
		Psathyrella glaucescens Dennis
		Psathyrella obtusata (Pers.) A.H. Sm.
Schizophyllaceae	Schizophyllum	Schizophyllum commune Fr.*
Strophariaceae	Agrocybe	Agrocybe manihotis Pegler
Tricholomataceae	Lepista	Lepista hyalodes (Berk. & Broome) Pegler*#

<sup>\*</sup>The species have already been recorded with brief descriptions in Kumaresan et al. (2011). The remaining species are recorded for first time from Puducherry. "Incertae sedis.





Image 1. A–Agaricus endoxanthus | B–Agaricus trisulphuratus | C–Gymnopilus subtropicus | D&E–Leucocoprinus meleagris | F– Marasmiellus confluens | G–Macrocybe lobayensis. © Vadivelu Kumaresan.

 $\mu$ m, Cheilocystidia broadly clavate to cylindric, 24–30 × 8–10  $\mu$ m.

On ground along the grass, solitary. (PY1746).

**Coprinopsis lagopus** (Fr.) Redhead, Vilgalys & Moncalvo, in Redhead, Vilgalys, Moncalvo, Johnson & Hopple, Taxon 50(1): 229 (2001).

Pileus 30–45 mm diam., plano-convex to plane, initially yellowish-brown (5D8) at the disc, becoming brown (6E8), brownish-orange (5C5, 5C4) towards margin, surface dry, margin plane, crenate, plicatestriate. Lamellae adnate, subdistant, width 3 mm, teak brown (6F5), edge smooth. Stipe 30–55 × 2–4 mm, central, terete, with slightly bulbous base (10 mm diam.), white, surface with striations and superficial pruinose scales, cartilagenous, hollow, small collar like ring at the base. Rhizomorphs present. Spore-print black. Basidiospores 9.5–12 × 5.5–7  $\mu$ m, Q= 1.78, ellipsoid to elongate-ellipsoid, truncated by apical germ-pore, black, smooth.

Scattered, on ground. (PY098).

*Gymnopilus subtropicus* Hesler, Mycol. Mem. 3: 41 (1969).

Pileus 20–60 mm diam., convex to plane, apricot yellow (5B6) fading towards the margin to butter yellow (4A5), squamulose at the disc reddish-brown (9E8), greyish ruby (12D7) in young, surface dry, margin decurved, entire. Lamellae adnate with decurrent tooth, close, greyish-orange (5B4), gill edge smooth, lamellulae of 5 lengths, width 5 mm. Stipe 30–50 × 3–8 mm, terete, hollow, butter yellow (4A5), base hygrophanous to reddish-brown (9F8), fleshy fibrous, striate due to appressed scales. Spore-print brownish-orange. Basidiospores  $5.5-8 \times 4-5 \mu m$ , Q = 1.51, ellipsoid, brown, verruculose.

On palm trunk, in groups. (PY119).

Leucoagaricus meleagris (Gray) Singer, Lilloa 22: 422 (1951) [1949].

Pileus 25–35 mm diam., convex to expanded convex, broadly parabolic when young, dark brown (8F8) at the disc, white towards the margin, surface pruinose, margin decurved, entire. Lamellae free, white, crowded. Stipe  $60-110 \times 5-8$  mm, central, terete, expanding towards the base, fleshy fibrous, smooth, solid. Annulus superior. Spore-print white. Basidiospores  $6-8 \times 5-6 \mu$ m, Q= 1.53, broadly ellipsoid to ellipsoid, slightly truncated with germ-pore, hyaline, dextrinoid with a thickened wall, guttulate. Pleurocystidia absent. Chielocystidia 25–45 × 10–15 µm ellipsoid to short cylindric with pronounced

mucronate apex.

Kumaresan et al.

On decaying wood, in groups and scattered. (PY19111).

*Macrocybe lobayensis* (R. Heim) Pegler & Lodge, in Pegler, Lodge & Nakasone, Mycologia 90(3): 498 (1998).

Pileus 50–120 mm diam., convex, white, plane, dry, margin decurved, entire. Lamellae adnate, whitish to cream, crowded. Stipe 40–100 × 15–35 mm, central, white, fleshy fibrous, smooth, solid. Spore-print white. Basidiospores 4–6 × 3–4.5  $\mu$ m, Q = 1.32, broadly ellipsoid to ellipsoid, thin-walled, hyaline.

On ground, on soil root interface, solitary. (PY19126).

*Marasmiellus confluens* (Pers.) J.S. Oliveira, in Oliveira, Vargas-Isla, Cabral, Rodrigues & Ishikawa, Mycol. Progr. 18(5): 734 (2019).

Pileus 15–25 mm diam., convex to plane, dry, reddish brown (9E8) at the disc, brown (6D8) towards the margin, margin decurved, striate. Lamellae adnexed, white to yellowish-white (1A2), crowded. Stipe 25–60 × 2–3 mm, central to slightly eccentric, concolorous with the pileus, terete to compressed. Spore-print white. Basidiospores 5–6.5 × 2–3  $\mu$ m, Q= 2.34, elongate to cylindric, nearly fusoid, hyaline, inamyloid. Pleurocystidia absent. Chielocystidia 32–40 × 3.5–5.5  $\mu$ m, cylindric to subfusoid, flexuous, often somewhat lobed and diverticulate.

On leaf litter in groups, scattered. (PY1931).

Panaeolus cyanescens Sacc., Syll. fung. (Abellini) 5: 1123 (1887).

Pileus 20–35 mm diam., convex to conico-convex, disc brownish-grey (5C3), yellowish-white (4A2) to yellowishgrey (4B2), towards margin, surface dry, smooth, becoming bluish-green on bruising, margin decurved, entire. Lamellae adnate to adnexed, close, yellowishbrown (5D8) to raw umber (5F8). Stipe 50–60 × 2–3 mm, terete, equal, yellowish white (4A2) to yellowishgrey (4B2), cartilaginous, hollow, surface superficially pruinose, bluish-green on bruising. Basidiospores 11.5–  $14 \times 7-8.5 \mu m$ , Q = 1.65, lenticular, limoniform in faceview, elongate-ellipsoid in side view, blackish-brown, smooth apically truncated by a germ-pore.

On soil and decaying litter, in groups. (PY092).

*Parasola plicatilis* (Curtis) Redhead, Vilgalys & Hopple, in Redhead, Vilgalys, Moncalvo, Johnson & Hopple, Taxon 50(1): 235 (2001).

Pileus 20–25 mm diam., membranous, convex to plane, greyish-yellow (4B5) at the disc, grooves orange white (6A2), olive brown (4D8) elsewhere, surface dry,



Image 2. A—Psathyrella obtusata | B—Panaeolus cyanescens | C—Chlorophyllum rhacodes | D—Crinipellis megalospora | E— Termitomyces clypeatus. © Vadivelu Kumaresan.

plicate striate, margin plane, crenate. Lamellae free, brownish grey (4D2), subdistant. Stipe  $85-100 \times 1-2$  mm, central, terete, white, cartilagenous, smooth, inserted. Basidiospores  $11.5-14.5 \times 8.5-10.5 \mu$ m, Q= 1.47, lenticular, ellipsoid in side view, with abaxially inclined germ-pore, black, smooth.

Solitary, on ground. (PY065).

*Psathyrella candolleana* (Fr.) Maire, in Maire & Werner, Mém. Soc. Sci. Nat. Maroc. 45: 112 (1937).

Pileus 20–35 mm diam., convex to broadly companulate, brown (6E8) to brownish-orange (5C4), margin appendiculate. Lamellae adnexed, dark brown (9F7), crowded. Stipe 40–70 × 3–4 mm, central, white, terete, smooth, hollow. Spore-print dark brown. Basidiospores 6–7.5 × 3.5–4.5  $\mu$ m, Q= 1.69, ellipsoid to elongate ellipsoid, with a truncated end, smooth, dark brown. Pleurocystidia absent. Chielocystidia 20–30 × 7–12  $\mu$ m, cylindric with rounded apex.



Image 3. A—Leucocoprinus birnbaumii | B—Schizophyllum commune | C—Lepista hyalodes | D—Lentinus squarrosulus. © Vadivelu Kumaresan.

On ground, in groups and scattered. (PY101).

*Psathyrella glaucescens* Dennis, Kew Bull. 15(1): 128 (1961).

Pileus 10–40 mm diam., conico-convex to convex, pale orange (5A3) to brownish-orange (6C4), margin white to light grey (1C3), surface dry, smooth, margin appendiculate. Lamellae adnate, brownish-orange (7C4) to greyish red (8C4). Stipe  $30-70 \times 2-4$  mm, white, silky fibrillose, cartilaginous, hollow. Basidiospores  $6.5-8 \times 4-5 \mu$ m, Q = 1.63, ellipsoid, purplish-brown, apically truncated by a germ-pore.

On ground, in groups. (PY003).

*Psathyrella obtusata* (Pers.) A.H. Sm., Contr. Univ. Mich. Herb. 5: 55 (1941).

Pileus 15–40 mm diam., convex to broadly campanulate, cinnamon brown (6D6) at the disc, brownish-orange (6C4) elsewhere, dry, smooth, margin decurved, plane and uplifted, striate at extreme margin, crisped. Lamellae adnate, close, greyish-orange (6B3). Stipe 25–35 × 1–2 mm, terete, equal, white, cartilagenous, smooth, hollow, inserted. Basidiospores  $6.5-8 \times 5-6 \mu m$ , Q= 1.31, broadly ellipsoid to ellipsoid, truncated by an apical germ pore.

On ground, in groups and scattered. (PY108).

Kumaresan et al.

000

*Termitomyces clypeatus* R. Heim, Bull. Jard. bot. État Brux. 21: 207 (1951).

Pileus 40–70 mm diam., convex to expanded convex with a spiniform perforatium, broadly parabolic when young, surface dark brown (7F8) at the disc, fading towards the margin, smooth, margin decurved, entire. Lamellae adnexed to free, pinkish white (8A2), crowded. Stipe 50–60 × 8–10 mm, central, terete, expanding towards the base, fleshy fibrous, smooth, solid. Pseudorrhiza present. Spore-print pink. Basidiospores  $5-7 \times 3-4 \mu m$ , Q= 1.62, ellipsoid to elongate ellipsoid, hyaline, guttulate. Pleurocystidia pyriform. Chielocystidia subglobose.

On soil, solitary to scattered. (PY1878).

#### Phylogenetic analysis

The sequences obtained from Chlorophyllum rhacodes, Leucoagaricus meleagris and Lactocollybia epia have been deposted in GenBank with the accession numbers MT229200, MT229202, KU320581, respectively. We constructed maximum likelihood trees to compare our sequences to understand their phylogenetic relationship with related sequences from the database (Figures 1-3). The phylogenetic tree generated using ITS dataset for *C. rhacodes* and related species included 28 nucleotide sequences. The tree with the highest likelihood (-2549.8398) is depicted (Figure 1). For constructing the tree, all positions with less than 95 % site coverage were eliminated and the final dataset included 537 positions. The ITS sequence of C. rhacodes from this study (MT229200) was placed in the same subclade containing sequence belonging to ITS sequence of C. rhacodes isolated from Gorakhpur, India (MH820354) with 100 % support. The maximum likelihood tree generated for ITS sequence of L. meleagris and its other related species included 17 nucleotide sequences. The tree with the highest likelihood (-1609.0537) is depicted (Figure 2). The final dataset included 604 positions after removing all positions with less than 95 % site coverage. Our isolate (MT229202) clustered in the same subclade with other L. meleagris isolate (GQ249888) from Rajasthan, India with 100 % bootstrap support. For L. epia and its related isolates, the maximum likelihood tree generated included 20 nucleotide sequences and the tree with the highest likelihood (-3410.7721) is shown (Figure 3). The final dataset included 412 positions after removing all positions with less than 95 % site coverage. Our isolate (KU320581) clustered together with L. epia (MN523272), an isolate obtained from China, and showed 100 % bootstrap support.

# DISCUSSION

Puducherry does not have any major forest, but there are patches of tropical dry evergreen forest and small areas of sacred groves and mangroves (Ponnuchamy et al. 2013). Therefore, not much litter deposition occurs to create conditions favourable for litter fungi. Studies on the occurrence of agarics in Puducherry resulted in recording more gilled fungi from soil as substrate including A. endoxanthus, A. trisulphuratus, C. molybdites, C. rhacodes, L. serenus, P. cyanescens, three species of Termitomyces, V. hypopithys, C. lagopus, P. plicatilis, three species of Psathyrella, A. manihotis, L. hyalodes, and M. lobayensis. Most of the dark-spored species recorded in the present study were reported by Natarajan & Raman (1983) in tropical dry evergreen forest areas. This shows that forest type plays an important role in determining agaric species composition (Küffer& Senn-Irlet 2005). The 10 dark-spored species along with four white-spored ones recorded in the present study are reported for the first time from Puducherry (Table 1). Among the three species of Psathyrella sampled in the present study, P. candolleana is known to be widely distributed (Manjula 1983; Natarajan et al. 2005; Farook et al. 2013; Amandeep et al. 2015a). Interestingly, a total of 53 species of Psathyrella have been recorded from India (Amandeep et al. 2015a); however, P. glaucescens and P. obtusata recorded in the present study have so far not been reported from southern India. Similarly, the genus Termitomyces, one of the mushrooms of tribal importance (Varghese et al. 2010), was represented by three species, of which T. microcarpus has been reported widely (Karun & Sridhar 2013).

Vellinga (2002) based on similarities in morphology and molecular studies transferred a few species previously placed in Macrolepiota Singer or Lepiota (Pers.) Gray, into Chlorophyllum. Most of the Chlorophyllum species occur in arid habitats in subtropical to tropical regions (Ge et al. 2018). In India, C. rhacodes is known to be widely distributed and recorded as Macrolepiota rhacodes earlier (Manjula 1983; Amandeep et al. 2015b). We found C. rhacodes to occur in a number of places in Puducherry and the identity of the species was confirmed through ITS sequence analysis by constructing maximum likelihood based phylogenetic tree (Figure 1). Interestingly, phylogenetic analysis of ITS sequences from two species which occurred widely in Puducherry showed that L. meleagris (Syn: Leucocoprinus meleagris) (Figure 2) clustered with L. meleagris reported from Rajasthan, India while L. epia (Figure 3) formed a tight cluster with L. epia reported earlier from China.

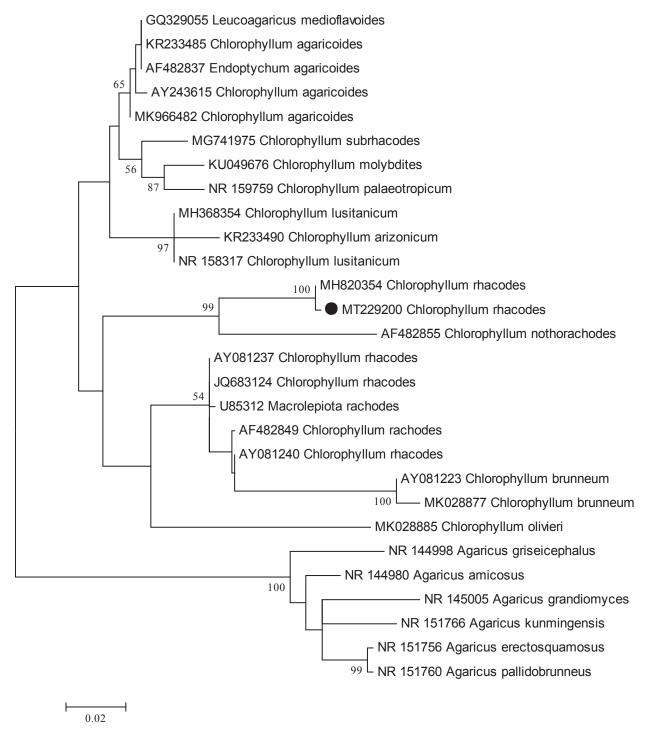


Figure 1. Phylogenetic relationship of *Chlorophyllum rhacodes* (MT229200) inferred from ITS sequences analysis by maximum likelihood method.

# REFERENCES

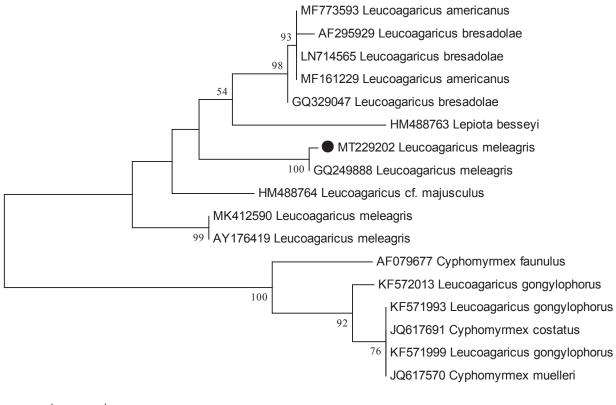
Amandeep, K., N.S. Atri & K. Munruchi (2015a). Psathyrella (Psathyrellaceae, Agaricales) species collected on dung from Punjab, India. Current Research in Environmental & Applied Mycology 5(2): 128–137. https://doi.org/10.5943/cream/5/2/6

Amandeep, K., N.S. Atri & K. Munruchi (2015b). A Checklist of

Coprophilous Agarics of India. *Current Research in Environmental* & *Applied Mycology* 5(4): 322–348. https://doi.org/10.5943/cream/5/4/3

- Cannon, P.F. & P.M. Kirk (2007). Fungal Families of the World. CABI, UK, 456pp.
- Farook, V.A., S.S. Khan & P. Manimohan (2013). A checklist of agarics (gilled mushrooms) of Kerala State, India. *Mycosphere* 4: 97–131.

Kumaresan et al.



0.01

Figure 2. Phylogenetic relationship of *Leucoagaricus meleagris* (MT229202) inferred from ITS sequences analysis by maximum likelihood method.

- Felsenstein, J. (1985). Confidence limits on phylogenies: An approach using the bootstrap. *Evolution* 39: 783–791.
- Gardes, M. & T.D. Bruns (1993). ITS primers with enhanced specificity for basidiomycetes – application to the identification of mycorrhizae and rusts. *Molecular Ecology* 2: 113–118.
- Ge, Z.-W., A. Jacobs, E.C. Vellinga, P. Sysouphanthong, R. van der Walt, C. Lavorato, Y.-F. An & Z.L. Yang (2018). A multi-gene phylogeny of *Chlorophyllum* (Agaricaceae, Basidiomycota): new species, new combination and infrageneric classification. *MycoKeys* 32: 65–90. https://doi.org/10.3897/mycokeys.32.23831
- Karun, N.C. & K.R. Sridhar (2013). Occurrence and distribution of *Termitomyces* (Basidiomycota, Agaricales) in the Western Ghats and on the west coast of India. *Czech Mycology* 65: 233–254.
- Kimura, M. (1980). A simple method for estimating evolutionary rate of base substitutions through comparative studies of nucleotide sequences. *Journal of Molecular Evolution* 16: 111–120.
- Kirk, P.M., P.F. Cannon, D.W. Minter & J.A. Stalpers (2008). Ainsworth & Bisby's Dictionary of the Fungi, 10th Edition. CABI, Wallingford.
- Kornerup, A. & J.H. Wanscher (1978). *Methuen Handbook of Colour*. 3rd edition. Eyre Methuen, London.
- Küffer N. & B. Senn-Irlet (2005). Influence of forest management on the species richness and composition of wood-inhabiting basidiomycetes in Swiss forests. *Biodiversity and Conservation* 14: 2419–2435.
- Kumaresan, V., R. Veeramohan & T. Ganesan (2011). Diversity of white-spored agarics in Puducherry. *Journal of Mycology and Plant Pathology* 41: 518–523.
- Largent, D.L. (1977). How to identify Mushrooms to genus I: Macroscopical Features. Mad Rivers Press, Eureka, USA, 85pp.
- Mani, S. & V. Kumaresan (2009a). Occurrence of macrofungi on

the Coromandel coast of Tamil Nadu, southern India. *Journal of Threatened Taxa* 1(1): 54–57. https://doi.org/10.11609/JoTT. o1773.54-7

- Mani, S. & V. Kumaresan (2009b). Diversity and distribution of macrofungi in the man-made Pitchandikulam Forest of Tamil Nadu, southern India. *Journal of Threatened Taxa* 1(6): 340–343. https:// doi.org/10.11609/JoTT.02129.340-3
- Manjula, B. (1983). A revised list of the agaricoid and boletoid basidiomycetes from India and Nepal. *Proceedings of the Indian Academy of Sciences (Plant Sciences)* 92: 81–213.
- Manoharachary, C., K. Sridhar, R. Singh, A. Adholeya, T.S. Suryanarayanan, S. Rawat & B.N. Johri (2005). Fungal biodiversity: distribution, conservation and prospecting of fungi from India. *Current Science* 89: 58–71.
- Natarajan, K., V. Kumaresan & K. Narayanan (2005). A checklist of Indian agarics and boletes (1984–2002). *Kavaka* 33: 61–128.
- Natarajan, K. & N. Raman (1983). South Indian Agaricales: A preliminary study on some dark spored species. Bibliotheca Mycologica Vol 89. J. Cramer, Germany, 203pp.
- Paranetharan, M.S., N. Thirunavukkarasu, T. Rajamani, T.S. Murali & T.S. Suryanarayanan (2018). Salt-tolerant chitin and chitosan modifying enzymes from *Talaromyces stipitatus*, a mangrove endophyte. *Mycosphere* 9: 215–226.
- Ponnuchamy, R., A. Pragasam, S. Aravajy, P. Patel, L. Das & K. Anupama (2013). A floristic study on herbs and climbing plants at Puducherry, South India: an approach to biodiversity conservation and regeneration through eco-restoration. *Check List* 9: 555–600.
- Senthilarasu, G. & V. Kumaresan (2018). Mushroom Characterization: Part I – Illustrated Morphological Characteristics. Current Research in Environmental & Applied Mycology 8: 501–555.

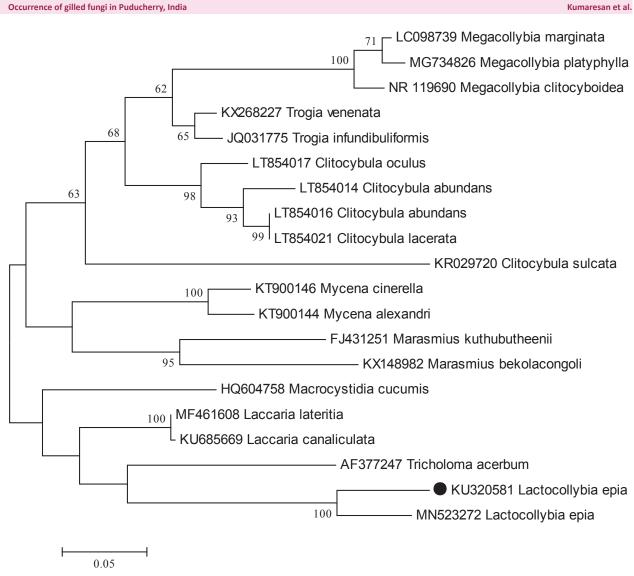


Figure 3. Phylogenetic relationship of Lactocollybia epia (KU320581) inferred from ITS sequences analysis by maximum liklehood method.

- Tamura, K., G. Stecher, D. Peterson, A. Filipski & S. Kumar (2013). MEGA6: Molecular Evolutionary Genetics Analysis version 6.0. *Molecular Biology and Evolution* 30: 2725–2729.
- Thompson, J.D., D.G. Higgins & T.J. Gibson (1994). CLUSTAL W: improving the sensitivity of progressive multiple sequence alignment through sequence weighting, position-specific gap penalties and
- weight matrix choice. Nucleic Acids Research 22: 4673-4680.
- Varghese, S.P., C.K. Pradeep & K.B. Vrinda (2010). Mushrooms of tribal importance in Wayanad area of Kerala. Journal of Mycopathological Research 48(2): 311–320.
- Vellinga, E.C. (2002). New combinations in *Chlorophyllum*. Mycotaxon 83: 415–417.



Journal of Threatened Taxa | www.threatenedtaxa.org | 26 June 2021 | 13(7): 18888–18893 ISSN 0974-7907 (Online) | ISSN 0974-7893 (Print) https://doi.org/10.11609/jott.6290.13.7.18888-18893 #6290 | Received 10 June 2020 | Final received 15 June 2021 | Finally accepted 17 June 2021

# First photographic evidence and distribution of the Indian Pangolin Manis crassicaudata (Mammalia: Pholidota: Manidae) in Sariska Tiger Reserve, Rajasthan, India

Hemant Singh 📵, Gobind Sagar Bhardwaj 🗐, N. Gokulakannan 🖏, Saket Agasti 🔩 & K. Aditya 🗐

<sup>1-5</sup> Rajasthan Forest Department, Jaipur, Rajasthan, India.
 <sup>1</sup> Divisional Forest Office Jhalawar, Near ITI, Jhalawar, Rajasthan 326001, India.
 <sup>2</sup> Rajasthan Pollution Control Board, Jhalana Institutional Area, Jaipur, Rajasthan 302004, India.
 <sup>3-5</sup> Deputy Conservator of Forest Office, Sariska, Alwar, Rajasthan 301022, India.
 <sup>1</sup> hemant.shekhawat6@gmail.com (corresponding author), <sup>2</sup> gobindsagarbhardwaj@gmail.com, <sup>3</sup> gogulselvi@gmail.com,
 <sup>4</sup> saket.agasti@gmail.com, <sup>5</sup> adityak2025@gmail.com

Abstract: The Indian Pangolin, although considered to be widely distributed due to its elusive nature and low detection probability its status and distribution records are very limited. Rampant hunting for local consumption, and illegal wildlife trade for medicinal and ornamental purposes has pushed the species towards serious decline. Herein, we report the first photographic records of the Indian Pangolin in Sariska Tiger Reserve (STR), Rajasthan, India. During our camera trapping study from June 2018 to April 2019, out of 29,220 camera trapping nights the species was recorded on four occasions, at two different locations in STR. The species was recorded in the open forest areas near natural water bodies situated in the middle of dense *Anogeissus pendula* forests.

Keywords: Endangered, illegal wildlife trade, camera trap.

The order Pholidota is represented by eight species in a single family Manidae distributed from Africa to Asia. Out of eight, two species occur in India—the Indian Pangolin *Manis crassicaudata* (E. Geoffroy, 1803) is widely distributed across most parts of the country starting from the southern part of the Himalaya, also in southern Nepal, Bangladesh, Pakistan, and Sri Lanka (Tikader 1983; Srinivasulu & Srinivasulu 2012; Mahmood et al. 2020); and the Chinese Pangolin Manis pentadactyla is mainly distributed across the northeastern states of the country and Nepal (Srinivasulu & Srinivasulu 2012; Challender et al. 2019). The two are morphologically similar however they can be differentiated based on the size of the scales, the Indian pangolin's scales are relatively larger than those of the Chinese Pangolin; rows of scales, Indian Pangolin have scales 11-13 rows across the back while Chinese Pangolin have 15-18 rows across the back (Pocock 1924). Indian Pangolins are quite adaptive to modified habitats having abundant prey and less exploitation pressure (Mahmood et al. 2020). The Indian Pangolin is nocturnal and rests in burrows during the daytime. Two types of burrows have been reported for Indian Pangolins, i.e., feeding burrows and living burrows (Mahmood et al. 2020). It uses its long protrusible and glutinous tongue to predate on ants and termites; consuming the eggs, young and adults of ants and termites, also ingests grit, sand and small stones that

#### Editor: Honnavalli N. Kumara, Salim Ali Centre for Ornithology and Natural History, Coimbatore, India. Date of publication: 2

Citation: Singh, H., G.S. Bhardwaj, N. Gokulakannan, S. Agasti & K. Aditya (2021). First photographic evidence and distribution of the Indian Pangolin Manis crassicaudata (Mammalia: Pholidota: Manidae) in Sariska Tiger Reserve, Rajasthan, India. Journal of Threatened Taxa 13(7): 18888–18893. https://doi.org/10.11609/ jott.6290.13.7.18888-18893

**Copyright:** © Singh et al. 2021. Creative Commons Attribution 4.0 International License. JoTT allows unrestricted use, reproduction, and distribution of this article in any medium by providing adequate credit to the author(s) and the source of publication.

Funding: Government of India and Government of Rajasthan.

Competing interests: The authors declare no competing interests.

Acknowledgements: We thank Dr. G.V. Reddy, Principal Chief Conservator of Forests (Head of Forest Force), Rajasthan for support and guidance, the frontline staff of STR for their effort in the field and Rajesh, Ratan and Sachin Kumar (Ranthambore Tiger Reserve-II) for help with the data analysis.



Date of publication: 26 June 2021 (online & print)

aid mastication (Prater 2005). Thus, the species plays an important ecological role by consuming termites which are a serious insect pest for agricultural crops and buildings (Roberts 1997). Indian Pangolins are typically solitary in nature, except during the mating and rearing of the young ones; It is believed that scent markings by males using urine, scat or anal glands are the means to maintain territory and social relations (Mahmood et al. 2020). The species inhabits wide varieties of habitat and recorded from Indian subcontinent in both forested and non-forest areas (Roberts 1977; Mahmood et al. 2020). Pangolins occurs in very low densities, few available studies estimating densities for various species of Pangolins suggests density of 0.0001 individual per km<sup>2</sup> for the Indian Pangolin, 0.001 individuals per km<sup>2</sup> for the Chinese Pangolin and 0.8 individuals per km<sup>2</sup> for the White-bellied Pangolin Phataginus tricuspis in Africa (Wu et al. 2004; Akpona et al. 2008; Mahmood et al. 2014, 2018).

The Indian Pangolin is protected under Appendix I of the Convention on International Trade in Endangered Species (CITES) and Schedule I species in the Wildlife (Protection) Act 1972, it is also listed as 'Endangered' in the IUCN Red List of Threatened Species due to its rapid decline in their numbers (Mahmood et al. 2020). Despite being protected under many regimes of the law, the population of this species is declining rapidly; mainly because of hunting for local use as meat, for traditional medicines and rampant illegal international trade for medicinal and ornamental purposes (Mahmood et al. 2012; Mohapatra et al. 2015). The scales of the species are used as a whole, or in powdered form in the preparation of traditional medicines in southeastern Asia, mainly China and Vietnam (Baillie et al. 2014; Mohapatra et al. 2015; Challender & Waterman 2017; Mahmood et al. 2019). In India, hunting and illegal trade of 119 pangolin seizures were recorded from year 2009 to 2018 and an estimated 7,500 individuals were killed (Kumar et al. 2020). Additionally, the Indian Pangolins in their habitat were killed due to the belief that they dig up graves and pull out the buried dead bodies. In addition, farmers kill the animal allegedly for damaging their crops and agricultural lands by digging the burrows (Mahmood et al. 2018).

In Rajasthan, the pangolin was once believed to be widely distributed but now it has become rare (Sharma et al. 2003). The species is recorded from Ajmer, Bikaner, Churu, and Nagaur districts in the state (Sharma et al. 2003; Dookia & Jakher 2004). It is also reported in three protected areas in the state namely Sajjangarh Wildlife Sanctuary, Mukundra Hills Tiger Reserve and Keoladeo National Park (Bhatnagar et al. 2013; Latafat & Sadhu 2016; Singh et al. 2017); one individual was rescued in Dhani Talai area of Pratapgarh forests in southern Rajasthan in 2007.

### **Study Area**

The Sariska Tiger Reserve (STR) is situated in the Aravalli Hills in Alwar District of the Indian State of Rajasthan between 76.241°-76.545°N & 27.095°-27.648°E. The climate is subtropical, with distinct summer, monsoon and winter seasons; temperature ranges 2-47 °C with an average rainfall of 621 mm (Shekhawat 2015). The total area of the reserve is 1,213.31 km<sup>2</sup>, with 881 km<sup>2</sup> critical tiger habitat (CTH) and 332 km<sup>2</sup> buffer area (Shekhawat 2015). In STR the altitude varies 240-777 m rugged terrain, numerous narrow to large valleys, and plateaus are main characteristic feature of habitat; Kankwari (524 m) and Kiraska (592 m) are two main plateaus. In vastly scattered forest has various geological formations and soil depth varies from few centimetres on hill slopes to 1 m in valleys (Yadav & Gupta 2006). The vegetation is tropical dry deciduous forest (Champion & Seth 1968) with Dhonk Anogeissus pendula as the dominant tree species, other species include Butea monosperma, Boswellia serrata and Ziziphus mauritiana. Apart from reintroduced Tigers Panthera tigris, Leopard P. pardus, Striped Hyena Hyaena hyaena, Jackal Canis aureus, and the Jungle Cat Felis chaus are the major carnivores in the reserve; while Chital Axis axis, Sambar Rusa unicolor, Nilgai Boselaphus tragocamelus, and Wild Boar Sus scrofa are major prey species (Shankar et al. 2010). STR is subjected to an extensive anthropogenic pressure, as 2,254 families reside in 26 villages situated in the area (Shekhawat 2015). In addition to that very high pilgrimage inside the reserve, habitat fragmentation due to state highways passing through the STR, increasing human-wildlife interactions and low staff strength for law enforcement are other major problems in the reserve (Bhardwaj 2018).

#### MATERIALS AND METHODS

This record was obtained as part of a camera trapping exercise that was being undertaken by the authors for monitoring of tigers in STR in three different phases. For camera trapping, the STR was divided into 440 grids of 2 km<sup>2</sup> each, the grids are equally distributed into two blocks (north block and south block) having 220 grids each covering an area of 440 km<sup>2</sup> for management purpose. Among all, 84 grids, distributed randomly among both the blocks, were identified and used as

Singh et al.

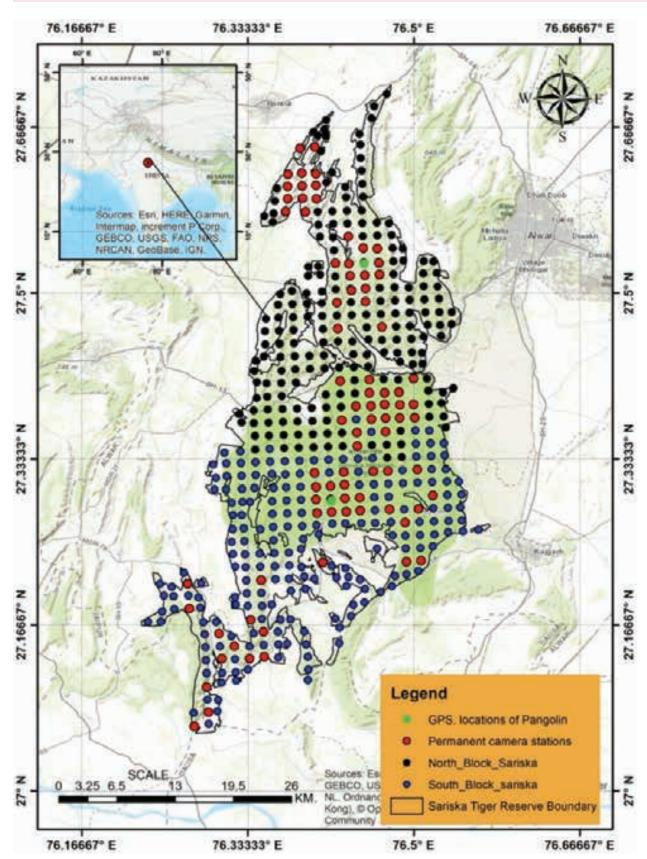


Image 1. GPS locations (shown as green dot) of Indian Pangolin camera trap captures in Sariska Tiger Reserve.

permanent camera trap stations (Image 1). The details of camera trap study is provided in Table 1. Camera traps were deployed in each block with at least one pair of camera deployed in each grid. Cuddeback 1279 20 Mega-pixel trail cameras were used for the exercise. The camera traps were deployed 40–50 cm above ground at a distance of 5–6 m on both sides from the centre of the trail. The delay between subsequent photographs was kept at 5 seconds so that young ones with mother don't get missed. Cameras were operated on a 24-hour basis. All the cameras were regularly checked in the field for proper functioning and status of the batteries. Geo coordinates of the location were recorded using handheld GPS (Garmin eTrex 20x) device set to datum WGS 84.

### RESULTS

The Indian Pangolin was recorded on four occasions at two different locations from an effort of 29,220 trap nights. Three occasions of the four was in a single camera trap location in Jahaj beat of Tehla range (27.286°N, 76.418°E) (Images 1–3), which was located in a valley near a water body. The observed habitat of the camera trap location was undulating with moderately dense vegetation Zizyphus mauritiana and Butea monosperma vegetation in the valley and dense undisturbed Anogeissus pendula forest on the upper regions. We also recorded one active burrow in the area based on fresh signs of digging and another inactive burrow (Image7). The burrows were deeper, the inactive burrow had a depth of 1.6 m while the active burrow was 2.8 m deep. Both the burrows had round openings. The second site of Indian Pangolin capture location was in Bija forest area near Panidhal Village (27.524° N 76.440° E).

In addition, one Indian Pangolin was observed in a moderately dense *Anogeissus* forest on a small hillock in Loj Beat of Talvriksh range during the morning hours on 29 August 2019 (Image 6). It tried to hide itself among the shrubs sensing the presence of humans in close vicinity and ultimately it disappeared into a thicket. All the camera trap images of Indian Pangolins were captured during the late night hours from 2348 h to 0219 h that demonstrates the fact that the species is active in



Singh et al.

Image 2. Camera trap image of Indian Pangolin in Beat Jahaj, Tehla.



Image 3. Camera trap image of Indian Pangolin in Beat Jahaj, Tehla.



Image 4. Camera trap image of Indian Pangolin in Beat Jahaj, Tehla.

#### Table 1. Details of camera trapping survey design used in the study.

Period of Survey session Extent of study area		Survey effort
01.vi.2018 to 30.xi.2018	84 grids (2km <sup>2</sup> ) permanent camera trap locations in both north and south block	10,080 camera trap nights
17.xii.2018 to 16.i.2019	220 grids (2km <sup>2</sup> ) of south block	6,820 camera trap nights
04.ii.2019 to 01.iv.2019	220 grids (2km <sup>2</sup> ) of north block	12,320 camera trap nights



Image 5. Camera trap image of Indian Pangolin in Loj Beat, Talvriksh.



Image 6. Image clicked through mobile phone of Indian Pangolin, in Beat Loj, Talvriksha. © Vinod Dulariya



Image 7. Living burrows of Indian Pangolin: A—active burrow | B inactive burrow in beat Jahaj, Tehla. © Rajesh Kumar

night except for one individual which was observed in the morning.

### DISCUSSION

Despite being one of the most traded species throughout the globe, very little is known about the distribution and current status of the pangolin in most of its range including Rajasthan. This can be attributed to its elusive nature and low density, as evident from the study that the species was captured only four times out of 29,920 camera nights. STR is one of the most researched protected areas (Bhardwaj 2018), but there are no published records barring a single mention in text on Indian Pangolin in the STR (Bhardwaj 2018). The camera trap pictures of the Indian Pangolin confirm its presence in the STR and adds to its biological diversity. Further, this will aid in formulating robust strategies for the conservation of the species in STR. Although the effort was intensive, the cameras were mainly installed on trails and areas for capturing the big cats, as big cats have larger home ranges and they prefer regular trails and paths for walking to avoid injuries, but the same cannot be assumed for the smaller vertebrates like the Indian Pangolin so a little bias in less detection of pangolin during the study cannot be ruled out. Since the species inhabits wide varieties of habitats and outside protected areas (Mahmood et al. 2020), the comprehensive study in STR as well as adjoining areas on the ecological aspects and population dynamics of the species would give more insight on the Indian Pangolin. The measures like creating awareness among the local people and frontline staff, including local communities to protect the Indian Pangolin from traditional hunting would help in conserving the species.

#### REFERENCES

- Akpona, H. A., C. A. Djagoun & B. Sinsin (2008). Ecology and ethnozoology of the three-cusped pangolin Manis tricuspis (Mammalia, Pholidota) in the Lama forest reserve, Benin. *Mammalia* 72: 198–202.
- Baillie, J., D. Challender, P. Kaspal, A. Khatiwada, R. Mohapatra & H. Nash (2014). Manis crassicaudata. The IUCN Red List of Threatened Species 2014: e.T12761A45221874. Downloaded on 09 May 2020. https://doi.org/10.2305/IUCN.UK.2014-2.RLTS.T12761A45221874. en
- Bhardwaj, G.S. (2018). Sariska Tiger Reserve: A Managerial Approach to the Problems of Landscape. *Indian Forester* 144: 900–910.
- Bhatnagar, C., V. Sharma & K. Jani (2013). An annotated study of mammalian fauna of the Sajjangarh Wildlife Sanctuary, Udaipur, Rajasthan (India). Department of Zoology, University College of Science, Mohanlal Sukhadia University, Udaipur, Rajasthan, India, 4pp.
- Challender, D. & C. Waterman (2017). Implementation of CITES Decisions 17.239 b) and 17.240 on Pangolins (*Manis* spp.), CITES SC 69 Doc. 57 Annex. Available from, https://cites.org/sites/default/

files/eng/com/sc/69/E-SC69-57-A.pdf

- Challender, D., S. Wu, P. Kaspal, A. Khatiwada, A. Ghose, N. Ching-Min Sun, R.K. Mohapatra & T.L. Suwal (2019). Manis pentadactyla (errata version published in 2020). The IUCN Red List of Threatened Species 2019: e.T12764A168392151. Downloaded on 25 May 2020. https://doi.org/10.2305/IUCN.UK.2019-3.RLTS. T12764A168392151.en
- Dookia, S. & G. R. Jakher (2004). Status of Indian Pangolin (*Manis crassicaudata*) in the arid part of Thar desert of Rajasthan. Tiger paper, 31: 9–10.
- Kumar, V.P., A. Rajpoot & S.S. Rasaily (2020). Peril for pangolins: an evaluation the status of the last decade in India. *Forensic Science International: Reports* 2: 100058. https://doi.org/10.1016/j. fsir.2020.100058
- Latafat, K. & A. Sadhu (2016). First Photographic Evidence of Indian Pangolin Manis crassicaudata E. Geoffroy, 1803 in Mukundara Hills Tiger Reserve (MHTR), Rajasthan, India. *Journal of the Bombay Natural History Society* 113: 21–22.
- Macdonald, E.A., D. Burnham, A.E. Hinks, A.J. Dickman, Y. Malhi & D.W. Macdonald (2015). Conservation inequality and the charismatic cat: Felis felicis. *Global Ecology and Conservation* 3: 851–866.
- Mahmood, T., R. Hussain, N. Irshad, F. Akrim & M. S. Nadeem (2012). Illegal mass killing of Indian Pangolin (*Manis crassicaudata*) on Potohar Region, Pakistan. *Pakistan Journal of Zoology* 44: 1457– 1461.
- Mahmood, T., N. Irshad & R. Hussain (2014). Habitat preference and population estimates of Indian Pangolin (*Manis crassicaudata*) in District Chakwal of Potohar Plateau, Pakistan. *Russian Journal of Ecology* 45: 70–75.
- Mahmood, T., K. Kanwal & I. U. Zaman (2018). Records of the Indian Pangolin (Mammalia: Pholidota: Manidae: *Manis crassicaudata*) from Mansehra District, Pakistan. *Journal of Threatened Taxa* 10(2): 11254–11261. https://doi.org/10.11609/jott.3314.10.2.11254-11261
- Mahmood, T., D. Challender, A. Khatiwada, S. Andleeb, P. Perera, S. Trageser, A. Ghose & R. Mohapatra (2019). Manis crassicaudata. The IUCN Red List of Threatened Species 2019: e.T12761A123583998. Downloaded on 16 May 2020. https://doi. org/10.2305/IUCN.UK.2019-3.RLTS.T12761A123583998.en

- Mahmood, T., R.K. Mohapatra, P. Perera, N. Irshad, F. Akrim, S. Andleeb, M. Waseem, S. Sharma & S. Panda (2020). Indian Pangolin Manis crassicaudata (Geoffroy, 1803), pp.71–88. In: Pangolins: Science, Society and Conservation. Academic Press, 658pp.
- Mohapatra, R.K., S. Panda, L.N. Acharjyo, M.V. Nair & D.W.S. Challender (2015). A note on the illegal trade and use of Pangolin body parts in India. *TRAFFIC Bulletin* 27: 33–40.
- **Pocock, R.I. (1924).** The External Characters of: the Pangolins (Manidae). In: *Proceedings of the Zoological Society of London* 94(Sep): 707–723.
- Prater, H.S. (2005). The Book of Indian Animals. Oxford University Press, New Delhi, 348pp+67pls.
- Roberts, T.J. (1977). *The Mammals of Pakistan*. Ernest Benn, London, UK, 361pp.
- Roberts, T.J. (1997). Pholidota, pp. 131–135. In: *The Mammals of Pakistan. Revised Edition.* Oxford University Press, Karachi, 525pp.
- Sankar, K., Q. Qureshi, P. Nigam, P.K. Malik, P. R. Sinha, R.N. Mehrotra, R. Gopal, S. Bhattacharjee, K. Mondal & S. Gupta (2010). Monitoring of reintroduced tigers in Sariska Tiger Reserve, Western India: preliminary findings on home range, prey selection and food habits. *Tropical Conservation Science* 3: 301–318.
- Sharma, S., S. K. Sharma & S. Sharma (2003). Notes on mammalian fauna of Rajasthan. Zoos' Print Journal 18(4): 1085–1088. https:// doi.org/10.11609/JoTT.ZPJ.18.4.1085-8
- Shekhawat, R.S. (2015). Tiger Conservation Plan of Sariska Tiger Reserve, Sariska, Alwar, Rajasthan (India). Rajasthan Forest Department, Government of Rajasthan, Jaipur, 378pp.
- Singh, A., A. Mukherjee, S. Dookia & H.N. Kumara (2017). An updated account of mammal species and population status of ungulates in Keoladeo National Park, Bharatpur, Rajasthan. *Current Science* 113: 103.
- Srinivasulu, C. & B. Srinivasulu (2012). South Asian Mammals. Their Diversity, Distribution, and Status. Springer, New York, 468pp+xii.
- Tikader, B.K. (1983). *Threatened Animals of India*. Zoological Survey of India, Calcutta, 307pp.
- Wu, S.B., N. Lui, Y. Zhang & G. Ma (2004). Assessment of threatened status of Chinese Pangolin (*Manis pentadactyla*). Chinese Journal of Applied Environmental Biology 10: 456–461.
- Yadav, A.S. & S.K. Gupta (2006). Effect of micro-environment and human disturbance on the diversity of woody species in the Sariska Tiger Project in India. *Forest Ecology and Management* 225: 178– 189.



Journal of Threatened Taxa | www.threatenedtaxa.org | 26 June 2021 | 13(7): 18894–18898 ISSN 0974-7907 (Online) | ISSN 0974-7893 (Print) https://doi.org/10.11609/jott.6258.13.7.18894-18898

#6258 | Received 03 June 2020 | Final received 30 May 2021 | Finally accepted 07 June 2021

# Population and conservation threats to the Greater Flamingos Phoenicopterus roseus (Aves: Phoenicopteriformes: Phoenicopteridae) at Basai Wetland and Najafgarh Jheel Bird Sanctuary, Haryana, India

# Amit Kumar<sup>1</sup> & Sarita Rana<sup>2</sup>

<sup>1</sup>Department of Zoology, Kurukshetra University, Kurukshetra, Haryana 136119, India. <sup>2</sup> Department of Zoology, Institute of Integrated and Honors Studies, Kurukshetra University, Kurukshetra, Haryana 136119, India. <sup>1</sup>kdamit8@gmail.com (corresponding author), <sup>2</sup>saritarana20@gmail.com

Abstract: Greater Flamingos are the largest and most widespread, among other species of Phoenicopteridae. This study documents the population structure and conservation threats affecting the population and habitat of the flamingos at Najafgarh Jheel Bird Sanctuary and Basai wetland in Haryana, India. The study areas were surveyed monthly between May 2019 to February 2020 at regular intervals. A Nikon 8 X 40 field binoculars and a Nikon SX60 camera were used to observe flocks of P. roseus. A total of 65 flocks of flamingo were observed, and 6,768 individuals were counted using point counts method. Najafgarh Jheel Bird Sanctuary holds a major proportion of their population comprising about 91.78 % and Basai wetland holds about 8.21 % of their population, while 52.46 % of the total population were classified as adults, and 47.53 % were juveniles (subadults). Habitat fragmentation resulting from construction of roads is one of the major threats, while overgrowth of water hyacinth, cattle grazing and fishing activities at Basai Wetland, adversely affected the flamingos. At the Najafgarh Jheel, cattle grazing was considered to be the major threat, followed by the overgrown water hyacinth, fishing activities and collision with high tension power lines.

Keywords: Cattle grazing, Gurugram, habitat, population, water hyacinth, wetland.

Flamingos are gregarious birds that live in flocks, ranging from a few to thousands often referred to as Pat (Tere 2005; Johnson & Cezilly 2007). The Greater

Flamingos Phoenicopterus roseus are the largest, and most common among all the species of flamingos. Food and suitable habitat are key factors affecting its distribution (Ali 1987; Jenkin 1957). The Greater Flamingos primarily feed on phytoplankton, zooplankton, crustaceans, molluscs, sedge seeds and the remains of higher plants (Ali 1987; Tere 2005). Availability of food, water quality, depth, and influence of predator are some important factors that influence the population and distribution of waterbirds (Arengo & Baldassarre 1995; Baldassarre & Arengo 2000; Pirela 2000; Tuite 2000).

(3)

Flamingos use habitats including fresh and salt water, brackish water, shallow lagoons, alkaline lakes, saltpans, and mudflats (Ali 1987; Grimmett et al. 1998). Being wetland specialists, Greater Flamingos are found to feed, roost, and nest in the wetlands, hence any change or loss in their habitat is considered a significant threat.

The present study was conducted to assess the population structure and to document conservation threats at Basai wetland and Najafgarh Jheel Bird Sanctuary, which are declared Important Bird Areas

Editor: Zafar-ul Islam. National Wildlife Research Center Ecology and Biology. Taif. Saudi Arabia.

Citation: Kumar, A. & S. Rana (2021). Population and conservation threats to the Greater Flamingos Phoenicopterus roseus (Aves: Phoenicopteriformes: Phoenicopteridae) at Basai Wetland and Najafgarh Jheel Bird Sanctuary, Haryana, India. Journal of Threatened Taxa 13(7): 18894–18898. https://doi.org/10.11609/ jott.6258.13.7.18894-18898

Copyright: © Kumar & Rana 2021. Creative Commons Attribution 4.0 International License. JoTT allows unrestricted use, reproduction, and distribution of this article in any medium by providing adequate credit to the author(s) and the source of publication.

Funding: Council of Scientific & industrial Research (CSIR).

Competing interests: The authors declare no competing interests.



Date of publication: 26 June 2021 (online & print)

Acknowledgements: One of the authors Mr. Amit Kumar is thankful to the Human Resource Development Group (HRDG) Council of Scientific & Industrial Research (CSIR), New Delhi, India for providing financial assistance to carry out this research work with the file no. 09/105(0278)/2018- EMR-1. The authors are thankful to the Department of Zoology, Kurukshetra University, Kurukshetra for providing necessary facilities to carry out this study. The authors are also thankful to Mr. Harsh Gulati, Miss Parul, and Miss Anjali for giving their valuable time and help in data collection.



#### Greater Flamingos at Basai Wetland & Najafgarh Jheel BS

(IBA) by BirdLife International (Islam & Rahmani 2004). Population abundance and conservation threats for Greater flamingos were carried out in Gurugram District of Haryana. The current study recommends conservation measures to mitigate threats to flamingos and other species of waterbirds in these IBA sites.

# STUDY AREA

# Basai wetland

Basai wetland (28.468N, 76.981E; 216–219 m) is named after the village Basai, in Gurugram District in Haryana, India. The wetland close to Basai-Dhankot railway station and 8 km from the Sultanpur National Park. It is a perennial shallow water wetland with an area of 250 acres and is an IBA that has global conservation significance as it supports populations of several endangered, vulnerable, and threatened bird species (Islam & Rahmani 2004).

### Najafgarh Jheel Bird Sanctuary

Najafgarh Jheel Bird Sanctuary (28.498N, 76.946E), located on the Delhi-Haryana border, and estimated around 7 km long, is the part of Sahibi River. The Najafgarh Jheel Bird Sanctuary extends to two villages, Kherki-Majra and Dhankot with an area of 298 acres, in the Gurugram District of Haryana, India. As untreated sewage flows into it, the Jheel is one of the most contaminated, though still an important habitat for many species of birds and plants.

#### **METHODS**

The selected sites were surveyed on a monthly basis, from May 2019 to February 2020. The data were collected from sunrise to sunset. A combination of field observations, and time series imagery were used to identify changes in the open water area. Observations were carried out by using a Nikon 8 X 40 field binoculars and a Nikon SX60 camera. Birds were counted monthly using the point count method (Sutherland 2006; Bibby et al. 2000) and locations of each sighting of flocks were recorded by means of a hand-held GPS device. To construct a distribution map of the study area the geographic information system (GIS) software (Arc-GIS 10.5) was used. Various threats were determined through direct observations. A total of 17 people were interviewed throughout the study period. To reach study sites at various locations, different modes of transport were used. Adults and immature (sub-adults) birds were identified based on their plumage (Allen 1956; Johnson & Cezilly 2007).

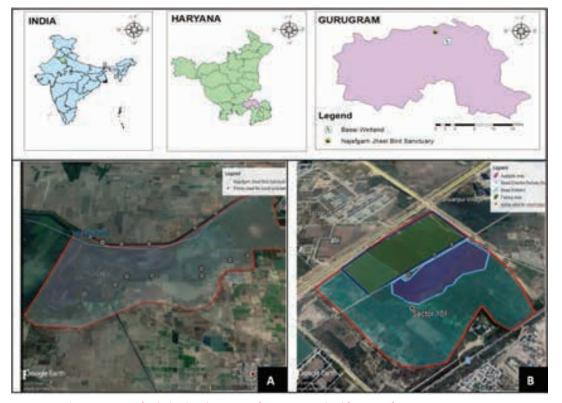


Figure 1. Study area: A-Najafgarh Jheel Bird Sanctuary | B-Basai Wetland (23.v.2020).

# RESULTS

(in)

# **Population structure**

A total of 65 flocks of flamingos were observed, and 6,768 individuals of Greater Flamingos were counted from May 2019 to February 2020. Najafgarh Jheel Bird Sanctuary holds a major proportion of their population comprising 91.78 % and Basai wetland holds 8.21% of their population (Table 1).

Among 6,768 individuals of Greater Flamingos 52.46 % were classified as adults and 47.53 % were juveniles (sub-adults), while chicks were not observed. The number of adults observed were slightly more as compared to juveniles at both the wetlands (Figure 2).

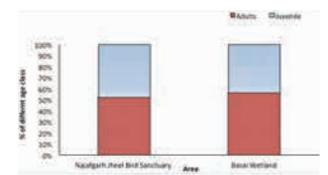
#### Threats

Major threats in study area including habitat destruction, fragmentation, collision with power line, Invasion of water hyacinth, fishing activities, dumping of solid wastes, release of untreated sewage, diverting of water flow, cattle herds, and feral dogs. Being larger in size, Greater Flamingos are attacked by very few predators though a Black Kite *Milvus migrans* was observed attacking them.

Construction of roads along wetlands and draining of wetland are some main anthropogenic activities at Basai Wetland that result in fragmentation and shrinkage of habitats (Image 1). Overgrowth of water hyacinth, cattle grazing, and fishing activities at Basai Wetland, also adversely affect the flamingo population.

At the Najafgarh Jheel, cattle grazing was observed to be the major threat, followed by the overgrown water hyacinth, fishing activities, and collision with high tension power lines. There is a huge network of powerlines in the area of Najafgarh Jheel Bird sanctuary that pose a high risk to Greater Flamingos (Image 2) and other birds. As this site was not frequently visited by birdwatchers, incidents of bird collisions with powelines remained unnoticed.

Both study sites, wetlands are infested with water hyacinth observed throughout the year and that confines the feeding area (Image 3).



Kumar & Rana



#### DISCUSSION

Distribution of Greater flamingos is associated with their habitat as these birds are habitat specialists and depend thoroughly on wetlands as they roost, feed, and nest in an aquatic habitat. During the present studies, 91.78 % Flamingo were recorded at Najafgarh Jheel Bird Sanctuary. It is important to monitor flamingo population and how they adapt to current conservation threats, to find out strategies for ensuring their survival. The above-mentioned conservation threats are observed to affect flamingos' distribution and abundance at both the wetlands. Wetlands are constantly facing enormous anthropogenic pressures (Prasad et al. 2002), owing to the rapid urbanization that causes the native species to become eventually extinct in a specific area (Godefroid 2001). Regular decline in level of water at Basai wetland due to various anthropogenic activities (Figure 3), reduces the population of Flamingos. Less number of birds were recorded near human houses or where people move around. It is observed at the nesting colony elsewhere, with a slight disturbance (anthropogenic or natural) flamingos abandon the colony and, consequently, to a failure of nesting (Rameshchandra 2014). Here at both these study locations no breeding and nesting were observed, probably due to human disturbances including fishing and cattle grazing activities.

Flamingo collision with electrical lines is listed as a hazard (Parasharya & Tere 2006; Johnson & Ceilly 2007),

#### Table 1. Number of Greater Flamingo censuses from May 2019 to February 2020.

Study Area	Number of flock	Flock range	Adult	Juvenile	Total number	Average population
Najafgarh Jheel Bird Sanctuary	45	5 to 214	3238 ± 227	2974 ± 201	6212	621 ± 414
Basai Wetland	20	13 to 49	313 ± 16	243 ± 14	556	55.6 ± 26

\*± = standard deviation

# Greater Flamingos at Basai Wetland & Najafgarh Jheel BS



Image 1. Construction of roads along Basai wetland resuts in shrinkage of Basai wetland. © Amit Kumar



Image 2. Risk of collision with powerline at Najafgah Jheel Bird Sanctuary. © Amit Kumar



Image 3. Invasion of water hyacinth: A—Basai Wetland | B—Najafgarh Jheel Bird Sanctuary. © Amit Kumar

Kumar & Rana

**6**7.

#### 🕖 Greater Flamingos at Basai Wetland & Najafgarh Jheel BS

(D)

which affect the population locality (Childress et al. 2008). Our finding shows that collision with powerlines is a threat that was observed at Najafgarh Jheel Bird Sanctuary that was responsible for the mortality of Flamingos and other birds (Figure 5) as observed by other researchers at other Flamingos inhabiting sites (Tere & Parasharya 2011; Rameschandra 2014). Normally, birds collide with powerlines at night and sometimes during the day as well in some instances. Flamingos are reported to fly at night and in low light conditions (Ogilvie & Ogilvie 1986; Johnson & Cezilly 2007). Repeated instances of mortality due to wire collision have been reported at various sites of Gujarat, where a total of 76 flamingo death were recorded by Tere & Parasharya (2011); Rameshchandra (2014) reported that around 50 flamingos were found dead at Kumbharwada site of Gujarat. Mortality of Sarus Crane due to collision with power lines was reported by Sundar & Choudhury (2005); Gosai et al. (2016).

A rapid spread of water hyacinth has been noted by us, at both the habitats (Figure 5). This growth progressively reduces the open water area, available to the flamingos. If this encroachment by hyacinth is not controlled, it will adversely affect the population of flamingos.

Following are some measures to be considered:

1. Water Hyacinth *Eichhornia crassipes* could be utilized for bedding material for mushroom cultivation and as bio fuel (Bote et al. 2020), as an effective means of economic utilization of the weed. This would also raise the state's revenue, in addition to generating employment at local level and value added goods.

2. To reduce the collisions with powerlines at Najafgarh Jheel Bird Sanctuary, the effective measure suggested by Tere & Parasharya (2011) to be adopted.

 Restriction of fishing during specified times of the year, licensing of capture permit and limits, fencing some of the selected portion, are possible protection measures.

4. Sewage water must be treated before release into these habitats. It will help to improve the water quality and effluents produced from treatment can be reused for agricultural and other purpose. This will also prevent the lake from being contaminated.

5. Our study shows that Najafgarh Jheel holds a large population of Greater Flamingos, so the conversion of Jheel into a protected flamingo park would help protect the population of Greater Flamingos, along with other water birds and associated fauna and flora. This would also help to increase the state's revenue as it will increase tourism.

### REFERENCES

- Ali, S., S.D. Ripley & J.H. Dick (1987). Compact handbook of the birds of India and Pakistan. (Compact edition). Oxford University Press, 841pp.
- Allen, R.P. (1956). The flamingos: their life history and survival, with special reference to the American or West Indian Flamingo (Phoenicopterus ruber) (No. 5). National Audubon Society, 285pp.
- Arengo, F. & G.A. Baldassarre (1995). Effects of food density on the behavior and distribution of nonbreeding American Flamingos in Yucatan, Mexico. *The Condor* 97(2): 325–334. https://doi. org/10.2307/1369018
- Baldassarre, G.A. & F. Arengo (2000). A review of the ecology and conservation of Caribbean Flamingos in Yucatan, Mexico. Waterbirds 23: 71–79. https://doi.org/10.2307/1522149
- Bibby, C.J., N.D. Burgess, D.A. Hill & S.H. Mustoe (2000). Bird Census Techniques. Second edition. Academic Press, London, 302pp.
- Bote, M.A., V.R. Naik & K.B. Jagadeeshgouda (2020). Review on water hyacinth weed as a potential bio fuel crop to meet collective energy needs. *Materials Science for Energy Technologies* 3: 397–406.
- Childress, B., S. Nagy, B. Hughes & Y.B. Abebe (2008). International Single Species Action Plan for the Conservation of the Lesser Flamingo (*Phoeniconaias minor*). CMS Technical Series No. 18. AEWA Technical Series No. 34, Bonn, Germany, 59pp.
- **Godefroid, S. (2001).** Temporal analysis of Brussel flora as indicator for changing environmental quality. *Landscape and Urban Planning* 52: 883–890.
- Gosai, K.R., T.K. Shrestha, S.D. Hill, S.M. Shrestha, B. Gyawali, D.N. Gautam & A. Aryal (2016). Population structure, behavior, and current threats to the Sarus Crane (*Grus antigone antigone*) in Nepal. *Journal of Asia-Pacific Biodiversity* 9(3): 301–305.
- Grimmett, R., C. Inskipp & T. Inskipp (1998). Birds of the Indian Subcontinent. Oxford University Press Delhi, 480pp.
- Islam, M.Z. & A. Rahmani (2004). Important Bird Areas in India: Priority Sites for Conservation. Indian Bird Conservation Network: Bombay Natural History Society and Birdlife International (UK), 1133pp.
- Jenkin, P.M. (1957). The filter-feeding and food of flamingoes (*Phoenicopteri*): Philosophical transactions of the Royal Society of London. *Biological Sciences* 240(674): 401–493.
- Johnson, A.R. & F. Cezilly (2007). The Greater Flamingo. T. & A.D. Poyser, London, 328pp.
- **Ogilvie, M. & C. Ogilvie (1986).** *Flamingos*. Allan Sutton Publishing Limited, Gloucester, 121pp.
- Parasharya, B.M. & A. Tere (2006). Lesser Flamingos in India: A Knowledge Update. Anand Agricultural University, Anand, 23pp.
- Pirela, D.E. (2000). Monitoring Caribbean flamingos at Los Olivitos wildlife refuge, western Venezuela. Waterbirds 23(1): 103–108.
- Prasad, S.N., T.V. Ramachandra, N. Ahalya, T. Sengupta, A. Kumar, A.K. Tiwari, V.S. Vijayan & L. Vijayan (2002). Conservation of wetlands of India - A review. *Tropical Ecology* 43(1): 173–186.
- Rameshchandra, V.V. (2014). Studies on Lesser Flamingo *Phoeniconaias minor* with special reference to ecology threats and conservation management. The M.S. University of Baroda, Gujarat, 199pp.
- Sundar, K.S.G. & B.C. Choudhury (2005). Mortality of Sarus Cranes (*Grus antigone*) due to electricity wires in Uttar Pradesh, India. *Environmental Conservation* 32(3): 260–69.
- Sutherland, W.J. (2006). Ecological Census Techniques: A Handbook. Second edition. Cambridge University Press Cambridge, 185pp.
- Tere, A. (2005). Ecology of Greater Flamingo (*Phoenicopterus roseus*) and Lesser Flamingo (*Phoenicopterus minor*) on the wetlands of Gujarat. PhD thesis. M.S. University of Baroda, Gujarat.
- Tere, A. & B.M. Parasharya (2011). Flamingo mortality due to collision with high tension electric wires in Gujarat, India. *Journal of Threatened Taxa* 3(11): 2192–2201. https://doi.org/10.11609/JoTT. 01689.2192-201
- Tuite, C.H. (2000). The distribution and density of Lesser Flamingos in East Africa in relation to food availability and productivity. *Waterbirds* 23: 52–63. https://doi.org/10.2307/1522147

TODATACH

Journal of Threatened Taxa | www.threatenedtaxa.org | 26 June 2021 | 13(7): 18899–18902

ISSN 0974-7907 (Online) | ISSN 0974-7893 (Print)

https://doi.org/10.11609/jott.4413.13.7.18899-18902

#4413 | Received 21 July 2020 | Final received 25 August 2020 | Finally accepted 16 June 2021

# First report on the occurrence of Sargassum Weed Fish *Histrio histrio* (Lophiliformes: Antennariidae) in Nigeria deep water, Gulf of Guinea

# Abdul-Rahman Dirisu 100, Hanson S. Uyi 200 & Meshack Uyi 300

<sup>1</sup> Department of Animal And Environmental Biology, Faculty of Life Sciences, University of Benin, Benin City, Edo State, P.M.B 1154, Nigeria.

<sup>2,3</sup> Institute of Pollution Studies, Rivers State University, Nkpolu, Port Harcourt, Rivers State, P.M.B. 5080, Nigeria. <sup>1</sup> dedonrahman10@yahoo.com (corresponding author), <sup>2</sup> hansonuyi@gmail.com, <sup>3</sup> uyimeshack@gmail.com

Abstract: We report the first occurrence of Sargassum Weed Fish Histrio histrio at Bonga Field in Nigeria Outer Continental Shelf approximately 120 km south-east of Delta State in February 2014. At high tides and under difficulty, we sampled some seaweeds in the epi-pelagic realm using a secured standard plankton net to the environmental research vessel that was cruising at a dead speed (≤4 knots). Upon examination of the weeds we collected, one adult Sargassum Weed Fish along with two gelatinous fingerlings were realised. This finding suggests the probable occurrence of more population of Sargassum Weed Fish in their macro-habitat (the Sargassum seaweeds) which are abundantly bound in the Gulf of Guinea deep waters. The specimen was photographed on-board and preserved immediately in 10 % formalin solution for a 24-h period and was thereafter reprocessed, and permanently preserved with 70 % ethanol. We recommend a major study of the marine seaweeds and their colonisers amongst Gulf of Guinea member states.

Keywords: Bonga Field, Frogfish, Nigeria Offshore, Pelagic Zone, Seaweed.

Sargassum weeds are bound in abundance in the Gulf of Guinea (GoG) stretch but have not been examined as habitats and niches for several marine organisms, as evident from the lack of publications. These weeds are essential habitats to lots of pelagic dwelling organisms, for example; plankton, parasitic forms, and fishes

(Kingsford 1992; Wells & Rooker 2004; Rogers et al. 2010; Rampersad 2016).

6

The identification and conservation of essential fish habitat was advocated as prerequisite to building healthy and sustainable fisheries (Rosenberg et al. 2000). Till date, considerable works have been focused upon characterising the spatial and temporal patterns of habitat use by fishes (Lindeman et al. 2000; Wells & Rooker 2004), and these efforts have led to valuable information regarding the physical attributes and biological significance of these habitats. Unfortunately, information on habitat use of pelagic species are limited and one of such studies was carried out in the western Atlantic (Wells & Rooker 2004). The pelagic zone is typically characterised by its lack of physical structure and previous studies suggest that many pelagic organisms associate with structures such as the algal mats or seaweeds, particularly during early life stages (Dooley 1972; Rountree 1990; Kingsford 1992; Wells & Rooker 2004).

This paper seeks to document the first occurrence of the Sargassum Weed Fish Histrio histrio in Nigeria deep water. We therefore, use this medium to welcome

Editor: A. Biju Kumar, University of Ke	rala, Thiruvananthapuram, India.
-----------------------------------------	----------------------------------

Date of publication: 26 June 2021 (online & print)

Citation: Dirisu, A.R., H.S. Uyi & M. Uyi (2021). First report on the occurrence of Sargassum Weed Fish Histrio histrio (Lophiliformes: Antennariidae) in Nigeria deep water, Gulf of Guinea. Journal of Threatened Taxa 13(7): 18899–18902. https://doi.org/10.11609/jott.4413.13.7.18899-18902

Copyright: 
<sup>©</sup> Dirisu et al. 2021. Creative Commons Attribution 4.0 International License. JoTT allows unrestricted use, reproduction, and distribution of this article in any medium by providing adequate credit to the author(s) and the source of publication.

Funding: Funding was provided by SNEPCo in 2014 for an environmental study.

Competing interests: The authors declare no competing interests.

Acknowledgements: Thanks to Technology Partners International (TPI) in Lagos, for selecting us to be part of the environmental study for SNEPCo which led to this piece of work. We are also very thankful to the entire crew members of M/V African Vision for the enabling environment they created while we were onboard. We gratefully acknowledge the anonymous reviewers for their critique, which greatly improved the paper.



collaborative work on this subject in future.

# MATERIALS AND METHOD The Study Area

The Bonga oil field is located in Oil Mining License (OML) 118 (4°35′47″N, 4°37′27″E), Offshore-Nigeria, with the license area lying about 120 km off the Nigeria coastline (Figure 1). The water depth of the block range from 1,000 m to 1,150 m and the Bonga field is located in approximately 1,030 m of water. The field was discovered in 1995 and began first production in November 2005.

The field is characterised by heavy precipitation and high solar radiation. The North and South Atlantic subtropical highs and equatorial low-pressure system control its climate. Rainy season is between February and November, while dry season is between December and January. During the dry season, there may be haze and thick fog at dawn due to the dust carried by the prevailing Harmattan winds. The dominant waves are large swell waves generated by the prevailing southsouth west winds offshore Nigeria. A secondary set of short wavelength waves generated by episodic surges in the southeast winds just off the Namibian coast manifest in the Bonga field area from 214° direction. The two dominant wind systems are the South West Trade Wind (or Tropical Marine Air Mass) and North East Trade Wind (or Tropical Continental Air Mass). The South West Trade Wind originates from the Southern Hemisphere around St. Helens from where it initially moves as the South Easterly Wind and then veers eastwards to become the South Westerly Wind as it crosses the equator (SNEPCo 2014).

# Sampling

We sampled for aquatic weed (Sargassum seaweed) in February 2014 while conducting a major environmental study. A 55-micron mesh size plankton net was lowered onto the sea onboard an environmental vessel while cruising at a low speed of 4 knots amidst high tide. The sampler held the net against the direction of the water current (the bow heading) while securing himself with harness by the portside. The collected weeds were introduced into a small bowl and examined. Our interest was to preserve the weeds for a museum, fortunately we harvested an adult Sargassum weed fish which was immediately preserved in 10 % formalin solution for 24



Figure 1. Map of the Bonga Field in the Gulf of Guinea.

#### First report on Histrio histrio in Gulf of Guinea

h. It was there after removed and washed in sea water, and again introduced into 70 % ethanol for further studies. The specimen was identified online onboard at various websites. Specimen was photographed freshly onboard. We also recorded pH, total dissolved solids, electrical conductivity, turbidity and salinity using HANNA probe and turbidometer for in situ studies. While temperature was measured using mercury in glass thermometer calibrated from 0–100 °C (Krisson model-59). Every other parameters were measured by dipping the calibrated HANNA probe and turbidometer into the sampled sea water immediately after collection, and the corresponding values read from the digital display on the screens were recorded.

#### **RESULTS AND DISCUSSION**

The environmental variables (Table 1) such as water temperature, pH, total dissolved solids, dissolved oxygen, electrical conductivity, turbidity and salinity had their values within tropical seas condition (EGASPIN 2002).

The classification of the specimen *Histrio histrio* and the common name in parenthesis is given thus (Rampersad 2016):

Kingdom: Animalia Phylum: Chordata Class: Actinopterigii (Ray-finned Fish) Order: Lophiliformes (Anglerfish and Frogfish) Family: Antennariidae (Frogfish)

Genus: Histrio G. Fischer, 1813

#### H. histrio Linnaeus, 1758 (Sargassum Weed Fish)

The fish was harvested from Sargassum seaweed *Sargassum fluitans* which also harboured a rich community of plankton. The nature and the occurrence of the Sargassum Weed Fish is in consistency with previous reports (Wells & Rooker 2004; Rogers et al. 2010). The colonization of Sargassum mat by pelagic fishes of which *H. histrio* may not have been an exception was reported by Wells & Rooker (2004) from the Gulf of Mexico and Bray & Thompson (2020) from Australia.

The Sargassum Weed Fish is also known as Frogfish. Amongst its other names across the world are: Marbled Angler, Mouse Fish, Sargassum Anglerfish, Sargassum Frogfish, Sargassumfish, and Sargassum-fish (Bray & Thompson 2020). It is the only pelagic member of the frogfish family Antennariidae, which is considered an obligate associate of floating mats of the brown algae *Sargassum natans* and *S. fluitans* (Adams 1960; Dooley 1972; Pietsch & Grobecker 1987; Wells & Rooker 2004; Rogers et al. 2010). Only one adult form and two gelatinous fingerlings were harvested from the



Table 1. Measured values of some abiotic conditions/sea state in Bonga field.

Environmental variables	Value/ state
Water Temperature (°C)	27.9
рН	8.18
Total Dissolved Solids (mgL <sup>-1</sup> )	25060
Dissolved Oxygen (mgL <sup>-1</sup> )	3.29
Electrical Conductivity (µScm <sup>-1</sup> )	50120
Turbidity (NTU)	0.87
Salinity (PSU)	32.74
Swell (m)	Medium (2–4)
Visibility (km)	Good (>5)




Image 1. Sargassum Seaweed Fish *Histrio histrio* 6.1cm with Sargassum seaweed. © MV African Vision by ARD at Bonga field.

weed colonies. Before now, there was no report on the occurrence of this fish in the Gulf of Guinea.

A detailed description of its reproduction, habitats and biology was published earlier (Rogers et al. 2010; McEachran et al. 2015; Rampersad 2016) based on the study from the USA, Trinidad & Tobago, the Pacific, and Nigeria most recently. The specimens (Image 1) are in conformity to the body size, colourations and habitat types by the works of the aforementioned authors.

#### First report on *Histrio histrio* in Gulf of Guinea

()

The standard measurement (i.e., total length, TL) of the adult specimen from Bonga field, offshore Nigeria in the Gulf of Guinea was 61mm (Image 1) but could be up to 100 mm (Rogers et al. 2010). Meanwhile, the gelatinous juvenile forms were 0.8 and 0.9 cm, of which their pictures were not good enough for documentation purpose due to their denaturation upon preservation.

Its distribution cut across both the temperate and tropical regions of the world, such as, the Caribbean Basin, Sargasso Sea, western Pacific, and Indian Oceans (McEachran et al. 2015) and currently in the Gulf of Guinea. Its reproduction involves courtship between the male which closely follows the female, rushing to the epipelagic region to spawn. Spawning is frequent and regular for more than a two week period. They produce eggs on the surface and have an appearance of being blunt at both ends with a slightly larger middle. After the female releases her eggs the male externally fertilises them as it is in other fishes. The Juveniles then move to depths exceeding 200m, where they feed and become adults, and thereafter return to the Sargassum weeds above. The juveniles feed on other fish eggs and small crustaceans, amphipods, decapods, euphausids and shrimps, whereas adults feed on other fish and shrimps among the seaweed at the surface (Rampersad 2016). On its biology, Rampersad (2016) reported again that the sargassum fish can hold the ciguatoxin poison, accumulated from its food, and can cause ciguatera poisoning in humans. This could be one of the reasons while the species is of Least Concern on the IUCN Red List (McEachran et al. 2015) and importantly, its population thrives since it is not consumable by humans. The habitat and ecology correspond to what we observed and documented at Bonga field in the Gulf of Guinea. Whereby they usually find refuge in the floating Sargassum seaweed mats which can cover a depth of 0–5 m. In these Sargassum mats, adults and eggs can be found but, the larvae of the species usually develop in water columns between 50-600 m (McEachran et. al. 2015; Rampersad 2016).

In conclusion, we strongly believe that there could be more to learn from *Histrio histrio* if given the opportunity to carry out a major study regarding species diversity, community structure, its seasonal preference and occurrences in the Gulf of Guinea member states. Since, the species is not documented in FAO book of fishes of economic importance and it is of Least Concern on the IUCN Red List, it is therefore crucial to understand its biology and tropical ecology as well as population in addition to existing documentations. This will further tell whether it is threatened in this region owing to increasing deep sea anthropogenic activities or not.

#### REFERENCES

- Adams, J.A. (1960). A contribution to the biology and post larval development of the Sargassum fish, *Histrio histrio* (Linnaeus), with a discussion of the Sargassum complex. *Bulletin of the Marine Science and Gulf of Caribbeans* 10: 55–82.
- Bray, D.J. & V.J. Thompson (2020). Histrio histrio in Fishes of Australia, accessed 21 Jul 2020. https://fishesofaustralia.net.au/Home/ species/3837
- **Dooley, J.K. (1972).** Fishes associated with the pelagic Sargassum complex, with a discussion of the Sargassum community. *Contributions in Marine Science* 16: 1–32.
- **Dooley, J.K. (1972).** Fishes associated with the pelagic Sargassum complex, with a discussion of the Sargassum community. *Contributions in Marine Science* 16: 1–32.
- Environmental Guidelines and Standards for the Petroleum Industry in Nigeria (EGASPIN) (2002). Issued by the Department of Petroleum Resources, Lagos.
- Kingsford, M.J. (1992). Drift algae and small fish in coastal waters of northeastern New Zealand. *Marine Ecology Progress Series* 80: 41–55.
- Lindeman, K.C., R. Pugliese, G.T. Waugh & J.S. Ault (2000). Developmental patterns within a Multispecies reef fishery: Management applications for essential fish habitats and protected areas. *Bulletin of Marine Science* 66: 929–956.
- Littler, D.S. & M.M. Littler (2000). Caribbean reef plants. Offshore Graphics Inc, Washington, DC, 542pp.
- McEachran, J.D., A. F. Polanco & B. Russell (2015). *Histrio histrio*. IUCN Red List. Accessed online on 23rd of May, 2020. http://www. iucnredlist.org/details/190183/0
- Pietsch, T.W. & D.B. Grobecker (1987). Frogfishes of the World. Stanford University Press, Stanford, CA, 420pp.
- Rampersad, N. (2016). The Online Guide to the Animals of Trinidad and Tobago. [https://www.flickr.com/photos/artour\_a/3668148849, downloaded 31 October 2016]
- Rountree, R.A. (1990). Community structure of fishes attracted to shallow water fish aggregation devices off South Carolina, U.S.A. *Environmental Biology of Fishes* 29: 241–262.
- Rosenberg, A., T. E. Bigford, S. Leathery, R. L. Hill & K. Bickers (2000). Ecosystem approaches to fishery management through essential fish habitat. *Bulletin of Marine Science* 66: 535–542.
- Rogers, C.S., T.W. Pietsch, R.J. Arnold & J.E. Randall (2010). The Sargassum Frogfish (*Histrio histrio* Linnaeus) observed in mangroves in St. John, US Virgin Islands. *Coral Reefs* 29: 577. https://doi. org/10.1007/s00338-010-0636-z
- Wells, D.R.J. & J.R. Rooker (2004). Spatial and Temporal Patterns of Habitat Use by Fishes Associated with Sargassum Mats in the northwestern Gulf Of Mexico. *Bulletin of Marine Science* 74(1): 81–99.
- **SNEPCo (2014).** Draft terms of Reference for the Environmental evaluation/biological Monitoring studies of Bonga main field (OML-118). Shell Nigeria Exploration and Production Company Limited, 29pp.
- [https://www.flickr.com/photos/artour\_a/3668148849, downloaded 31 October 2016]



Journal of Threatened Taxa | www.threatenedtaxa.org | 26 June 2021 | 13(7): 18903–18907 ISSN 0974-7907 (Online) | ISSN 0974-7893 (Print) https://doi.org/10.11609/jott.5810.13.7.18903-18907 #5810 | Received 25 February 2020 | Final received 16 December 2020 | Finally accepted 09 May 2021

# A new distribution record of stomatopods *Odontodactylus japonicus* (De Haan, 1844) and *Lysiosquilla tredecimdentata* (Holthuis, 1941) from the Puducherry coastal waters, east coast of India

S. Nithya Mary <sup>1</sup>0, V. Ravitchandirane <sup>2</sup>0 & B. Gunalan <sup>3</sup>0

<sup>1,2</sup> Department of Zoology, Kanchi Mamunivar Government Institute for Postgraduate Studies and Research, Lawspet, Puducherry 605008, India.

<sup>3</sup> Thiru Kolanjiappar Government Arts College, Virudhachalam, Tamil Nadu 606001, India.

<sup>1</sup> sofinithy@gmail.com (corresponding author), <sup>2</sup> vairavit@yahoo.co.in, <sup>3</sup> aquagunal@gmail.com

Abstract: Stomatopods in India are well known with 79 species recorded to date. Here I report the Odontodactylus japonicus (De Haan, 1844) and Golden Mantis Shrimp Lysiosquilla tredecimdentata Holothuis, 1941 for the first time in Puducherry coastal waters. A single specimen of Lysiosquilla tredecimdentata was collected from by-catch in the Nallavadu landing centre, Puducherry coast on 19 November 2019 and two specimens of L. tredecimdentata were recorded again in Pillaichavadi landing centre of Puducherry coast on 22 November 2019. One specimen of Odontodactylus japonicus was collected at Nallavadu landing centre, Puducherry coast on 20 December 2019. The present study was undertaken to identify the status of distribution, habitat, and ecological aspects along with the information of spread, confinement, endemism as well as rare, threatened and endangered species. The significance of these new observations is to discern the taxonomic position and characteristics for better understanding of the mantis shrimp group. The specimens were identified, described, illustrated, and measured morphometrically.

**Keywords**: By-catch, Golden Mantis Shrimp, morphometric measurements.

Macro invertebrates, especially crustaceans, molluscs, and echinoderms play an important role in ecological interdependence with other species and have a marked influence on benthic community structure

(Venkataraman & Wafar 2005; Bijukumar 2008; Wafar et al. 2011). Stomatopods, also called mantis shrimps, are elongate, flattened, shrimp- or lobster-like crustaceans (Carpenter & Neim 1998) and notable for their aggressive behaviour. Stomatopod crustaceans are common members of benthic ecosystems in tropical and subtropical marine and brackish waters throughout the world (Antony et al 2010). The attributed feature of stomatopods are the large well-built raptorial appendages for capturing the prey by 'spiking' or 'smashing' depending on the dactyl is extended or held folded while going on a foray. Stomatopods are prevalent and appealing inhabitants of coral reefs. They form a cardinal status in the ocean food chain (Caldwell 2006). They are a source of food and medicine (Subasinghe 1999). To date, about 485 species, 115 genera, and 17 families of mantis shrimp are described (WoRMS 25 December 2018). The diversification of stomatopods in India put the foundation for the publication of the first monograph of the Indo-Pacific mantis shrimps (Stomatopoda) (Kemp 1913). Succeedingly, numerous studies drawn out the

**OPEN ACCESS** 

@ O

Date of publication: 26 June 2021 (online & print)

Citation: Mary, S.N., V. Ravitchandirane & B. Gunalan (2021). A new distribution record of stomatopods *Odontodactylus japonicus* (De Haan, 1844) and *Lysios-quilla tredecimdentata* (Holthuis, 1941) from the Puducherry coastal waters, east coast of India. *Journal of Threatened Taxa* 13(7): 18903–18907. https://doi. org/10.11609/jott.5810.13.7.18903-18907

**Copyright:** <sup>©</sup> Mary et al. 2021. Creative Commons Attribution 4.0 International License. JoTT allows unrestricted use, reproduction, and distribution of this article in any medium by providing adequate credit to the author(s) and the source of publication.

Funding: Self-funded.

Competing interests: The authors declare no competing interests.

Acknowledgements: We thank the Director of Kanchi Mamunivar Government Institute for Postgraduate Studies and Research, Puducherry for allowing us to carry out this work. We also thank our PG and Research Department of Zoology for their intellectual support and encouragement. A special thanks to the fishermen of Puducherry coastal villages who helped us to collect the specimens.

Editor: Anonymity requested.

New distribution record of stomatopods from eastern coast of India

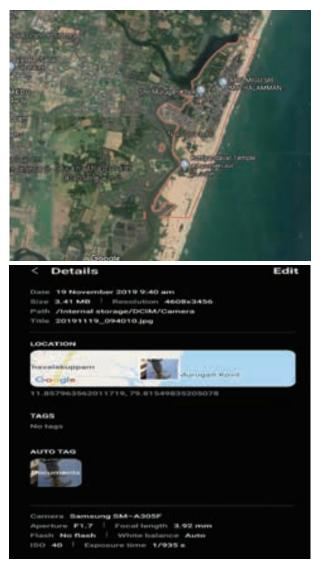


Image 1. Map showing the place of Nallavadu Landing, Puducherry.

information of Indian Stomatopoda (Kemp & Chopra 1921; Shanbogue 1969, 1986; Ghosh 1991, 1995, 1998); the most recent checklist of Indian stomatopods records 79 species (Roy & Gokul 2012). Although stomatopods occur along the entire Indian coast, most published records are from localities on the eastern coast. Recent studies of commercial trawl by-catch primarily along the southern and southwestern coasts (Tamil Nadu and Kerala) resulted in numerous new records and discoveries of decapod crustaceans (Komai et al. 2013; Kumar et al. 2013; Ng et al. 2016, 2017; Yang et al. 2017). The pan tropical stomatopod genus Lysiosquilla, which includes the largest known stomatopods, comprises 12 species, five of which are reported in the Indo-West Pacific region. The odontodactylid mantis shrimp is the only genus found in the family Odontodactylidae.

These are relatively small when compared to banded mantis shrimp and it displays rare occurrence in Indian waters. The present study documented the first record of *Odontodactylus japonicus* and Golden Mantis Shrimp *Lysiosquilla tredecimdentata* from Puducherry coastal waters, eastern coast of India.

# MATERIALS AND METHODS

A single specimen of *L. tredecimdentata* was collected from by-catch in the Nallavadu landing centre, Puducherry coast on 19 November 2019 (Image 1) and two specimens of *L. tredecimdentata* were recorded again in Pillaichavadi landing centre of Puducherry coast on 22 November 2019 (Image 3). One specimen of *O. japonicus* was collected at Nallavadu landing centre, Puducherry coast on 20 December 2019 (Image 2). All the specimens were collected as a bycatch by hand picking and its identification was carried out using standard guidelines (Manning, 1978; Ahyong et al., 2008). Terminology, description and morphometric measurements generally follow Manning (1978) and Ahyong (2001).

### RESULTS

# Odontodactylus japonicus, De Haan, 1844

Class: Malacostraca Latreille, 1802 Order: Stomatopoda Latreille, 1817 Family: Odontodactylidae Manning, 1980 Genus: Odontodactylus Bigelow, 1893 Species: *japonicus* De Haan, 1844

Material observed: Paratype, ZSI/MBRC-D1-623, Male, 20.xii.2019, Nallavadu, Puducherry, 11.858N, 79.815E, NW-3543 (Image 2, Table 1), at 18 km, 30 m depth, coll. Nithya Mary Systematic position

### **Diagnostic characters**

Carapace, thorax, and abdomen smooth, not trimmed with any longitudinal ridges. Antennular scale with smooth anterior margin, without setae in adults. Rostral plate triangular. Raptorial claw short and strengthened at base of terminal segment, adapted for smashing prey; inner margin of dactyl not toothed with more than 5; proximal margin strongly inflated; telson mid-dorsal surface with distinct median carina and four longitudinal carinae either side of midline. Uropodal exopod proximal distinctly longer than distal segment; outer margin with 10–12 movable spines.

### Colour in life

Overall pink in colour. Antennal scale white dorsally

### Table 1. Morphometric measurements of Odontodactylus japonicus

Measurements (mm)	O. japonicus
Total length	126
Carapace length	32
Carapace width	39
Thorax length	15
Abdomen length	58
Rostral plate length	4
Rostral plate width	7
Antennal scale length	5
Antennal scale width	3
Raptorial propodus length	29
Raptorial propodus depth	10
Telson length	21
Telson width	35
Total wet weight	25g



Image 2. Odontodactylus japonicus.

with purple and orange ventrally. Uropod yellow with red setae. Exopod with outer movable spines yellow orange with blue posterior margin; distal end of endopod and exopod with red setae. Anterior carapace with brown patches.

### Remarks

Specimen of *O. japonicus* examined above show adult diagnostic characters. The longitudinal carina on the inner intermediate denticle and the colour pattern resembles adults. It inhabits in level sandy or shelly substrates from 30–80 m depth. *Odontodactylus* is the only genus found in the family Odontodactylidae. Nothing much is known about the biology of odontodactylids and there is no organised fisheries known to exist for them. Ahyong & Kumar (2018), reported the first record of *O. japonicus* from Muttom, Tamil Nadu. Since then, Kumar reported *O. japonicus* in east coast, after which there is no record of *O. japonicus*. We report this species for the first time in Puducherry coastal waters, the east coast of India. The previously known Indian Ocean distribution of *O. japonicus* is highly disjunct and hence the present record has enlarged the distributional gap.

# **Ecology and Distribution**

Homed in simple U-shaped burrows and lined and covered with rubble (Caldwell 2006). Indo-West Pacific, from the western Indian Ocean to Australia and Japan (Manning 1967).

### Lysiosquilla tredecimdentata Holthuis, 1941

Class: Malacostraca Latreille, 1802 Order: Stomatopoda Latreille, 1817 Family: Lysiosquillidae Giesbrecht, 1910 Genus: *Lysiosquilla* Dana, 1852 Species: *tredecimdentata* Holthuis, 1941

Material observed: Paratype, ZSI/MBRC-D1624, Male, 19.xi.2019, Nallavadu, Puducherry, 11.858N, 79.815E, NW-3543 and again 22.xi.2019, Pillaichavadi Puducherry, 12.008N, 79.858E, NW 4892 (Image 1, 3, Table 2), at 18 km, 30 m depth, coll. Nithya Mary.

# **Diagnostic characters**

The texture of Carapace, thorax, and abdomen are smooth without any carina or ridges; raptorial claw large and slender with 9–13 teeth. Rostral plate cordate and broad. Eyes T-Shaped, with large, bilobed cornea; pereiopods 1–3 with slender, elongate endopod. Uropodal protopod with small spine anterior to endopod articulation. Telson lacking movable sub median teeth and longitudinal carina.

## Colour in life

Lysiosquillids are clearly banded with alternate light and darkly pigmented bands. Carapace with three dark, broad, transverse bands intervened by narrower pale bands. Uropodal exopod with distal ½ of proximal segment and proximal 2/3 of distal segment black; outer movable spines dark red. Uropodal endopod with distal 2/3 black. Antennal scale with dark brown outline. Pereiopods with pink setae on distal segment.

### Remarks

Morphological characteristics of the specimen

(T)

#### Table 2. Morphometric measurements of Lysios quilla tredecimdentata

Measurements (mm)	L. tredecimdentata
Total length	295
Carapace length	65
Carapace width	85
Thorax length	69
Abdomen length	146
Rostral plate length	8
Rostral plate width	13
Antennal scale length	26
Antennal scale width	5
Raptorial propodus length	13
Raptorial propodus depth	45
Telson length	45
Telson width	69
Total wet weight	250 g



Image 3. Lysiosquilla tredecimdentata.

indicate that it belongs to banded mantis shrimps from the family Lysiosquillidae (Giesbrecht, 1910) and it is perfectly synchronized with the original description given by Holothuis (1941) and Shanbhogue (1970). Lysiosquillids live in monogamous pairs in long, deep burrows in coral reef flats, mud flats and soft sub tidal substrates (Ahyong et al. 2008). Pillai & Thirumilu (2006) have reported *L. tredecimdentata* from Cuddalore fishing harbour, Tamil Nadu coast of India. Silambarasan & Senthilkumaar (2014) reported the first occurrence of *L. tredecimdentata*, from Kasimedu fishing harbour, Chennai coast, Tamil Nadu, India and Chesalin (2013) also reports first record of the same species in the Omani waters of the Arabian Sea.

### **Ecology and Distribution**

The species inhabits deep burrows on intertidal sand and mudflats, and level sub tidal substrates to 30 m (Ahyong 2001). Almost nothing is known about the biology of Lysiosquillids. According to Manning (1998) they make burrows with double entrance, one at each end, in level-bottom habitats in shallow water, from shore to a depth of about 25 m. Although they generally hunt from the mouth of their burrow, they occasionally leave their burrows and may be caught at night by lights or in trawls.

The known distribution of *L. tredecimdentata* is from Yemen (Red Sea) (Holthuis 1941) southward to Madagascar (Manning 1968) and South Africa (Manning 1978); from India eastward to Thailand, Vietnam, Taiwan, Australia and the central Pacific (Ahyong 2001). This is the first record of this species from the Puducherry coastal waters.

### REFERENCES

- Ahyong, S.T. & A. Bijukumar (2018). First records of seven species of mantis shrimp from India (Crustacea: Stomatopoda). *Zootaxa* 4370(4): 381–394. https://doi.org/10.11646/zootaxa.4370.4.4
- Ahyong, S.T. (2001). Revision of the Australian stomatopod Crustacea. *Records of the Australian Museum*, Supplement 26: 1–326.
- Ahyong, S.T., T.Y. Chan & Y.C. Liao (2008). A Catalog of the Mantis Shrimps (Stomatopoda) of Taiwan. National Science Council, Taipei, 191pp.
- Antony, P.J., S. Dhanya, P.S. Lyla, B.M. Kurup & S.A. Khan (2010). Ecological role of stomatopods (mantis shrimps) and potential impacts of trawling in a marine ecosystem of the southeast coast of India. *Ecological Modelling* 221: 2604–2614.
- Bijukumar, A. (2008). Biodiversity of trawl bycatch in Kerala coast, south Indian, pp. 236–243. In: Natarajan, P., K.V. Jayachandran, S. Kannaiyan, B. Ambat & A. Augustine (Eds.). *Glimpses of Aquatic Biodiversity*. Rajiv Ganthi Chair Special Publication. 7, Cochin University of Science and Technology, Kochi.
- Caldwell, R. (2006). "Odontodactylus scyllarus" (On-line). Stomatopods for the Aquarium. Accessed February 22, 2012 at http://www.ucmp. berkeley.edu/arthropoda/crustacea/malacostraca/eumalacostraca/ royslist/species.php?name=o\_scyllarus
- Carpenter, K.E. & V.H. Neim (1998). F.A.O. The Living Marine Resources of the Western Central Pacific, 2: 1046–1155
- Chesalin, M., S. Al-Shajibi, G. Al-Shagaa & S. Al-Kathiri (2013). First Record of the Mantis Shrimp Lysiosquilla tredecimdentata Holthuis, 1941 (Stomatopoda: Lysiosquillidae) in the Omani Waters of the Arabian Sea. Indian Journal of Applied Research 3(55): 609–610.
- De Haan, W. (1833–1850). Crustacea. In: von Siebold, P.F. (Ed.). Fauna Japonica sive descriptio animalium, quae in itinere per Japoniam, jusse et auspiciis superiorum, qui summum in India Batavia Imperium tenent, suscepto, annis 1823–1830 collegit, notis observationibus et adumbrationibus illustravit. A. Arnz, Lugdunum Batavorum, pp. 1–243.
- Fabricius, J.C. (1798) Supplementum Entomologiae Systematicae, Hafniae, ii+572pp.
- Ghosh, H.C. (1991). Crustacea: Stomatopoda. Fauna of Lakshadweep. State Fauna Series 2: 199–212.
- Ghosh, H.C. (1995) Stomatopoda: Crustacea. Hughli Matla Estuary, West Bengal. Estuarine Ecosystem Series 2: 179–189.
- Ghosh, H.C. (1998) Crustacea: Stomatopoda. Fauna of West Bengal. State Fauna Series 3: 417–443.

#### New distribution record of stomatopods from eastern coast of India

- Giesbrecht, W. (1910) Stomatopoden, Erster Theil. Fauna and Flora des Golfes von Neapel, 33, i–vii, 1–239, pls. I–XI.
- Holthuis, L.B. (1941). The Stomatopoda of the Snellius Expedition. Biological Results of the Snellius Expedition, XII. Temminkia 6: 241– 294. https://doi.org/10.11646/zootaxa.4329.5.5
- Kemp, S. & B. Chopra (1921) Notes on Stomatopoda. Records of the Indian Museum 22: 297–311. https://doi.org/10.5962/bhl. part.1475
- Kemp, S. (1913). An account of the Crustacea Stomatopoda of the Indo-Pacific region, based on the collection in the Indian. Museum. *Memoirs of the Indian Museum* 4: 1–217.
- Komai, T., R. Reshmi & A.N.B. Kumar (2013). Rediscovery and range extension of *Ciliopagurus liui* Forest, 1995 and description of a new species of *Pagurus Fabricius*, 1775 (Crustacea: Decapoda: Anomura: Paguroidea) from the Kerala State, south western India. *Zootaxa* 3710: 467–484. https://doi.org/10.11646/zootaxa.3710.5.5
- Kumar, A.B., M.S. Kumar & B.S. Galil (2013). Calappid and leucosiid crabs (Crustacea: Decapoda: Brachyura) from Kerala, India, with the description of a new species of *Mursia Desmarest*, 1823, from the Arabian Sea and redescription of *M. bicristimana* Alcock & Anderson, 1894. *Zootaxa* 3746(4): 529–551. https://doi.org/10.11646/ zootaxa.3746.4.2
- Manning, R.B. (1967). Review of the genus Odontodactylus (Crustacea: Stomatopoda). Proceedings of the United States National Museum 123: 1–35.
- Manning, R.B. (1968). Stomatopod Crustacea from Madagascar. Proceedings of the United States National Museum 124: 1–61.
- Manning, R.B. (1978). Synopses of the Indo-West Pacific species of Lysiosquilla Dana, 1852 (Crustacea: Stomatopoda: Lysiosquillidae). Smithsonian Contributions to Zoology 259: 1–16.
- Manning, R.B. (1998). Stomatopods, pp. 827–849. In: Carpenter, K.E. & V.H. Niem (Eds.). FAO species identification guide for fishery purposes. The living marine resources of the Western Central Pacific. Vol. 2. Cephalopods, crustaceans, holothurians and sharks. FAO, Rome.
- Ng, P.K.L. & A.B. Kumar (2016). Carcinoplax fasciata, a new species of deep-water goneplacid crab from southwestern India and the identity of T. craterifer Rathbun, 1914 (Crustacea: Brachyura:

Pilumnidae). Zootaxa 4272(1): 131–141. https://doi.org/10.11646/ zootaxa.4272.1.7

- Ng, P.K.L., S. Devi & A.B. Kumar (2017). *Typhlocarcinus* kerala, a new species of rhizopine crab from southwestern India, and the identity of *T. craterifer* Rathbun, 1914 (Crustacea: Brachyura: Pilumnidae). *Zootaxa* 4272(1): 131–141. https://doi.org/10.11646/ zootaxa.4272.1.7
- Pillai, S.L. & P. Thirumilu (2006). Large-sized stomatopod Lysiosquilla tredecimdentata from north Tamil Nadu coast. *Marine Fisheries Information Services*, T&E Ser. No. 189pp.
- Shanbhogue, S.L. (1970). Three new records of Stomatopoda (Crustacea) from the seas around India. *Journal of Marine Biological Association of India* 12 (1&2): 197–201.
- Shanbhogue, S.L. (1969). Catalogue of stomatopods in reference collections of the Central Marine Fisheries Research Institute. Bulletin of the Central Marine Fisheries Research Institute 9: 33–36.
- Shanbhogue, S.L. (Ed.) (1986). Studies on stomatopod Crustacea from the seas around India, pp. 515–567. In: James, P.S.B.R. (ed.). *Recent Advances in Marine Biology*. Today & Tomorrow's Printers & Publishers, New Delhi.
- Silambarasan, K. & P. Senthilkumaar (2019). First report of the Golden Mantis Shrimp, Lysiosquilla tredecimdentata Holthuis, 1941 (Crustacea: Stomatopoda) from Chennai coastal waters, southeast India. International Journal Aquatic Biology 7(1): 9–13
- Subasinghe, S. (1999). Chitin from shellfish waste-health benefits over-shadowing industrial areas. *Infofish International* 99: 58–65.
- Venkataraman, K. & M. Wafar (2005). Coastal and marine biodiversity of India. Marine Biological Station, Zoological Survey of India (NIO). *Indian Journal of Marine Sciences* 34(1): 57–75.
- Wafar, M., K. Venkataraman, B. Ingole, S. Ajmal Khan, & P. LokaBharathi (2011). State of Knowledge of Coastal and Marine Biodiversity of Indian Ocean Countries. *PLoS ONE*, 6, 6(1): e14613
- **WoRMS (2018).** *Lysiosquilla tredecimdentata* Holthuis, 1941. World Register of Marine species at http://www.marinespecies.org. Accessed on 12.i.2020
- Yang, C.H., A.B. Kumar & T.Y. Chan (2017). A new slipper lobster of the genus *Petrarctus* Holthuis, 2002 (Crustacea, Decapoda, Scyllaridae) from southwest coast of India. *Zootaxa* 4329: 477–486.



Mary et al.

Journal of Threatened Taxa | www.threatenedtaxa.org | 26 June 2021 | 13(7): 18908–18919

ISSN 0974-7907 (Online) | ISSN 0974-7893 (Print)

https://doi.org/10.11609/jott.6801.13.7.18908-18919

#6801 | Received 13 October 2020 | Final received 31 May 2021 | Finally accepted 02 June 2021

# New records of Agriocnemis keralensis Peters, 1981 and Gynacantha khasiaca MacLachlan, 1896 (Insecta: Odonata) from Maharashtra, India

## Yogesh Koli 10, Akshay Dalvi 20 & Dattaprasad Sawant 30

<sup>12</sup> Department of Zoology, Sant Rawool Maharaj College Kudal, Sindhudurg, Maharashtra 416520, India. <sup>3</sup> MD Community Medicine, Seth G.S. Medical College and KEM Hospital, Mumbai 400012, India. <sup>1</sup>dryjkoli@gmail.com (corresponding author), <sup>2</sup> akshaydalvi123435@gmail.com, <sup>3</sup> dattaprasad.101@gmail.com

Abstract: Agriocnemis kerglensis Peters, 1981 is reported for the first time from Maharashtra, India. Previously it was known from Kerala and Goa states. In this paper we report A. keralensis from Thakurwadi and Bambuli wetlands and Chipi Plateau, Sindhudurg District. Also, the new record of Gynacantha khasiaca MacLachlan, 1896 is confirmed on the basis of specimens collected from Sindhudurg District. Hence, we report the range extension of both A. keralensis and G. khasiaca in northern Western Ghats. Apart from this, a combined checklist of Odonata fauna of Thakurwadi (51 species), Bambuli wetlands (44 species), and Chipi Plateau (51 species) is provided.

Keywords: Agriocnemis, Anisoptera, Gynacantha, range extension, Sindhudurg, Western Ghats, Zygoptera.

Marathi abstract: Agriocnemis keralensis Peters, 1981 ही टाचणी सिंधुदुर्ग जिल्हा, महाराष्ट्र राज्यात पहिल्यांदाच मिळाली आहे. याआधी ही टाचणी केरळ आणि गोवा राज्यातून ज्ञात होती. या पेपरमध्ये आम्ही A. keralensis च्या नोंदी ठाकूरवाडी आणि बांबुळी पाणथळ जागा आणि चिपी पठार येथून करीत आहोत. तसेच, सिंधुदुर्ग जिल्ह्यातून गोळा केलेल्या नमुन्यांच्या आधारे Gynacantha khasiaca MacLachlan, 1896 या चतुराच्या नोंदीची खातरजमा केली आहे. यावरून A. keralensis आणि G. khasiaca ची उत्तर पश्चिम घाटातील विस्तारित नोंद आम्ही करीत आहोत. याव्यतिरिक्त ठाकूरवाडी आणि बांबुळी पाणथळ जागा आणि चिपी पठार येथील चतुर आणि टाचण्यांची एकत्रित यादी देण्यात आली आहे.

India is one of the mega diverse countries of the world in terms of biodiversity. Maharashtra, one of the biggest states in India, has 134 species of Odonata (Tiple & Koparde 2015). Western Ghats as a whole

harbours 174 Odonata species including 56 endemics (Subramanian & Sivaramakrishnan 2002; Subramanian et al. 2011), which increases the importance of habitat conservation.

The narrow strip of land present between Arabian Sea and Western Ghats is known as the Konkan-Malabar region (Watve 2013). Sindhudurg District is one of the biodiverse places situated in this region (Image 8c). Recently, two new species of Odonata, namely, Ceriagrion chromothorax, Joshi & Sawant, 2019 and Bradinopyga konkanensis, Joshi & Sawant, 2020 have been described from Sindhudurg. The district is situated in southern Konkan region covers a total of 5,207km<sup>2</sup> of area and is bounded by the Arabian Sea on the west and the Western Ghats on the east. From the mountain streams of the Western Ghats, from perennial rivers to shallow wetlands on lateritic plateaus and large lakes in the district are ideal habitats for odonate species.

In this paper, we report the first record of Agriocnemis keralensis from Maharashtra, based on one male and one female specimen each, which is the northernmost record for the species and multiple field observations

```
Editor: Ashish D. Tiple, Vidyabharati College, Seloo, Wardha, India.
```

Date of publication: 26 June 2021 (online & print)

Citation: Koli, Y., A. Dalvi & D. Sawant (2021). New records of Agriconemis kerglensis Peters, 1981 and Gynacantha khasiaca MacLachlan, 1896 (Insecta: Odonata) from Maharashtra, India. Journal of Threatened Taxa 13(7): 18908–18919. https://doi.org/10.11609/jott.6801.13.7.18908-18919

Copyright: © Koli et al. 2021. Creative Commons Attribution 4.0 International License. JoTT allows unrestricted use, reproduction, and distribution of this article in any medium by providing adequate credit to the author(s) and the source of publication.

Funding: Self-funded.

Competing interests: The authors declare no competing interests.



Acknowledgements: We would like to thank the principal. Sant Rwool Maharai Mahavidvalava, Kudal for providing necessary facilities for this research. We are grateful to Dr. S.M. Gaikwad, Shivaji University Kolhapur for helping with microscopic photos. We also thank Mr. Shridhar Pednekar for his valuable help in creating the QGIS Map, and Dr Muralidhar G. for allowing us to use his photo of Gynacantha khasiaca.

0 (0)

### New records of odonates from Maharashtra

from nearby areas. Also, the presence of *Gynacantha khasiaca* in the Western Ghats is confirmed based on one male and one female specimen, which is the southernmost record for the species. These records are the range extensions for both the species. In addition to this, we provide a combined checklist of Thakurwadi and Bambuli wetlands and Chipi Plateau.

The present work was started in the year 2020 and carried out at three localities consisting of two wetlands and one plateau (see Table 1). AD & YK first observed Agriocnemis keralensis at Thakurwadi on 20 July 2020 and subsequently from Bambuli wetlands and Chipi Plateau. AD first observed Gynacantha khasiaca from Majgaon on 30 August 2020; 2 males and 1 female of A. keralensis were collected from Thakurwadi wetland and 1 male and 1 female of G. khasiaca were collected from Majgaon, Sawantwadi Taluka with the help of insect collecting nets. Based on these specimens we report new records of the above mentioned species. All specimens were preserved in 70% alcohol and three of them were deposited at Research Collections, National Centre for Biological Sciences (NCBS), Bengaluru, India and one specimen was deposited at Zoological Survey of India (ZSI), Western Regional Centre, Pune. Collected specimens were examined and photographed under the Lawrence and Mayo microscope, model LM-52-3621 at Shivaji University, Kolhapur. Field photographs of specimens were taken by Canon 760D with a 100mm macro lens and Nikon 7500D with Tamron 90mm lens. Identification of the species was done with the help of standard field guides and Fauna of British India (Fraser 1936). Random survey method was applied to document odonate diversity in all above habitats. Morphological terms refer to Garrison et al. (2006). All measurements are given in mm. Abbreviations in the text: FW= fore wing, HW= hind wing, Ax and Px= antenodal and postnodal nervures, Pt= pterostigma, S1-S10= abdominal segments 1–10. Maps used in Image 8 were created using QGIS v3.14.

## Agriocnemis keralensis Peters, 1981 (Image 1, 2)

**Material examined:** Male (NCBS-IBC-BO400): Thakurwadi wetland, Kudal Taluka, Sindhudurg District, Maharashtra, India (16.011°N, 73.648°E, 20m), 20.vii.2020, Yogesh Koli leg.

Female (ZSI, WRC, Ent.4/2828): Thakurwadi wetland, Kudal Taluka, Sindhudurg District, Maharashtra, India (16.011°N, 73.648°E, 20m), 20.vii.2020, Yogesh Koli leg.

### Brief description of male (Image 1)

Head (Image 1b, d): Labium, labrum, anteclypeus,

Table 1. Localities where survey has been conducted in Sindhudurg District, Maharashtra, India.

	Locality	District	GPS coordinates (N, E)	Altitude (m)
01	Thakurwadi wetland, Kudal Taluka	Sindhudurg	16.01, 73.648	20
02	Bambuli wetland, Kudal Taluka	Sindhudurg	16.043, 73.683	16
03	Chipi Plateau, Vengurla Taluka	Sindhudurg	15.993, 73.522	32
04	Majgaon, Sawantwadi Taluka	Sindhudurg	15.886, 73.820	109




Image 1. Agriocnemis keralensis (Peters, 1981) male: a—habitus, lateral view | b—head and thorax, dorsal view | c—caudal appendages, dorsal view | d—face | e—left FW and HW. © a–e— Yogesh Koli.

postclypeus and base of mandible pale yellowish green; vertex and occiput brownish-black, posterior side of head with two yellowish-green post-ocular spots on either side; eyes black above, greenish below.

Thorax: Prothorax (Image 1b) black with horizontal green stripe on its anterior lobe; posterior margin of posterior lobe bordered with green. Synthorax (Image 1a,b) black on its dorsal side with green antehumeral stripe on each side of mid dorsal carina; metepisternum



Image 2. Field images of Agriocnemis keralensis (Peters, 1981): a-male | c-female | d-heteromorph female | A. pygmaea (Rambur 1842): b-male. © a-d-Yogesh Koli.

and metepimeron greenish-yellow; broad black stripe on postero-lateral suture. Legs: pale creamy white with black spines; black stripe on extensor surface of femora.

Wings (Image 1e): Hyaline, Ax: FW left and right= 2; HW left and right= 2. Px: FW left= 7, right= 6; HW left and right= 5. Pt twice as long as broad, yellow-ochraceous.

Abdomen (Image 1a): S1 having lateral side greenish yellow and tergum black on dorsum. S2 with black cobra's hood shaped mark on dorsum. S2–6 blackishbrown to brownish-orange on dorsum and pale brown on lateral. Narrow brown ochraceous annules on the posterior end of each segment, more prominent on dorsum; last 3 segments ochraceous orange.

Caudal appendages (Image 1c): Orange to pale brown; cerci conical and slightly curved inwards, longer than S10 and tip black; paraproacts pale brown, shorter than cerci. Measurements: Abdomen including caudal appendages= 15, FW= 8, HW= 9.

### Brief description of female (Image 2c, d)

Adult female (Image. 2c): Head, prothorax, and pterothorax similar in colour pattern with male. Wings: hyaline, Pt dirty ochraceous yellow. Abdomen: S1–7

broad black stripe on dorsum which expands laterally at the posterior end, greenish-yellow from lateral and ventral side. S8–10 are black on dorsum, pale green ventro-laterally, oval green patch on antero-lateral of S8; caudal appendages pointed, pale green.

Form Heteromorph (Image 2d): Ground colour orange to pale brown. Head: Labium, labrum, anteclypeus, postclypeus pale yellowish-brown; vertex and occiput black; eyes brown above, pale yellowish-green below. Prothorax: Pale brownish-orange. Pterothorax: Two brownish-orange stripes at mid-dorsal carina and run parallel to each other, orange to pale brown on lateral side with pinkish hue in life. Wings: Hyaline, Pt dirty ochraceous yellow. Abdomen: S1–10 orange to pale brown on dorsal, mid dorsal and lateral side with apical narrow pale yellow annule. S8–10 faint black on dorsum fading towards the base. Caudal appendages: pointed, dirty yellow.

**Diagnosis:** Agriocnemis Seyls, 1869 genus has 11 species in India (Subramanian & Babu 2017). From those species, Agriocnemis clauseni (Fraser, 1933), A. femina (Brauer, 1868), A. lacteola (Selys, 1877), A. kalinga (Nair & Subramanian, 2014), A. dabreui (Fraser,




Image 3. *Gynacantha khasiaca* (MacLachlan, 1896) male: a—habitus, lateral view | b— right FW and HW | c—pterostigma, right FW | d—head, dorsal view (Red arrow showing 'T' mark | e—abdomen, lateral view | f—abdomen, dorsal view. © a–f—Yogesh Koli.

1919) are reported from northeastern India (Nair & Subramanian 2014). In fact, A. femina is also reported from the Western Ghats region (Subramanian et al. 2018). A. pygmaea (Rambur, 1842) and A. pieris (Laidlaw, 1919), A. splendidissima (Laidlaw, 1919) are distributed throughout the Indian subcontinent (Kalkman, 2020) . A. keralensis is endemic to the Western Ghats (Kalkman 2020). A. keralensis is identified by its small size, five post-ocular spots (one horizontal and two spots on either side), blackish-brown to brownish-orange abdomen with 'cobra hood' mark on S2. This species is very similar to A. kalinga (Subramanian & Nair, 2014) with respect to cobra shaped hood mark on S2, but differs significantly in case of abdominal colouration. A. pygmaea (Image 2b) which occurs with the same locality can be distinguished by the colour of the abdomen and absence of 'cobra hood' mark on S2.

Distribution (Image 8a,c): Agriocnemis keralensis was described by Peters in 1981 from Kerala and redescribed



Image 4. Caudal appendages of *Gynacantha khasiaca* (MacLachlan, 1896) male: a-dorsal view | b-ventral view | c-left lateral view. © a-c-Yogesh Koli.

by Nair & Subramanian (2014). Recently, it was reported from Goa State (Rangnekar et al. 2010). In this paper, we report the northernmost record of *A. keralensis* from Thakurwadi, Bambuli, and Chipi, which is range extension for the species (Image 8c). A population of *A. keralensis* with good number of males and two females with one heteromorph were observed at Thakrwadi wetland. A total of four individuals were observed at Bambuli wetland. Chipi Plateau had scattered colonies in seasonal ponds with both males and females. No females were observed at Bambuli.

Habitat (Image 7a,b,c): Thakurwadi wetland is a perennial waterbody where many males and two females including heteromorph female of *Agriocnemis keralensis* were found. Individuals were observed in the aquatic grasses. Other species observed were *Agriocnemis pygmaea*, *Urothemis signata*, and *Ceriagrion* spp. Bambuli wetland, a perennial waterbody where four males of *A. keralensis* were found in aquatic grasses. Scattered population was found on lateritic plateau of Chipi in seasonal ponds.




Image 5. Gynacantha khasiaca (MacLachlan, 1896) female: a-habitus, lateral view | b-caudal appendages, dorsal view | c-caudal appendages, left lateral view. © a-c-Yogesh Koli.

# Gynacantha khasiaca MacLachlan, 1896 (Image 3–6)

**Material examined:** Male (NCBS-IBC-BO398): Majgaon, Sawantwadi Taluka, Sindhudurg District, Maharashtra, India (15.886°N, 73.820°E, 109m), 30.viii.2020, Akshay Dalvi leg.

Female (NCBS-IBC-BO399): Majgaon, Sawantwadi Taluka, Sindhudurg District, Maharashtra, India (15.886°N, 73.820°E, 109m), 10.ix.2020, Akshay Dalvi leg.

# Brief description of male (Image 3,4)

Head (Image 3a,d): Labium, labrum bright olivaceous with ochre hue, antefrons and postfrons olivaceous, postfrons having black coloured 'T' mark with stem towards eyes. Eyes bluish-green above and olivaceous below in life, become dull olivaceous post-mortem. Vertex dull black, occiput dark olivaceous, antennae brownish-black.

Thorax. Prothorax yellow to olivaceous. Synthorax (Image 3a) olivaceous green on dorsum with mid dorsal carina brownish-black. Bright grass green on lateral with sharply defined dark brown stripes on humeral suture



Image 6. Field images of Gynacantha khasiaca (MacLachlan, 1896): a, b, d-male | c-female. © a, b, c-Yogesh Koli, © d-Dr Muralidhar G.



Image 7. Habitat photos of: a—Thakurwadi wetland | b—Bambuli wetland | c—Chipi Plateau | d—Majgaon, Sawantwadi. © a—Dattaprasad Sawant, © b–c—Yogesh Koli, © d—Akshay Dalvi.

and postero-lateral suture. A large turquoise blue spot on posterior end of metepimeron separated by a thin brown line from the rest. Ventral part pale brown. Legs: proximally brown, distally dark brownish-black, coxae pale brown

Wings (Image 3b,c): Hyaline, bases of both wings amber coloured, Ax: FW left= 25, right= 23; HW lef= 17, right = 16. Px: FW left= 19, right= 20; HW left= 20, right= 21. FW triangle 5-celled, HW 4–5 celled. Anal triangle 3-celled, anal loop 11–13- celled. Pt dark ochraceous covering five cells in all wings.

Abdomen (Image 3e,f): Tumid at base, significantly constricted at S3, again narrow and cylindrical till the end. S1 brown on dorsum, grass green area on both lateral sides bearing a small yellow spot. S2 black, marked with grass green as follows: narrow irregularly bordered vertical band on dorsum, narrow ring which is incomplete on dorsum, two pairs of lunule shaped spots on each side of mid-dorsal line, ventrally yellow above and pale blue below, auricles pale brown, pale blue above auricles and grass green below auricles. S3–7 black on dorsum and marked with grass green as follows: jugal paired spots and paired apical annules, S3 blue on ventral, S4–7 yellow on antero-lateral. S8–10 black except S8 antero-lateral part having faint yellow markings.

Caudal Appendages (Image 4): Cerci black, almost three times longer than S10 with fine hairs on medial side, apices pointed. Paraprocts black, conical in shape, almost two-thirds the length of cerci, apex blunt.

Measurements: Abdomen including Caudal appendages= 53, FW= 42, HW= 41–42.

# Brief description of female (Image 5)

Head, prothorax, pterothorax (Image 5a) similar to the male. Two sharply defined brown stripes on each side of pterothorax. Legs. Brown proximally, brownishblack distally. Wings. Similar to male with amber colour at base. Ax: FW left= 24, right= 22; HW left= 17, right= 16. Px: FW left= 19, right= 18; HW left= 19, right= 20. Abdomen (Image 5a). Tumid at base, less constricted at S3 than male, remaining narrow and cylindrical. S1 pale brown, S2 black and less marked with grass green on dorsum than male, ventro-laterally pale green changing to yellow on ventral. S3–10 similar to male. Caudal Appendages (Image 5b,c). Black, cerci pointed almost as

Koli et al.

en b

long as S9, ovipositor dark brown.

Measurements: Abdomen including caudal appendages= 55, FW= 44, HW= 45.

Diagnosis: Gynacantha Rambur, 1842 is a genus of large sized dragonflies with 99 species distributed throughout the world (Paulson & Schorr 2020). Among them 14 species are reported in India (Kalkman et al. 2020). G. khasiaca was previously recorded from Assam (Laidlaw 1923; Fraser 1936), Meghalaya (Fraser 1922; Kimmins, 1969; MacLachlan 1896) and West Bengal (Mitra 2002). In this paper, we report new locality of G. khasiaca in northern Western Ghats which is an extension in range for the species. Here we report first confirmatory record in Maharashtra State and entire Western Ghats. 'T' shape mark on postfrons, sharply defined brown stripes on each side of pterothorax, long and pointed cerci, paraprocts almost two-thirds length of cerci are helpful to distinguish it from other species of Gynacantha genus. Gynacantha cattienensis Kompier & Holden, 2017 is similar to G. khasiaca, but previous species is present in Vietnam and can be distinguished from later by the absence of thoracic stripes, different shape of auricle and cerci.

**Distribution (Image 8b,c):** *Gynacantha khasiaca* is previously known from India, Bangladesh, Bhutan, and Nepal. In India, it was recorded from northeastern states, i.e., Arunachal Pradesh, Assam, Meghalaya, West Bengal, and coastal areas of West Bengal. In October 2019, *Gynacantha* cf. *khasiaca* was reported from Thakurwadi wetland, Sindhudurg District, Maharashtra on the basis of photograph of a male (Mujumdar et al. 2020) (Image 6d). With this record, now *G. khasiaca* is reported from two localities from northern Western Ghats. This record is the southernmost range of the species in India.

Habitat (Image 7d): Two males and one female of *Gynacantha khasiaca* were observed at Majgaon Village, Sindhudurg District. All the individuals were attracted to light and came in house of AD in the night time. The place has human population surrounded by trees and seasonal natural streams at close proximity.

# **RESULT AND DISCUSSION**

After multiple surveys in Thakurwadi and Bambuli wetlands and Chipi Plateau, we recorded a total of 65 species of odonates, consisting of five families of Zygoptera and four families of Anisoptera (Table 2). Family Coenagrionidae in Zygoptera and family Libellulidae in Anisoptera had the maximum number of species at all three locations (Table 2; Figure 1). Thakurwadi wetland was recorded with the maximum

Table 2. Family-wise distribution of Odonata of Thakurwadi & Bambuli wetlands and Chipi Plateau.

Family	Thakurwadi Bambuli wetland wetland		Chipi Plateau	Total	
Lestidae	2	0	3	3	
Calopterygidae	2	1	1	2	
Chlorocyphidae	2	0	2	2	
Platycnemididae	2	1	2	2	
Coenagrionidae	16	15	15	17	
Aeshnidae	3	1	1	3	
Gomphidae	1	1	2	2	
Macromiidae	1	1	1	1	
Libellulidae	28	24	24	33	
Total	57	44	51	65	

number of species (57 species) with a special mention of *Ceriagrion chromothorax, Pseudagrion malabaricum*, and *Indothemis limbata*, apart from *Agriocnemis keralensis* and *Gynacantha khasiaca* (Image 9). Chipi Plateau (51 species) and Bambuli wetland (44 species) also had a good number of diversity in terms of species. Out of 65 species, *Agriocnemis keralensis, Ceriagrion chromothorax*, and *Bradinopyga konkanensis* are endemic to the Western Ghats (Table 3). Out of 65 species, 57 are LC (Least Concern), three are DD (Data deficient), and five are NE (Not Evaluated) as per IUCN status.

We report Agriocnmeis keralensis for the first time from Maharashtra and confirm record of Gynacantha khasiaca from Maharashtra. Three localities of A. keralensis in Sindhudurg are the northernmost record of the species which was previously known from Kerala and Goa (Image 8a). Out of the three localities, Thakurwadi and Bambuli are wetlands with moderate human interference. These two are major water sources to nearby human habitation in terms of farming. Third locality, Chipi plateau is a lateritic plateau near Arabian Sea and has many seasonal ponds. G. khasiaca was photographed in Sindhudurg District in October 2019 (Mujumdar et al. 2020) but further confirmation was not done due to lack of specimens. With this record from Majgaon, we confirm the presence of G. khasiaca in northern Western Ghats and report the range extension for the same (Image 8b). Majgaon is a village in Sawantwadi Taluka, surrounded by dense vegetation and some seasonal streams. With all these records, the rich biodiversity of Sindhudurg District is again highlighted. Yet there are many remote and inaccessible

### New records of odonates from Maharashtra



Table 3. Combined checklist of Odonata of Thakurwadi & Bambuli wetlands and Chipi Plateau.

				Location			
	Scientific name	Authority	IUCN status	Thakur-wadi Wetland	Bambuli Wetland	Chipi Plateau	
	Suborder Zygoptera Selys, 1854						
	Family Lestidae Calvert, 1901						
01	Lestes elatus	Hagen in Selys, 1862	LC	1	_	$\checkmark$	
02	Lestes praemorsus	Hagen in Selys, 1862	LC	1	—	$\checkmark$	
03	Lestes viridulus	Rambur, 1842	LC	—	_	$\checkmark$	
	Family Calopterygidae Selys, 1850	)					
04	Vestalis apicalis	Selys, 1873	LC	✓	$\checkmark$	_	
05	Vestalis gracilis	(Rambur, 1842)	LC	1	_	1	
	Family Chlorocyphidae Cowley, 1	937					
06	Heliocypha bisignata	(Hagen in Selys, 1853)	LC	✓	_	1	
07	Libellago indica	(Fraser, 1928)	NE	✓	_	1	
	Family Platycnemididae Yakobsor	a & Bainchi, 1905					
08	Copera marginipes	(Rambur, 1842)	LC	✓	$\checkmark$	$\checkmark$	
09	Copera vittate	Selys, 1863	LC	√	_	1	
	Family Coenagrionidae Kirby, 189	0		·			
10	Aciagrion occidentale	Laidlaw, 1919	LC	✓	$\checkmark$	_	
11	Agriocnemis keralensis*#	Peters, 1981	LC	√	$\checkmark$	1	
12	Agriocnemis pieris	Laidlaw, 1919	LC	√	$\checkmark$	1	
13	Agriocnemis pygmaea	(Rambur, 1842)	LC	√	$\checkmark$	√	
14	Agriocnemis splendidissima	Laidlaw, 1919	LC	√	$\checkmark$	1	
15	Ceriagrion cerinorubellum	(Brauer, 1865)	LC	✓	√	√	
16	Ceriagrion chromothorax*	Joshi & Sawant, 2019	NE	√	√	1	
17	Ceriagrion coromandelianum	(Fabricius, 1798)	LC	√	√	1	
18	Ceriagrion olivaceum	Fraser, 1924	LC	√	√		
19	Ceriagrion rubiae	Laidlaw, 1916	NE	✓	√	√	
20	Ischnura rubilio	Selys, 1876	NE	√	√	1	
21	Ischnura senegalensis	(Rambur, 1842)	LC	√	_	1	
22	Mortonagrion varralli	Fraser, 1920	DD	1	$\checkmark$	1	
23	Pseudagrion decorum	(Rambur, 1842)	LC	_	_	√	
24	Pseudagrion malabaricum	Fraser, 1924	LC	√	√	1	
25	Pseudagrion microcephallum	(Rambur, 1842)	LC	√	√	1	
26	Pseudagrion rubriceps	Selys, 1876	LC	1	$\checkmark$	1	
	Family Aeshnidae Leach, 1815		ļ	1 1			
27	Anax guttatus	(Burmeister, 1839)	LC	✓	√	1	
28	Gynacantha dravida	Lieftinck, 1960	DD	√	_	_	
29	Gynacantha khasiaca#	MacLachlan, 1896	DD	√	_		
	Family Gomphidae Rambur, 1842		ļ	1 1			
30	Ictinogomphus rapax	(Rambur, 1842)	LC	✓	_	1	
31	Paragomphus lineatus	(Selys, 1850)	LC	_	√	1	
	Family Macromiidae Needham, 1						
32	Epophthalmia vittata	Burmeister, 1839	LC	✓	$\checkmark$	1	
	Family Libellulidae Leach, 1815	,			-		
33	Acisoma panorpoides	Rambur, 1842	LC	<b>√</b>	_	1	
34	Brachydiplax sobrina	(Rambur, 1842)	LC	✓ ✓	$\checkmark$	✓ ✓	
35	Brachythemis contaminata	(Fabricius, 1793)	LC	✓ ✓	 ✓	✓ ✓	
36	Bradinopyga geminata	(Rambur, 1842)	LC	✓ ✓	 ✓	 ✓	
37	Bradinopyga konkanensis*	Joshi & Sawant, 2020	NE		_	 ✓	
38	Cratilla lineata	(Brauer, 1878)	LC			• 	

New records of odonates from Maharashtra

	Scientific name	Authority	IUCN status	Thakur-wadi Wetland	Bambuli Wetland	Chipi Plateau
39	Crocothemis servilia	(Drury, 1770)	LC	1	$\checkmark$	1
40	Diplacodes lefebvrii	(Rambur, 1842)	LC	1	_	_
41	Diplacodes nebulosa	(Fabricius, 1793)	LC	1	~	1
42	Diplacodes trivialis	(Rambur, 1842)	LC	1	√	1
43	Hydrobasileus croceus	(Brauer, 1867)	LC	1	~	1
44	Indothemis carnatica	(Fabricius, 1798)	LC	-	~	1
45	Indothemis limbata sita	Campion, 1923	LC	1	_	_
46	Lathrecista asiatica	(Fabricius, 1798)	LC	1	~	_
47	Neurothemis fulvia	(Drury, 1773)	LC	1	_	_
48	Neurothemis intermedia	(Rambur, 1842)	LC	1	_	1
49	Neurothemis tullia	(Drury, 1773)	LC	1	_	_
50	Orthetrum luzonicum	(Brauer, 1868)	LC	1	√	1
51	Orthetrum chrysis	(Selys, 1891)	LC	1	√	1
52	Orthetrum glaucum	(Brauer, 1865)	LC	1	_	_
53	Orthetrum pruinosum	(Burmeister, 1839)	LC	1	√	1
54	Orthetrum sabina	(Drury, 1770)	LC	1	√	1
55	Pantala flavescens	(Fabricius, 1798)	LC	1	√	1
56	Potamarcha congener	(Rambur, 1842)	LC	1	_	1
57	Rhodothemis rufa	(Rambur, 1842)	LC	1	1	1
58	Rhyothemis variegata	(Linnaeus, 1763)	LC	1	~	1
59	Tetrathemis platyptera	Selys, 1878	LC	-	1	_
60	Tholymis tillarga	(Fabricius, 1798)	LC	1	$\checkmark$	1
61	Tramea limbata	(Desjardins, 1832)	LC	√	1	1
62	Trithemis aurora	(Burmeister, 1839)	LC	√	1	1
63	Trithemis festiva	(Rambur, 1842)	LC	√	$\checkmark$	1
64	Trithemis pallidinervis	(Kirby, 1889)	LC	-	$\checkmark$	1
65	Urothemis signata	(Rambur, 1842)	LC	_	$\checkmark$	-

\* Species endemic to Western Ghats | # New records for the Maharashtra State | NE--Not Evaluated | DD--Data deficient | LC--Least Concern

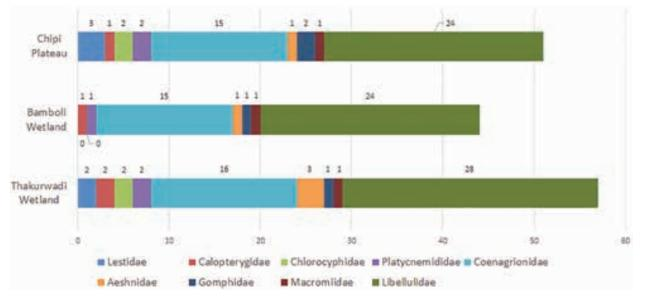


Figure 1. Graphical representation of family-wise distribution of Odonata in Thakurwadi & Bambuli wetlands and Chipi Plateau.

Koli et al.

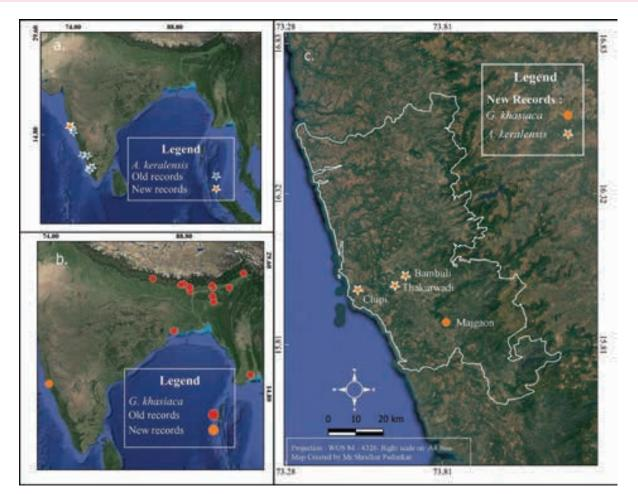


Image 8. Maps depicting the known distribution of: a—Agriocnemis keralensis (Peters, 1981) | b—Gynacantha khasiaca (MacLachlan, 1896) | c—Map of Sindhudurg District with distribution of A. keralensis and G. khasiaca.

locations in the district, which may reveal new records in terms of biodiversity. Hence, systematic surveys of such areas should be conducted for documentation of biodiversity so that long term measures for conserving the habitats can be taken effectively.

Sindhudurg District is one of the richest biodiversity hotspots in India. But there are many threats to the environment due to manmade activities. Rampant deforestation in the foothills of the Sahyadri range, monoculture farming, raw mining on lateritic plateaus, excessive sand mining in river beds are major threats which are causing habitat destruction. Wetlands like Thakurwadi and Bambuli are rich in terms of not only Odonata fauna but also other organisms. There is an immediate need to conserve such wetlands and other water bodies for long term benefits to humans and other organisms. Plateaus like Chipi are unique lateritic plateaus and are facing habitat disturbances due to raw mining, constructions of houses, and roads. The current checklist of Odonata from these localities shows

the richness of biodiversity and highlights the need for effective conservation measures.

### REFERENCES

Conniff, K. (2020). Gynacantha Group. https://odonatanepal.blogspot. com/search/label/ Gynacantha. Accessed on 20 August 2020.

- Fraser, F.C. (1933). The Fauna of British India, including Ceylon and Burma. Odonata. Vol. I. Taylor and Francis, London, 398pp.
- Fraser, F.C. (1936). The Fauna of British India, including Ceylon and Burma. Odonata. Vol. III. Taylor and Francis, London, 113–115pp.
- Garrison, R.W., N. von Ellenrieder & J.A. Louton (2006). The dragonfly genera (Odonata: Anisoptera) of the New World: An illustrated and annotated key. Johns Hopkins University Press, Baltimore, Maryland, 368pp.
- IUCN (2020). The IUCN Red List of Threatened Species. Version 2020-1. https://www.iucnredlist.org. Downloaded on 20 September 2020.
- Joshi, S. & D. Sawant (2020). Description of Bradinopyga konkanensis sp. nov. (Odonata: Anisoptera: Libellulidae) from the coastal region of Maharashtra, India. *Zootaxa* 4779(1): 65–78. https://doi. org/10.11646/zootaxa.4779.1.4
- Kalkman, V. (2015). Photo of female G. khasiaca from Bhutan. Available from: https://observation.org/soort/photos/90610?from=2015-10-13andto=2015-10-13 Electronic version accessed on 20 August 2020.

Koli et al.



Image 9. Field images of: a—Lestes praemorsus (Selys, 1862) male | b—Heliocypha bisignata (Hagen, 1853) male | c—Copera marginipes (Rambur, 1842) male | d—Aciagrion occidentale (Laidlaw, 1919) male | e—Ceriagrion cerinorubellum (Brauer, 1865) copula | f—Ceriagrion chromothorax (Joshi & Sawant, 2019) male | g—Gynacantha dravida (Lieftinck, 1960) male | h—Ictinogomphus rapax (Rambur, 1842) male | i—Epophthalmia vittata (Burmeister, 1839) male | j—Indothemis limbata sita (Selys, 1891) male immature | k—Trithemis aurora (Burmeister, 1839) male | I—Trithemis festiva (Rambur, 1842) male. © a, e, f, h, j, k, I—Dattaprasad Sawant, © c, d—Yogesh Koli, © b, g, i—Akshay Dalvi.

- Kalkman, V., R. Babu, M. Bedjanic, K. Conniff, T. Gyeltshen, K. Khan, K. Subramanian, A. Zia, & A. Orr (2020). Checklist of the dragonflies and damselflies (Insecta: Odonata) of Bangladesh, Bhutan, India, Nepal, Pakistan and Sri Lanka. *Zootaxa* 4849: 1–84. https://doi. org/10.11646/zootaxa.48491.1
- Khan, M.K. (2015). Dragonflies and damselflies (Insecta: Odonata) of the northeastern region of Bangladesh with five new additions to the Odonata fauna of Bangladesh. *Journal of Threatened Taxa* 7(11): 7795–7804. https://doi.org/10.11609/JoTT.o4314.7795-804
- Kompier, T. & J. Holden (2017). A new species of *Gynacantha* Rambur, 1842 from Cat Tien National Park, Vietnam (Odonata: Aeshnidae). *Zootaxa* 4272: 411. https://doi.org/10.11646/zootaxa.4272.3.6
- Mitra, T.R. (2002). Geographical distribution of Odonata (Insecta) of Eastern India, *Memoirs of the Zoological Survey of India* 19 (1): 1–208. http://faunaofindia.nic.in/PDFVolumes/memoirs/019/01/ index.pdf
- Mitra, A., R. Babu & R.A. Dow (2010). Gynacantha khasiaca. The

IUCN Red List of Threatened Species 2010: e.T167396A6341657. Accessed on 29 May 2020. https://doi.org/10.2305/IUCN.UK.2010-4.RLTS.T167396A6341657.en

- Mujumdar, N., D. Sawant, A. Sumanapala, P. Rangnekar & P. Koparde (2020). Rapid multi-taxa assessment around Dhamapur Lake (Sindhudurg, Maharashtra, India) using citizen science reveals significant odonate records. *Journal of Threatened Taxa* 12(13): 16795–16818. https://doi.org/10.11609/jott.6028.12.13.16795-16818
- Nair, M.V. & K.A. Subramanian (2014). A new species of *Agriocnemis* Selys, 1869 (Zygoptera: Coenagrionidae) from eastern India with redescripion of *Agriocnemis keralensis* Peter, 1981. *Records of the Zoological Survey off India* 114: 669–679
- Paulson, D. & M. Schorr (2020). World Odonata list. Last revision: 23 December 2020. Online on the internet. Available from: http:// www.pugetsound.edu/academics/academic-resources/slatermuseum/biodiversity-resources/dragonflies/world-odonata-list2

### New records of odonates from Maharashtra

Accessed 28 December 2020.

- Payra, A., G. Das, A. Pal, D. Patra & A. Tiple (2017). New locality records of a rare Dragonfly *Gynacantha khasiaca* Maclachlan, 1896 (Odonata Aeshnidae) from India. *Biodiversity Journal* 8: 27–32. http://www.biodiversityjournal.com/pdf/8(1)\_27-32.pdf
- Peters, G. 1981. Trocken Zeit-Libellen aus dem indischen Tiefl and (Odonata). Deutsch Entomologische. Zeitschrift (N.F), 28: 93–108.
- Rangnekar, P., M. Borkar & O. Dharwadkar (2010). Additions to the Odonata (Insecta) of Goa. *Journal of Threatened Taxa* 2(4): 805–814. https://doi.org/10.11609/jot.o2286.805–14
- Rison, K.J. & V. Chandran (2020). Observations of the damselfly Platylestes cf. platystylus Rambur, 1842 (Insecta: Odonata: Zygoptera: Lestidae) from peninsular India. Journal of Threatened Taxa 12(10): 16392–16395. https://doi.org/10.11609/jott.5834.12.10.16392-16395
- Subramanian, K.A. (2009). Dragonflies of India A Field Guide. Vigyan Prasar, Department of Science and Technology, Govt. of India, 168pp. http://www.vigyanprasar.gov.in/digilib/

- Subramanian, K.A. & R. Babu (2017). Checklist of Odonata (Insecta) of India. Version 3.0.
- 54pp. https://www.zsi.gov.in/WriteReadData/userfiles/file/Checklist/ Odonata%20V3.pdf Updated till September 2017
- Subramanian, K., G. Emiliyamma, R. Babu, C. Radhakrishnan & S. Talmale (2018). Atlas of odonatan (Insecta) of Western Ghats, India. Zoological Survey of India, Kolkata, 25pp.
- Tiple, A. & P. Koparde (2015). Odonata of Maharashtra, India with Notes on Species Distribution. *Journal of Insect Science* 15: 1–10. https://doi.org/10.1093/jisesa/iev028
- Watve, A. (2013). Status review of rocky plateaus in the northern Western Ghats and Konkan region of Maharashtra, India with recommendations for conservation and management. *Journal of Threatened Taxa* 5(5): 3935–3962. https://doi.org/10.11609/JoTT. o3372.3935-62



Journal of Threatened Taxa | www.threatenedtaxa.org | 26 June 2021 | 13(7): 18920–18924 ISSN 0974-7907 (Online) | ISSN 0974-7893 (Print) https://doi.org/10.11609/jott.4640.13.7.18920-18924 #4640 | Received 31 October 2020 | Final received 15 May 2021 | Finally accepted 29 May 2021

# A new distribution record of the Horn Coral *Caryophyllia grandis* Gardiner & Waugh, 1938 (Anthozoa: Scleractinia) from the Karnataka Coast, India

SHORT COMMUNICATION

# J.S. Yogesh Kumar<sup>1</sup> & C. Raghunathan<sup>2</sup>

<sup>1</sup>Zoological Survey of India, Sundarban Regional Centre, Canning, West Bengal 743329, India. <sup>2</sup>Zoological Survey of India. M-Block. New Alipore, Kolkata, West Bengal 700053. India. <sup>1</sup>yogeshkumarzsi16@gmail.com (corresponding author), <sup>2</sup>raghunathan.c@zsi.gov.in

Abstract: Surveys were conducted under the project entitled "Resource exploration and Inventorisation of Deep Sea ecosystem & Marine ecosystem Dynamics: Sagar Sampada Cruise" by on-board FORV Sagar Sampada Cruise No. 374 from 2 April to 15 April 2018 from Okha to Cochin along the west coast of India. The species Caryophyllia (Caryophyllia) grandis is recorded from a depth of 580m off Karwar, Karnataka and is reported herein as a new distribution record to the Karnataka coast, India.

Keywords: Azooxanthellate coral, Scleractinian coral, west coast.

Scleractinian corals are represented by 627 species in India of which 35 species are azooxanthellate coral, among them nine species belonging to the genus Caryophyllia Lamarck, 1801 (Mondal et al. 2016). The genus Caryophyllia belongs to the family Caryophylliidae, order Scleractinia, suborder Hexacorallia, and commonly called azooxanthellate corals or deep-sea corals. The family Caryophylliidae is one of the 40 presently recognized families of the order Scleractinia (WoRMS 2021) which globally includes more than 300 species belonging to 42 genera (Cairns 1999) of which 90% of azooxanthellate corals and 10% of zooxanthellate corals were reported around the world (Reyes et al. 2009). In

the Indian Ocean, 86 species belonging to the family Caryophylliidae have been reported by Cairns (1999). Among them, 44 species of azooxanthellate corals were reported along the Indian coast (Venkataraman et al. 2003; Venkataraman 2006). A total of 10 species of coral belonging to the genus Caryophyllia was reported from Indian waters, of which five species were reported by Alcock (1898) three species by Venkataraman (2007) and three species by Lazarus & Chandran (2016). The present study gives a detailed description of the species Caryophyllia (Caryophyllia) grandis collected off Karwar, Karnataka coast, India.

(0)

### **MATERIALS AND METHODS**

The present survey was conducted from 2 to 15 April 2018, along the west coast from Okha (Gujarat) to Cochin (Kerala) by on-board the fisheries and oceanographic research vessel FORV Sagar Sampada Cruise No. 374. The specimens examined in the present study were collected by a trawl fishing operation at about 580m depth off Karnataka (14.376°N, 73.027°E), west coast of India. The specimens were examined and identified under a Leica M205 stereo-zoom microscope (Cairns &

Editor: A. Biju Kumar, University of Kerala, Thiruvananthapuram, India.

Date of publication: 26 June 2021 (online & print)

Citation: Kumar, J.S.Y. & C. Raghunathan (2021). A new distribution record of the Horn Coral Caryophyllia grandis Gardiner & Waugh, 1938 (Anthozoa: Scleractinia) from the Karnataka Coast, India. Journal of Threatened Taxa 13(7): 18920–18924. https://doi.org/10.11609/jott.4640.13.7.18920-18924

Copyright: © Kumar & Raghunathan 2021. Creative Commons Attribution 4.0 International License. JoTT allows unrestricted use, reproduction, and distribution of this article in any medium by providing adequate credit to the author(s) and the source of publication.

Funding: ZSI, MoEFCC (F.No. 323-1/2017/Tech./4807 Dated 26.03.2018) funded for Dr. J. S. Yogesh Kumar, Scientist D (MARC).


Competing interests: The authors declare no competing interests.

Acknowledgements: The authors thank to Dr. Stephen D. Cairns, Research Scientist, Department of Invertebrate Zoology, Smithsonian Institution, Washington for identification support. My sincere thanks to Director of Zoological Survey of India, Kolkata and Director of Centre for Marine Living Resources & Ecology (CMLRE), Kochi. Also, thanks to Ministry of Environment, Forests and Climate Change, and Ministry of Earth Sciences, Government of India. I thank the officers and crew of FORV Sagar Sampada (cruise No.374).









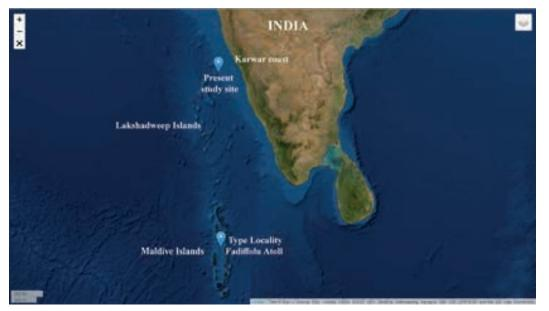


Image 1. Study area with type locality of *Caryophyllia* (*Caryophyllia*) grandis Gardiner & Waugh, 1938 from the Maldives. (Map from https://www.geoplaner.com/ A—Indian coast site | B—Maldives Islands)

Kitahara 2012) and both examples photographed using a Nikon Coolpix W300 camera. The voucher specimens are deposited in the National Zoological Collection, ZSI, MARC, Digha, Reg. No. C5498.

### RESULTS

A total of nine species belonging to the genus *Caryophyllia* has been reported from India (Table 1). Among them, seven species were reported from the Andaman & Nicobar Islands, five species from Lakshadweep Islands, one species each off the Madras and Kerala coast. *Caryophyllia (Caryophyllia) grandis* was observed for the first time from the Karwar coast, Karnataka, India. A detailed description of this species is given below.

### Systematic description

Phylum Cnidaria Verrill, 1865 Class Anthozoa Ehrenberg, 1834 Subclass Hexacorallia Haeckel, 1896 Order Scleractinia Bourne, 1900 Suborder Caryophylliina Vaughan & Wells, 1943 Family Caryophylliidae Dana, 1846 Genus *Caryophyllia* Lamarck, 1801 *Caryophyllia (Caryophyllia) grandis* Gardiner & Waugh, 1938 (Image 1 & 2). Common Name: Horn Coral

Materials examined: Reg. No. C5498, two samples from soft clay and fine sand bottom, off Karwar coast (14.376°N, 73.027°E) Karnataka, west coast of India, Arabian Sea at 580m depth; coll. J.S. Yogesh Kumar.

Diagnosis: Both specimens are curved horn-shaped and free-living. One large specimen corallum is 38mm in size of Greater Calicular Diameter (GCD) and the average height of the corallum is 35mm. The septa are arranged hexamerally in five complete cycles (S1–S5); however, one large specimen 38mm GCD has 24 primary septa and a total of 96 septa (Image 2A left). The second specimen 33mm GCD has 22 primary septa and a total of 88 septa (Image 2A right). The septa S3 are slightly less exsert than primary septa (S1) and a total 24 and 22 paliform lobes are in both specimens, respectively. The paliform are narrower than S4 and border form a crown circling a fascicular columella. The columellar are composed of broad and twisted elements in the centre part of the corallites.

Type locality: West side of Fadiffolu Atoll, Maldive Islands at 494m depth (14.978°N, 73.273°E) Reg. No. BM1950.1.9.211-225 (Cairns & Zibrowius 1997; Kitahara et al. 2010)

Distribution: Maldive (494m), western Australia (399–431 m), Indonesia (251–567 m); South Africa to western Sumatra (183–595 m).

Taxonomical Reference: Veron (1986); Cairns & Keller (1993); Cairns & Zibrowius (1997); Cairns et al. (1999); Kitahara et al. (2010).

Remark: *Caryophyllia (Caryophyllia) grandis* is closely related to *Caryophyllia (Caryophyllia) ambrosia* Alcock, 2007 (Laccadive, 1,000–1,070 fms).

÷.

	Reported name of the species	AN	LAK	KL	TN	KN	Ref.	Status
	Family Caryophyllidae Dana, 1846 Genus Caryophyllia Lamarck, 1801							
1.	Caryophyllia (Acanthocyathus) grayi (Milne Edwards & Haime, 1848)	*					1	Accepted
2.	Caryophyllia (Caryophyllia) ambrosia Alcock, 1898		*				п	Accepted
3.	Caryophyllia (Caryophyllia) clavus Scacchi, 1835 Accepted name: Caryophyllia (Caryophyllia) smithii Stokes & Broderip, 1828	*	*				ш	Synonymised
4.	Caryophyllia (Caryophyllia) ephyala Alcock, 1891	*	*				П	Accepted
5.	Caryophyllia (Caryophyllia) grandis Gardiner & Waugh, 1938	+	+			**	1	Accepted
6.	Caryophyllia (Caryophyllia) paradoxus Alcock, 1898			*			П	Accepted
7.	Caryophyllia arcuata Milne Edwards & Haime, 1848	*	*				I, III	Accepted
8.	Caryophyllia communis (Seguenza, 1863) (fossil species)	*					п	Accepted
9.	Caryophyllia scillaeomorpha Alcock, 1894 Accepted name: Caryophyllia (Caryophyllia) ambrosia Alcock, 1898				*		П	Synonymised

Table 1. List of the species under the genus Caryophyllia Lamarck, 1801 as per the World Register of Marine Species (WoRMS).

\*-Reported | \*\*-present study report | +-doubtful | AN-Andaman & Nicobar | LAK-Lakshadweep | KL-Kerala | TN-Tamil Nadu | KN-Karnataka | Ref.-Reference | I-Venkataraman (2007) | II-Alcock (1898) | III-Lazarus & Chandran (2016).

### DISCUSSION

Azooxanthellate corals are reported from deep water and dark environments (Dinesen 1982, 1983). Nearly 34 species of azooxanthellate corals are known from the seas around the Indian waters (Turner et al. 2001). Venkataraman (2007) reported updated checklist of azooxanthellate corals from the Indian coast. Recently, Lazarus & Chandran (2016) listed a total of 34 species belonging to 17 genera, four families from the Indian coast; of which 20 species were reported from the Andaman & Nicobar Islands, 13 species from the Gulf of Mannar, 12 species from the south-west coast of India, four species each from the Gulf of Kachchh, Lakshadweep, and 3 species from the mid-west coast (Goa). The species Caryophyllia (Caryophyllia) grandis was excluded in the updated list of azooxanthellate corals from the Indian coast (Lazarus & Chandran 2016).

In India, a total of nine species of coral belonging to the genus *Caryophyllia* were reported (Alcock 1898; Venkataraman 2007; Lazarus & Chandran 2016). The species name verified in the WoRMS database, of which seven species status showed accepted and two species synonymised (Table 1). The present study reported *Caryophyllia* (*Caryophyllia*) grandis azooxanthellate coral from Karwar, west coast of India and close to type locality Maldives (Image 1). The species was first described by Gardiner & Waugh (1938) from the Maldives at 494m depth followed by this species was reported from Australia at 431m depth, Indonesia at 567m depth, and South Africa to Western Sumatra at 595m depth (Cairns 1991; Cairns & Keller 1993; Cairns & Zibrowius 1997; Cairns 1998, 1999, 2004). Kitahara et al. (2010) reported the same species from Australian waters, and the size of the corallum is 50mm GCD and curved. The upper theca was white and the lower theca was discoloured. The present reported species, corallum is 39–40 mm in size, horn-shaped and lower thecas are pale white. The species *Caryophyllia (Caryophyllia) grandis* is the first distribution report from off Karwar coast, Karnataka, India.

### REFERENCES

- Alcock, A. (1898). An account of the deepsea Madreporaria collected by the Royal Indian Marine Survey Ship Investigator. Indian Museum, Calcutta, 29pp.
- Cairns, S.D. & M.V. Kitahara (2012). An illustrated key to the genera and subgenera of the recent azooxanthellate Scleractinia (Cnidaria, Anthozoa), with an attached glossary. *Zookey* 227: 1–47.
- Cairns, S.D. & N.B. Keller (1993). New taxa distributional records of Azooxanthellate Scleractinia (Cnidaria: Anthozoa) from the tropical southwest Indian Ocean, with comments on their zoogeography and ecology. Annals of the South African Museum 103: 213–292.
- Cairns, S.D. & H. Zibrowius (1997). Cnidaria Anthozoa: Azooxanthellate Scleractinia from the Philippine and Indonesian regions. *Memoires* du Museum National D Histoire Naturelle 172: 27–243.
- Cairns, S.D. (1991). A revision of the ahermatypic Scleractinia of the Galapagos and Cocos Islands. *Smithsonian Contributions to Zoology* 504: 1–44.
- Cairns, S.D. (1998). Azooxanthellate Scleractinia (Cnidaria: Anthozoa) of western Australia. *Records of the Western Australian Museum* 18: 361–417.
- Cairns, S.D. (1999). Cnidaria Anthozoa: Deep-water azooxanthellate Scleractinia from Vanuatu, and Wallis and Futuna Islands. *Memoires* du Museum National d' Histoire Naturelle 180: 31–167.
- Cairns, S.D. (2004). The azooxanthellate Scleractinia (Coelenterata: Anthozoa) of Australia. *Records of the Australian Museum* 56: 259–329.



Image 2. Caryophyllia (Caryophyllia) grandis: A—Entire specimen | B—View of corallum | C—Lateral view of exsert septa and costa | D—Oblique view | E, F—Calicular views | G—Septa | H—Columella. © J. S. Yogesh Kumar.

### New distribution record of Caryophyllia grandis

do.

Kumar & Raghunathan

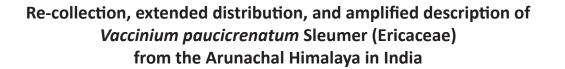
- Cairns, S.D. & N.B. Keller (1993). New taxa and distributional records of azooxanthellata Scleractinia (Cnidaria, Anthozoa) from the tropical south-west Indian Ocean, with comments on their zoogeography and ecology. Annal of the South African Museum 103(5): 213–292.
- Cairns, S.D. & H. Zibrowius (1997). Cnidaria Anthozoa: Azooxanthellate Scleractinia from the Philippine and Indonesian Region. *Memoires du Museum National d' Histoire Naturelle* 172(2): 27–243.
- Cairns, S.D., V. Haussermann & G. Forsterra (2005). A review of the Scleractinia (Cnidaria: Anthozoa) of Chile, with the description of two new species. Zootaxa 1018: 15–46.
- Chairs, S.D. (1999). Cnidaria: Anthozoa: deep-water azooxanthellate Scleractinia from Vanuatu and Wallis and Futuna Island. *Memoires* du Museum National d Histoire Naturelle 31–167pp.
- Dinesen, Z.D. (1982). Regional variation in shade-dwelling coral assemblages of the Great Barrier Reef Province. *Marine Ecology -Progress Series* 7: 117–123.
- Dinesen, Z.D. (1983). Shade-dwelling corals of the Great Barrier Reef. Marine Ecology - Progress Series 10: 173–185.
- Gardiner, J.S. & P. Waugh (1938). The flabellid and turbinolid corals. The John Murray Expedition 1933–34. *Scientific Report* 5: 167–202.
- Kitahara, V.M., S.D. Cairns & D.J. Miller (2010). Monophyletic origin of Caryophyllia (Scleractinia, Caryophylliidae) with descriptions of six new species. Systematics and Biodiversity 8(1): 91–118.
- Lazarus, S. & R. Chandran (2016). Occurrence of azooxanthellate scleractinian corals off Goa, mid-west coast of India. Marine

Biodiversity Records 9: 78.

- Mondal, T., C. Raghunathan & K. Chandra (2016). Scleractinian corals of India: Diversity, distribution, significance and threats, pp. 146–180. Chandra, K., C. Raghunathan, T. Mondal & S. Dash (eds.). *Current Status of Marine Faunal Diversity in India*. Zoological Survey of India, Kolkata, 525pp.
- Reyes, J., N. Santodomingo & S. Cairns (2009). Caryophylliidae (Scleractinia) from the Colombian Caribbean. *Zootaxa* 2262: 1–39.
- Turner, J.R., D. Vousden, R. Klaus, C. Satyanarayana, D. Fenner, K. Venkataraman, P.T. Rajan & N.V.S. Rao (2001). Report of Phase I: Remote sensing and Rapid site assessment survey, April 2001. *Coral Reef ecosystem of the Andaman Islands*. GOI/UNDPGEF, Publ. Director, Zoological Survey of India, Kolkata, India, 76pp.
- Venkataraman, K. (2007). Azooxanthellate hard corals (Scleractinia) from India. Bulletin of Marine Science 209–214pp.
- Venkataraman, K. (2006). Coral reefs in India- National Biodiversity Authority, Chennai, pp. 1–18. Venkataraman, K., C. Satyanarayana, J.R.B. Alfred & J. Wolstenholme (2003). Hand Book Hard Corals of India. Zoological Survey of India, Kolkata, India, 266pp.
- Veron, J.E.N. (1986). Corals of Australia and the Indo-Pacific. many unnumbered figs. North Ryde [Sydney]: Angus and Robertson, xii+644pp.
- WoRMS (2021). Scleractinia. Accessed at: http://www.marinespecies. org/aphia.php?p=taxdetails&id=1363 on 15 May 2021.



Journal of Threatened Taxa | www.threatenedtaxa.org | 26 June 2021 | 13(7): 18925–18932 ISSN 0974-7907 (Online) | ISSN 0974-7893 (Print) https://doi.org/10.11609/jott.5341.13.7.18925-18932 #5341 | Received 16 August 2019 | Final received 02 October 2020 | Finally accepted 27 May 2021



Short communication

### Subhasis Panda 🔘

Angiosperm Taxonomy & Biodiversity Conservation Laboratory, Botany Department, Maulana Azad College, 8, Rafi Ahmed Kidwai Road, Kolkata, West Bengal 700013, India.

bgc.panda@gmail.com

**Abstract:** *Vaccinium paucicrenatum* Sleumer has been re-collected from three different districts of Arunachal Pradesh approximately after 91 years subsequent to I.H. Burkill's collection (no. 36976, K) from Ripsing of outer Abor Hills (presently a part of East and West Siang districts nearby Pashighat area) of Arunachal Pradesh on 8 March, 1912. Due to poor description by the earlier workers, the present paper provides amplified description based on field and herbarium data including leaf anatomy (leaf stomata and vein-islets), detailed extended distribution, live and herbarium images and distribution map for easy identification in the field.

Keywords: Arunachal Pradesh, leaf anatomy, northeastern India.

The genus *Vaccinium* L., consisting of about 140 species (Mabberley 2008), is distributed in tropical Asia, Europe, southeastern Africa, Madagascar, and north and south America. Of these, 28 species are reported to occur in India (Panda & Sanjappa 2014) and are distributed in the eastern Himalaya, northeastern India (except Tripura) and the hill tops of the southern Western Ghats.

vander Kloet et al. (2003), merged Airy Shaw's new species, *Vaccinium setipes*, under *V. paucicrenatum* Sleumer in *Vaccinium* sect. *Aethopus* Airy Shaw based

Competing interests: The author declares no competing interests.

on average-linkage dendrogram calculated from raw data for 76 Vaccinium OTU's (Operational Taxonomic Unit) using the dissimilarity form of Gower's co-efficient for mixed data, principal coordinates analysis, and partitioning analysis (vander Kloet et al. 2003). They re-circumscribed Vaccinium sect. Aethopus Airy Shaw not only merging V. setipes under V. paucicrenatum but also included other four species as valid and another four species as synonyms under these valid species transferring from Vaccinium sect. Vitis-idaea (Moench) W.D.J. Koch. These species are V. nummularia Hook.f. & Thomson ex C.B. Clarke (V. chaetothrix Sleumer as a synonym), V. retusum (Griff.) Hook.f. ex C.B. Clarke (V. haitangense Sleumer as a synonym), V. moupinense Franch. (V. dendrocharis Hand.-Mazz. and V. merrillianum Hayata as synonyms), and V. delavayi Franch.

**OPEN ACCESS** 

 $\odot$ 

Shaw (1948) erected a new species, *V. setipes*, from "Assam population of outer Abor Hills, Ripshing" (Arunachal Pradesh in India) of *V. paucicrenatum* Sleumer based on I.H. Burkill collection (no. 36976, K photo!) which was cited by Sleumer (1941) as *V. paucicrenatum* in the protologue. Shaw (1948) distinguished "Assam"

Editor: Anonymity requested.

Date of publication: 26 June 2021 (online & print)

Citation: Panda, S. (2021). Re-collection, extended distribution, and amplified description of *Vaccinium paucicrenatum* Sleumer (Ericaceae) from the Arunachal Himalaya in India. *Journal of Threatened Taxa* 13(7): 18925–18932. https://doi.org/10.11609/jott.5341.13.7.18925-18932

**Copyright:** © Panda 2021. Creative Commons Attribution 4.0 International License. JoTT allows unrestricted use, reproduction, and distribution of this article in any medium by providing adequate credit to the author(s) and the source of publication.

Funding: Botanical Survey of India awarded me JRF & SRF to survey this work. Tenure: 1999-2004. There is no specific project.



Acknowledgements: Author is grateful to Dr. M. Sanjappa, former director in Botanical Survey of India for his necessary help during field studies, to the curators and librarians of Central National Herbarium (CAL) and ARUN for their essential help during herbarium and taxonomic literature consultations and to CCF, Itanagar for their kind permission. Author is also grateful to the principals of Barasat Govt. College and Darjeeling Government College for granting permission for laboratory work.

population of *V. paucicrenatum* as *V. setipes* due to the presence of unique hispid-setose pedicels and axillary fascicled raceme which are not found in *V. paucicrenatum* Sleumer. Therefore, Shaw (1948) erected a new species, *V. setipes* under *Vaccinium* sect. *Aethopus* Airy Shaw.

As a result of taxonomic revisionary work on the Indian Ericaceae under "Flora of India Project" of the Botanical Survey of India (1999–2004), as well as other national projects (UGC) on Indian Ericaceae (2009–2011) and a project (2014–16) to supervise national scholar (Rajiv Gandhi Fellow, UGC), extensive field visits were done during these periods at different localities of the eastern Himalaya including a major part of Arunachal Pradesh by the author.

From the visits, specimens from three interesting epiphytic *Vaccinium* populations from three different districts of Arunachal Pradesh were collected on 24 April 2003 from Lohit (S. Panda 30881, CAL), 25 February 2010 from Kurung Kumey (S.S. Dash 31690, ARUN-Aruncahal Pradesh Herbarium, Botanical Survey of India at Itanagar), and 21 November 2014 from Lower Subansiri (S. Panda, P. Roy & D.S. Mahanty, 55, DGC-Darjeeling Govt College Herbarium). Number of individual plants were counted at Lohit population (7) and Lower Subansiri population (6). Based on these exomorphological and leaf anatomical data, specimens of *Vaccinium* L. are identified as *V. paucicrenatum* Sleumer. According to Airy shaw (1948), *V. paucicrenatum* was not reported from India. But according to vander Kloet et al. (2003), *V. paucicrenatum* had been reported by Sleumer (1941) based on I. H. Burkill collection (no. 36976, K) from Outer Abor Hills in 1912.

### MATERIALS AND METHODS

The present work is the result of an extensive field visit in different districts of Arunachal Pradesh in 2003–2014 as well as herbarium consultations in Indian herbaria (CAL, DD, ASSAM, ARUN). This work also recorded GPS points (used GARMIN eTrex 10 model) data (latitude-longitude and altitudes) during field visits. The work was carried out partly in Central National Herbarium (Voucher specimen deposited: S. Panda 30881: Lohit population) and partly in the laboratory of Angiosperm Taxonomy & Ecology, Barasat Govt College (S. Panda 30881: Lohit population-leaf anatomy), Darjeeling Govt. College (Lower Subansiri Population

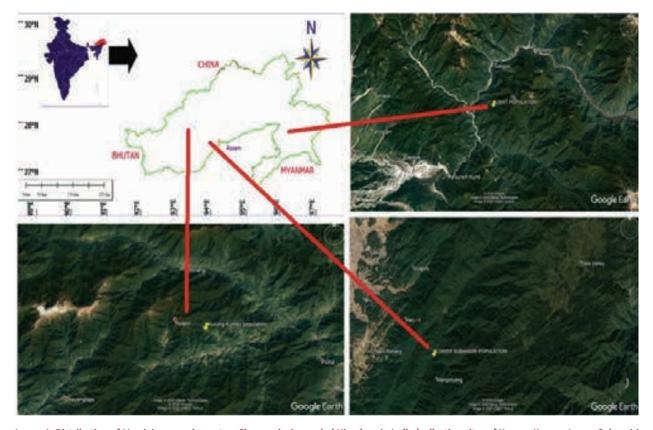


Image 1. Distribution of Vaccinium paucicrenatum Sleumer in Arunachal Himalaya in India (collection sites of Kurung Kumey, Lower Subansiri and Lohit districts with magnified Google Earth imagery). Indian map with Arunachal Pradesh <www.maphill.com>.

Panda et al. 55: Darjeeling Govt College Herbarium). Fruiting materials of *V. paucicrenatum* belonging to S.S. Dash 31690 (ARUN: Arunachal Herbarium, Botanical Survey of India) was consulted in November, 2014 at Arunachal Herbarium by the author. Botanical identity was confirmed with consultation of Type images (BM!; K!) as well as consultation of relevant literature including protologue. Amplified description of *V. paucicrenatum* is based on all three field collections (S. Panda 30881, S.S. Dash 31690, & S Panda et al. 55) as well as type images (Kingdon-Ward 13560, BM; Burkill 36976, K).

### Stomatal slide preparation

Small cubical pieces of leaf blades were excised from the base, middle and apex. Several existing methods viz., 10% HNO<sub>3</sub>-boiling for 10 minutes, 5% KOH overnight (12-24 hours) treatment without boiling and with boiling were done. Pieces were ringed in sterilized water until clear. After clearing, pieces were dehydrated in an ethanol series followed by staining with 10% safranin and mounted onto a microscope slide in DPX (pieces of basal, middle and apical regions on one slide). The slide was examined under Olympus (Tokyo: Model no. SAI740) light microscope using 10X and 40X objectives and camera lucida drawings were made with the help of a drawing prism. The slides (5 for each) are deposited in the Laboratory of Angiosperm Taxonomy, Post Graduate Department of Botany, Barasat Government College (2010) & Darjeeling Govt College (2016). The descriptive terminology follows Dilcher (1974) and Carpenter (2005).

# Methodology of leaf clearing for venation study (areoles)

Entire mature leaves were immersed in 2.5% NaOH solution until clear (closed condition). In the present study, most of the leaves were cleared after eight days of NaOH treatment. After eight days, these NaOHtreated leaf samples were again immersed in 2.5% NaOH solution for 2–3 days followed by one drop chloral hydrate treatment overnight. Leaf samples were then washed in distilled water. After clearing, one good sample (entire leaf) was dehydrated in an ethanol series followed by staining with 1% safranin and mounted onto a microscope slide in DPX (entire leaf in one slide). The slides are deposited in the laboratory of Angiosperm Taxonomy, PG Department of Botany, Barasat Govt. College (2010) & Darjeeling Govt College (2016). The descriptive terminology follows Hickey (1973) and Dilcher (1974).

# Taxonomic treatment and amplified description

# Vaccinium paucicrenatum Sleumer (Images 1–5; Figure 1)

in Engl., *Bot. Jahrb. Syst.* 71(4): 432–433. 1941; Merrill, *Brittonia* 4(1): 157. 1941; Airy Shaw, *Kew Bull.* 1948: 246. 1948; vander Kloet et al., *Acta Bot. Yunnanica* 25(1): 21. 2003; Panda & Sanjappa in Sanjappa & Sashtri, Fasc. Fl. India (Ericaceae) no. 25: 399–400. 2014. Type: Northern Myanmar, Nam Tamai valley, hills east of Putao, 27.753°N & 97.500°E, 1600 m, 09.xii.1937, Kingdon-Ward 13560 (BM, photo!).

Epiphytic trailing profusely branched shrub to 1m high; growing on a fallen *Quercus* tree with irregularly lobed basal lignotubers which are  $5-7 \times 4.5-6.5$  cm, glabrous, pale brown; each lobe of lignotuber appearing like a potato tuber. Stem glabrous, lenticellate; old branches beset with sparsely blackish hispid-setose hairs while current season's branches (young twigs) beset with dense brown hispid-setose hairs (up to 4mm long), terete. Leaves closely appressed to branches, alternate to sub-opposite, lamina usually ovate-elliptic to elliptic (but Lohit population-S. Panda 30881 showed usual elliptic to rarely ovate-elliptic shape), 10-16 × 6-10 mm (Kurung Kumey-S.S. Dash 31690 and Abor Hill-Burkill 16976) populations showed larger leaves viz., 13-16 × 7-10.5 mm and 12-15 × 7-10 mm respectively, while Lohit population- S. Panda 30881 showed smaller leaves  $9-13 \times 7-9$  mm), obscurely serrate at margin (5-6 obscure teeth on each side), serration found only on upper 3/4<sup>th</sup> half but basal 1/4<sup>th</sup> half entire, usually apiculate to rarely acute at apex (Lohit population S. Panda 30881 showed shortly acuminate apex, acumen up to 1mm long), broadly cuneate to subrotundate at base, glabrous on both surfaces, dark green and shiny adaxially while light green abaxially, apical leaves of current season's greenish with purple-red; venation conspicuously brochidodromous with 2-3 pairs of lateral veins, prominent on both surfaces, thinner veins adaxially but comparatively thicker abaxially (however, variations noticed in different populations, viz., Kurung Kumey population showed veins prominent adaxially and obscure abaxially; Lohit population showed veins prominent abaxially while obscure adaxially; Lower Subansiri population showed veins prominent on both surfaces including some leaves of adaxial surfaces showed obscure veins on the same branch). Petioles usually 1mm to rarely 1.5mm long; Lower Subansiri population showed petioles usually beset with tuft of brown hispid-setose hairs up to 3mm long, while dry herbarium materials showed glabrous or hair-scars on

Panda

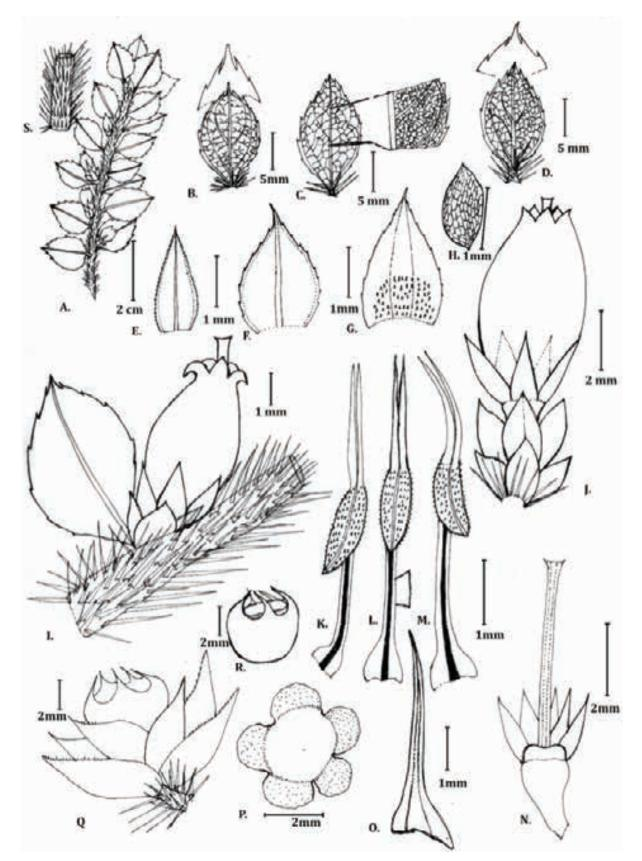


Figure 1. *Vaccinium paucicrenatum* Sleumer: A—habit | B–D—leaves | E—calyx lobe | F–G—bracts | H—seed | I–J—flowers | K–M—stamens | N—pistil | O—stem hair | P—corolla lobes (top view) | Q–R—fruit | S—stem part magnified. Scale bars: (2cm—A), (5mm—B–D), (1mm—E–I, K–M, O), (2mm—J, N, P–R). Drawn from S. Panda et al. 55, DGC (A–P, S) and S.S. Dash 31690, ARUN(Q–R, H).



Image 2 . Live images of Vaccinium paucicrenatum Sleumer: A–B—epiphytic habit on fallen Oak tree | C—close up of current season twig | D—habit with lignotubers (*S. Panda* et al. 55, DGC): Lower Subansiri, Arunachal Pradesh). © S. Panda.

petioles (may be due to deciduous nature of hairs which fall off in dry materials). Racemes almost absent or much reduced and flowers solitary, axillary from middle to subterminal parts of current season's branch. Flowers pentamerous, c. 10mm long including 2–3 mm long short pedicels which are light green, basally hispid-setose with a tuft of brown hairs and encircled by 6–8 brownpurple bracts. Bracts persistent in fruits, ovate-deltoid to broadly ovate, acuminate at apex, 2–3 × 1–1.5 mm, glabrous except basal part of dorsal surface puberulous, obscurely serrate at margin. Calyx purplish-red-white, obconical, persistent in fruits, c. 2.5mm long, glabrous, 5-lobed, basally connate, narrowly deltoid, 1.5–2 × 1 mm, shortly acuminate at apex. Corolla tubularurceolate, white with longitudinal purple-red lines along 5-ridges, c. 6mm long (buds c. 4mm long), glabrous except apical lobes inside puberulous, 5-lobed, apical part 4mm in diam., each lobe minute or 0.5mm long, reflexed after anthesis, puberulous inside. Stamens 10, ecalcarate, c. 5mm long; filaments slender, light green, basally dilated, c. 1.5 mm long, glabrous, filament wall wavy at margin with a prominent median vertical vein 777 Re-collection of Vaccinium paucicrenatum from Arunachal Himalaya




Image 3 . Vaccinium paucicrenatum Sleumer: A—original type image Nam Tamai Valley (Kingdon-Ward 13560, BM) | B—original type image Abor Hills (Burkill 36976, K) | C—S. Panda 30881, CAL (Lohit population) | D–F—fruiting twigs from Kurung Kumey (S.S. Dash 31690, ARUN). © S. Panda.

seen; anther lobes (thecae) oblong to linear-oblong, brown, c. 1.5mm long, verrucate, appendiculate (c. 0.5mm long at the base of thecae), at the apex of thecae c. 2mm long two linear pale yellow tubules seen. Pistil c. 8mm long; ovary glabrous, 1 × 1.5 mm, subglobose, light green, 5-locular on axile placentation; style filiform, light green, c. 5mm long, glabrous, obscure several vertical ridges seen, protruded up to 1mm out of mature flower; stigma truncate. Berries greenish with pinkish tinged apex and 3 × 2.5 mm (immature) to purple-black and 4 × 3.5 mm (mature), encircled with persistent 6–8 purplebrown bracts and five purple-red calyx. Seeds several, obconical, 1.5 × 1 mm, pale brown, scariosus. Floral formula: Br., Brl.,  $\bigoplus$ ,  $\bigcirc$ ,  $K_{_{(S),}} C_{_{(S),}} A_{_{(10),}} G_{_{(S),}}$ Leaf anatomy: Stomata (Image 5G–I): The study

Leaf anatomy: Stomata (Image 5G–I): The study of Light Microscopic stomatal architecture (40X, 100X) includes number, form and arrangement of specialized epidermal cells associated with the stomatal guard cells. Stomata are distributed more or less evenly over the entire abaxial leaf surface in between the veins, but generally not over the finer veins and main veins. The stomata are uniformly distributed in abaxial surface only, Re-collection of Vaccinium paucicrenatum from Arunachal Himalaya

Vaccinium paucicrenatum Sleumer: branches, flower, Image 4. dissected floral parts of lowers Subansiri population (S. Panda et al. 55). © S. Panda.

they are widely separated from each other by epidermal cells.

Stomata type: The investigated species shows only one type, amphiparacytic (Dilcher 1974). Average dimension of stomata is 22.5  $\times$  20  $\mu$ m. Average dimension of guard cells:  $10.3 \times 2.4 \mu m$ . Epidermal cells are variable ranging from polygonal, pentagonal, rectangular to irregular and mostly isodiametric, some are elongated to deltoid. The epidermal walls in surface view are slightly arched to rarely straight. The epidermal walls in the adaxial surface are mostly straight. The maximum length of epidermal cell is 39.5µm and breadth is 22.5µm, while minimum length is 18µm and breadth is 14µm.

Leaf areoles (vein islets) (Image 5 A-F): Quadrangular, pentagonal to rarely triangular in shape. Larger areole: 974 × 614  $\mu$ m. Smaller areole: 374 × 112  $\mu$ m. Areoles: 3 (average) per 1mm<sup>2</sup>. Vein endings: 24 (average) per 1mm<sup>2</sup>; veinlets simple unbranched to branched (once). Branched and unbranched veinlets occur in the same areole. Vein ends: pointed to bifurcated.

Extended distribution: India: Eastern Himalaya (Arunachal Pradesh: outer Abor Hills-Ripshing 1,676m (Adi dominated part of East and West Siang districts)); Lohit District between Tezu & Hayuliang 1,300m 27.972°N & 96.440°E; Lower Subansiri district-between Manipolyang & Pange 2,100m, 27.526°N & 93.899°E;

Kurung Kumey district-above Nyapin 1,570m, 27.719°N & 93.375°E; N Myanmar (Burma-Tibet Frontier: Nam Tamai Valley, Hills east of Putao-899-1,600 m, 27.753°N & 97.500°E). vander Kloet et al. (2003) erroneously reported this species from China (SE Tibet) based on the specimen, Kingdon-Ward 9124 (BM, GH). However, Merrill (1941) and Airy Shaw (1948) reported this specimen from Nam Tamai Valley of N Myanmar.

Habitat: A trailing profusely branched epiphytic shrub up to 1m long growing in the higher branches in the canopy, mostly on Quercus trees at altitudes ranging from 1,295–2,126 m in Arunachal Himalaya while 899– 1,600 m in the hills of Myanmar (Image 1).

Phenology: Flowering in early November to late January, peaking in late November to late December (but rarely in March in Abor Hill population collected by I.H. Burkill 36976). Fruiting: early February to late March, peaking in late February.

Specimens examined: 30881 (CAL, veg), India: eastern Himalaya: Arunachal Pradesh: Lohit District, 45km from Hayuliang toward Tezu, near Salangam, 1,300m, 27.972°N & 96.440°E, 24.iv.2003, coll. S. Panda; 55 (DGC, fl.), Lower Subansiri District, 4km from Manipolyang toward Pange, 2,125m, 27.526°N & 93.899°E, 21.xi.2014, coll. S. Panda et al.; 31690 (ARUN, fr), Kurung Kumey District, above Nyapin, 1,570m, 27.719°N & 93.375°E, 25.ii.2010, coll. S.S. Dash.

### REFERENCES

Airy-Shaw, H.K. (1948). Studies in The Ericales: VIII. A new section of Vaccinium from the Eastern Himalaya. Kew Bulletin 1948: 244-247.

- Carpenter, K.J. (2005). Stomatal architecture and evolution in basal angiosperms. American Journal of Botany 92(10): 1595-1615.
- Dilcher, D.L. (1974). Approaches to the identification of angiosperm leaf remains. Botanical Review 40(1): 1-53.
- Hickey, L.J. (1973). Classification of the architecture of dicotyledonous leaves. American Journal of Botany 60(1): 17-33.
- Mabberley, D.J. (2008). Ericaceae: Vaccinium L. Mabberley's Plant-Book: A Portable Dictionary of Plants, Their Classification and Uses. 3<sup>rd</sup> Edition. Cambridge University Press, Cambridge, 889pp.
- Panda, S. & M. Sanjappa (2014). Vaccinium L, pp. 390-400. In: Sanjappa, S. & A.R.K. Sastry (eds.). Fascicles of Flora of India: Fascicle 25 Ericaceae. Botanical Survey of India, Kolkata.
- Merrill, E.D. (1941). The Upper Burma Plants collected by Captain F. Kingdon Ward on the Vernay-Cutting Expedition 1938-39. Brittonia 4(1): 157.
- Sleumer, H. (1941). Vaccinioideen-Studien. Botanische Jahrbucher Systematik 74(4): 432-433.
- vander Kloet, S.P., T.A. Dickinson & W. Strickland (2003). From Nepal to Formosa, a Much Larger Footprint for Vaccinium sect. Aethopus. Acta Botanica Yunnanica 25 (1): 1-24.

676



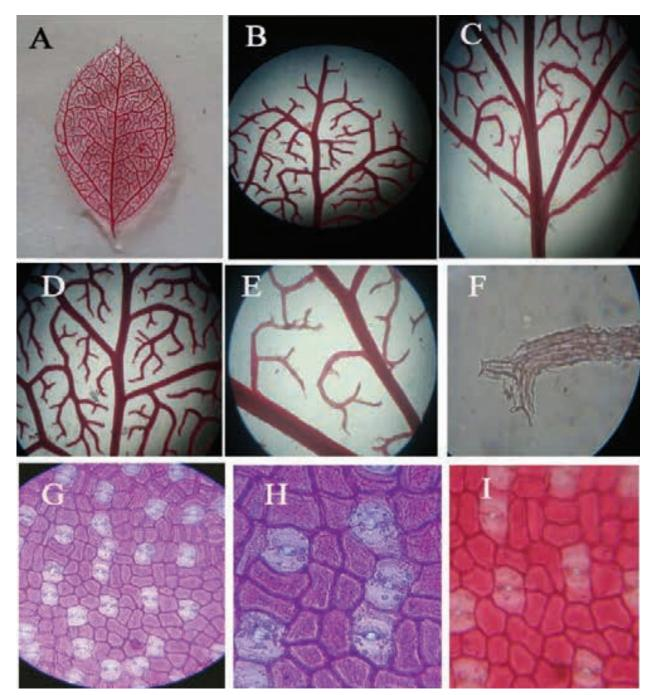


Image 5. Leaf anatomy of *Vaccinium paucicrenatum* Sleumer (S. Panda et al. 55, DGC): A—NaOH-treated entire leaf | B—leaf areole at apex (5X) | C—leaf areoleat base (5X) | D—leaf areole at middle (5X) | E—leaf areole at middle (10X) | F—vein ending (40X) | G–I—stomatal complex (40X) | H—stomatal complex (100X). © S. Panda.



Journal of Threatened Taxa | www.threatenedtaxa.org | 26 June 2021 | 13(7): 18933-18935

ISSN 0974-7907 (Online) | ISSN 0974-7893 (Print)

https://doi.org/10.11609/jott.7013.13.7.18933-18935

#7013 | Received 20 December 2020 | Final received 27 April 2021 | Finally accepted 25 May 2021

### SMAULWILD CATS SPECIAL SERIES

# Photographic record of the Rusty-spotted Cat Prionailurus rubiginosus (I. Geoffroy Saint-Hilaire, 1831) (Mammalia: Carnivora: Felidae) in southern Western Ghats, India

### Devika Sanghamithra<sup>1</sup> & P.O. Nameer<sup>2</sup>

<sup>1,2</sup> Centre for Wildlife Studies, College of Forestry, Kerala Agricultural University, Vellanikkara, Thrissur, Kerala 680656, India. <sup>1</sup>devikasanghamithra@gmail.com, <sup>2</sup>nameer.po@kau.in (corresponding author)

A Rusty-spotted Cat Prionailurus rubiginosus was photographed (Images 1,2) on 8 December 2018 in a dry deciduous forest in Walayar Reserve Forest, Palakkad district in the state of Kerala (Figure 1) during a survey on small carnivores. Camera traps with passive infra-red sensors and motion detectors were used for the study that lasted from 4 December 2018 to 10 January 2019. A total of 31 camera trap stations (Figure 1) were identified based on indirect evidence of small carnivores. The camera traps were installed at a height of 30cm from the ground and with a distance of at least 250m between two stations. They were kept active for 24 hours for 38 days with a total effort of 1,178 camera trap days.

The Walayar Reserve Forest extends over 125.65km<sup>2</sup>, of which 30km<sup>2</sup> is dry deciduous habitat that we surveyed only. The major tree species in this dry deciduous patch include Anogeissus latifolia, Alangium salvifolium, Careya arborea, Tectona grandis, Buchanania axillaris, Garuga pinnata, Cassia fistula, Strebulus asper, Holarhena pubescens, and Clerodendrum infortunatum.

The other mammal species recorded by the camera

traps during the study were Bonnet Macaque Macaca radiata, Tufted Grey Langur Semnopithecus priam, Asian Elephant Elephas maximus, Mouse Deer Moschiola indica, Barking Deer Muntiacus muntjak, Sambar Deer Rusa unicolor, Spotted Deer Axis axis, Gaur Bos gaurus, Wild Boar Sus scrofa, Common Palm Civet Paradoxurus hermaphroditus, Small Indian Civet Viverricula indica, Ruddy Mongoose Herpestes smithii, Stripe-necked Mongoose Herpestes vitticollis, Leopard Cat Prionailurus bengalensis, Tiger Panthera tigris, Leopard P. pardus, Dhole Cuon alpinus, Black-naped Hare Lepus nigricollis, and Indian Crested Porcupine Hystrix indica.

The Rusty-spotted Cat is a small felid that is endemic to India, Sri Lanka, and Nepal (Mukherjee et al. 2016). Along with the Black-footed Cat Felis nigripes, it is among the world's smallest cat species (Sunquist & Sunquist 2009). Since the Rusty-spotted Cat was recorded only once during the entire study period, we assume that it is rare in our study area. Our record of the Rusty-spotted Cat is consistent with its habitat use documented in eastern Gujarat (Patel 2006), Udanti-Sitanadi Tiger

Editor: Angie Appel, Wild Cat Network, Bad Marienberg, Germany.

#### Date of publication: 26 June 2021 (online & print)

Citation: Sanghamithra, D. & P.O. Nameer (2021). Photographic record of the Rusty-spotted Cat Prionailurus rubiginosus (I. Geoffroy Saint-Hilaire, 1831) (Mammalia: Carnivora: Felidae) in southern Western Ghats, India. Journal of Threatened Taxa 13(7): 18933–18935. https://doi.org/10.11609/jott.7013.13.7.18933-18935

Copyright: © Sanghamithra & Nameer 2021. Creative Commons Attribution 4.0 International License. JoTT allows unrestricted use, reproduction, and distribution of this article in any medium by providing adequate credit to the author(s) and the source of publication.

Funding: Kerala Agricultural University.

Competing interests: The author declares no competing interests. The views expressed are those of the author.

Acknowledgements: We thank the principal chief conservator of forests and chief wildlife warden, Kerala Forest Department for granting the permission to conduct the study in the forests of Kerala (WL10-62639/2017 dated 01-08-2018). We thank the divisional forest officer, Palakkad Forest Division, the range forest officer and other staff of Walayar Forest range for logistics and support. We extend our gratitude to Sachin K. Aravind and Sachin Krishna M.V. for their support in the field. We thank the dean, College of Forestry, Kerala Agricultural University for the encouragement and support. The Kerala Agricultural University provided the financial assistance for the study. The INSPIRE senior research fellowship from Department of Science and Technology, Government of India received by the first author (IF160753) is gratefully acknowledged. We are also grateful to three anonymous reviewers and the subject editor for their critical comments.



• 6

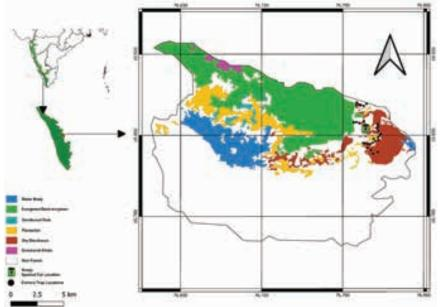


Figure 1. Location of Walayar Reserve Forest in Western Ghats, Kerala, India.





Image 1 & 2. Rusty-spotted Cat *Prionailurus rubiginosus* recorded in Walayar Reserve Forest on 8 December 2018. © Devika Sanghamithra & P.O. Nameer.

### Rusty-spotted Cat in southern Western Ghats

000



Image 3. A camera trap placed in the dry deciduous habitat in Walayar Reserve Forest. © Devika Sanghamithra & P.O. Nameer

Reserve in Chhattisgarh (Basak et al. 2018), Anaikatty Reserve Forest in Tamil Nadu (Mukherjee & Koparde 2014), and in the Aravalli Hills in Rajasthan (Sharma & Dhakad 2020; Singh & Kariyappa 2020). Elsewhere in India, it was also recorded in dry thorn forest, scrub forest, moist deciduous forest, semi-evergreen hill forest and sugarcane fields (Anwar et al. 2012; Kalle et al. 2013; Aditya & Ganesh 2016; Ghaskadbi et al. 2016; Bora et al. 2020; Chatterjee et al. 2020; Deshmukh et al. 2020; Sharma & Dhakad 2020; Silva et al. 2020).

In Kerala, it is present in Periyar Tiger Reserve, Parambikulam Tiger Reserve, Wayanad Wildlife Sanctuary, and Chinnar Wildlife Sanctuary (Shameer et al. 2019). The species is listed as 'Near Threatened' in the IUCN Red List of Threatened Species (Mukherjee et al. 2016) and is protected in India under Schedule I of the Wildlife (Protection) Act, 1972 (Acharjyo 1998). The Rusty-spotted Cat population is thought to decline by 20–25 % over the next three generations, primarily due to predicted habitat loss in central India (Mukherjee et al. 2016). The population is likely to be stable in protected areas; outside protected areas, it is threatened by diseases and road accidents (Mukherjee et al. 2016; Sharma & Dhakad 2020).

Our photographic record of the Rusty-spotted Cat in Walayar Reserve Forest is of interest as there are very few confirmed sightings of this species in Kerala. All the previous records in Kerala were obtained in dry deciduous forests (Shameer et al. 2019), and the present record also supports the Rusty-spotted Cat's preference for this habitat type. Further detailed surveys and ecological studies on this species are needed to ensure its long-term conservation.

#### References

- Acharjyo, L.N. (1998). The six small cats of Orissa. *Envis Wildlife and Protected Areas* 1(2): 18–20.
- Aditya, V. & T. Ganesh (2016). Camera trap records of Rusty-Spotted Cat Prionailurus rubiginosus and Leopard Cat Prionailurus bengalensis (Mammalia: Carnivora: Felidae) from Papikonda National Park, northern Eastern Ghats, India. Journal of Threatened Taxa 8(5): 8815–8819. https://doi.org/10.11609/jott.2401.8.5.8818-88193
- Anwar, M., D. Hasan & J. Vattakaran (2012). Rusty-spotted Cat in Katerniaghat Wildlife Sanctuary, Uttar Pradesh State, India. Cat News 56: 12–13.
- Basak, K., M. Ahmed, M. Suraj, C. Sinha, B.V. Reddy, O.P. Yadav & K. Mondal (2018). First picture and temporal activity of Rusty-spotted Cat from Chhattisgarh, Central India. *Cat News* 67: 27–28.
- Bora, J.K., N. Awasthi, U. Kumar, S. Goswami, A. Pradhan, A. Prasad, D.R. Laha, R. Shukla, S.K. Shukla, Q. Qureshi & Y.V. Jhala (2020). Assessing the habitat use, suitability and activity pattern of the Rusty-spotted Cat *Prionailurus rubiginosus* in Kanha Tiger Reserve, India. *Mammalia* 84(5): 459–468. https://doi.org/10.1515/ mammalia-2019-0032
- Chatterjee, N., P. Nigam & B. Habib (2020). Population density and habitat use of two sympatric small cats in a central Indian reserve. *Plos One* 15(6): e0233569. https://doi.org/10.1371/journal. pone.0233569
- Deshmukh, A., Y. Khadekar, M. Dhore & M.V. Baijuraj (2020). Reunion with the mother: a successful rehabilitaton strategy for displaced wild Rusty-spotted Cat *Prionailurus rubiginosus* (I. Geofroy Saint-Hilaire, 1831) (Mammalia: Carnivora: Felidae) kittens. *Journal of Threatened Taxa* 12(16): 17245–17251. https://doi.org/10.11609/ jott.6466.12.16.17245-17251
- Ghaskadbi, P., B. Habib, Z. Mir, R. Ray, G. Talikdar, S. Lyngdoh, B. Pandav, P. Nigam & A. Kaur (2016). Rusty-spotted Cat in Kalesar National Park and Sanctuary, Haryana, India. *Cat News* 63: 28–29.
- Kalle, R., T. Ramesh, Q. Qureshi & K. Sankar (2013). The occurrence of small felids in Mudumalai Tiger Reserve, Tamil Nadu, India. Cat News 58: 32–35.
- Mukherjee, A. & P. Koparde (2014). Sighting of Rusty-spotted Cat in Anaikatty Reserve Forest, Tamil Nadu, India. *Cat News* 60: 32.
- Mukherjee, S., J.W. Duckworth, A. Silva, A. Appel & A. Kittle (2016). *Prionailurus rubiginosus*. The IUCN Red List of Threatened Species: e. T18149A50662471. Downloaded on 29 March 2020. https://doi. org/10.2305/IUCN.UK.2016-1.RLTS.T18149A50662471.en
- Patel, K. (2006). Observation on Rusty-spotted Cat in eastern Gujarat. Cat News 45: 27–28.
- Shameer, T.T., B. Ramesh & P.S. Easa (2019). Recent records of Rustyspotted Cat from southern Western Ghats, India. Cat News 70: 12–15.
- Sharma, S.K. & M. Dhakad (2020). The Rusty-spotted Cat Prionailurus rubiginosus (I. Geoffroy Saint-Hillaire, 1831) (Mammalia: Carnivora: Felidae) in Rajasthan, India - a compilation of two decades. Journal of Threatened Taxa 12(16): 17213–17221. https://doi.org/10.11609/ jott.6064.12.16.17213-17221
- Silva, A.P., S. Mukherjee, U. Ramakrishnan, C. Fernandes & M. Björklund (2020). Closely related species show species-specifc environmental responses and different spatial conservation needs: *Prionailurus* cats in the Indian subcontinent. *Scientifc Reports* 10: 18705. https://doi.org/10.1038/s41598-020-74684-8
- Singh, H. & A. Kariyappa (2020). Records of Rusty-Spoted Cat *Prionailurus rubiginosus* (I. Geoffroy Saint-Hilaire, 1831) (Mammalia: Carnivora: Felidae) in Mount Abu Wildlife Sanctuary, Rajasthan, India. *Journal of Threatened Taxa* 12(16): 17258–17262. https://doi. org/10.11609/jott.5969.12.16.17258-17262
- Sunquist, M.E. & F.C. Sunquist (2009). Family Felidae, pp. 54–169. In: Wilson, D.E. & R.A. Mittermeier (eds.). Handbook of the Mammals of the World: Carnivores. Lynx Edicions, Barcelona, 727pp.



Journal of Threatened Taxa | www.threatenedtaxa.org | 26 June 2021 | 13(7): 18936–18938 ISSN 0974-7907 (Online) | ISSN 0974-7893 (Print) https://doi.org/10.11609/jott.5919.13.7.18936-18938 #5919 | Received 27 March 2020 | Final received 11 May 2021 | Finally accepted 04 June 2021

# Natural history notes on the highly threatened Pinto's Chachalaca Ortalis remota (Aves: Cracidae)

## Carlos Otávio Araujo Gussoni 100 & Marco Aurélio Galvão da Silva 200

<sup>1</sup> Rua 12B, 621, Vila Indaiá, Rio Claro, SP, 13506-746, Brazil.
 <sup>2</sup> SAVE Brasil, R. Fernão Dias, 219 - casa 2 - Pinheiros, São Paulo - SP, 05427-000, Brazil.
 <sup>1</sup> cogussoni@gmail.com (corresponding author), <sup>2</sup> marcosama@gmail.com

The genus *Ortalis* (Cracidae) is endemic of the Americas and composed of 15 species (Billerman et al. 2020), generally found in pairs or small groups (Sigrist 2006). They present a varied diet including fruits, leaves, seeds, flowers, and arthropods (Billerman et al. 2020).

Pinto's Chachalaca (*Ortalis remota* Pinto, 1960; Aves: Galliformes: Cracidae) (Image 1) is one of the world's rarest cracids, nowadays restricted to fewer than 20 municipalities in eastern Brazil. It is threatened with extinction, listed nationally as "Critically Endangered" (Instituto Chico Mendes de Conservação da Biodiversidade 2018), mainly due to poaching and habitat loss (Rego 2009). It was described by Olivério Pinto as a subspecies of *Ortalis guttata* (Pinto 1960) based on a single specimen collected in Mato Grosso do Sul state and treated as a junior synonym of *Ortalis guttata squamata* by Vaurie (1965). However, recent reference works have considered it a valid taxon, either as a subspecies (e.g., Clements et al. 2019, Remsen et al. 2021) or full species (Silveira et al. 2017). Knowledge about the species' biology is limited, being the sole information available present in Silveira et al. (2017). Therefore, most of the natural history aspects of the species remain virtually unknown. The species is locally known as 'guarda-faca' (an onomatopoeic name which is a reference to the vocal duet of the species, according to locals from Guapiaçu: 'Guarda a faca vovô; tá na cara que eu vou'), 'jacuzinho', 'jacu-cigana', 'jacutinga', and 'jacupemba'.

Field campaigns to study the species were carried out from January to December 2018 (six to ten days each month, distributed in January, March, April, September, October, and December), during 43 days in 11 municipalities in the state of São Paulo (SP), Brazil (Image 2). Searches for the species were conducted in 28 municipalities using playbacks at previously defined points distributed in the visited forest fragments with potential occurrence of the species (riparian forests) every 200m. At each point, the species' calls were played for 5 min, and then 5 min of listening (adapted from Marion 1974; Marion et al. 1981; Schmitz-Ornés 1999).

Editor: Reuven Yosef, Ben Gurion University of the Negev, Eilat, Israel.

Date of publication: 26 June 2021 (online & print)

Citation: Gussoni, C.O.A. & M.A.G. da Silva (2021). Natural history notes on the highly threatened Pinto's Chachalaca Ortalis remota (Aves: Cracidae). Journal of Threatened Taxa 13(7): 18936–18938. https://doi.org/10.11609/jott.5919.13.7.18936-18938

**Copyright:** © Gussoni & da Silva 2021. Creative Commons Attribution 4.0 International License. JoTT allows unrestricted use, reproduction, and distribution of this article in any medium by providing adequate credit to the author(s) and the source of publication.

Funding: Fundação Grupo Boticário de Proteção à Natureza (1108\_20172)

Competing interests: The authors declare no competing interests.

Acknowledgements: We are grateful to the following people for helping us in different ways during our field work: Ana Carolina de Carvalho, André Natale, Charleston Peters, Ciro Albano, Cláudia Brasileiro, Cristine Prates, Dina Bessa, Elmir Rosa, Fábio Olmos, Guto Carvalho, José Ferreira Filho, Lucas Polezi, Luiz Rocha, Lys Pereira, Mr. Nelson (Conselho Municipal de Turismo de Orindiúva), Rafael Cassani, Rodrigo Agostinho and Rogério Machado. To Rodrigo Agostinho for identifying the cecropias. To Alice Reisfeld for translating the manuscript. To Paula Ribeiro Anunciação for elaborating the map and reviewing the manuscript. To the landowners in areas where O. remota occurs and their staff, for allowing access into the study areas: Mr. André (staff - Fazenda Estrela D'Alva, Icém), Cláudio Batista, Mr. Fernando (São José do Rio Preto), João Carlos Jacomino, José Luiz Polezi, Mr. Mário (São José do Rio Preto), Mr. Martinelli, Paulo Roberto de Lina, Mr. Silas (Fazenda Ponte Alta), Mr. Carlos, Mr. Leonardo and Mr. Marcos (Sítio São Luiz, São José do Rio Preto). To the entire SAVE Brasil team for the support during this project. To Fundação Grupo Boticário de Proteção à Natureza for funding this project (1108\_20172). To Vítor Piacentini for helping with the species' English name. To Thiago Vernaschi V. da Costa for reviewing parts of the manuscript.



OPEN ACCESS

### Gussoni & da Silva

8




Image 1. Pinto's Chachalaca Ortalis remota.

For each individual seen, information regarding group size, food items, foraging behavior, and breeding biology were noted. Perches were classified by type (lianas, dry or green branches), inclination (vertical - 81° to 99°; horizontal - up to 10° inclination) and height in relation to the ground, also recording the portion of the branch in which the bird was perched (proximal, median or distal in relation to the trunk).

Group size. Individuals were found mostly in pairs (average individuals per group=  $2.03 \pm 0.67$ ; min= 1; max= 5; n= 54).

Food items. On 14 March 2018, an individual was recorded feeding on the infructescence of *Cecropia pachystachya* Trec. (Urticaceae) in Nova Granada (SP). In 48 seconds of observation, 12 pecks were recorded in at least four infructescences. On 15 December 2018, an individual was seen feeding on *Psidium guajava* L. (Myrtaceae) fruits on the edge of the forest in Guaíra (SP). In addition, in 15 November 2017, individuals were observed feeding on the infructescence of *Cecropia pachystachya* in Guapiaçu (SP).

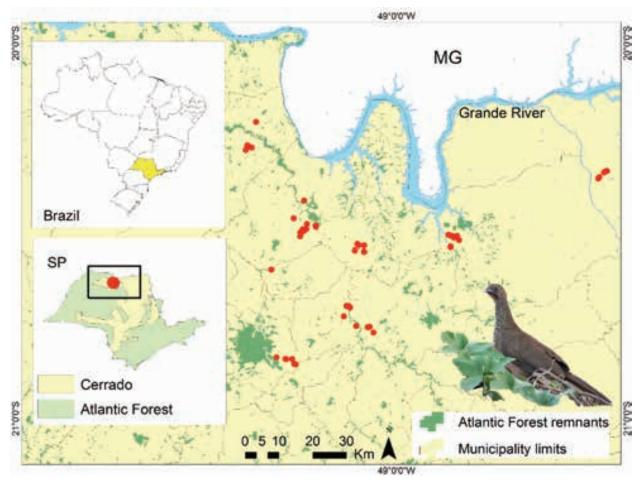


Image 2. Occurrence spots for Ortalis remota sampled in this study. Map elaborated by Paula Ribeiro Anunciação

### Natural history notes on Pinto's Chachalaca

000

Perches. 109 perching locations used by *O. remota* individuals were noted. Of this total, 96 (88.07%) were branches (88 inclined and 8 horizontal) and 13 (11.93%) were liana aggregations. The average inclination of the branches used as perches was  $48.43 \pm 20.19^{\circ}$  (min= 10°; max= 80°) (n= 67). The majority of perches used (67.4%) were green branches, with 32.55% of the records in dry branches and one encounter on the ground (n= 86). The average height of the perches was  $5.58 \pm 2.6$  m (min= 1 m; max= 12.5 m) (n= 109). In half of the observations (52%), the species was seen using the median portion of the perches, while the proximal portion was used 33 times (44%) and the distal portion three times (n= 75).

Reproductive biology. On 25 and 30 January 2018, four young individuals were found in two points (two in each) in the municipality of Guapiaçu (SP). In addition, Ciro Albano and Cristine Prates (pers. comm.) found a subadult following two adults on 16 May 2018, in Nova Granada (SP).

The fact that the species is found preferably in pairs, but also in small groups, agrees with what is described for most species of the genus *Ortalis* (Sigrist 2006). In addition, the two food items registered for the species are also part of the diet of other *Ortalis*. Five species of the genus have already been recorded feeding on *Cecropia* infructescence (Del Hoyo & Kirwan 2020a,b,c,d; Kirwan et al. 2020) and *O. cinereiceps* have already been observed feeding on *Psidium guajava* fruits (Del Hoyo & Kirwan 2020a).

Information on reproductive biology of *Ortalis* is scarce and highly scattered in literature and the data presented here are the first for *O. remota*. In Brazil, the breeding season varies significantly among species in the genus; however, most of the species of *Ortalis* have also been recorded breeding during the period that comprises the last and first months of the year (Billerman et al. 2020).

The data presented here about the perches utilized by the species are the first for the genus. This kind of information, along with the data about diet, group size and breeding biology, is utterly important for the design of ex situ conservation initiatives and breeding the species in captivity, which is one of the conservation strategies suggested by Silveira et al. (2017) for *O. remota*.

Despite the new information obtained in our study, many aspects of species' natural history remain poorly known and we encourage future work focusing on the biology of this highly threatened species.

#### Reference

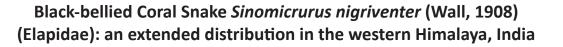
birdsoftheworld.org/bow/home. Electronic version accessed 23 March 2020.

- Clements, J.F., T.S. Schulenberg, M.J. Iliff, S.M. Billerman, T.A. Fredericks, B.L. Sullivan & C.L. Wood (2019). The eBird/Clements Checklist of Birds of the World: v2019. https://birds.cornell.edu/ clementschecklist/download. Electronic version accessed 09 May 2021.
- Del Hoyo, J. & G.M. Kirwan (2020a). Gray-headed Chachalaca (*Ortalis cinereiceps*). In: Del Hoyo, J., A. Elliott, J. Sargatal, D. A. Christie & E. De Juana (eds.). *Birds of the World*. Cornell Lab of Ornithology, Ithaca. https://birdsoftheworld.org/bow/species/grhcha1/cur/introduction. Accessed 23 March 2020. https://doi.org/10.2173/bow.grhcha1.01
- Del Hoyo, J. & G.M. Kirwan (2020b). Rufous-headed Chachalaca (Ortalis erythroptera). In: Del Hoyo, J., A. Elliott, J. Sargatal, D. A. Christie & E. De Juana (eds.). *Birds of the World*. Cornell Lab of Ornithology, Ithaca. https://birdsoftheworld.org/bow/species/ruhcha1/cur/ introduction. Accessed 23 March 2020. https://doi.org/10.2173/ bow.ruhcha1.01
- Del Hoyo, J. & G.M. Kirwan (2020c). Rufous-vented Chachalaca (*Ortalis ruficauda*). In: Del Hoyo, J., A. Elliott, J. Sargatal, D. A. Christie & E. De Juana (eds.). *Birds of the World*. Cornell Lab of Ornithology, Ithaca. https://birdsoftheworld.org/bow/species/ruvcha1/cur/introduction. Accessed 23 March 2020. https://doi.org/10.2173/bow.ruvcha1.01
- Del Hoyo, J. & G.M. Kirwan (2020d). Variable Chachalaca (Ortalis motmot). In: Del Hoyo, J., A. Elliott, J. Sargatal, D. A. Christie & E. De Juana (eds.). Birds of the World. Cornell Lab of Ornithology, Ithaca. https://birdsoftheworld.org/bow/species/varcha1/cur/introduction. Accessed 23 March 2020. https://doi.org/10.2173/bow.varcha1.01
- Kirwan, G. M., J. del Hoyo, N. Collar & D. A. Christie (2020). Speckled Chachalaca (*Ortalis guttata*). In: Billerman, S. M., B. K. Keeney, P. G. Rodewald & T. S. Schulenberg (eds.). Birds of the World. Cornell Lab of Ornithology, Ithaca. https://birdsoftheworld.org/bow/species/ specha3/cur/introduction. Accessed 23 March 2020. https://doi. org/10.2173/bow.specha3.01
- Instituto Chico Mendes de Conservação da Biodiversidade (2018). Livro Vermelho da Fauna Brasileira Ameaçada de Extinção. ICMBio/ MMA, Brasília, 492pp.
- Marion, W.R. (1974). Status of the Plain Chachalaca in South Texas. *The Wilson Bulletin* 86: 200–205.
- Marion, W.R., T. O'Meara & D.S. Maehr (1981). Use of playback recordings in sampling elusive or secretive birds. *Studies in Avian Biology* 6: 81–85.
- Pinto, O.M.O. (1960). Algumas adendas a avifauna brasileira. Papéis Avulsos de Zoologia 14: 11–15.
- Rego, M.A. (2009). Ortalis guttata (Spix, 1825), Galliformes, Cracidae. In: Bressan, P.M., M.C.M. Kierulff & A.M. Sugieda (orgs.) Fauna ameaçada de extinção no estado de São Paulo: Vertebrados. Fundação Parque Zoológico de São Paulo, Secretaria do Meio Ambiente, São Paulo, 645pp.
- Remsen, J.V., Jr., J.I. Areta, E. Bonaccorso, S. Claramunt, A. Jaramillo, D.F. Lane, J.F. Pacheco, M.B. Robbins, F.G. Stiles & K.J. Zimmer (2021). A classification of the bird species of South America. American Ornithological Society. http://www.museum.lsu.edu/~Remsen/ SACCBaseline.htm. Accessed 23 March 2021.
- Schmitz-Ornés, A. (1999). Vulnerability of Rufous-vented Chachalacas (Ortalis ruficauda, Cracidae) to man-induced habitat alterations in northern Venezuela. Ornitologia Neotropical 10: 27–34.
- Sigrist, T. (2006). Aves do Brasil: Uma Visão Artística. Editora Avis Brasilis, São Paulo, 672pp.
- Silveira, L.F., B.M. Tomotani, C. Cestari, F.C. Straube & V.Q. Piacentini (2017). Ortalis remota: a forgotten and critically endangered species of chachalaca (Galliformes: Cracidae) from Eastern Brazil. Zootaxa 4306: 524–536.
- Vaurie, C. (1965). Systematic Notes on the Bird Family Cracidae: Ortalis guttata, Ortalis superciliaris, and Ortalis motmot. American Museum Novitates 2232: 1–36.



Billerman, S.M., B.K. Keeney, P.G. Rodewald & T.S. Schulenberg (2020). Birds of the World. Cornell Lab of Ornithology, USA. https://

Journal of Threatened Taxa | www.threatenedtaxa.org | 26 June 2021 | 13(7): 18939–18942 ISSN 0974-7907 (Online) | ISSN 0974-7893 (Print) https://doi.org/10.11609/jott.7022.13.7.18939-18942 #7022 | Received 23 December 2020 | Final received 08 March 2021 | Finally accepted 27 May 2021



Sipu Kumar 💿, Jignasu Dolia 💿, Vartika Chaudhary 🕲, Amit Kumar 🌆 & Abhijit Das 🚳

<sup>1,2,4,5</sup> Wildlife Institute of India, Post Box # 18, Dehradun, Uttarakhand 248002, India. <sup>3</sup> Forest Research Institute, P.O. New Forest, Dehradun, Uttarakhand 248006, India. <sup>1</sup> sipukumar@wii.gov.in, <sup>2</sup> jdolia@gmail.com, <sup>3</sup> vartikapanwar75@gmail.com, <sup>4</sup> amit@wii.gov.in, <sup>5</sup> abhijit@wii.gov.in (corresponding author),

The Indian Himalaya region (IHR) is bestowed with rich and endemic biodiversity (Pandit et al. 2007). It is broadly categorized into the western Himalaya, central Himalaya, and northeastern Himalaya (Nautiyal et al. 2005). The western Himalayan region has a unique topography, great variation in altitude and a broad range of vegetational and faunal diversity. The region serves as home for a variety of endemic and threatened fauna (Maikhuri 2018). Nested in the western Himalaya, the state of Uttarakhand possesses a distinct identity of its natural ecosystems, which supports a remarkable diversity of fauna, including at least 72 species of reptiles and amphibians (Vasudevan & Sondhi 2010). Interestingly, several studies on snake ecology have been conducted in the world, but a comprehensive understanding in terms of range distribution and population biology of many snakes is still deficient (Mullin & Seigel 2009).

Coral snakes are a large group of elapid snakes (Döring 2020), which are venomous but commonly less involved in envenomation (Richardson & Little 2012). Generally, elapid snakes are fossorial and show solitary behaviour (Döring 2020). Currently, 107 species of coral snakes belonging to five genera are recognized in the world, most of them (~76%) being found in the New World (Uetz et al. 2020). India is home to seven coral snake species (Whitaker & Captain 2004; Smith et al. 2012; Mirza et al. 2020), of these Sinomicrurus macclellandi (Reinhardt, 1844) was considered to have a wide distribution across the Himalaya, the northeastern hills, and adjoining countries, represented by at least five distinct 'colour forms' (Smith 1943).

**OPEN ACCESS** 

• (0)

The Black-bellied Coral Snake was initially described by British naturalist Col. Frank Wall as a variety of the Macclelland's Coral Snake Sinomicrurus macclellandi; however, in a recent study, Mirza et al. (2020) rediscovered this snake from Himachal Pradesh and compared it with existing museum specimens of Sinomicrurus spp. Based on morphological and molecular data, the authors concluded that Sinomicrurus nigriventer (earlier considered as a variety of Sinomicrurus macclellandi) deserves to be considered a distinct species.

Until now, S. nigriventer was only known to occur from Solan District (Kasauli and Nairani localities) of Himachal Pradesh, the western Himalaya (Wall 1908; Mirza et al. 2020). The current communication reports

```
Editor: Raju Vyas, Vadodara, Gujarat, India.
```

Date of publication: 26 June 2021 (online & print)

Citation: Kumar, S., J. Dolia, V. Chaudhary, A. Kumar & A. Das (2021). Black-bellied Coral Snake Sinomicrurus nigriventer (Wall, 1908) (Elapidae): an extended distribution in the western Himalava. India. Journal of Threatened Taxa 13(7): 18939–18942. https://doi.org/10.11609/iott.7022.13.7.18939-18942

Copyright: © Kumar et al. 2021. Creative Commons Attribution 4.0 International License. JoTT allows unrestricted use, reproduction, and distribution of this article in any medium by providing adequate credit to the author(s) and the source of publication.

Funding: None.

Competing interests: The authors declare no competing interests.





Acknowledgements: The authors wish to acknowledge the Director and Dean, Wildlife Institute of India, Dehradun for institutional support and Uttarakhand Forest Department for necessary field permission and constant support. Thanks to Deepak Veerappan (NHM, UK) for exchanging taxonomic information and Monika Sharma for helping in preparation of map.



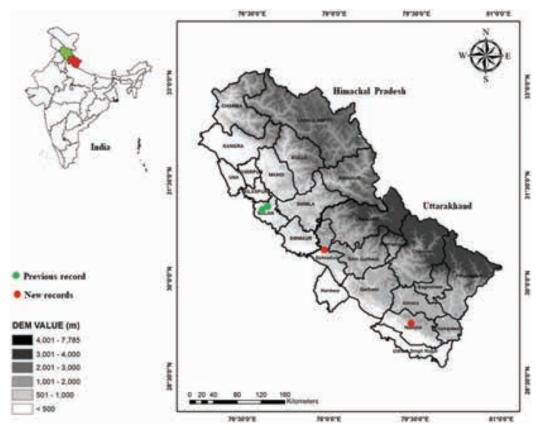


Figure 1. Distribution records of Sinomicrurus nigriventer in Himachal Pradesh and Uttarakhand in the western Himalaya.

for the first time, two confirmed distributional records of *S. nigriventer* from the adjoining Himalayan state of Uttarakhand (Figure 1), extending the geographic range of this newly proposed species further south and east along the western Himalaya.

During recent field explorations in the Kumaon and Garwhal regions of this largely mountainous state, the authors recorded a dead and a live specimen each. A detailed scrutiny of literature such as Reinhardt (1844), Wall (1908), Whitaker & Captain (2004), and Mirza et al. (2020) along with morphological characteristics revealed that both these individuals belong to the *Elapidae* family of *Sinomicrurus* genus, namely, *S. nigriventer*.

The first observation consists of a dead specimen of *S. nigriventer* found on 11 August 2019 from Nainital Forest Division at an elevation of 1,113 m (29.343°N, 79.621°E). The specimen was found upturned by the side of a small foot-bridge crossing a flowing stream (Image 1). Judging from its intact body, and the fact that no rigor mortis had set in, it appeared that this blackbellied coral snake had died recently, but the cause of death could not be ascertained although ants were seen feeding on it. The specimen was collected, fixed and preserved in 70% ethanol and deposited in the museum of the Wildlife Institute of India, Dehradun (WIIAD724). The total length of the snake recorded was 380 mm and tail length was 36 mm. The scale count of this specimen include dorsals 13:13:13, ventrals 231, subcaudals 29 (paired), supralabials 7/7 and infralabials 7/7. The sighting location consisted of rocky slopes amidst riverside and major vegetation observed nearby were Bauhinia vahlii, Debregeasia hypoleuca, Woodfordia fruticosa, Ricinus communis, Ageratina adenophora, Urtica dioica, Rubus ellipticus, Lantana camara, and Rumex nepalensis.

The second, more recent observation consists of a live specimen of *S. nigriventer* encountered in the Bhadraj Block of Benog Wildlife Sanctuary (BWS) in Mussoorie Forest Division (Image 2). The snake was sighted on the way to Bhadraj temple (30.470°N, 77.970°E) during daylight (12:47 h) on 20 September 2020 at an elevation of 1,914 m. Information on the snake species was recorded, the snake was photographed and identified visually based on coloration and body pattern. BWS mainly constitutes of Ban oak *Quercus leucotrichophora* forest with dominant species such as *Rhododendron arboreum, Lyonia ovalifolia, Berberis* spp. and *Ageratina adenophora* and undulating terrain consisting of



Image 1. A dead individual of Sinomicrurus nigriventer found in Nainital Forest Division: A-ventral aspect | B-dorsal aspect. © Jignasu Dolia.

dense grassy slopes (Kumar et al. 2012). The area is characterized by small natural water catchments, although stagnant.

The first record of *S. nigriventer* is an important addition to the knowledge of medically important snakes of Uttarakhand. The recent specimen from Himachal Pradesh was reported from 870m elevation (Mirza et al. 2020) and the two specimens from Uttarakhand were found at 1,100m and 1,900m. Interestingly, both specimens were found during the monsoon period, which may suggest some seasonal activity pattern. Moreover, considering the limited distribution records of the Black-bellied Coral Snake from the western Himalaya, the current communication with a report on its occurrence in Nainital and Mussoorie forest divisions indicates that the cool sub-tropical and temperate forests (1,000–2,000 m) with dense grassy slopes are under-explored in terms of reptilian diversity. Further field investigations are required to determine the status of this venomous snake and to investigate if the species also occurs in similar habitats of the western Himalaya.

#### References

- Döring M. (2020). Elapidae, English Wikipedia Species Pages. Wikimedia Foundation. Checklist dataset. Accessed via GBIF.org on 18 November 2020. https://doi.org/10.15468/c3kkgh
- Kumar, A., M. Mitra, G. Singh & G.S. Rawat (2012). An inventory of the flora of Binog Wildlife Sanctuary, Mussoorie, Garhwal Himalaya. Indian Journal of Fundamental and Applied Life Sciences 2(1): 281– 299.
- Maikhuri, R.K. (2018). Biodiversity of Indian West Himalaya. *The Himalayan Biodiversity* 4:24–28.
- Mirza, Z.A., V. Varma & P.D. Campbell (2020). On the systematic status of *Calliophis macclellandi nigriventer* Wall, 1908 (Reptilia: Serpentes: Elapidae). *Zootaxa* 4821(1): 105–120.
- Mullin S. & Seigel (2009). Snakes: Ecology and Conservation. Cornell University Press, Comstock Publishing Associates, vi+384pp.
- Nautiyal, S., K.S. Ranjan & R.S.C. Shibasaki (2005). Interaction of biodiversity and economic welfare- A case study from the Himalayas of India. *Journal of Environmental Informatics* 6(1): 16–24.

Kumar et al.

Sinomicrurus nigriventer in western Himalaya



Image 2. Sinomicrurus nigriventer recorded in Benog Wildlife Sanctuary, Uttarakhand. © Vartika Chaudhary.

- Pandit, M.K., N.S. Sodhi, L.P. Koh, A. Bhaskar & B.W. Brook (2007). Unreported yet massive deforestation driving loss of endemic biodiversity in Indian Himalaya. *Biodiversity and Conservation* 16(1): 153–163.
- Reinhardt, J.T. (1884). Description of a new species of venomous snake, *Elaps macclellandi*. *Journal of Natural History* 4: 532–534.
- Richardson, J.A. & S.E. Little (2012). Chapter 31: Toxicology, pp. 914– 933. In: *The Cat. Clinical Medicine and Management*. Elsevier Inc., 1398pp. https://doi.org/10.1016/B978-1-4377-0660-4.00031-4
- Smith, M.A. (1943). Fauna of British India, Ceylon and Burma, including the whole of the Indo-Chinese Sub-region. Reptilia and Amphibia. Vol. 3. Serpentes. Taylor and Francis, London, 583pp.
- Smith, E.N., H. Ogale, V. Deepak & V.V.B. Giri (2012). A new species of coralsnake of the genus *Calliophis* (Squamata: Elapidae) from the

west coast of peninsular India. Zootaxa 3437(1): 51–68. https://doi. org/10.11646/zootaxa.3437.1.5

- Stephen J.M. & A.S. Richard (2009). Snakes Ecology and Conservation. Cornell University Press, New York, xviii+381pp.
- Uetz, P., P. Freed & J. Hosek (eds). (2020). The Reptile Database. http://www.reptile-database.org. Accessed on 14 December 2020.
- Vasudevan, K. & S. Sondhi (2010). Amphibians and reptiles of Uttarakhand, India. Wildlife Institute of India, Dehradun, 94pp.
- Wall, F. (1908). A new colour variety of MacClelland's Coral Snake (*Calliophis macclellandi*) and extension of the habitat of the species. *Journal of the Bombay Natural History Society* 19: 266.
- Whitaker, R. & A. Captain (2004). Snakes of India. The Field Guide. Draco Books, Chennai, 481pp.



Journal of Threatened Taxa | www.threatenedtaxa.org | 26 June 2021 | 13(7): 18943-18946 ISSN 0974-7907 (Online) | ISSN 0974-7893 (Print) https://doi.org/10.11609/jott.6400.13.7.18943-18946 #6400 | Received 14 July 2020 | Final received 15 December 2020 | Finally accepted 30 May 2021

# First record of the Afghan Poplar Hawkmoth Laothoe witti Eitschberger et al., 1998 (Sphingidae: Smerinthinae) from India: a notable range extension for the genus

Muzafar Riyaz 100, Pratheesh Mathew 200, Taslima Shiekh 300, S. Ignacimuthu 400 & K. Sivasankaran 500

<sup>1,5</sup> Division of Taxonomy & Biodiversity, Entomology Research Institute, Loyola College, Chennai, Tamil Nadu 600034, India. <sup>2</sup> Department of Zoology, St. Thomas College, Palai, Kottayam, Kerala 686574, India.

<sup>3</sup> Department of Biosciences, Baba Ghulam Shah Badshah University Rajouri, Jammu & Kashmir 185234, India.

<sup>4</sup> Xavier Research Foundation, St. Xavier's College, Palayamkottai, Tamil Nadu 600072, India.

<sup>1</sup>bhatmuzaffar471@gmail.com, <sup>2</sup>mathewprath@gmail.com, <sup>3</sup>sheikhtass@gmail.com, <sup>4</sup>imuthus@hotmail.com,

<sup>5</sup>ganesh\_swamy2005@yahoo.com (corresponding author)

Sphingidae moths can recognizably be identified with their robust streamlined body, rapid flight movement and narrow but powerful wings that are reminder of hawks, giving them the name 'hawk moths' (Messenger 1997). Family Sphingidae Latreille, 1802 comprises 1,602 species under 205 genera (Kitching et al. 2018). About 204 species are reported from India (Hampson 1892; Bell & Scott 1937; Roonwal et al. 1963; D' Abrera, 1986; van Nieukerken 2011; Avtar 2017; Geetha 2019; Pratheesh 2019). The genus Laothoe Fabricius, 1807 comprises five species distributed across the Palearctic region belonging to the tribe Smerinthini Grote & Robinson, 1865, under the subfamily Smerinthinae Grote & Robinson, 1865 (Zolotuhin 2018). The genus is characterized by its broad hindwing with strongly round anal angle; absence of frenulum and retinaculum in male and reduced in female; atrophied proboscis and spiny abdominal tergites (Fabricius 1807). The species Laothoe philerema witti Eitschberger, Danner & Surholt,

1998 was first described as a sub-species to L. philerema (Djakonov, 1923) with a single male holotype from Paghman, 30km north-west of Kabul, Afghanistan at an altitude of 2,100m. The species was recently re-instated based on DNA barcode divergence from L. philerema (Djakonov, 1923) confirming their species status as Laothoe witti Eitschberger, Danner & Surholt, 1998 raising it from the status of subspecies (Zolotuhin 2018). The wing span of this species ranges 120–140mm and is morphologically much similar to the smaller species Laothoe philerema (Djakonov, 1923), and paler species Laothoe populi populi (Linnaeus, 1758), the latter with distinctive prominent rust-red hindwing patch (Danner 1998).

The single adult specimen Laothoe wiiti (Image 2) was photographed and collected on 6 July 2020 in Tehsil Herman, district Shopian of Kashmir Division (Jammu & Kashmir), India, at an altitude of 1,596m (coordinates were 33.705°N, 74.940°E) (Image 2). The specimen was

Editor: Anonymity requested.

Date of publication: 26 June 2021 (online & print)

Citation: Riyaz, M., P. Mathew, T. Shiekh, S. Ignacimuthu & K. Sivasankaran (2021). First record of the Afghan Poplar Hawkmoth Laothoe witti Eitschberger et al., 1998 (Sphingidae: Smerinthinae) from India: a notable range extension for the genus. Journal of Threatened Taxa 13(7): 18943–18946. https://doi.org/10.11609/ iott.6400.13.7.18943-18946

Copyright: © Riyaz et al. 2021. Creative Commons Attribution 4.0 International License. JoTT allows unrestricted use, reproduction, and distribution of this article in any medium by providing adequate credit to the author(s) and the source of publication.

Funding: None.

Competing interests: The authors declare no competing interests.



Acknowledgements: The authors wish to thank Dr Ian J. Kitching and Dr. H. Sankararaman, for their proper guidance and help in confirmation of the identification of the specimen and Entomology Research Institute, Loyola College, Chennai for extended support and guidance. The 1st author thank Mohammad Asim Bhat (Herman Shopian) and Shani Nazir (Tungduno Kulgam) for their help in collecting the specimen and Idea Wild (USA) for field equipment.



• (0)

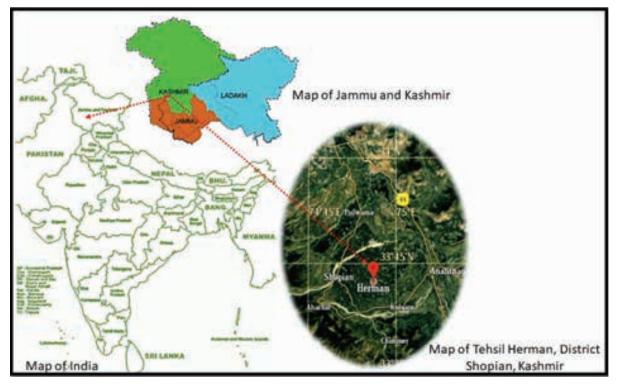


Image 1. Map of Shopian District showing location of collection site. (Source: Google maps).



© Muzafar Riyaz Image 2. Specimen collected from Tehsil Herman, District Shopian of Kashmir.

collected by the first author while studying the diversity of insect fauna of Kashmir Valley, India and further taxonomic studies were conducted along with the other authors. Major tree species around the site were Populus deltoides, Juglans regia, Robinia pseudoacacia, Ulmus sp., Salix sp., and Malus sp. Temperature was recorded as 25°C. The habitat mostly consists of agricultural lands with an annual precipitation of



Image 3. Stretched specimen showing wingspan. Mounted and stretched by Muzafar Riyaz

660mm and 13ºC average temperature (Wachkoo et al. 2018). The collected specimen is deposited in the museum of Division of Taxonomy and Biodiversity at the Entomology Research Institute, Loyola College Chennai, India with specimen voucher number ERIB-KMR-267. The wingspan of the individual was 12cm (Image 3). The identification of the specimen was done from the http://tpittaway.tripod.com/sphinx/list.htm website and http://sphingidae.myspecies.info/ by consultation with Dr. Ian Kitching. Notable range extension of the species within India was confirmed after checking the appropriate literature: Cotes & Swinhoe (1887), Bell & Scott (1937), Kitching & Cadiou (2000), Pittaway & Kitching (2000, 2018), Pittaway (2020), and Dar et al. (2020). This species was described and so far known only from eastern Afghanistan (Elberet 1969; Daniel 1971; http://tpittaway.tripod.com/sphinx/list.htm.)

The species shares similar morphology with *Laothoe philerema* (Djakonov, 1923) and can be distinguished by the following diagnostic features: forewing basal area paler; dark distinct antemedial band; pale medial band; waved post medial line with a dark spot at the middle; outer margin waved with prominent dark area between middle of outer margin towards apex; and paler hindwing with indistinct medial line darker towards costa; submarginal region greyish with dark patch near anal angle; outer margin with cilia whitish.

The genus *Laothoe* was recently reported with two species with two subspecies each namely *L. amurensis amurensis* (Staudinger, 1892), *L. amurensis sinica* (Rothschild & Jordan, 1903), *L. populi populeti* (Bienert, 1870), and *L. populi populi* (Linnaeus, 1758) were reported and described from China, North, and South Korea (Pittaway & Kitching 2000). The genus was reported in Europe recently with two species *L*. *amurensis* (Staudinger, 1892) and *L. populi* (Linnaeus, 1758) from Lithuania (Dapkus 2010). The presence of the genus was again reported with the species *L. populeti* Bienert, 1870 from Georgia (Didmanidze 2013). Two species of this genus, namely, *L. populi populeti* (Bienert, 1870) and *L. philerema* (Djakonov, 1923) were enlisted among the list of possible future addition to the Sphingidae fauna of Pakistan based on its presence in neighboring countries (Rafi et al. 2014). *Laothoe populi populeti* (Bienert, 1870) was again later reported from Iran and Turkey (Gahari & Naveen 2017; Seven & Cakir 2019).

Based on the previous observations with similar habitats the authors propose a tentative area of occurrence for this species to the entire area of Kashmir and northern parts of Jammu division of the state of Jammu & Kashmir in India. The authors expect the possibility of the species to occur in northern parts of Pakistan, the areas that connects the present location with the type locality - Kabul, Afghanistan. The IUCN Red List assessment of this species at the GeoCAT website based on the present identification, type locality and two other possible locations showed the species to be Vulnerable (VU) with extent of occurrence of 16,264.596km<sup>2</sup>. This record is significant and important as it constitutes the first proven evidence of the occurrence of Laothoe witti Eitschberger, Danner & Surholt, 1998 in the Indian subcontinent making it a notable range extension for the genus Laothoe into the political boundary of India.

- Avtar, K.S. & N. Akhil (2017). Taxonomic studies of the species Deilephila rivularis (Boisduval, 1875) (Lepidoptera: Sphingidae) with additional distribution records from India Journal of Entomology and Zoology Studies 5(1): 328–332.
- Bell, T.R.D. & F.B. Scott (1937). The Fauna of British India including Ceylon and Burma. Moths, Vol. 5, Sphingidae. Taylor and Francis, London, Xviii+53pp, 15pls.
- Cotes, E.C. & C. Swinhoe (1887). A Catalogue of the Moths of India. Part 1-Sphingidae. Indian Museum, Calcutta.
- D'Abrera, B.L. (1986). Sphingidae Mundi: Hawk Moths of the World. E.W. Classey, Faringdon, 256pp.
- Danner, F., U. Eitschberger & B. Surholt (1998). Die Schwärmer der westlichen Palaearktis. Bausteine zu einer Revision (Lepidoptera: Sphingidae). Textband – Herbipoliana - Buchreihe zur Lepidopterologie 4(1): 1–368.
- Dapkus, D. (2010). Check-list of butterflies and moths of the Notigalė bog (Northern Lithuania). New and rare for Lithuania insect species. *Lietuvos Entomologų Draugija* 22 : 91–100.
- Dar, M.A., S.A. Akbar, A.A. Wachkoo & M.A. Ganai (2020). Moth (Lepidoptera) fauna of Jammu and Kashmir state. Biodiversity of the Himalaya: Jammu and Kashmir State. Springer Nature, Singapore.
- Didmanidze, E.A., V.A. Petrov & V.V. Zolotuhin (2013). A list of the Sphingidae (Lepidoptera) of Georgia and neighbouring countries with special attention to material from the Simon JANASHIA

#### First record of *Laothoe witti* from India

ette

Museum of Georgia. Entomofauna 34(21): 269–304.

- Fabricius, J.C. (1807). Die neueste Gattungs-Eintheilung der Schmetterlinge aus den Linneischen Gattungen Papilio und Sphinx [44. Sesia. 45. Aegeria. 11. Sesia.]. Illiger (ed.), Magazin für Insektenkunde 6: 277–295.
- Gahari, H. & S.G. Naveen (2017). Species diversity of Ichneumonidae (Hymenoptera: Ichneumonidae). Egyptian Journal of Biological Pest Control 27(1):1–5.
- Geetha, I. & I.J. Kitching (2019). A preliminary study of the hawkmoth diversity (Lepidoptera: Sphingidae) of Kanyakumari District, Tamil Nadu, India. Journal of Threatened Taxa 11(5): 13592–13604. https:// doi.org/10.11609/jott.4694.11.5.13592-13604
- Hampson, G.F. (1892). Fauna of British India including Ceylon and Burma, Moths - Vol. 1. Taylor and Francis, London, 527pp.
- Kitching, I.J. & J.M. Cadiou (2000). Hawkmoths of the Worlds: an annotated and Illustrated Revisionary Checklist (Lepidoptera: Sphingidae). The Natural History Museum and Itheca Cornell University Press, London, viii+276pp.
- Kitching, I.J., R. Rougerie, A. Zwick, C.A. Hamilton, R.A. St Laurent, S. Naumann, L.B. Mejia & A.Y. Kawahara (2018). A global checklist of the Bombycoidea (Insecta: Lepidoptera). *Biodiversity Data Journal* 6: e22236. https://doi.org/10.3897/BDJ.6.e22236
- Kitching, I.J. (2020). Sphingidae Taxonomic Inventory, http:// sphingidae.myspecies.info/ Accessed on (11 December 2020)

Linnaeus, C. (1758). Systema naturae. Edition 10. Stockholm, 824pp.

- Messenger, C. (1997). The sphinx moths (Lepidoptera: Sphingidae) of Nebraska. *Transactions of the Nebraska Academy of Sciences* 24: 89–141.
- Pathania, P.C., S. Sunita & K.G. Arshdeep (2014). Hawk moths (Lepidoptera: Sphingidae) from North-West Himalaya along with collection housed in National PAU Insect museum, Punjab Agricultural University, Ludhiana, India. *Biological Forum* 6(1): 120– 127.
- Pittaway A.R. & I.J. Kitching (2000). Sphingidae of Eastern Palaearctic Region, including China, Mangolia and Korean Peninsula-Notes on selected species of Hawkmoths (Lepidoptera: Sphingidae). *Tinea* 16(3): 170
- Pittaway, A.R. (2020). Sphingidae of the Western Palaearctic (including Europe, North Africa, the Middle East, western Siberia and western Central Asia). http://tpittaway.tripod.com/sphinx/list.htm. [Site accessed: 9 July 2020]

Pittaway, A.R. & I.J. Kitching (2018). Sphingidae of the Eastern

Palaearctic (including Siberia, the Russian Far East, Mongolia, China, Taiwan, the Korean Peninsula and Japan). http://tpittaway.tripod. com/china/china.htm. [Site accessed: 15 May 2018]

- Pratheesh, M., S. Kuppusamy, A. Sekar & I. Savarimuthu (2019). "A Survey of the genus *Theretra* Hubner, 1819 (Lepidoptera: Sphingidae) from Kodaikanal Hills (Western Ghats), Tamil Nadu, India,". *International Journal of Scientific Research in Biological Sciences* 6(1): 253–262.
- Rafi, M.A., A. Sultan, I.J. Kitching, A.R. Pittaway, M. Markhasiov, M.R. Khan & F. Naz (2014). The Hawkmoth Fauna of Pakistan (Lepidoptera: Sphingidae). The hawkmoth fauna of Pakistan (Lepidoptera: Sphingidae). Zootaxa 3794(3): 393–418. Checklist dataset. Accessed via GBIF.org on 11-vii-2020. https://doi. org/10.11646/zootaxa.3794.3.4
- Roonwal, M.L., R.N. Mathur, G.D. Bhasin, P.N. Chatterjee, P.K. Sen-Sarma, B. Singh, A. Chandra, R.S. Thapa & K. Kumar (1963). A systematic catalogue of the main identified entomological collection at the Forest Research Institute, Dehra Dun, Indian Forest Leaflet, 121 (4) Ent., part 31 (Lepidoptera): 1295–1395.
- Seven, E. & A. Çakır (2019). A Contribution to the moth fauna (lepidoptera, heterocera) of Elazığ Province, Turkey. Bitlis Eren University Journal of Science and Technology 9(1): 18–21.
- Nieukerken, E.J., L. Kaila, I.J. Kitching, N.P. Kristensen, D.C. Lees, J. Minet, C. Mitter, M. Mutanen, J.C. Regier, T.J. Simonsen, N. Wahlberg, S.H. Yen, R. Zahiri, D. Adamski, D. Baixeras, D. Bartsch, B.A. Bengtsson, J.W. Brown, S. R. Bucheli, D.R. Davis, J. De Prins, W. De Prins, M.E. Epstein, P. Gentili-Poole, C. Gielis, P. Haettenschwiler, A. Haus-mann, J.D. Hollway, A. Kallies, O. Karsholt, A.Y. Kawahara, J.C. Koster, M.V. Kozlov, J.D. Lafontaine, G. Lamas, J.F. Landry, S. Lee, M. Nuss, K.T. Park, C. Penz, J. Rota, A. Schintlmeister, B.C. Schmidt, J.C. Sohn, M.A. Solis, G.M. Tarmann, A.D. Warren, S. Weller, R.V. Yakovlev, V.V. Zolotuhin & A. Zwick (2011). Order Lepidoptera Linnaeus, 1758. In: Zhang, Z.Q. (ed.). Animal biodiversity: an outline of higher-level classification and survey of taxonomic richness. *Zootaxa* 3148: 212–221. https://doi.org/10.11646/zootaxa.3703.1.3
- Wachkoo, A.A., N. Khurshid, A. Maqbool & S.A. Akbar (2018). Two first acalyptrate fly (Diptera: Acalyptratae) records from India. Ukrainska Entomofaunistyka 9(1): 33–36.
- **Zolotuhin, V.V. (2018).** Laothoe Fabricius, 1807 (Lepidoptera: Sphingidae): so how many species are in the genus? *Eversmannia* 54: 3–12.



ISSN 0974-7907 (Online) | ISSN 0974-7893 (Print)

https://doi.org/10.11609/jott.5799.13.7.18947-18948

#5799 | Received 23 February 2020 | Final received 27 October 2020 | Finally accepted 28 May 2021

# The tribe Cnodalonini (Coleoptera: Tenebrionidae: Stenochiinae) from Maharashtra with two new records

# V.D. Hegde 10 & D. Vasanthakumar 2 0

<sup>1</sup>North Eastern Regional Centre, Zoological Survey of India, Risa Colony, Shillong, Meghalaya 793003, India.
<sup>2</sup>Western Regional Centre, Zoological Survey of India, Vidyanagar, Ravet Road, Akurdi, Pune, Maharashtra 411044, India.
<sup>1</sup>hegde67@yahoo.co.in (corresponding author), <sup>2</sup>duraivasanthakumar@gmail.com

The tenebrionids belonging to the tribe Cnodalonini Gistel, 1856 are small to very large (5-45 mm), of diverse shape and colour, apterous or winged. Antennae incrassate or weakly capitate, with stellate sensoria on apical 5 or 6 antennomere. Tarsi with ventral surface almost always flattened, bearing pads of yellowish, usually pilose setae; inner margins of tibiae frequently pilose, especially near apices; tarsomeres 3 and 4 subequal (Aalbu et al. 2002). As per the literature, only one species, Bradymerus cucullatus Fairmaire, 1897 from the tribe Cnodalonini was reported from Mumbai, Maharashtra State (Schawaller 2006). While studying the recent collections from Western Ghats survey of Maharashtra State, the two species identified as Promethis brevicornis (Westwood, 1842) and Gebienocamaria girardi Masumoto, 1993 belonging to the same tribe constitute two new records to Maharashtra. The number of species under Cnodalonini raised to three from Maharashtra. The specimens are photographed using a Nikon D300s DSLR camera and deposited in the national zoological collections of Western Regional Centre, Zoological Survey of India, Pune.

## Promethis brevicornis (Westwood, 1842)

Nyctobates brevieornis Westwood 1842: Proc. zool. Soc. Lond., 10: 119

**OPEN ACCESS** 

 $\odot$ 

NOTE

Nyctobates brevicornis. Westwood, 1843: Ann. Mag. nat. Hist., 11: 534.

Nyctobates brevieornis. Westwood, 1849: Trans, zool. Soc. Lond., 3: 226.

Setenis brevieornis. Waterhouse, 1876: Ann. Mag. nat. Hist., (4) 17: 289.

*Nyctobates indosinicus* Fairmaire, 1896, nec Fairmaire, 1893: *Annls Soc. ent. Belg.*, 40: 27.

Systematic Position: as per Bouchard et al. 2005

Subfamily: Stenochiinae Kirby, 1837

Tribe: Cnodalonini Oken, 1843

Genus: Promethis Pascoe, 1869

Species: brevicornis (Westwood, 1842)

Diagnostic characters: *P. brevicornis* can easily be differentiated by the presence of hair fringe in the apical half of male protibia, the separate strial punctures of the elytra and the unmargined last ventrite as described by Fairmaire, 1896.

Body length: 26 mm; Maximum body width: 8.6 mm. Material examined: Ent-1/3099, 25.i.2018, 07 ex.

#### Editor: Anonymity requested.

Competing interests: The authors declare no competing interests.

Date of publication: 26 June 2021 (online & print)

Citation: Hegde, V.D. & D. Vasanthakumar (2021). The tribe Cnodalonini (Coleoptera: Tenebrionidae: Stenochiinae) from Maharashtra with two new records. Journal of Threatened Taxa 13(7): 18947–18948. https://doi.org/10.11609/jott.5799.13.7.18947-18948

**Copyright:** <sup>©</sup> Hegde & Vasanthakumar 2021. Creative Commons Attribution 4.0 International License. JoTT allows unrestricted use, reproduction, and distribution of this article in any medium by providing adequate credit to the author(s) and the source of publication.

Funding: Based on the Annual Programme of Research, Zoological Survey of India under the Ministry of Environment, Forest and Climate Change, Govt. of India.

(The second

Acknowledgements: We are thankful to Dr. Kailash Chandra, ex director, Zoological Survey of India, Kolkata for the facilities and Maharashtra State Forest Department for granting the permission to survey the Koyna Wildlife Sanctuary. We are very grateful to Otto Merkl, Natural History Museum, Hungary for the confirmation of the species. We are indebted to all the staff of Western Regional Centre, ZSI, Pune for their constant encouragement. Tribe Cnodalonini from Maharashtra

Hegde & Vasanthakumar



Image 1. a—*Promethis brevicornis* (dorsal habitus) | b—Male protibia with hair fringe in the apical half | c—Unmargined last ventrite. © Authors.

Image 2. a—*Gebienocamaria girardi* (dorsal habitus) | b—Head and pronotum | C—Scutellum (enlarged). © Authors.

Kalundhra, Sangli District, Maharashtra, under bark of the mango tree infested by unidentified fungus, coll. V.D. Hegde.

Distribution: INDIA: Karnataka, Maharashtra (Sangli District).

## Gebienocamaria girardi Masumoto, 1993

Gebienocamaria girardi Masumoto, 1993, Jpn. J. Ent., 61(2): 224.

Systematic Position: as per Bouchard et al. 2005 Subfamily: Stenochiinae Kirby, 1837 Tribe: Cnodalonini Oken, 1843 Genus: *Gebienocamaria* Masumoto, 1993 Species: *girardi* Masumoto, 1993

Diagnostic Characters: *G. girardi* can easily be differentiated by its pronotum which is rectangular, 1.4 times as wide as long, irregularly punctuate, with the corners projected and slightly reflexed; elytra a little more than 2.2 times as long as wide, 5.6 times the length and 1.7 times the width of pronotum as described by Masumoto (1993).

Body length: 27 mm; maximum body width: 9.6 mm.

Material examined: Ent-1/3100, 18.x.2016, 01 ex., Koyna Wildlife Sanctuary, Satara District, Maharashtra, (at light), coll. P.S. Bhatnagar.

Distribution: India: Tamil Nadu and Maharashtra (Satara District).

- Aalbu, R.L., C.A. Triplehorn, J.M. Campbell, K.W. Brown, R. Somerby & D.B. Thomas (2002). 106. Tenebrionidae, pp. 463–509. In: Arnett, R.H. Jr. (ed.). *The Beetles of the United States*. CRC press, New York, 1024pp.
- Bouchard, P., J.F. Lawrence, A.E. Davies & A.F. Newton (2005). Synoptic classification of the world Tenebrionidae (Insecta: Coleoptera) with a review of family group names. *Annales Zoologici* 55: 499–530.
- Fairmaire L. (1896). Heteromeres de l'Inde (Rekukillis par M. Andrews.). Annales de la Société entomologique de Belgique 40: 6–62.
- Masumoto, K. (1993). Larger flattened species of Camariine genera from Asia (Coleoptera, Tenebrionidae, Cnodalonini) (Par 2t). Japanese Journal of Entomology 61(2): 217–234.
- Schawaller, W. (2006). Revision of the Oriental species of the genus Bradymerus Perroud, with descriptions of 29 new species (Coleoptera: Tenebrionidae). Stuttgarter Beitrage zur Naturkunde A, (Biologie) 694: 1–64.



# Do predatory adult odonates estimate their adult prey odonates' body size and dispersal ability to proceed with a successful attack?

## Tharaka Sudesh Priyadarshana 💿

Asian School of the Environment, Nanyang Technological University, 50 Nanyang Avenue, 639798, Singapore. tharakas001@e.ntu.edu.sg, tharakas.priyadarshana@gmail.com

The average body size and dispersal ability of a species significantly depends on its taxonomic order (Siemann et al. 1999). Indeed, there are significant body size and dispersal ability differences between predatory odonates and their typical prey items such as gnats, mayflies, flies, mosquitoes, and other small-sized flying insects. During one of my field visits in Sri Lanka in 2015, I observed an adult dragonfly (Orthetrum sabina) eating another species of dragonfly (O. luzonicum) (Image 1), and their average body sizes and dispersal abilities were similar. Similar observations were being circulated on Odonate-specialists' Facebook (FB) groups, suggesting that adult odonates feed on other species of odonates or even the same species (see Image 2). When predators prey upon members of the same taxonomic group, it is difficult to predict whether the predators still estimate the size and dispersal ability of their potential prey items to proceed with a successful attack (Woodward & Hildrew 2002). This, however, can be measured by using a robust statistical analysis and a precise dataset.

Even though adult odonates feed upon adult odonates, such records are uncommon. To build the dataset, I surveyed two private FB specialists' groups for such potential records. I manually checked every single post of the "DragonflySouthAsia" (https://

www.facebook.com/groups/dragonflyindia) FB group between 2020 to 2016 and posts of the "Dragonfly Interest Group of Sri Lanka" (https://www.facebook. com/groups/256874097746055) FB group between 2020 to 2012. I also searched the "Odonata of India" (https://www.indianodonata.org/) website for more potential records. For most of those records, predator and prey species had been identified by experts within those groups. Prey odonates that could not be identified to species level due to predation were excluded from the final dataset. The records of mature predators preying upon juveniles were also excluded because that might result in some biases in the dataset as those individuals are immature. The final dataset included 67 records of adult predatory and prey odonate encounters from Sri Lanka (24) and India (43) - nine species of predators and 27 species of prey (see Table 1).

(3)

Morphometric trait measurement data related to body size and dispersal ability for each predator and prey odonate was extracted from the "Odonate Phenotypic Database" (OPD) at http://www. odonatephenotypicdatabase.org/ (Waller et al. 2019). When the data was not available in the OPD (only for eight species), the data was extracted from other published literature (see the Supplementary data for

Date of publication: 26 June 2021 (online & print)

Citation: Priyadarshana, T.S. (2021). Do predatory adult odonates estimate their adult prey odonates' body size and dispersal ability to proceed with a successful attack? Journal of Threatened Taxa 13(7): 18949–18952. https://doi.org/10.11609/jott.7198.13.7.18949-18952

Copyright: © Privadarshana 2021, Creative Commons Attribution 4.0 International License. JoTT allows unrestricted use, reproduction, and distribution of this article in any medium by providing adequate credit to the author(s) and the source of publication.

Funding: Self-funded.

**Competing interests:** The author declares no competing interests.

Acknowledgements: I thank all those who shared their records and identified predatory and prey odonate species through cyberspace, Christos Mammides for his comments on the first draft, and Subramaniam Gopalakrishnan for the Image 2.



Editor: Anonymity requested.

# Predatory adult odonates and their adult prey odonates

Table 1. Records of adult predator and prey odonate encounters from Sri Lanka (24) and India (43) from 2012 to 2020. Please see the supplementary data for additional information and references.

Record number	Country	Predator odonate species	Prey odonate species		
Records of Anisoptera (dragonflies) preying upon Anisoptera (n= 40)					
1	Sri Lanka	Orthetrum sabina	Neurothemis tullia		
2	Sri Lanka	Orthetrum sabina	Neurothemis tullia		
3	Sri Lanka	Orthetrum sabina	Diplacodes trivialis		
4	Sri Lanka	Orthetrum sabina	Orthetrum pruinosum		
5	Sri Lanka	lctinogomphus rapax	Brachythemis contaminata		
6	Sri Lanka	Orthetrum sabina	Brachythemis contaminata		
7	Sri Lanka	Orthetrum sabina	Orthetrum luzonicum		
8	Sri Lanka	Orthetrum sabina	Neurothemis tullia		
9	Sri Lanka	Orthetrum sabina	Orthetrum luzonicum		
10	Sri Lanka	Orthetrum sabina	Brachythemis contaminata		
11	Sri Lanka	Orthetrum sabina	Orthetrum luzonicum		
12	Sri Lanka	Orthetrum sabina	Orthetrum pruinosum		
13	India	Orthetrum sabina	Neurothemis fulvia		
14	India	Orthetrum sabina	Tetrathemis platyptera		
15	India	Orthetrum sabina	Diplacodes trivialis		
16	India	Orthetrum sabina	Potamarcha congener		
17	India	Orthetrum sabina	Diplacodes trivialis		
18	India	Orthetrum sabina	Orthetrum sabina		
19	India	Orthetrum sabina	Diplacodes trivialis		
20	India	Orthetrum sabina	Diplacodes trivialis		
21	India	Orthetrum sabina	Orthetrum sabina		
22	India	Orthetrum sabina	Orthetrum pruinosum		
23	India	Rhodothemis rufa	Neurothemis tullia		
24	India	Orthetrum sabina	Rhyothemis variegata		
25	India	Orthetrum sabina	Orthetrum pruinosum		
26	India	Orthetrum sabina	Potamarcha congener		
27	India	Orthetrum sabina	Diplacodes trivialis		
28	India	Orthetrum sabina	Orthetrum sabina		
29	India	Orthetrum sabina	Orthetrum sabina		
30	India	Orthetrum sabina	Crocothemis servilia		
31	India	Orthetrum sabina	Trithemis aurora		
32	India	Orthetrum sabina	Pantala flavescenes		
33	India	Orthetrum sabina	Potamarcha congener		
34	India	Orthetrum sabina	Diplacodes trivialis		
35	India	Orthetrum sabina	Pantala flavescenes		
36	India	Orthetrum sabina	Trithemis aurora		
37	India	Orthetrum sabina	Tholymis tillarga		
38	India	Acisoma panorpoides	Acisoma panorpoides		

Record number	Country	Predator odonate species	Prey odonate species	
39	India	Orthetrum sabina	Orthetrum sabina	
40	India	Orthetrum sabina	Paragomphus lineatus	
Records of (n= 16)	Anisoptera (d	ragonflies) preying upon Zy	goptera (damselflies)	
41	Sri Lanka	Orthetrum sabina	Pseudagrion microcephalum	
42	Sri Lanka	Acisoma panorpoides	Ceriagrion coromandelianum	
43	Sri Lanka	Orthetrum sabina	Pseudagrion rubriceps	
44	Sri Lanka	Orthetrum sabina	Pseudagrion microcephalum	
45	Sri Lanka	Orthetrum sabina	Ceriagrion coromandelianum	
46	Sri Lanka	Brachythemis contaminata	Pseudagrion rubriceps	
47	India	Orthetrum sabina	Onychargia atrocyana	
48	India	Orthetrum sabina	Lestes viridulus	
49	India	Orthetrum sabina	Ischnura rubilio	
50	India	Orthetrum sabina	Ischnura rubilio	
51	India	Acisoma panorpoides	Ceriagrion coromandelianum	
52	India	Acisoma panorpoides	Agriocnemis splendidissima	
53	India	Brachythemis contaminata	Ischnura senegalensis	
54	India	Brachythemis contaminata	Ischnura senegalensis	
55	India	Orthetrum sabina	Ischnura senegalensis	
56	India	Orthetrum sabina	Agriocnemis pygmaea	
Records of	Zygoptera (da	mselflies) preying upon Zy	goptera (n= 11)	
57	Sri Lanka	Ceriagrion cerinorubellum	Ceriagrion coromandelianum	
58	Sri Lanka	Ceriagrion coromandelianum	Agriocnemis pygmaea	
59	Sri Lanka	Ceriagrion coromandelianum	Onychargia atrocyana	
60	Sri Lanka	Ischnura senegalensis	Agriocnemis pygmaea	
61	Sri Lanka	Ceriagrion coromandelianum	Pseudagrion microcephalum	
62	Sri Lanka	Ischnura senegalensis	Agriocnemis pygmaea	
63	India	Ceriagrion coromandelianum	Ceriagrion cerinorubellum	
64	India	Ceriagrion coromandelianum	Ceriagrion cerinorubellum	
65	India	Ischnura senegalensis	Agriocnemis pygmaea	
66	India	Ceriagrion coromandelanium	Ischnura senegalensis	
67	India	Ceriagrion coromandelanium	Agriocnemis pygmaea	

#### Priyadarshana

Predatory adult odonates and their adult prey odonates



Image 1. A mature adult of *Orthetrum sabina* preying upon a mature adult of *O. luzonicum* at Sinharaja rain forest in Sri Lanka, 2015.



Image 2. A mature adult of *Orthetrum sabina* preying upon a mature adult of *O. sabina* at Tirupur, Tamil Nadu in India, 2018.

Table 2. Differences in body size (average body length in mm) and dispersal ability (hind-wing length in mm) between predator and prey odonates when both groups belong to Anisoptera (dragonflies) suborder (n= 40). SD indicates standard deviations, and L-95% and U-95% indicate 95% credible interval (lower and upper, respectively).

	Mean	SD	L-95%	U-95%
Body size of predator odonates	46.500	0.001	46.498	46.502
Body size of prey odonates	39.992	2.415	35.208	44.530
Body size differences between predator and prey odonates	6.507	2.415	6.492	6.522
Dispersal ability of predator odonates	30.500	0.0006	30.498	30.501
Dispersal ability of prey odonates	28.251	1.482	25.287	31.027
Dispersal ability differences between predator and prey odonates	2.248	1.482	2.239	2.257

Table 3. Differences in body size (average body length in mm) and dispersal ability (hind-wing length in mm) between predator and prey odonates when predators belong to Anisoptera (dragonflies) and prey belong to Zygoptera (damselflies) suborder (n= 16). SD indicates standard deviations, and L-95% and U-95% indicate 95% credible interval (lower and upper, respectively).

	Mean	SD	L-95%	U-95%
Body size of predator odonates	45.749	2.037	40.313	46.533
Body size of prey odonates	32.808	1.235	30.371	35.155
Body size differences between predator and prey odonates	12.941	2.252	12.926	12.955
Dispersal ability of predator odonates	30.499	0.003	30.494	30.505
Dispersal ability of prey odonates	18.624	0.871	16.797	20.221
Dispersal ability differences between predator and prey odonates	11.875	0.871	11.869	11.881

Table 4. Differences in body size (average body length in mm) and dispersal ability (hind-wing length in mm) between predator and prey odonates when both groups belong to Zygoptera (damselflies) suborder (n= 11). SD indicates standard deviations, and L-95% and U-95% indicate 95% credible interval (lower and upper, respectively).

	Mean	SD	L-95%	U-95%
Body size of predator odonates	32.984	0.938	31.117	34.820
Body size of prey odonates	28.387	2.477	23.564	33.450
Body size differences between predator and prey odonates	4.597	2.658	4.581	4.614
Dispersal ability of predator odonates	18.600	1.010	16.606	20.324
Dispersal ability of prey odonates	14.359	1.718	10.919	17.829
Dispersal ability differences between predator and prey odonates	4.241	2.009	4.228	4.253

#### Predatory adult odonates and their adult prey odonates

ette

references). The average body length of each predator and prey species considered as the body size and potential dispersal ability was measured with the hindwing length (only males in mm) for each species (Moretti et al. 2017). To measure whether there is a significant difference in body size and dispersal ability between predatory and prey odonates, I performed a Bayesian t-test using the "BEST" package with flat priors (Kruschke & Meredith 2020). Due to available replicates and data distribution, the Bayesian t-test approach provides a more robust way of estimating posterior probabilities of group differences (Kruschke 2013; Kruschke & Meredith 2020). All the statistical analyses were performed in R version 4.0.3 (www.r-project.org/).

The final dataset showed three types of predation behaviors between the two suborders of Odonata, i.e., (i) Anisoptera (dragonflies) prey upon Anisoptera (60 %, n= 40), (ii) Anisoptera prey upon Zygoptera (damselflies) (24 % of n= 16), and (iii) Zygoptera prey upon Zygoptera (16 %, n= 11), but there was no record of Zygoptera preying upon Anisoptera. Therefore, three separate analyses were performed for each type of predation to estimate the body size and dispersal ability differences between adult predatory and prey odonates. Since each suborder was separately analyzed, the hind-wing length measurements were not scaled relative to body length.

The results of the analysis showed strong evidence that the predatory odonates performing the attack had larger body size and greater hind-wing length than their prey odonates across all three predation types (see Table 2–4). This indicates that predatory adult odonates may estimate the body size and dispersal ability of the adult prey odonates to execute a successful attack even when both groups belong to the same taxonomic group. *Orthetrum sabina* had the highest percentage with 70 % (n= 47) of attacks on both Anisoptera and Zygoptera species, including *O. sabina-O. sabina* attacks (Image 2). It is also important to note that the attacks of the predatory odonates were mostly on the head or thorax of their prey odonates.

Data accessibility: Supplementary data for this study is available at, https://github.com/Tharaka18/Predatoryadult-odonates-and-their-adult-prey-odonates

- Kruschke, J.K. (2013). Bayesian estimation supersedes the t test. Journal of Experimental Psychology: General 142(2): 573–603. https://doi.org/10.1037/a0029146
- Kruschke, J.K. & M. Meredith (2020). BEST: Bayesian estimation supersedes the t test. R package version 0.5.1
- Moretti, M., A.T.C. Dias, F. de Bello, F. Altermatt, S.L. Chown, F.M. Azcárate, J.R. Bell, B. Fournier, M. Hedde, J. Hortal, S. Ibanez, E. Öckinger, J.P. Sousa, J. Ellers & M.P. Berg (2017). Handbook of protocols for standardized measurement of terrestrial invertebrate functional traits. *Functional Ecology* 31(3): 558–567. https://doi. org/10.1111/1365-2435.12776
- Siemann, E., D. Tilman & J. Haarstad (1999). Abundance, diversity and body size: patterns from a grassland arthropod community. *Journal* of Animal Ecology 68(4): 824–835. https://doi.org/10.1046/j.1365-2656.1999.00326.x
- Waller, J.T., B. Willink, M. Tschol & E.I. Svensson (2019). The odonate phenotypic database, a new open data resource for comparative studies of an old insect order. *Scientific Data* 6(1): 316. https://doi. org/10.1038/s41597-019-0318-9
- Woodward, G. & A.G. Hildrew (2002). Body-size determinants of niche overlap and intraguild predation within a complex food web. *Journal* of Animal Ecology 71(6): 1063–1074. https://doi.org/10.1046/ j.1365-2656.2002.00669.x
- Zhang, H. (2019). Dragonflies and damselflies of China. Chongqing University Press, Chongqing, China, xiv+1460pp.



https://doi.org/10.11609/jott.5888.13.7.18953-18955

#5888 | Received 22 March 2020 | Final received 17 March 2021 | Finally accepted 22 May 2021

# Rediscovery of Ophiorrhiza incarnata C.E.C. Fisch. (Rubiaceae) from the Western Ghats of India after a lapse of 83 years

## Perumal Murugan 10, Vellingiri Ravichandran 20 & Chidambaram Murugan 30

1-3 Botanical Survey of India, Southern Regional Centre, TNAU Campus, Lawley Road Post, Coimbatore, Tamil Nadu 641003, India. <sup>1</sup>murulax@gmail.com, <sup>2</sup>ravichandran725@gmail.com (corresponding author), <sup>3</sup>sivanthimurugan@rediffmail.com

Ophiorrhiza L. a therapeutically important genus (Deb & Mondal 1997) belongs to the family Rubiaceae with 322 species in worldwide (POWO 2020). The distribution and diversity of the genus Ophiorrhiza is mainly recorded from tropical and subtropical regions of Asia, Australia, New Guinea, and the Pacific Islands (Darwin 1976; Chen & Taylor 2011; Duan et al. 2019). Among these, 52 taxa are found in India (Hareesh & Sabu 2018) and 21 taxa (including 12 endemics) are distributed in the evergreen forests of the Western Ghats (Deb & Mondal 1997; Sasidharan 2013; Nayar et al. 2014; Hareesh et al. 2015).

During the studies on endemic plants of Nilgiri Biosphere Reserve the authors collected an interesting species of Ophiorrhiza L. from the evergreen forest of Chandanathode, Wayanad District of Kerala. On the basis of critical studies based on pertinent literature (Fischer 1938, protologue; Deb & Mondal 1997) and type specimen at K (K000031234 image!), it is authenticated and confirmed to be *Ophiorrhiza incarnata* C.E.C.Fisch.

# Ophiorrhiza incarnata C.E.C. Fisch. (Image 1)

Kew Bull. 1983(3): 124. 1938; Sebastine in Bull. Bot.

Surv. India 4:223.1962; Deb & Mondal in Nayar & Sastry Red Data Ind. Pl. 1:337. 1987 & Bull. Bot. Surv. India 39:61.1997; Sasidharan, Bio. Doc. Kerala, Part 6. Flow. Plants: 227. 2004; Nayar et al. Flow. Pl. Kerala-A Hand Book 531. 2006.

• (0)

Holotype: India: Kerala, Wayanad District, near Nadugani, vi.1937, E. Barnes 1559 (K000031234 image!)

Annual, erect herbs up to 30cm. high; branchlets terete, ascending, obscure brown-pubescent below the nodes; internodes 3-8 cm long with a vertical line of brown pubescence. Leaves simple, opposite, narrowly elliptic,  $4-10 \times 2-3.5$  cm, base slightly in equilateral, margin slightly wavy, acuminate at apex, adaxial glabrous with dark green and abaxial pale green scabrid on the nerves; lateral nerves 8-10 pairs, arising at a wide angle from the midrib; petioles 5–15 mm long; stipules 3–8 mm long, early deciduous. Inflorescence terminal, capitate cymes; peduncles 2-4 cm long. Flowers actinomorphic, pentamerous, pinkish-white, heterostylous; bracteoles 5-8 mm long, ovate-lanceolate, subacute, slightly in equilateral, midrib distinct, pellucid-dotted; pedicels less than 1mm, very short. Calyx valvate, 1.5-2.5 mm long; tube 5-ribbed, 1.5mm long; lobes 5, broadly acicular, ca. 1mm long, glabrous. Corolla infundibuliform, 6-9

Editor: Anonymity requested.

Citation: Murugan, P., V. Ravichandran & C. Murugan (2021). Rediscovery of Ophiorrhiza incarnata C.E.C. Fisch. (Rubiaceae) from the Western Ghats of India after a lapse of 83 years. Journal of Threatened Taxa 13(7): 18953–18955. https://doi.org/10.11609/jott.5888.13.7.18953-18955

Copyright: 
<sup>©</sup> Murugan et al. 2021. Creative Commons Attribution 4.0 International License. JoTT allows unrestricted use, reproduction, and distribution of this article in any medium by providing adequate credit to the author(s) and the source of publication.

Funding: None.

Competing interests: The authors declare no competing interests.

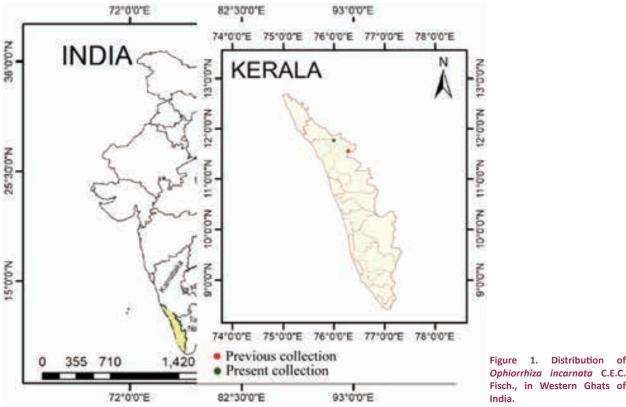


Date of publication: 26 June 2021 (online & print)

Acknowledgements: The authors express their sincere gratitude to Dr. A.A. Mao, director, Botanical Survey of India, Kolkata and Dr. M.U. Sharief, head of office. Southern Regional Centre, Coimbatore for providing facilities and encouragement. The authors are thankful to Kerala Forest Department for granting permission to explore the forests.



Rediscovery of Ophiorrhiza incarnata after 83 years



Ophiorrhiza incarnata C.E.C. Fisch., in Western Ghats of

mm long, 5-lobed; tube 4.5-6.5 mm long, slender, very slightly widened at the mouth, glabrous; each lobe ca. 1.5mm long, broadly triangular, acute. Stamens 5, epipetalous, exserted, alternate to corolla lobes, attached to throat, inserted; filaments 2.5-3.5 mm long, slender; anthers ca. 2mm long, linear-oblong, 2-celled, basifixed. Ovary inferior, 0.8-1.3 mm long, obovoid; disk 0.5–0.6 mm high; style 0.8–2.5 mm long, slender; stigmas bilobed, linear, minutely puberulous. Fruit not seen (Image 1).

# Flowering: April-June.

Distribution: India: Kerala (Wayanad).

Specimen examined: 144833 (MH!), 09.v.2019, India: Kerala, Wayanad District, Chandanathode, near stream side (11°50'55.7"N, 75°48'22.0"E, 754m), coll. P. Murugan & V. Ravichandran (Figure 1, Image 1).

Deb & Mondal (1997) reported that Ophiorrhiza incarnata C.E.C.Fisch. has been collected only once after the type based on the collection of C.E. Ridsdale 231 (MH00122489!) in 1976 from Mankulam presently at Idukki district of Kerala. After critical examination of this specimen with relevant literature, protologue and type specimen at K (K000174141 image!) it is found to be Ophiorrhiza caudata C.E.C. Fisch. Therefore, the present collection of Ophiorrhiza incarnata C.E.C.Fisch. forms the formal rediscovery after type collection by Barnes on June 1937 after a lapse of 83 years from the adjacent areas of the type locality. Despite several attempts by different workers in the type locality and adjacent areas it could not be collected after the type collection. The statement by Hareesh et al. (2015) about the introduction of Ophiorrhiza incarnata in Indian gardens seems doubtful, because Deb & Mondal (1997) clearly mentioned that it has been collected only once after the original discovery. It is a threatened species and deserves to be conserved in the wild and introduced into the garden.

The species is collected from swampy areas of Wayanad District of Kerala. No population is recorded after 1937 by Barnes. Present collection also located as single population of five individuals. Based on the study of literature, herbarium data and field observations O. incarnata is provisionally categorized as Critically Endangered (CR) based on highly restricted population numbers (<50 mature individuals) D (IUCN 2020).

Chen, T.& C.M. Taylor (2011). Ophiorrhiza (Rubiaceae) pp. 258-282. In: Wu, Z.Y. & P.H. Raven (eds.). Flora of China - Vol. 19. Beijing and Missouri Botanical Garden Press.



Image 1. *Ophiorrhiza incarnata* C.E.C. Fisch., dried specimen.

- Darwin, S.P. (1976). The Pacific species of *Ophiorrhiza* L. (Rubiaceae). *Lyonia* 1(2): 48–101.
- Deb, D.B. & D.C. Mondal (1997). Taxonomic revision of the genus Ophiorrhiza L. (Rubiaceae) in Indian subcontinent. Bulletin of the Botanical Survey of India 39: 1–148.
- Duan L.-D., Y. Lin & L. Zhen (2019). Ophiorrhiza shiqianensis (Rubiaceae), a new species from Guizhou, China. *Phytokeys* 121: 43–51. https://doi/org/10.3897/phytokeys.121.30570
- Fischer, C.E.C. (1938). New or little-known plants from southern India. Bulletin of Miscellaneous Information, Kew 3: 123–127.
- Hareesh, V.S. & M. Sabu (2018). The genus Ophiorrhiza (Rubiaceae) in Andaman and Nicobar Islands, India with a new species. *Phytotaxa* 383(3): 259–272. https://doi.org/10.11646/phytotaxa.383.3.3
- Hareesh, V.S., V.B. Sreekumar, K.M.P. Kumar, T.K. Nirmesh & K.A. Sreejith (2015). Ophiorrhiza sahyadriensis (Rubiaceae), a new

species from southern Western Ghats, Kerala, India. *Phytotaxa* 202(3): 219–224. https://doi.org/10.11646/phytotaxa.202.3.6

- IUCN (2020). The IUCN red list of threatened species. Version 2019-3. http://www.iucnredlist.org. Accessed 19 March 2020.
- Nayar, T.S., A.R. Beegam & M. Sibi (2014). Flowering Plants of The Western Ghats India, Dicots. Tropical Botanic Garden and Research Institute, St. Joseph's Press, Thiruvananthapuram, Kerala, India, 794–795pp.
- **POWO (2020).** Plants of the World Online. Facilitated by the Royal Botanic Gardens, Kew. Published on the Internet; http://www.plantsoftheworldonline.org/ Retrieved 19-03-2020.
- Sasidharan, N. (2013). Flowering Plants of Kerala: CD-ROM ver 2.0. Kerala Forest Research Institute, Peechi.



 Journal of Threatened Taxa | www.threatenedtaxa.org | 26 June 2021 | 13(7): 18956–18958

 ISSN 0974-7907 (Online) | ISSN 0974-7893 (Print)

 https://doi.org/10.11609/jott.6658.13.7.18956-18958

 #6658 | Received 02 September 2020



# Comments on the "A checklist of mammals with historical records from Darjeeling-Sikkim Himalaya landscape, India"

# P.O. Nameer 👩

Centre for Wildlife Studies, College of Forestry, Kerala Agricultural University, Thrissur, Kerala 680656, India. nameer.po@kau.in

I would like to commend Naulak & Pradhan (2020) for their recent publication 'A checklist of the mammals of Darjeeling-Sikkim Himalaya landscape, India'. The region-specific taxonomic checklists are extremely useful for long-term conservation of biodiversity. I congratulate the authors for their attempt to bring out the publication on the "Checklist of mammals of Darjeeling-Sikkim Himalayas". However, in their checklist, Naulak & Pradhan (2020) include some doubtful species for which some additional information is solicited, without which their paper does not add any value and, instead, only adds more confusion to the mammalian literature of the Sikkim and Darjeeling region. Therefore, I provide the following comments:

#### Appendix I, # 122: Fishing Cat, Prionailurus viverrinus

The presence of Fishing Cat in Sikkim is doubtful. Naulak & Pradhan (2020) include this species based on two publications (Avasthe & Jha 1999; Srinivasulu & Srinivasulu 2012). However, Srinivasulu & Srinivasulu (2012) does not mention a fishing cat in Sikkim. Details in Avasthe & Jha (1999) could not be verified, but this being a non-peer-reviewed publication, one cannot accept this as the sole reference to validate the presence of a fishing cat in Sikkim.

In India, fishing cats have been recorded from Dudhwa Tiger Reserve and Soor Sarovar Bird Sanctuary in Uttar Pradesh (Mukherjee et al. 2012, 2016), Corbett Tiger Reserve in Uttarakhand, Sundarbans Tiger Reserve in West Bengal, Keoladeo Ghana National Park (Mukherjee et al. 2012) and Ranthambhore Tiger Reserve (Sadhu & Reddy 2013) in Rajasthan, Kaziranga Karbi Anglong Landscape (Mukherjee et al. 2016) and Manas Tiger Reserve (Mukherjee et al. 2016) in Assam, Valmiki Tiger Reserve (Mukherjee et al. 2016) in Bihar, Coringa Wildlife Sanctuary (Mukherjee et al. 2012; Malla & Sivakumar 2014) in Andhra Pradesh and Namdapha Tiger Reserve (Mukherjee et al. 2016) in Arunachal Pradesh. Outside the protected area network, records exist from Pilibhit Forest Division (Mukherjee et al. 2016) in Uttar Pradesh, in small wetland patches in West Bengal near Kolkata, and its suburbs like the Howrah and Hooghly districts (Adhya et al. 2011), in Medinipur and Nadia districts and the human-dominated north-eastern part of Chilika Lake and Tangi district (Mukherjee et al. 2016) in Odisha.

Thus, pertinent literature supporting the presence of a fishing cat in Sikkim is warranted if the record in Naulak & Pradhan (2020) is to be accepted.

# Appendix I, # 139. Bengal Fox, Vulpes bengalensis

The presence of Bengal Fox from Darjeeling in Naulak & Pradhan (2020) is based on Agrawal et al. (1992), Saha et al. (1992) and Mallick (2012). Of these, Mallick (2012), and Saha et al. (1992), do not record this species from Darjeeling and Agrawal et al. (1992) report are based on a historical reference (Dash 1947). Moreover, Jhala (2016) does not record this species from Darjeeling.

### Appendix I, # 143. Brown Bear, Ursus arctos

The presence of Brown Bear in Sikkim is based on

Citation: Nameer, P.O. (2021). Comments on the "A checklist of mammals with historical records from Darjeeling-Sikkim Himalaya landscape, India". Journal of Threatened Taxa 13(7): 18956–18958. https://doi.org/10.11609/jott.6658.13.7.18956-18958

Copyright: © Nameer 2021. Creative Commons Attribution 4.0 International License. JoTT allows unrestricted use, reproduction, and distribution of this article in any medium by providing adequate credit to the author(s) and the source of publication.

#### Response

Avasthe & Jha (1999) and Srinivasulu & Srinivasulu (2012). According to Srinivasulu & Srinivasulu (2012), Brown Bear is seen in the Himalayas in India, but there is no specific mention of the presence of Brown Bear in Sikkim. Avasthe & Jha (1999), on the other hand, being a non-peer-reviewed publication, cannot be accepted for establishing the occurrence of a species from a hitherto unreported region. Moreover, McLellan et al. (2017) does not report the species from Sikkim.

# Appendix I, # 146. Eurasian Otter, Lutra lutra

The Eurasian Otter is included primarily based on either historical or 'grey literature, from both Darjeeling (Dalgilesh 1906; Wroughton 1916a, 1917; Agrawal et al. 1992), as well as Sikkim (Wroughton 1916b; Sanborn 1932; Avasthe & Jha 1999; Chattopadhyay et al. 2006). Chattopadhyay et al. (2006), a recent study, included *Lutra lutra* from Sikkim after Ghose & Biswas (1982), who did not provide any evidence. In this context, the presence of Eurasian Otter in this region cannot be accepted.

# Appendix I, # 152. Himalayan Stoat or Ermine, Mustela erminea

The Ermine has been claimed to be occurring in Sikkim based on Vijayan et al. (2004) and Lepcha et al. (2017). However, Vijayan et al. (2004) make only a passing reference about the 'sighting' of an ermine from Sikkim, without any further details. Furthermore, neither any notes nor any pictures were provided; while Lepcha et al. (2017) could not be verified, but this being a non-peer-reviewed publication, more evidence are required before this species can be included in the Sikkim mammal list. Moreover, Ermine is known only from the Ladakh region in India to this date (Reid et al. 2016).

# Appendix I, # 164. Red Muntjac, Muntiacus vaginalis

Though a taxonomic revision was proposed for *Muntiacus muntjac*, splitting the currently known species into three species has not been recognized (Mattioli 2011). Therefore, this species name should be changed to *Muntiacus muntjac*.

# Appendix I, # 168. Takin, Budorcas taxicolor

A recent taxonomic revision of the Takin has led to two subspecies being elevated to distinct species, the Mishmi Takin *Budorcas taxicolor* and the Bhutan Takin *Budorcas whitei* (Groves & Leslie 2011), and it is the latter species that occurs in Sikkim.

# Appendix I, # 172. Argali, Ovis ammon

The Altai Argali, *Ovis ammon*, is currently confined to Eastern Russia, Eastern Kazakhstan, Western Mongolia and North-West China (Groves & Leslie 2011), and the species present in India, including Sikkim, is the Tibetan Argali *Ovis hodgsoni*. **0**0707

The comments and clarifications provided above need to be considered before the checklist of Naulak & Pradhan (2020) is used by biodiversity managers, scientists and inetrested public. It will also be beneficial if the authors correct the above errors and publish a corrigendum. This will help prevent misleading information to enter the published literature in future. Finally, there are also some errors in the spelling of scientific names (for e.g., *Mustela ermine*), which also need to be thoroughly checked, corrected and updated.

- Adhya, T., P. Dey, U. Das & P. Hazra (2011). Status survey of Fishing Cat (*Prionailurus viverrinus*) in Howrah and Hooghly, West Bengal. Intermediate report submitted to the small grants programme, WWF, India.
- Agrawal, V.C., P.K. Das, S. Chakraborty, R.K. Ghose, A.K. Mandal, T.K. Chakraborty, A.K. Poddar, J.P. Lal, T.P. Bhattacharya & M.K. Ghosh (1992). Mammalia, pp. 27–169. In: Ghosh, A.K. (eds.). Fauna of West Bengal Part 1. Zoological Survey of India, Calcutta, 443pp.
- Avasthe, R. & A. Jha (1999). Mammals of Sikkim. WWF-India, 99pp. http://ir.obihiro.ac.jp/dspace/handle/10322/3933
- Blswas, B. & R.K. Ghose (1982). Progress report of the World Wildlife Fund-India and Zoological Survey of India collaborative project on the 'Status survey of the Lesser Cats in Eastern India' Report No.1: 52 (Unpublished).
- Chattopadhyay, S., S.S. Saha, M. K. Ghosh & V.C. Aggarwal (2006). Mammalia, pp. 37–76. In: Alfred, J.R.B. (eds.). Fauna of Sikkim (Part 1) Vertebrates, State Fauna Series 9. Director, Zoological Survey of India, Kolkata, 214pp.
- **Dalgilesh, G. (1906).** Notes and observations on mammals collected and observed in the Darjeeling District. *The Journal of the Bombay Natural History Society* 17(1): 122–127.
- Dash, A. J. (1947). Bengal District Gazetteers. Darjeeling, Calcutta (State Editor).
- Groves, C. & D.M. Leslei Jr. (2011). Family Bovidae (hollow-horned ruminants), pp. 444–779. In: Wilson, D.E. & R.A. Mittermeier (eds.). Handbook of the Mammals of the World. Vol. 2. Hoofed Mammals. Lynx Edicions, Barcelona.
- Jhala, Y. (2016). Vulpes bengalensis. The IUCN Red List of Threatened Species 2016: e.T23049A81069636. Downloaded on 02 September 2020. https://doi.org/10.2305/IUCN.UK.2016-1.RLTS. T23049A81069636.en
- Lepcha, T.W., T. Chandy, C.S. Rao, N. W. Tamang, N. Subba, S. Sathyakumar, K. Ramesh, T. Bhattacharya, A. Maheshwari & A. Arunkumar (2017). Wildlife Population Estimation for all Protected Areas of Sikkim 2016-2017, Department of Forests, Environment and Wildlife Management, Government of Sikkim, Gangtok, 72pp.
- Malla, G. & K. Sivakumar (2014). The Coringa Mangroves realm of the Fishing Cat. Sanctuary Asia XXXIV(6): 60–65.
- Mallick, J.K. (2012). Mammals of Kalimpong Hills, Darjeeling District, West Bengal, India. *Journal of Threatened Taxa* 4(12): 3103–3136. https://doi.org/10.11609/JoTT.o2418.3103-36
- Mattioli, S. (2011). Family Cervidae (deer), pp. 350–443. In: Wilson, D.E. & R.A. Mittermeier (eds.). Handbook of the Mammals of the World. Vol. 2. Hoofed Mammals. Lynx Edicions, Barcelona.

#### Response

- McLellan, B.N., M.F. Proctor, D. Huber & S. Michel (2017). Ursus arctos (amended version of 2017 assessment). The IUCN Red List of Threatened Species 2017: e.T41688A121229971. Downloaded on 02 September 2020. https://doi.org/10.2305/IUCN.UK.2017-3.RLTS. T41688A121229971.en
- Mukherjee, S., T. Adhya, P. Thatte & U. Ramakrishnan (2012). Survey of the Fishing Cat *Prionailurus viverrinus* Bennett, 1833 (Carnivora: Felidae) and some aspects impacting its conservation in India. *Journal of Threatened Taxa* 4(14): 3355–3361. https://doi. org/10.11609/JOTT.03199.3355-61
- Mukherjee, S., A. Appel, J.W. Duckworth, J. Sanderson, S. Dahal, D.H.A. Willcox, V. Herranz Muñoz, G. Malla, A. Ratnayaka, M. Kantimahanti, A. Thudugala, R. Thaung & H. Rahman (2016). *Prionailurus viverrinus*. The IUCN Red List of Threatened Species 2016: e.T18150A50662615. Downloaded on 01 September 2020. https://doi.org/10.2305/IUCN.UK.2016-2.RLTS.T18150A50662615. en
- Naulak, T. & S. Pradhan (2020). A checklist of mammals with historical records from Darjeeling-Sikkim Himalaya landscape, India. *Journal of Threatened Taxa* 12(11): 16434–16459. https://doi.org/10.11609/ jott.6062.12.11.16434-16459
- Reid, F., K. Helgen & A. Kranz (2016). Mustela erminea. The IUCN Red List of Threatened Species 2016: e.T29674A45203335. Downloaded on 02 September 2020. https://doi.org/10.2305/IUCN.UK.2016-1. RLTS.T29674A45203335.en
- Sadhu, A. & G.V. Reddy (2013). First evidence of Fishing Cat in the Ranthambhore Tiger Reserve, Rajasthan, India. Cat News 58: 36-37.

- Saha, S.S., S. Chattopadhyay, R.P. Mukherjee & J.R.B. Alfred (1992). Wildlife and its conservation in West Bengal, pp. 419–443. In: Ghosh, A.K (ed.). *State Fauna Series 3: Fauna of West Bengal, Part 1*. Director, Zoological Survey of India, Calcutta, 443pp.
- Sanborn, C.C. (1932). Mammals of the Suydam Cutting Sikkim Expedition. *The Journal of Bombay Natural History Society* 36: 181– 187.
- Srinivasulu, C. & B. Srinivasulu (2012). South Asian Mammals: Their Diversity, Distribution and Status. Springer Science and Business Media, New York, 459pp.
- Vijayan, L., S. Bhupathy, A. Kumar, J. Thapa, B.K. Acharya, B. Chettri & S. Riphung (2004). An Ecological Study of Mammals, Birds, Herpetofauna and Butterflies in Teesta Basin, Sikkim: Report of Phase II, 123pp. http://www.sacon.in/wp-content/uploads/2015/06/ FT-2004-PR163-Ecological-study-in-Mammals-Birds-Herpetofaunaand-Butterflies-in-Teesta-Basin-Sikkim.pdf
- Wroughton, R.C. (1916a). Bombay Natural History Society's Mammal Survey of India, Burma and Ceylon. Report No. 23. Sikkim and Bengal Terai. The Journal of the Bombay Natural History Society 24(3): 468–493.
- Wroughton, R.C. (1916b). Bombay Natural History Society's Mammal Survey of India, Burma and Ceylon. Report No. 26. Darjiling District. The Journal of the Bombay Natural History Society 24(4): 773–782.
- Wroughton, R.C. (1917). Bombay Natural History Society's Mammal Survey of India, Burma and Ceylon. Report No. 28. Kalimpong (Darjiling). The Journal of the Bombay Natural History Society 25(2): 274–278.



### Dr. Nancy van der Poorten, Toronto, Canada

- Dr. Kareen Schnabel, NIWA, Wellington, New Zealand
- Dr. R.M. Sharma, (Retd.) Scientist, Zoological Survey of India, Pune, India
- Dr. Manju Siliwal, WILD, Coimbatore, Tamil Nadu, India
- Dr. G.P. Sinha, Botanical Survey of India, Allahabad, India
- Dr. K.A. Subramanian, Zoological Survey of India, New Alipore, Kolkata, India
- Dr. P.M. Sureshan, Zoological Survey of India, Kozhikode, Kerala, India
- Dr. R. Varatharajan, Manipur University, Imphal, Manipur, India Dr. Eduard Vives, Museu de Ciències Naturals de Barcelona, Terrassa, Spain
- Dr. James Young, Hong Kong Lepidopterists' Society, Hong Kong
- Dr. R. Sundararaj, Institute of Wood Science & Technology, Bengaluru, India
- Dr. M. Nithyanandan, Environmental Department, La Ala Al Kuwait Real Estate. Co. K.S.C., Kuwait
- Dr. Himender Bharti, Punjabi University, Punjab, India
- Mr. Purnendu Roy, London, UK
- Dr. Saito Motoki, The Butterfly Society of Japan, Tokyo, Japan
- Dr. Sanjay Sondhi, TITLI TRUST, Kalpavriksh, Dehradun, India
- Dr. Nguyen Thi Phuong Lien, Vietnam Academy of Science and Technology, Hanoi, Vietnam
- Dr. Nitin Kulkarni, Tropical Research Institute, Jabalpur, India
- Dr. Robin Wen Jiang Ngiam, National Parks Board, Singapore
- Dr. Lional Monod, Natural History Museum of Geneva, Genève, Switzerland.
- Dr. Asheesh Shivam, Nehru Gram Bharti University, Allahabad, India
- Dr. Rosana Moreira da Rocha, Universidade Federal do Paraná, Curitiba, Brasil Dr. Kurt R. Arnold, North Dakota State University, Saxony, Germany
- Dr. James M. Carpenter, American Museum of Natural History, New York, USA
- Dr. David M. Claborn, Missouri State University, Springfield, USA
- Dr. Kareen Schnabel, Marine Biologist, Wellington, New Zealand
- Dr. Amazonas Chagas Júnior, Universidade Federal de Mato Grosso, Cuiabá, Brasil
- Mr. Monsoon Jyoti Gogoi, Assam University, Silchar, Assam, India
- Dr. Heo Chong Chin, Universiti Teknologi MARA (UiTM), Selangor, Malaysia
- Dr. R.J. Shiel, University of Adelaide, SA 5005, Australia
- Dr. Siddharth Kulkarni, The George Washington University, Washington, USA
- Dr. Priyadarsanan Dharma Rajan, ATREE, Bengaluru, India
- Dr. Phil Alderslade, CSIRO Marine And Atmospheric Research, Hobart, Australia
- Dr. John E.N. Veron, Coral Reef Research, Townsville, Australia
- Dr. Daniel Whitmore, State Museum of Natural History Stuttgart, Rosenstein, Germany. Dr. Yu-Feng Hsu, National Taiwan Normal University, Taipei City, Taiwan
- Dr. Keith V. Wolfe, Antioch, California, USA
- Dr. Siddharth Kulkarni, The Hormiga Lab, The George Washington University, Washington, D.C., USA

Dr. Tomas Ditrich, Faculty of Education, University of South Bohemia in Ceske Budejovice, Czech Republic

- Dr. Mihaly Foldvari, Natural History Museum, University of Oslo, Norway
- Dr. V.P. Uniyal, Wildlife Institute of India, Dehradun, Uttarakhand 248001, India
- Dr. John T.D. Caleb, Zoological Survey of India, Kolkata, West Bengal, India
- Dr. Priyadarsanan Dharma Rajan, Ashoka Trust for Research in Ecology and the
- Environment (ATREE), Royal Enclave, Bangalore, Karnataka, India

#### Fishes

Dr. Neelesh Dahanukar, IISER, Pune, Maharashtra, India

- Dr. Topiltzin Contreras MacBeath, Universidad Autónoma del estado de Morelos, México
- Dr. Heok Hee Ng, National University of Singapore, Science Drive, Singapore
- Dr. Rajeev Raghavan, St. Albert's College, Kochi, Kerala, India
- Dr. Robert D. Sluka, Chiltern Gateway Project, A Rocha UK, Southall, Middlesex, UK
- Dr. E. Vivekanandan, Central Marine Fisheries Research Institute, Chennai, India
- Dr. Davor Zanella, University of Zagreb, Zagreb, Croatia Dr. A. Biju Kumar, University of Kerala, Thiruvananthapuram, Kerala, India

Dr. Akhilesh K.V., ICAR-Central Marine Fisheries Research Institute, Mumbai Research Centre, Mumbai, Maharashtra, India

Dr. J.A. Johnson, Wildlife Institute of India, Dehradun, Uttarakhand, India

#### Amphibians

Dr. Sushil K. Dutta, Indian Institute of Science, Bengaluru, Karnataka, India Dr. Annemarie Ohler. Muséum national d'Histoire naturelle. Paris. France

#### Reptiles

- Dr. Gernot Vogel, Heidelberg, Germany
- Dr. Raju Vyas, Vadodara, Gujarat, India

Dr. Pritpal S. Soorae, Environment Agency, Abu Dubai, UAE.

Prof. Dr. Wayne J. Fuller, Near East University, Mersin, Turkey Prof. Chandrashekher U. Rivonker, Goa University, Taleigao Plateau, Goa. India

- Dr. S.R. Ganesh, Chennai Snake Park, Chennai, Tamil Nadu, India
- Dr. Himansu Sekhar Das, Terrestrial & Marine Biodiversity, Abu Dhabi, UAE

#### Birds

Dr. Hem Sagar Baral, Charles Sturt University, NSW Australia

Journal of Threatened Taxa is indexed/abstracted in Bibliography of Systematic Mycology, Biological Abstracts, BIOSIS Previews, CAB Abstracts, EBSCO, Google Scholar, Index Copernicus, Index Fungorum, JournalSeek, National Academy of Agricultural Sciences, NewJour, OCLC WorldCat, SCOPUS, Stanford University Libraries, Virtual Library of Biology, Zoological Records.

#### NAAS rating (India) 5.64

- Dr. Chris Bowden, Royal Society for the Protection of Birds, Sandy, UK
- Dr. Priya Davidar, Pondicherry University, Kalapet, Puducherry, India
- Dr. J.W. Duckworth, IUCN SSC, Bath, UK
- Dr. Rajah Jayapal, SACON, Coimbatore, Tamil Nadu, India
- Dr. Rajiv S. Kalsi, M.L.N. College, Yamuna Nagar, Haryana, India
- Dr. V. Santharam, Rishi Valley Education Centre, Chittoor Dt., Andhra Pradesh, India
- Dr. S. Balachandran, Bombay Natural History Society, Mumbai, India Mr. J. Praveen, Bengaluru, India
- Dr. C. Srinivasulu, Osmania University, Hyderabad, India
- Dr. K.S. Gopi Sundar, International Crane Foundation, Baraboo, USA
- Dr. Gombobaatar Sundev, Professor of Ornithology, Ulaanbaatar, Mongolia
- Prof. Reuven Yosef, International Birding & Research Centre, Eilat, Israel
- Dr. Taej Mundkur, Wetlands International, Wageningen, The Netherlands
- Dr. Carol Inskipp, Bishop Auckland Co., Durham, UK
- Dr. Tim Inskipp, Bishop Auckland Co., Durham, UK
- Dr. V. Gokula, National College, Tiruchirappalli, Tamil Nadu, India
- Dr. Arkady Lelej, Russian Academy of Sciences, Vladivostok, Russia
- Dr. Simon Dowell, Science Director, Chester Zoo, UK
- Dr. Mário Gabriel Santiago dos Santos, Universidade de Trás-os-Montes e Alto
- Douro, Quinta de Prados, Vila Real, Portugal
- Dr. Grant Connette, Smithsonian Institution, Royal, VA, USA
- Dr. M. Zafar-ul Islam, Prince Saud Al Faisal Wildlife Research Center, Taif, Saudi Arabia

#### Mammals

- Dr. Giovanni Amori, CNR Institute of Ecosystem Studies, Rome, Italy
- Dr. Anwaruddin Chowdhury, Guwahati, India
- Dr. David Mallon, Zoological Society of London, UK
- Dr. Shomita Mukherjee, SACON, Coimbatore, Tamil Nadu, India
- Dr. Angie Appel, Wild Cat Network, Germany
- Dr. P.O. Nameer, Kerala Agricultural University, Thrissur, Kerala, India
- Dr. Ian Redmond, UNEP Convention on Migratory Species, Lansdown, UK
- Dr. Heidi S. Riddle, Riddle's Elephant and Wildlife Sanctuary, Arkansas, USA
- Dr. Karin Schwartz, George Mason University, Fairfax, Virginia.

Dr. Dan Challender, University of Kent, Canterbury, UK

- Dr. Lala A.K. Singh, Bhubaneswar, Orissa, India
- Dr. Mewa Singh, Mysore University, Mysore, India
- Dr. Paul Racey, University of Exeter, Devon, UK

Dr. Paul Bates, Harison Institute, Kent, UK

**Other Disciplines** 

Brazil

India

New Delhi, India

Reviewers 2018-2020

The Managing Editor, JoTT,

ravi@threatenedtaxa.org

- Dr. Honnavalli N. Kumara, SACON, Anaikatty P.O., Coimbatore, Tamil Nadu, India
- Dr. Nishith Dharaiya, HNG University, Patan, Gujarat, India Dr. Spartaco Gippoliti, Socio Onorario Società Italiana per la Storia della Fauna "Giuseppe Altobello", Rome, Italy Dr. Justus Joshua, Green Future Foundation, Tiruchirapalli, Tamil Nadu, India

Dr. H. Raghuram, The American College, Madurai, Tamil Nadu, India

Dr. Jim Sanderson, Small Wild Cat Conservation Foundation, Hartford, USA

Dr. David Mallon, Manchester Metropolitan University, Derbyshire, UK

Dr. Brian L. Cypher, California State University-Stanislaus, Bakersfield, CA Dr. S.S. Talmale, Zoological Survey of India, Pune, Maharashtra, India Prof. Karan Bahadur Shah, Budhanilakantha Municipality, Kathmandu, Nepal

Dr. Hemanta Kafley, Wildlife Sciences, Tarleton State University, Texas, USA

Dr. Aniruddha Belsare, Columbia MO 65203, USA (Veterinary)

Dr. Ulrike Streicher, University of Oregon, Eugene, USA (Veterinary)

Dr. Jamie R. Wood, Landcare Research, Canterbury, New Zealand Dr. Wendy Collinson-Jonker, Endangered Wildlife Trust, Gauteng, South Africa

Dr. Hari Balasubramanian, EcoAdvisors, Nova Scotia, Canada (Communities)

Dr. Rajeshkumar G. Jani, Anand Agricultural University, Anand, Gujarat, India Dr. O.N. Tiwari, Senior Scientist, ICAR-Indian Agricultural Research Institute (IARI),

Dr. Rupika S. Rajakaruna, University of Peradeniya, Peradeniya, Sri Lanka Dr. Bahar Baviskar, Wild-CER, Nagpur, Maharashtra 440013, India

Due to pausity of space, the list of reviewers for 2018–2020 is available online.

The opinions expressed by the authors do not reflect the views of the

boundaries shown in the maps by the authors.

Print copies of the Journal are available at cost. Write to:

No. 12, Thiruvannamalai Nagar, Saravanampatti - Kalapatti Road, Saravanampatti, Coimbatore, Tamil Nadu 641035, India

c/o Wildlife Information Liaison Development Society,

Journal of Threatened Taxa, Wildlife Information Liaison Development Society,

Zoo Outreach Organization, or any of the partners. The journal, the publisher, the host, and the partners are not responsible for the accuracy of the political

Dr. Susan Cheyne, Borneo Nature Foundation International, Palangkaraja, Indonesia

Dr. Mandar S. Paingankar, University of Pune, Pune, Maharashtra, India (Molecular) Dr. Jack Tordoff, Critical Ecosystem Partnership Fund, Arlington, USA (Communities)

Dr. Rayanna Hellem Santos Bezerra, Universidade Federal de Sergipe, São Cristóvão,

Dr. L.D. Singla, Guru Angad Dev Veterinary and Animal Sciences University, Ludhiana.





### ISSN 0974-7907 (Online) | ISSN 0974-7893 (Print)

# June 2021 | Vol. 13 | No. 7 | Pages: 18679–18958 Date of Publication: 26 June 2021 (Online & Print) DOI: 10.11609/jott.2021.13.7.18679-18958

# www.threatenedtaxa.org

#### Communications

Persistence of *Trachypithecus geei* (Mammalia: Primates: Cercopithecidae) in a rubber plantation in Assam, India

- Joydeep Shil, Jihosuo Biswas, Sudipta Nag & Honnavalli N. Kumara, Pp. 18679-18686

# Population assessment of the endangered Western Hoolock Gibbon Hoolock hoolock Harlan, 1834 at Sheikh Jamal Inani National Park, Bangladesh, and conservation significance of this site for threatened wildlife species

– M. Tarik Kabir, M. Farid Ahsan, Susan M. Cheyne, Shahrul Anuar Mohd Sah, Susan Lappan, Thad Q. Bartlett & Nadine Ruppert, Pp. 18687–18694

Assessment of changes over a decade in the patterns of livestock depredation by the Himalayan Brown Bear in Ladakh, India

- Aishwarya Maheshwari, A. Arun Kumar & Sambandam Sathyakumar, Pp. 18695-18702

Habitat selection of Himalayan Musk Deer *Moschus leucogaster* (Mammalia: Artiodactyla: Moschidae) with respect to biophysical attributes in Annapurna Conservation Area of Nepal – Bijaya Neupane, Nar Bahadur Chhetri & Bijaya Dhami, Pp. 18703–18712

#### Sero-diagnosis of tuberculosis in elephants in Maharashtra, India

– Utkarsh Rajhans, Gayatri Wankhede, Balaji Ambore , Sandeep Chaudhari, Navnath Nighot, Vitthal Dhaygude & Chhaya Sonekar, Pp. 18713–18718

Avian species richness in traditional rice ecosystems: a case study from upper Myanmar – Steven G. Platt, Myo Min Win, Naing Lin, Swann Htet Naing Aung, Ashish John & Thomas R. Rainwater, Pp. 18719–18737

Conservation status, feeding guilds, and diversity of birds in Daroji Sloth Bear Sanctuary, Karnataka, India

- M.N. Harisha, K.S. Abdul Samad & B.B. Hosetti, Pp. 18738-18751

Birds of Surat-Dangs: a consolidated checklist of 75 years (1944–2020) with special emphasis on noteworthy bird records and bird hotspots from northern Western Ghats of Gujarat, India – Nikunj Jambu & Kaushal G. Patel, Pp. 18752–18780

Identification of a unique barb from the dorsal body contour feathers of the Indian Pitta *Pitta brachyura* (Aves: Passeriformes: Pittidae) – Prateek Dey, Swapna Devi Ray, Sanjeev Kumar Sharma, Padmanabhan Pramod & Ram Pratap Singh, Po. 18781–18791

Underestimated diversity of *Cnemaspis* Strauch, 1887 (Sauria: Gekkonidae) on karst landscapes in Sarawak, East Malaysia, Borneo

- Izneil Nashriq & Indraneil Das, Pp. 18792-18799

Aborichthys barapensis, a new species of river loach (Cypriniformes: Nemacheilidae) from Arunachal Pradesh, the eastern Himalaya, India – P. Nanda & L. Tamang, Pp. 18800–18808

A study on the community structure of damselflies (Insecta: Odonata: Zygoptera) in Paschim Medinipur, West Bengal, India

- Pathik Kumar Jana, Priyanka Halder Mallick & Tanmay Bhattacharya, Pp. 18809-18816

New distribution and range extension records of geometrid moths (Lepidoptera: Geometridae) from two western Himalayan protected areas – Pritha Dey & Axel Hausmann, Pp. 18817–18826

Butterfly diversity of Putalibazar Municipality, Syangja District, Gandaki Province, Nepal – Kismat Neupane & Mahamad Sayab Miya, Pp. 18827–18845

New records and distribution extension of *Nassarius persicus* (Martens, 1874) and *N. tadjallii* Moolenbeek, 2007 (Mollusca: Gastropoda: Nassariidae) to India – Sayali Nerurkar & Deepak Apte, Pp. 18846–18852

Flowering plants of Agumbe region, central Western Ghats, Karnataka, India – G.S. Adithya Rao & Y.L. Krishnamurthy, Pp. 18853–18867

Population assessment and habitat distribution modelling of the threatened medicinal plant *Picrothiza kurroa* Royle ex Benth. in the Kumaun Himalaya, India – Naveen Chandra, Gajendra Singh, Shashank Lingwal, M.P.S. Bisht & Lalit Mohan Tewari, Po. 18868–18877

#### Occurrence of gilled fungi in Puducherry, India

– Vadivelu Kumaresan, Chakravarthy Sariha, Thokur Sreepathy Murali & Gunasekaran Senthilarasu, Pp. 18878–18887

#### Short Communications

First photographic evidence and distribution of the Indian Pangolin *Manis crassicaudata* (Mammalia: Pholidota: Manidae) in Sariska Tiger Reserve, Rajasthan, India – Hemant Singh, Gobind Sagar Bhardwaj, N. Gokulakannan, Saket Agasti & K. Aditya, Pp. 18888– 18893

Population and conservation threats to the Greater Flamingos *Phoenicopterus roseus* (Aves: Phoenicopteriformes: Phoenicopteridae) at Basai Wetland and Najafgarh Jheel Bird Sanctuary, Haryana, India

– Amit Kumar & Sarita Rana, Pp. 18894–18898

First report on the occurrence of Sargassum Weed Fish Histrio histrio (Lophiliformes: Antennariidae) in Nigeria deep water, Gulf of Guinea – Abdul-Rahman Dirisu, Hanson S. Uyi & Meshack Uyi, Pp. 18899–18902

A new distribution record of stomatopods *Odontodactylus japonicus* (De Haan, 1844) and *Lysiosquilla tredecimdentata* (Holthuis, 1941) from the Puducherry coastal waters, east coast of India

– S. Nithya Mary, V. Ravitchandirane & B. Gunalan, Pp. 18903–18907

New records of Agriocnemis keralensis Peters, 1981 and Gynacantha khasiaca MacLachlan, 1896 (Insecta: Odonata) from Maharashtra, India – Yogesh Koli. Akshav Dalvi & Dattaprasad Sawant, Pp. 18908–18919

A new distribution record of the Horn Coral Caryophyllia grandis Gardiner & Waugh, 1938 (Anthozoa: Scleractinia) from the Karnataka Coast, India – J.S. Yogesh Kumar & C. Raghunathan, Pp. 18920–18924

Re-collection, extended distribution, and amplified description of Vaccinium paucicrenatum Sleumer (Ericaceae) from the Arunachal Himalaya in India – Subhasis Panda, Pp. 18925–18932

#### Notes

Photographic record of the Rusty-spotted Cat *Prionailurus rubiginosus* (I. Geoffroy Saint-Hilaire, 1831) (Mammalia: Carnivora: Felidae) in southern Western Ghats, India – Devika Sanghamithra & P.O. Nameer, Pp. 18933–18935

Natural history notes on the highly threatened Pinto's Chachalaca Ortalis remota (Aves: Cracidae) – Carlos Otávio Araujo Gussoni & Marco Aurélio Galvão da Silva, Pp. 18936–18938

Black-bellied Coral Snake *Sinomicrurus nigriventer* (Wall, 1908) (Elapidae): an extended distribution in the western Himalaya, India – Sipu Kumar, Jignasu Dolia, Vartika Chaudhary, Amit Kumar & Abhijit Das, Pp. 18939–18942

First record of the Afghan Poplar Hawkmoth *Laothoe witti* Eitschberger et al., 1998 (Sphingidae: Smerinthinae) from India: a notable range extension for the genus

– Muzafar Riyaz, Pratheesh Mathew, Taslima Shiekh, S. Ignacimuthu & K. Sivasankaran, Pp. 18943– 18946

The tribe Cnodalonini (Coleoptera: Tenebrionidae: Stenochiinae) from Maharashtra with two new records

- V.D. Hegde & D. Vasanthakumar, Pp. 18947-18948

Do predatory adult odonates estimate their adult prey odonates' body size and dispersal ability to proceed with a successful attack? – Tharaka Sudesh Priyadarshana, Pp. 18949–18952

Rediscovery of *Ophiorrhiza incarnata* C.E.C. Fisch. (Rubiaceae) from the Western Ghats of India after a lapse of 83 years

– Perumal Murugan, Vellingiri Ravichandran & Chidambaram Murugan, Pp. 18953–18955

#### Response

Comments on the "A checklist of mammals with historical records from Darjeeling-Sikkim Himalaya landscape, India" – P.O. Nameer, Pp. 18956–18958

**Publisher & Host** 

